

KwaZulu-Natal Province KwaZulu-Natal Provinsie

Isifundazwe saKwaZulu-Natali

Provincial Gazette • Provinsiale Koerant • Igazethi Yesifundazwe


(Registered at the post office as a newspaper) • (As 'n nuusblad by die poskantoor geregistreer) (Irejistiwee njengephephandaba eposihhovisi)

Vol: 18

PIETERMARITZBURG 15 AUGUST 2024 15 AUGUSTUS 2024

No: 2727

Part 1 of 3



IMPORTANT NOTICE:

THE GOVERNMENT PRINTING WORKS WILL NOT BE HELD RESPONSIBLE FOR ANY ERRORS THAT MIGHT OCCUR DUE TO THE SUBMISSION OF INCOMPLETE / INCORRECT / ILLEGIBLE COPY.

No future queries will be handled in connection with the above.

Contents

...

		Gazette	Page
No.		No.	No.
	GENERAL NOTICES • ALGEMENE KENNISGEWINGS		
115	Local Government: Municipal Property Rates Act, 2004 (Act No. 6 of 2004): Umshwathi Local Municipality: Municipal Notice in terms of the Act: Calling for the inspection of the Supplementary Valuation Roll 3 and lodging of objections	. 2727	3
	PROVINCIAL NOTICES • PROVINSIALE KENNISGEWINGS		
772	KwaZulu-Natal Gaming and Betting Act, 2010 (Act No. 8 of 2010) as amended: KwaZulu-Natal Economic Regulatory Authority: Notice of applications received	. 2727	4
772	KwaZulu-Natal Dobbelary en Weddery, 2010 (Wet No 8 van 2010): KwaZulu-Natal Economic Regulatory Authority: Kennisgewing van aansoeke ontvang		5
773	National Road Traffic Act (93/1996): Appointment of a Registered Manufacturer as an agent of a Registering Authority: Serco Industries (Pty) Ltd		7
773	Nasionale Padverkeerswet (93/1996): Aanstelling van 'n Geregistreerde Vervaardiger as 'n agent van 'n Registrasie Owerheid: Serco Industries (Edms) Bpk		7
774	National Road Traffic Act (93/1996): Relocation of Mobeni Post Office Registering Authority to Yellowood Park, Durban, 4011	. 2727	8
774	Nasionale Padverkeerswet (93/1996): Hervestiging van die Mobeni Poskantoor Registrasie-Owerheid na 25 Pelican Place, Yellowood Park, Durban, 4011	. 2727	8
775	Local Government: Municipal Systems Act 32 of 2000: Harry Gwala District Municipality: Water Services By Laws	. 2727	9
776	Road Carrier Permits: KwaZulu-Natal	. 2727	97

GENERAL NOTICES • ALGEMENE KENNISGEWINGS

GENERAL NOTICE 115 OF 2024

MUNICIPAL NOTICE IN TERMS OF THE MUNICIPAL PROPERTY RATES ACT 6 OF 2004 CALLING FOR THE INSPECTION OF THE SUPPLEMENTARY VALUATION ROLL 3 AND LODGING OF OBJECTIONS Notice is hereby given in terms of Section 49 (I) (a) (i) read together with Section 78 (1) and (2) of the Local Government: Municipal Property Rates Act, 2004 (Act No. 6 of 2004), hereinafter referred to as the "Act", that the uMshwathi Local Municipality's Supplementary Valuation Roll for the period ending 30 June 2025 for the financial year 2024/2025 will be open for public inspection at designated municipal venues from 31 July 2024 until 10 September 2024 during office hours. Designated Municipal Venues: Main Office New Hanover Dalton, New Hanover and Wartburg Libraries				
Cool Air, New Hanover and Wartburg Cashier Offices Website: www.umshwathi.gov.za An invitation is hereby made in terms of section 49(1) (a) (ii) r Act that any owner of the property or other person who so d the Municipality Manager in respect of any matter reflected in Valuation Roll within the above-mentioned period. Attention terms of section 50 (2) of the Act an objection must be in re and not against the supplementary valuation rolls as such of an objection is obtainable from designated municipal ve forms must be returned to the Municipal Manager on or b following address:	lesires should lodge an objection with n, or omitted from, the Supplementary is specifically drawn to the fact that, in lation to a specific individual property . The prescribed form for the lodging nues as listed above. The completed			
uMshwathi Local Municipality Private Bag X29 Wartburg 3233 Notice Number: P2024/25/01 Date:				
Mr. N Mabaso Municipal Manager	Burning Spear e@oe 0996			

PROVINCIAL NOTICES • PROVINSIALE KENNISGEWINGS

PROVINCIAL NOTICE 772 OF 2024



1st & 18th Floors, Marine Building, 22 Dorothy Nyembe Street, Durban 4000 Redlands Estate, No 1 George Macfarlane Lane, Wembley, Pietermaritzburg, 3201 Tel : +27 (031) 583 1800 (031) 302 0636 (033) 345 2714



KWAZULU-NATAL ECONOMIC REGULATORY AUTHORITY NOTICE OF APPLICATIONS RECEIVED

In terms of Section 34, read with Regulation 14 of the KwaZulu-Natal Gaming and Betting Act, 2010 (Act No. 8 of 2010) as amended, notice is hereby given of the following applications:

1. RELOCATION OF PRIMARY BETTING BUSINESS TO OTHER PREMISES

In terms of sections 4 (1) (b) and 4 (3), read with section 4 (4) of the Promotion of Administrative Justice Act, 2000 (Act No.3 of 2000) as amended, notice is hereby given of applications in terms of Section 44 (1) read with section 120 (1) of the KwaZulu-Natal Gaming and Betting Act, 2010 (Act No.8 of 2010) as amended for relocation of the below mentioned businesses:

1.1 Hollywood Sportsbook KB (Pty) Ltd: Bookmaking Right Ethek8 and Gold Circle (Pty) Ltd trading as Hollywoodbets Pelican Tab Agency TOTA/00234. Type B Site Operator Licence SOP1728. Current addresses: 278 Lenny Naidu Drive, Bayview, Chatsworth, Durban. Proposed address: 13 Joyhurst Street, Shop 1, Danma Centre, Chatsworth, Durban.

2. APPLICATION FOR A BOOKMAKER LICENCE IN TERMS OF SECTION 94 OF THE KZN GAMING AND BETTING ACT, NO.08 OF 2010

2.1 Application for a Bookmaker Licence by Dilipkumar Chetty of 283 Aberdare Drive, Industrial park, Phoenix, Durban, in respect of Bookmaking Rights: Ilem8 & Umkha2, in terms of Section 94 of the Kwazulu-Natal Gaming & Betting Act No. 8 Of 2010, as amended, currently operating from Shop 26 in Renckens, Superspar Complex, Mandini and Shop 2, Mtuba Plaza, 199 Hibiscus Lane, John Ross Highway, St Lucia, Mtubatuba, respectively.

3. APPLICATIONS FOR CONSENT TO ACQUIRE FINANCIAL INTERESTS IN A BOOKMAKER LICENSEE IN TERMS OF SECTION 43A OF KZN GAMING AND BETTING ACT NO 08 OF 2010 AS AMENDED BY THE FOLLOWING APPLICANTS:

- 3.1 Application for consent to acquire 70% financial interest in a bookmaker licensee and type "A" Site Operator licensee, Ezeefun (Pty) Ltd by Dilpkumar Chetty. Registered office address: 150 Avondale Road, Durban. The Type "A" Site Operates from No. 4 West Street, Beraville.
- 3.2 Application for consent to acquire 30% financial interest in a bookmaker licensee, Wozabets Gaming (Pty) Ltd by Dilipkumar Chetty. Registered office address: 150 Avondale Road, Durban.
- 3.3 Application for consent to acquire 100% financial interest by Dilipkumar Chetty. in a Type "A" Site Operator licensee, Betsumor Gaming (Pty) Ltd t/a Sigumbe Pub & Grill operating from Shop 26, Rencken Superstar Complex, Old main Road, Mandeni.

4. Public inspection of applications

The above-mentioned applications will, subject to any ruling by the Board to the contrary in accordance with the provisions of section **30** of the KwaZulu-Natal Gaming and Betting Act, 2010 (Act No. 08 of 2010), be open for public inspection at the offices of the Board at the address mentioned below for the period from **15 August 2024 to 03 September 2024**.

The KZN Gaming & Betting Board, Redlands Estate, 1 George MacFarlane, Wembley, Pietermaritzburg and The KZN Gaming & Betting Board, 22 Dorothy Nyembe Street, Durban

5. Invitation to lodge representations

Interested persons are hereby invited to lodge any representations in respect of this application by no later than **16:00** on **03 September 2024**. Representations should be in writing and must contain at least the following information:

- (a) The name of the applicant to whom the representations relate
- (b) The ground(s) on which representations are made.
- (c) The name, address and telephone number of the person submitting the representations.
- (d) An indication as to whether or not the person making the representations wishes to make oral representations when the Board hears the application.

Any representations that do not contain all of the information referred to in paragraph 3 above, will be deemed not to have been lodged with the Board and will not be considered by the Board. Representations should be addressed to:

By Post: The Chief Executive Officer, KwaZulu-Natal Gaming and Betting Board, Private Bag X9102, Pietermaritzburg, 3200 **Hand delivered**: The Chief Executive Officer, The KZN Gaming & Betting Board, Redlands Estate, 1 George MacFarlane, Wembley, Pietermaritzburg.

PROVINSIALE KENNISGEWING 772 VAN 2024



Ist & 18th Floors, Marine Building, 22 Dorothy Nyembe Street, Durban 4000 Redlands Estate, No 1 George Macfarlane Lane, Wembley, Pietermanitzburg, 3201 Tel: +27 (031) 583 1800 (031) 302 0436 (033) 345 2714



KWAZULU-NATAL ECONOMIC REGULATORY AUTHORITY



KENNISGEWING VAN AANSOEKE ONTVANG

In terme van Artikel 34, gelees met Regulasie 14 van die KwaZulu-Natal Dobbelary en Weddery, 2010 (Wet No 8 van 2010), word hierby kennis gegee van die volgende aansoeke:

1. VERSKUIWING VAN PRIMÊRE VERBINTENIS BESIGHEID NA ANDER PERSELE

Ingevolge van artikel 4 (1) (b) en 4 (3), saamgelees met artikel 4 (4) van die Promotion of Administrative Justice Act, 2000 (Act No.3 of 2000) soos gewysig, kennisgewing word hiermee gegee van die aansoek ontvang ingevolge artikels 44 (1) en 120 (1) van die KwaZulu-Natal Dobbelary en Weddery Wet, 2010 (Wet No 8 van 2010):

- 1.1 Hollywood Sportsbook KB (Pty) Ltd: Bookmaking Right Ethek8 en Gold Circle (Pty) Ltd handel as Hollywoodbets Pelican Tab Agency TOTA/00234. Type B Site Operator Licence SOP1728 Huidige adresse: 278 Lenny Naidu Drive, Bayview, Chatsworth, Durban. Voorgestelde adres: 13 Joyhurst Street, Shop 1, Danmar Cetre, Durban
- KENNISGEWING VAN AANSOEKE ONTVANG VIR BEROEPSWEDDERSLISENSIES IN TERME VAN ARTIKEL 94 VAN DIE KZN DOBBELARY EN WEDDERY, NO.08 VAN 2010
 - 2.1 Aansoek om 'n beroepswedderlisensie deur Dilipkumar Chetty van 283 Aberdare Drive, Industrial park, Phoenix, Durban, ten opsigte van Boekmaakregte: Ilem8 & Umkha2, ingevolge Artikel 94 van die KwaZulu-Natal Gaming & Betting Act No. 8 Of 2010, soos gewysig, werk tans vanaf, tans werksaam vanaf Winkel 26 in Renckens, Superspar Kompleks, Mandini en Winkel 2, Mtuba Plaza, 199 Hibiscus Lane, John Ross Highway, St Lucia, Mtubatuba, onderskeidelik.
- 3. AANSOEKE OM TOESTEMMING OM FINANSIELE BELANGE IN 'N LISENSIEHOUER TE VERKRY IN TERME VAN ARTIKEL 43A VAN DIE KZN-WET NR. 08 VAN 2010 SOOS GEWYSIG DEUR DIE VOLGENDE AANSOEKERS:
 - 3.1 Aansoek om toestemming om 70% finansiele belang to verkry in 'n beroepswedderlisensiehouer en tipe "A" werfoperateurlisensiehouer, Ezeefun (Edms) Bpk. Deur Dilipkumar Chetty, Geregiistreerde kantooradres: Avondaleweg 150, Durban. Die Tipe "A" Terrein Bedryf vanaf Wesstraat nr. 4, Bergville.
 - 3.2 Aansoek om toestemming om 30% finansiele belang to verkry in 'n beroepswedderlisensiehouer, Wozabets Gaming (Edms) Bpk. Deur Dilipkumar Chetty, Geregiistreerde kantooradres: Avondaleweg 150, Durban.
 - 3.3 Aansoek om toestemming om 100% finansiële belang te verkry deur Dilipkumar Chetty. in 'n Tipe "A" webwerf-operateurlisensiehouer, Betsumor Gaming (Pty) Ltd t/a Siqumbe Pub & Grill wat vanaf Winkel 26, Rencken Superstar-kompleks, Ou hoofweg, Mandeni, bedryf word.

4. Openbare inspeksie van aansoeks

Die aansoekes lê, behoudens enige teenstrydige reëling deur die raad in ooreenstemming met die bepalings van artikel 30 van die KwaZulu-Natal Dobbelary en Weddery Wet, 2010 (Wet No. 08 van 2010), vir openbare inspeksie ter insae by die kantoor van die Raad by die ondergemelde adres vir die tydperk van **15 Augustus 2024** tot **03 September 2024**. KwaZulu-Natal Dobbelary en Weddery Raad, Redlands Estate, 1 George MacFarlane, Wembley, Pietermaritzburg; en The KZN Gaming & Betting Board, 22 Dorothy Nyembe Street, Durban

5. Uitnodiging om vertoë te rig

Belanghebbende persone word hierby uitgenooi om enige vertoë ten opsigte van die aansoekers te rig teen nie later as **16:00 op 03** September 2024. Vertoë moet skriftelik geskied en moet minstens die volgende inligting bevat:

- (a) Die name van die aansoeker waarop die vertoë betrekking het;
- (b) Die grond(e) waarop die vertoë berus;
- (c) Die naam, adres en telefoonnommer van die persoon wat die vertoë rig en
- (d) 'n Aanduiding of die persoon wat die vertoë rig ook mondelikse vertoë wil rig, aldan nie, wanneer die raad die aansoek aanhoor.

Enige vertoë wat nie al die besonderhede bevat wat in paragraaf 3 vermeld word nie, sal geag word nie by die raad ingedien te wees nie en sal nie deur die raad oorweeg word nie.

Per Pos: Die Hoof- Uitvoerende Beampte, KwaZulu-Natal Dobbelary en Weddery Raad, Private sak 9102, Pietermaritzburg, 3200 Handaftlewerings: Die Hoof- Uitvoerende Beampte, KZN Gaming & Betting Board, Redlands Estate, 1 George MacFarlane, Wembley, Pietermaritzburg



1st & 18th Floors, Marine Building, 22 Darothy Nyembe Street, Durban 4000 Redlands Estate, No 1 George Macfarlane Lane, Wembley, Pietermaritzburg, 3201 Tel : +27 (031) 583 1800 (031) 302 0636 (033) 345 2714



KWAZULU-NATAL ECONOMIC REGULATORY AUTHORITY ISAZISO NGEZICELO EZAMUKELIWE



NgokweSigaba 34, esifundwa kanye noMthethonqubo we-14 woMthetho weMidlalo yeMali nokuBhetha waKwaZulu-Natali, 2010 (uMthetho No. 8 wezi-2010), ngalokhu kunikezwa isaziso ngalezi zicelo ezilandelayo:

1. ISICELO SOKUSHINTSHWA KWENDAWO YOKUSEBENZELA

Ngokwezigaba 4 (1) (b) kanye no-4 (3), ezifundwa nesigaba 4 (4) soMethetho Wokukhuthaza Ubulungiswa Bokuphatha, 2000 (uMthetho No. 3 ka-2000) njengoba uchitshi yelwe, ngalokhu kukhishwa isaziso ngezicelo. NgokweSigaba 44 (1) esifundwa nesigaba 120 (1) so Mthetho weMidlalo yeMali nokuBhetha waKwaZulu-Natali, 2010 (uMthetho No. 8 wezi-2010 njengoba uchitshiyelwe ukuze kuthuthwe la mabhizinisi ashiwo ngezansi:

1.1 Hollywood Sportsbook KB (Pty) Ltd: Bookmaking Right Ethek8 and Gold Circle (Pty) Ltd trading as Hollywoodbets Pelican Tab Agency TOTA/00234. Type B Site Operator Licence SOP1728. Current addresses: 278 Lenny Naidu Drive, Bayview, Chatsworth, Durban. Proposed address: 13 Joyhurst Street, Shop 1, Danma Centre, Chatsworth, Durban.

2. ISICELO SOKUTHOLA ILAYISENSI YOKUQHUBA AMABHIZINISI EZOKUGEMBULA NGOKOMTHETHO 94 WEZOKUGEMBULA WAKWAZULU-NATALI KA 2010, NJENGOBA UCHITSHIYELWE

2.1 Application for a Bookmaker Licence by Dilipkumar Chetty of 283 Aberdare Drive, Industrial park, Phoenix, Durban, in respect of Bookmaking Rights: Ilem8 & Umkha2, in terms of Section 94 of the Kwazulu-Natal Gaming & Betting Act No. 8 Of 2010, as amended, currently operating from Shop 26 in Renckens, Superspar Complex, Mandini and Shop 2, Mtuba Plaza, 199 Hibiscus Lane, John Ross Highway, St Lucia, Mtubatuba, respectively.

IZICELO ZOKUTHOLA IZINZUZO ZEZIMALI KUMELAYISENSI NGOKWESIGABA 43A SOMTHETHO WEMIDLALO NOKUBHEJA WASE-KZN NO. 08 KA-2010 NJENGOBA UCHEITELELEWE ABAFAKA ISICELO ABALANDELAYO:

- 3.1 Isicelo semvume yokuthola u-70% wenzuzo yezezimali kumnikazi welayisensi kabhuki kanyenelayisensi yomqhubi wendawo yemishini ekhokha ngokulinganisiwe, i-Ezeefun (Pty) Ltd ka-Dilipkumar Chetty. Ikheli lehhovisi elibhalisiwe: 150 Avondale Road, Durban. Ikheli lendawo yemishini ekhokha ngokulinganisiwe kuse No. 4 West Street, Bergville.
- 3.2 Isicelo semvume yokuthola u-30% wenzuzo yezezimali kumnikazi welayisensi kabhuki, iWozabets Gaming (Pty) Ltd ka-Dilipkumar Chetty. Ikheli lehhovisi elibhalisiwe: 150 Avondale Road, Durban.
- 3.3 Isicelo semvume yokuhlomula ngazimali (100%) esifakwe uDilipkumar Chetty kumnikazi welayisensi yohlobo "A" lwemishini ekhokhela ngokulinganisiwe, iBetsumor Gaming (Pty) Ltd t/a Siqumbe Pub & Grill esebenza kwaShop 26, Rencken Superstar Complex, Old main Road, Mandeni.

4. Ukuhlolwa kwezicelo ngumphakathi

Lezi zicelo ezibalulwe ngenhla, kuye ngokuhambisana nanoma yisiphi isinqumo seBhodi esiphikisayo ngokwezinhlinzeko zesigaba 34 soMthetho wezokuGembula waKwaZulu-Natali ka2010 (uMthetho No. 08 ka 2010), izicelo zizokwazi ukubonwa ngumphakathi emahhovisi eBhodi kuleli kheli elibhalwe ngezansi esikhathini esisukela kumhla zingu **15 kuNcwaba 2024** kuya mhla zingu **03 kuMandulo 2024.**

The KZN Gaming & Betting Board, Redlands Estate, 1 George MacFarlane, Wembley, Pietermaritzburg and The KZN Gaming & Betting Board, 22 Dorothy Nyembe Street, Durban

5. Isimemo sokwenza izethulo

Abantu abanentshisekelo bayamenywa ukuba benze izethulo lungakadluli mhla zinga 03 kuMandulo 2024 ngaphambi kwehora lesine ntambama. Izethulo kufanele zibhalwe futhi zibe nalemininingwane elandelayo:

- (a) Igama lomfakisicelo izethulo eziqondene naye;
- (b) Izizathu izethulo ezenziwa ngaphansi kwazo;
- (c) Igama, ikheli kanye nenombolo yocingo yomuntu oletha izethulo; kanye;
- (d) Nokubalula ukuthi umuntu owenza izethulo ufisa ukwenza izethulo ngomlomo uma iBhodi isilalela isicelo.

Noma iziphi izethulo ezingaluqukethe lonke lolu lwazi olubalulwe endimeni 3 ngenhla zizothathwa ngokuthi azikaze zethulwe kwiBhodi futhi iBhodi angeke izicubungule. Izethulo kufanele zithunyelwe ku:

Ngeposi: The Chief Executive Officer, KwaZulu-Natal Gaming and Betting Board, Private Bag X9102, Pietermaritzburg, 3200 Ngesandla: The Chief Executive Officer, The KZN Gaming & Betting Board, Redlands Estate, 1 George MacFarlane, Wembley, Pietermaritzburg.

PROVINCIAL NOTICE 773 OF 2024

DEPARTMENT OF TRANSPORT

NATIONAL ROAD TRAFFIC ACT, 1996 (ACT NO 93 OF 1996): APPOINTMENT OF A REGISTERED MANUFACTURER AS AN AGENT OF A REGISTERING AUTHORITY: SERCO INDUSTRIES (PTY) LTD

The Member of the Executive Council responsible for Transport in the Province of KwaZulu-Natal has, in terms of Section 3(1) read with Regulation 14 of the National Road Traffic Act, 1996 (Act No 93 of 1996), appointed Serco Industries (Pty) Ltd, a registered Manufacturer of motor vehicles, as an agent of a registering authority with effect from the date of publication of this notice.

PROVINSIALE KENNISGEWING 773 VAN 2024

DEPARTEMENT VAN VERVOER

NASIONALE PADVERKEERSWET, 1996 (WET NO. 93 VAN 1996: AANSTELLING VAN 'N GEREGISTREERDE VERVAARDIGER AS 'N AGENT VAN 'N REGISTRASIE OWERHEID: SERCO INDUSTRIES (Edms) Bpk

Die LUR van die Uitvoerende Raad verantwoordelik vir Vervoer in die Provinsie van KwaZulu-Natal het, ingevolge Artikel 3(1) gelees met Regulasie 14 van die Nasionale Padverkeerswet, 1996 (Wet No. 93 van 1996), Serco Industries (Edms) Bpk, 'n geregsitreerde vervaardiger van voertuie, as 'n agent van 'n registrasie owerheid aangestel met ingang van die datum van publikasie van hierdie kennisgewing.

UMNYANGO WEZOKUTHUTHA

UMTHETHO WOKUHAMBA KWEZIMOTO EMGWAQENI KAZWELONKE, 1996 (UMTHETHO NO. 93 KA 1996): UKUQOKWA KOMKHIQIZI OBHALISIWE NJENGE-EJENTI YESIKHUNGO SOKUBHALISA IZIMOTO: I-SERCO INDUSTRIES (PTY) LTD

UNgqongqoshe wezokuThutha esiFundazweni saKwaZulu-Natali, ngokwesigaba 3(1) sifundwa noMthethonqubo 14 woMthetho wokuHamba kweziMoto eMgwaqeni kaZwelonke, 1996 (uMthetho No. 93 ka 1996), uqoke i-Serco Industries (Pty) Ltd, umkhiqizi obhalisiwe, njenge-ejenti yesikhungo sokubhalisa izimoto kusukela ngosuku okuyoshicilelwa ngalo lesi saziso.

PROVINCIAL NOTICE 774 OF 2024

DEPARTMENT OF TRANSPORT

NATIONAL ROAD TRAFFIC ACT, 1996 (ACT NO. 93 OF 1996):

RELOCATION OF MOBENI POST OFFICE REGISTERING AUTHORITY TO YELLOWOOD PARK POST OFFICE 251 PELICAN PLACE, YELLOWOOD PARK, DURBAN, 4011

The Members of the KwaZulu – Natal Executive Council for Transport has, in terms of Section 3 (1) of the National Road Traffic Act, 1996 (Act No. 93 of 1996), approved the relocation of Mobeni Post Office Registering Authority to Yellowood Park Post Office situated at 251 Pelican Place, Yellowood Park, Durban, 4011, with effect from the date of publication of this notice.

PROVINSIALE KENNISGEWING 774 VAN 2024

DEPARTEMENT VAN VERVOER

NASIONALE PADVERKEERSWET, 1996 (WET NO. 93 VAN 1996):

HERVESTIGING VAN DIE MOBENI POSKANTOOR REGISTRASIE-OWERHEID NA 251 PELICAN PLACE, YELLOWOOD PARK, DURBAN, 4011

Die Lede van die KwaZulu – Natal, Uitvoerende Raad vir Vervoer het, ingevolge Artikel 3(1) van die Nasionale Padverkeerswet. 1996 (Wet NR. 93 van 1996), die hervestiging goedgekeur van die Mobeni Poskantoor Registrasie Owrheid na 251 Pelican Place, Yellowood Park, Durban, 4011, met ingang van die datum van publikasie van heiredie kennisgewing.

UMNYANGO WEZOKUTHUTHA

UMTHETHO WOKUHAMBA KWEZIMOTO EMGWAQENI KAZWELONKE,1996 (UMTHETHO NO. 93 KA 1996)

UKUTHUTHA KWESIKHUNGO SOKUBHALISWA KWEZIMOTO ESISEPOSINI LASEMOBENI SITHUTHELA EPOSINI LASE-YELLOWOOD PARK, ELIKU-251 PELICAN PLACE, YELLOWOOD PARK, DURBAN, 4011

UNgqongqoshe wezokuThutha waKwaZulu-Natali, ngokwesigaba 3(1) soMthetho wokuHamba kweziMoto eMgwaqeni kaZwelonke, 1996 (uMthetho No. 93 ka 1996), ugunyaze ukuthutha kwesiKhungo sokuBhaliswa kweziMoto esisePosini laseMobeni sithuthela ePosini lase-Yellowood Park, eliku-251 Pelican Place, Yellowood Park, Durban, 4011, kusukela ngosuku okuyoshicilelwa ngalo lesi saziso.

PROVINCIAL NOTICE 775 OF 2024

HARRY GWALA DISTRICT MUNICIPALITY



WATER SERVICES BY-LAWS

(ADOPTED BY THE MUNICIPAL COUNCIL OF HARRY GWALA DISTRICT MUNICIPALITY ON THE 23rd of MAY 2024) The Municipality of Harry Gwala District Municipality (*"the municipality"*) hereby publishes the Water Services By-Laws set out below. These by-laws have been promulgated by the municipality in terms of section 156(2) of the Constitution of the Republic of South Africa, 1996, section 13(a) of the Local Government: Municipal Systems Act 32 of 2000 and section 21 of the Water Services Act 108 of 1997.

TABLE OF CONTENTS

CHAPTER 1

GENERAL PROVISIONS

1. Definitions

CHAPTER 2

APPLICATION FOR WATER SERVICES

2. Application for water services

CHAPTER 3

SERVICE LEVELS

3. Service levels

CHAPTER 4

CONDITIONS FOR WATER SUPPLY SERVICES

Part 1: Connection to water supply system

- 4. Provision of water supply connection pipe
- 5. Location of water connection pipe
- 6. Provision of single water connection for supply to several customers on the same premises
- 7. Interconnection between premises or water installations
- 8. Disconnection of water installation from the connection pipe
- 9. Water supplied from a hydrant

Part 2: Standards

- 10. Quantity, quality and pressure
- 11. Testing of pressure in water supply systems
- 12. Pollution of water
- 13. Water restrictions
- 14. Specific conditions of supply

Part 3: Measurement

- 15. Measurement of quantity of water supplied
- 16. Measuring of water supply to several customers on the same premises
- 17. Quantity of water supplied to customer
- 18. Special measurement
- 19. No reduction of amount payable for water wasted

Part 4: Audit

20. Water audit

Part 5: Installation of work

- 21. Approval of installation work
- 22. Persons permitted to do installation and other work
- 23. Provision and maintenance of water installations
- 24. Technical requirements for a water installation and an electrical storage water heater
- 25. Use of pipes and water fittings to be approved
- 26. Labelling of terminal water fittings and appliances
- 27. Water demand management

Part 6: Communal water supply services

28. Provision of water supply to several consumers

Part 7: Temporary water supply services

29. Water supplied from a hydrant

Part 8: Boreholes

30. Notification of boreholes

Part 9: Fire extinguishing connections and installations

31. Fire extinguishing connections

Part 10: Commercial water services

32. Use of water from a fire installation connection

CHAPTER 5

CONDITIONS FOR SANITATION SERVICES

Part 1: Connection to sanitation system

- 33. Obligation to connect to sanitation system
- 34. Provision of connecting sewer
- 35. Location of connecting sewer
- 36. Provision of one connecting sewer for several customers on same premises
- 37. Interconnection between premises
- 38. Disconnection of connecting sewer

Part 2: Standards

39. Standards for sanitation services

Part 3: Methods for determining charges

- 40. Measurement of quantity of domestic effluent discharged
- 41. Measurement of quantity and determination of quality of industrial effluent discharged

Part 4: Drainage installations

- 42. Technical requirements for drainage installations
- 43. Installation of drainage installations
- 44. Approval of drainage installation work
- 45. Persons permitted to do drainage installation and other work
- 46. Use of approved pipes and sanitation fittings
- 47. Testing of drainage installation
- 48. Disconnection of drainage installations
- 49. Maintenance of drainage installations
- 50. Drainage installation and sewer blockages
- 51. Grease traps
- 52. Mechanical appliances for lifting sewage

Part 5: On-site sanitation services and associated services

- 53. Installation of on-site sanitation services
- 54. Ventilated improved pit latrines
- 55. Septic tanks and treatment plants
- 56. French drains
- 57. Conservancy tanks
- 58. Operation and maintenance of on-site sanitation services
- 59. Disused conservancy and septic tanks

Part 6: Industrial effluent

- 60. Approval to discharge industrial effluent
- 61. Withdrawal of approval to discharge industrial effluent
- 62. Quality standards for disposal of industrial effluent
- 63. Conditions for the discharge of industrial effluent

Part 7: Sewage delivered by road haulage

- 64. Acceptance of sewage delivered by road haulage
- 65. Approval for delivery of sewage by road haulage
- 66. Withdrawal of permission for delivery of sewage by road haulage
- 67. Conditions for delivery of sewage by road haulage

Part 8: Other sanitation services

- 68. Stables and similar premises
- 69. Mechanical food-waste or other disposal units

CHAPTER 6

UNAUTHORISED WATER SERVICES

- 70. Unauthorised services
- 71. Interference with infrastructure for the provision of water services
- 72. Obstruction of access to infrastructure for the provision of water services
- 73. Waste of water
- 74. Unauthorised and unlawful discharges
- 75. Unauthorised and unlawful re-connections
- 76. Interference with infrastructure
- 77. Pipes in streets or public places
- 78. Use of water from sources other than the water supply system

CHAPTER 7

EMERGENCY SITUATIONS

79. Declaration of emergency situations

CHAPTER 8

NOTICES

80. Power to serve and compliance with notices

CHAPTER 9

APPEALS

81. Appeals against decisions of the Municipality

CHAPTER 10

OFFENCES

82. Offences

GENERAL PROVISIONS

- 83. Customer care
- 84. Provision of information
- 85. Power of entry and inspection
- 86. Indemnification from liability
- 87. Exemption

No. 2727 15

- 88. Conflict of law
- 89. Repeal of existing municipal water services by-laws
- 90. Transitional arrangements
- 91. Short title and commencement

SCHEDULE A: LIMITS OF CONCENTRATION OF SUBSTANCES THAT MAY BE DISCHARGED TO THE MUNICIPALITY'S SANITATION SYSTEM

SCHEDULE B: APPLICATION FORM FOR THE DISCHARGE OF INDUSTRIAL EFFLUENT TO THE MUNICIPALITY'S SANITATION SYSTEM

SCHEDULE C: FORMULA FOR THE CALCULATION OF EFFLUENT DISCHARGE CHARGES

CHAPTER 1: GENERAL PROVISIONS

1. **DEFINITIONS**

For the purpose of these by-laws, any word or expressions to which a meaning has been assigned in the Water Services Act 108 of 1997, the Local Government: Municipal Systems Act 32 of 2000 or the National Building Regulations made in terms of the National Building Regulations and Building Standards Act, 1977 shall bear the same meaning in these by-laws and unless the context indicates otherwise and a word in any one gender shall be read as referring also, to the other two genders

"Accommodation unit" - in relation to any premises means a building or section of a building occupied or used or intended for occupation or use for any purpose.

"account" means a notification by means of a statement of account to a person liable for payment of any amount for which he or she is liable to pay the municipality in respect of water services provided.

"agreement" means a contractual relationship between the municipality and a customer that arises, either as a result of the municipality's approval of a written application for municipal services made in terms of the municipality's by-laws relating to credit control and debt collection.

"approved" means approved by the municipality in writing.

"**Area of supply**" means any area within or partly within the area of jurisdiction of the municipality to which a water service is provided.

"Authorised official or agent" means: -

- (a) any person who has been authorised by the municipality to administer, implement, perform any function, or enforce the provisions of these by-laws.
- (b) Any person to whom the municipality has delegated the performance of certain rights, duties, and obligations in obligations in respect of providing water supply services; or
- (c) Any person appointed by the municipality in a written contract as a service provider for the provision of water supply services to customers on itself, to the extent authorized in such contract.

"Basic sanitation" means the minimum standard of safe and hygienic sanitation services and sewage disposal rendered to households, prescribed in terms of the Water Services Act, 108 of 1997, under regulation 2 of Government Notice R509 of 8 June 2001, as amended from time to time, or any substitution for that regulation.

"Basic water supply" means the minimum standard of water supply services necessary for the reliable supply of water to households to support life and person at hygiene, prescribed in terms of the Water Services Act, 108 of 1997 under regulation 3 of Government Notice R509 of 8 June 2001, as amended from time to time, or any substitution for that regulation.

"**Backflow**" means the flow of water in any pipe or fitting in a direction opposite to the normal direction of flow.

"Backflow preventer" means any device or means to prevent backflow.

"**Back Siphonage**" means backflow resulting from pressures lower than the atmospheric pressure in the water installation.

"**Basic sanitation**", means the minimum standard of safe and hygienic sanitation services and sewerage disposal rendered to households, and prescribed in terms of the Act, under regulation 2 of Government Notice R509 of 8June 2001, as amended from time to time or any substitution for that regulation.

"Basic water supply" means the minimum standard of water supply services necessary for the reliable supply of water to households to support life and personal hygiene, prescribed in terms of the Act and under regulation 3 of Government Notice R509 of 8 June 2001, as amended from time to time or any substitute for that regulation.

"Best Practicable Environmental Option"- means the option that provides the most benefit or causes the least damage to the environment as a whole, at the cost acceptable so society, in the long term as well as in the short term.

"Borehole" means a hole sunk into the earth for the purpose of locating, abstracting or using subterranean water and includes a spring.

"Building Regulations" means the National Building Regulations made in terms of the National Building Regulations and Building Standards, 1977.

"charge" means the rate, charge, tariff, flat rate or subsidy prescribed by the municipal council.

"Combined water and fire-fighting installation" means a water installation used for fire-fighting and domestic, commercial or industrial purposes.

"Commercial customer" means any customer other than domestic customer, including, but not limited to, a business, industrial, governmental or institutional customers.

"Communal water connection" means a connection through which water services are supplied to more than one customer, and "communal water services work" has a corresponding meaning.

"Connecting sewer" means a pipe owned by the municipality and installed by it for the purpose of conveying sewage from a drainage Installation on a premises to a sewer beyond the boundary of those premises or within a servitude area or within an area covered by a wayleave or by agreement.

"connection" means the point at which a customer gains access to water services.

"Water connection pipe" means a pipe, owned by the municipality and installed by it for the purpose of conveying water from a main to the customer's water installation, and includes a "water communication pipe" referred to In SANS 0252 Part I.

"Sewage conservancy tank" means a covered tank used for the reception and temporary retention of sewage and which requires emptying at intervals.

"customer" means a person with whom the municipality has concluded an agreement, or is deemed to have concluded, an agreement for the provision a municipal service as provided for in the municipality's by-laws relating to credit control and debt collection and includes a consumer as defined In the Water Services Act, 108 of 1997

"determined" means determined by the municipality.

"Domestic customer" means a customer who, primarily for residential purposes, occupies a dwelling, structure or premises.

"**Domestic purposes**" in relation to the supply of services means services supplied to premises used predominantly for residential purposes.

"drainage installation" means a system situated on any premises and vested In the owner thereof and which Is used for or intended to be used for or In connection with the reception, storage, treatment or conveyance of sewage on that premises to the connecting sewer and includes drains, fittings, appliances, septic tanks, conservancy tanks, pit latrines and private pumping Installations forming part of or ancillary to such systems;

"estimated consumption" means the consumption that a customer, whose consumption is not measured or accurately measured during a specific period is deemed to have consumed during a specific period, based on an estimate by the municipality on rational grounds such as the average consumption of municipal services by the users of a service within the area where the service is rendered or the average consumption of municipal services by the customer during a prior or later period;

"Fire installation" means a potable water installation that conveys water for fire-fighting purposes only.

"French drain" means a soil soak pit for the disposal of sewage and effluent from a septic tank.

"household" means a family unit, as determined by the municipality as constituting a household by taking into account the number of persons comprising a household, the relationship between the members of a household, the age of the persons who are members of It and any other factor that the municipality considers to be relevant.

"Industrial effluent" means effluent emanating from the use of water for industrial purposes and includes for purposes of these by-laws any effluent other than standard domestic effluent or storm water.

"infrastructure" means the facilities, installations or devices required for the rendering of a municipal service, or for the functioning of a community including, but not limited to, facilities, installation or devices relating to water, power, electricity, transport, sewerage, gas and waste disposal.

"Water installation work" means any work done in respect of a water installation, including construction, rehabilitation, improvement and maintenance.

"interest" means interests as may be prescribed by the Minister of Justice in terms of section 1 of the Prescribed Rate of Interest Act 55 of 1975.

"manhole" means any access chamber to the Interior of the sewer provided for the purpose of maintenance and internal cleaning.

"main" means a pipe, other than a connection pipe, of which the ownership vests in the municipality and which is used by it for the purpose of conveying water to customers.

"Water meter" means any meter, method, procedure, process, device, apparatus or installation that enables the quantity of water services provided to be quantified and includes any method, procedure or process whereby the quantity is estimated or assumed.

"municipality" means-

- (a) The Harry Gwala District Municipality established in terms of section 12 of the Structures Act and its successors-in title; or
- (b) the municipal manager of HGDM, or
- (c) an authorised official or agent of the municipality acting in terms of the relevant municipality's delegations framework.

"Municipal council" means a municipal council for HGDM as referred to in section 157(1) of the Constitution of the Republic of South Africa, 1996.

"Municipal services" means, for purposes of these by-laws, services provided by a municipality, including refuse removal, water supply, sanitation, electricity services and rates.

"occupier" Includes any person who occupies any, or any part of any, land, building, structure or premises without regard to the title under which he or she occupies It or them, and includes any person who, for someone else's remuneration or reward, allows a lodger or tenant, or any other similar person, to use or occupy any, or any part of any, land, building, structure or premises;

"on-site sanitation services" means any sanitation services other than water borne sewerage disposal through a sewerage disposal system.

No. 2727 21

"owner" means-

- (a) the person is whose name the ownership of the premises is registered from time to time or his agent.
- (b) where the registered owner of the premises Is Insolvent or deceased, or for any reason lacks legal capacity, or Is under any form of legal disability, that has the effect of preventing him from being able to perform a legal act on his own behalf, the person In whom the administration and control of such premises Is vested as curator, trustee, executor, administrator, judicial manager, liquidator or other legal representative;
- where the municipality is unable to determine the identity of the owner,
 a person who has a legal right in, or the benefit of the use of, any
 premises, building, or any part of a building, situated on them.
- (d) where a lease has been entered Into for a period of 30 (thirty) years or longer, or for the natural life of the lessee or any other person mentioned in the lease, or is renewable from time to time at the will of the lessee indefinitely or for a period or periods which, together with the first period of the lease, amounts to 30 years, the lessee or any other person to whom he has ceded his right title and Interest under the lease, or any gratuitous successor to the lessee;
- (e) in relation to-
 - (i) a piece of land delineated on a sectional plan registered in terms of the Sectional Titles Act, 95 of 1986, the developer or the body corporate in respect of the common property, or
 - (ii) a section as defined in the Sectional Titles Act, the person in whose name such section is registered under a sectional title deed and includes the lawfully appointed agent of such a person; or
 - (iii) a person occupying land under a register held by a tribal authority or in accordance with a sworn affidavit made by a tribal authority.

"person" means any person, whether natural or juristic.

"plumber" means a person who has passed a qualifying Trade Test in Plumbing or has been Issued with a certificate of proficiency in terms of the Manpower Training Act 56 of 1981 or such other qualification as may be required under national, provincial or local legislation.

"pollution" means the introduction of any substance into the water supply system, a water installation or a water resource that may make the water harmful to health or environment or impair its quality for the use for which it is normally intended.

"pre-payment meter" is a measuring device that Includes a mechanism that limits the volume of water supplied through the measuring device to a free basic amount per month and an amount in excess of the free basic amount in proportion to the amount pre-paid by the customer.

"premises" means any piece of land, the external surface boundaries of which are delineated on—

- (a) a general plan or diagram registered in terms of the Land Survey Act 8 of 1997 or in terms of the Deeds Registries Act 47 of 1937
- (b) a sectional plan registered in terms of the Sectional Titles Act 95 of 1986; or
- (C) a register held by a tribal authority or in accordance with a sworn affidavit made by a tribal authority.

'prescribed' means adopted by the Municipal Council by means of a Council resolution.

"Professional engineer" means a person registered in terms of the Engineering Profession Act, 2000 as a professional engineer.

"Public notice" means publication in the media including one or more of the following:

- (a) publication of a notice, In the official languages determined by the municipal council:
 - (i) in any local newspaper or newspapers circulating in the area of supply of the municipality.

- (ii) in the newspaper or newspapers circulating in the area of supply of the municipality determined by the municipal council as a newspaper of record; or
- (iii) on the official website of the municipality.
- (iv) by means of radio broadcasts covering the area of supply of the municipality.
- (b) displaying a notice in or at any premises, office, library, or pay-point of either the municipality, or of Its authorised agent, to which the public has reasonable access; and
- (c) communication with customers through public meetings and ward committee meetings.

"SANS" means the South African National Standard.

"Sanitation services" has the same meaning assigned to It In terms of the Act and includes for purposes of these by-laws the disposal of industrial effluent.

"Sanitation system" means the structures, pipes, valves, pumps, meters or other appurtenances used in the conveyance through the sewer reticulation system and treatment at the sewage treatment plant under the control of the municipality and which may be used by it in connection with the disposal of sewage.

"Septic tank" means a watertight tank designed to receive sewage and to affect the adequate decomposition of organic matter in sewage by bacterial action.

"sewage" means wastewater, industrial effluent, standard domestic effluent and other liquid waste, either separately or in combination, but shall not Include storm water.

"sewer" means any pipe or conduit which is the property of or is vested in the municipality and which may be used for the conveyance of sewage from the connecting sewer and shall not include a drain as defined.

"standpipe" means a tap and associated fittings that is free standing and is located outside of any structure.

"Standard domestic effluent" means domestic effluent with the characteristics normally associated with sewage discharges from domestic premises within the jurisdiction of the municipality but shall not include industrial effluent.

"stormwater" means water resulting from natural precipitation or accumulation and Includes rainwater, subsoil water or spring water.

"tap" means water fitting at an outlet of a water installation that controls the discharge of water from a water installation.

"Trade premises" means premises upon which industrial effluent is produced.

"trap" means a pipe fitting or portion of a sanitary appliance designed to retain water seal which serves as a barrier against the flow of foul air or gas, in position.

"Unauthorised connection" means; but is not limited to.

- a) A connection which has not been approved.
- b) A connection which was made by an unauthorised person.
- c) A connection which has been made with unapproved fittings.
- d) A connection which is providing services for an unapproved use.

"Unauthorised service" means the receipt, use or consumption of any municipal service which is not in terms of an agreement with, authorised or approved by the municipality.

"water installation" means the pipes and water fittings which are situated on any premises and ownership thereof vests In the owner thereof and is used or intended to be used in connection with the use of water on such premises, and includes a pipe and water fitting situated outside the boundary of the premises, which either connects to the connection pipe relating to such premises or is otherwise laid with the permission of the municipality;

"Water services" means water supply services and sanitation services.

"Water supply services" has the same meaning assigned to It In terms of the Water Services Act and includes for purposes of these by-laws water for industrial purposes and fire extinguishing services.

"Water supply system" means the structures, aqueducts, pipes, valves, pumps, meters or other apparatus relating thereto of which the ownership vests in the municipality and which are used or intended to be used by it in connection with the supply of water, and includes any part of the system; and

"Working day" means a day other than a Saturday, Sunday, or public holiday.

CHAPTER 2: APPLICATION FOR WATER SERVICES

2. Application for water services

- 1. Water services rendered to a customer by the municipality are subject to the municipal by-laws relating to credit control and debt collection.
- 2. No person shall be provided with access to water services unless

application has been made to, and approved by, the Municipality on the

form prescribed in terms of the municipality's by-laws relating to credit

control and debt collection.

- The Municipality must on application for the provision of water services by a consumer inform that consumer of the different levels of services available and the prescribed fee or charges associated with each level of services.
- 4. A consumer must elect the available level of services to be provided.
- 5. A consumer may at any time apply to alter the level of services elected in terms of the agreement entered into, provided that such services are available and that any costs and expenditure associated with altering the level of services will be payable by the consumer.
- 6. An application agreed to by the Municipality shall constitute an agreement between the Municipality and the applicant, and such agreement shall take

effect on the date referred to or stipulated in such agreement.

- 7. A consumer shall be liable for all the prescribed fees or charges in respect of water services rendered to him or her until the agreement has been terminated in accordance with these By-laws or until such time as any arrears have been paid.
- 8. In preparing an application form for water services the Municipality will

endeavour to ensure that the document and the process of interaction with the owner, consumer or any other person making application are understood by that owner, consumer or other person. In the case of illiterate or similarly disadvantaged persons, the Municipality will take reasonable steps to ensure that the person is aware of and understands the contents of the application form.

CHAPTER 3: SERVICE LEVELS

- 3. Service Levels
- (1) The municipality may, from time to time, and in accordance with national policy, but subject to principles of sustainability and affordability, by public notice, determine the service levels it is able to provide to customers.
- (2) The municipality may in determining service levels differentiate between types of customers, domestic customers, geographical areas, and socio-economic areas.
- (3) The following levels of service may, subject to subsection (1), be provided by the municipality on the promulgation of these by-laws:

3.1. SERVICE LEVEL 1

This level applies to Urban areas with high level of services, where,

a metered pressured water connection with an individual connection to the municipality's sanitation system—

- (i) installed against payment of the relevant connection charges.
- (ii) provided against payment of prescribed charges; and
- (iii) with the water and drainage installations maintained by the customer.

3.2. SERVICE LEVEL 2

This level applies to small development nodes with basic level of services to high level of services where,

- (a) Yard connection not connected to any water installation and an individual connection to the municipality's sanitation system—
 - (i) consisting of a metered standpipe on a premises not connected to any water installation and a pour-flush toilet pan, wash-trough and suitable toilet top structure connected to the municipality's sanitation system,
 - (ii) installed against payment of the relevant connection charges.
 - (iii) provided against payment of prescribed charges; and
 - (iv) with the water and drainage installations maintained by the customer.

3.3. SERVICE LEVEL 3

This level of service applies to areas with basic level of services or backlogs or experiencing chronic water shortage due to poor water sources where,

- (a) Communal water supply services and on-site sanitation services—
- (i) constituting the minimum level of service provided by the municipality.
- (ii) consisting of reticulated standpipes or stationery water tank serviced either through a network pipe or a water tanker located within a reasonable walking distance from any household with a Ventilated Improved Pit latrine located on each premises with premises meaning the lowest order of visibly demarcated area on which some sort of informal dwelling has been erected.
- (iii) installed free of charge.

CHAPTER 4: CONDITIONS FOR WATER SUPPLY SERVICES

Part 1: Connection to Water Supply System

4. Provision of Water Supply Connection Pipe

(1) If an agreement for water supply services in respect of premises has been concluded in accordance with the municipality's by-laws relating to credit control and debt collection and no connection pipe exists in respect of the premises, the owner shall make application on the approved form and pay the prescribed charge for the Installation of such a pipe.

- (2) If an application is made for water supply services, in accordance with the municipality's by-laws relating to credit control and debt collection, which are of such an extent or so situated that It is necessary to extend, modify or upgrade the water supply system in order to supply water to the premises, the municipality may agree to the extension provided that the owner shall pay for the cost of the extension, as determined by the municipality.
- (3) Only the municipality may Install a connection pipe, but the owner may connect the water installation to the connection pipe.
- (4) No person may commence any development on any premises zoned for a level of service other than a communal level of service unless the municipality has Installed a connection pipe and water meter.

5. Location of Water Connection Pipe

- (1) A water connection pipe provided and installed by the municipality shall-
 - (a) be located in a position determined by the municipality and be of a suitable size as determined by the municipality.
 - (b) terminate at—
 - the boundary of the land owned by or vested in the municipality, or over which it has a servitude or other right; or
 - (ii) at the outlet of the water meter or isolating valve if it is situated on the premises.
- (2) The municipality may on application agree, subject to such conditions as the municipality may Impose, to a connection to a main other than that which Is most readily available for the provision of water supply to the premises; provided that the applicant shall be responsible for any extension of the water Installation to the connecting point designated by the municipality and for obtaining at his cost, any servitudes over other premises that may be necessary,
- (3) The prescribed connection charge must be paid before a connection is made to the connection pipe.

6. Provision of Single Water Connection for Supply to Several Customers on the Same Premises

- 6.1. Only one connection pipe to the water supply system may be provided for the supply of water to any premises, irrespective of the number of accommodation units, business units or customers located on such premises.
- 6.2. Where the owner, or the person having the charge or management of any premises on which several accommodation units are situated, requires the supply of water to such premises for the purpose of supply to the different accommodation units, the municipality may, in its discretion, provide and install either—

(a) a single measuring device in respect of the premises as a whole or any number of such accommodation units; or

(b) a separate measuring device for each accommodation unit or any number thereof.

6.3. Where the engineer has installed a single measuring device as contemplated in subsection (2) (a), the owner or the person having the charge or management of the premises, as the case may be—

(a) must install and maintain on each branch pipe extending from the connection pipe to the different accommodation units—

- i. a separate measuring device; and
- ii. an isolating valve; and
- iii. will be liable to the municipality for the charges for all water supplied to the premises through such a single measuring device, irrespective of the different quantities consumed by the different customers served by such measuring device.
- 6.4. Where premises are supplied by a number of connection pipes, the engineer may require the owner to reduce the number of connection points and alter his water installation accordingly.

7. Interconnection between premises or water installations

- 7.1. An owner of premises must ensure that no interconnection exists between
 - a) the water installation on his or her premises and the water installation on any other premises; or
 - b) where several dwelling or business units are situated on

the same premises, the water installations of such units,

Unless he or she has obtained the prior written consent of the municipality and complies with any conditions that may have been imposed.

8. Disconnection of Water Installation from the Connection Pipe

- 8.1. The municipality may disconnect a water installation from the connection pipe and remove the connection pipe on termination of an agreement for the provision of water supply services in accordance with the municipality's by-laws relating to credit control and debt collection.
- 8.2. The municipality may at the written request of the consumer disconnect the supply of water to the consumer's premises on a date specified by the consumer and reconnection may only take place they if:
 - (a) the consumer has requested reconnection from a specified date, in writing.
 - (b) Has, prior to the restoration of the water supply, paid the actual cost plus 10% for the cutting off of the supply of water, and for its restoration.
- 8.3. The municipality may on its own accord disconnect a water installation from the connection pipe and remove the connection pipe if the building on the premises concerned has been demolished.

9. WATER SUPPLIED FROM A HYDRANT

9.1. The Council may authorise a temporary supply of water to be taken from one or more fire hydrants specified by it, subject to such conditions and for such period

as may be generally prescribed or specifically imposed by it in respect of such supply.

- 9.2. Except in an emergency, a person who requires a temporary supply of water referred to in subsection (1) must apply therefor.
- 9.3. The municipality may, for the purpose of supplying water from a hydrant, provide a portable water meter to be returned to the municipality on termination of the temporary supply, which portable meter and all other fittings and apparatus used for the connection of the portable water meter to a hydrant remains the property of the municipality and will be provided subject to any conditions imposed by the municipality.

Part 2: Standards

10. Quantity, Quality and Pressure

Water supply services provided by the municipality must comply with the Compulsory National Standards and Measures to Conserve Water Published under GN R509 In GG 22355 of 8 June 2001.

11. Testing of Pressure in Water Supply Systems

The municipality may, on application by an owner and on payment of the prescribed charge, record and furnish the owner with the minimum and maximum pressure recorded in the water supply system relating to his premises over such period as the owner may request.

12. Pollution of Water

 An owner shall provide and maintain effective measures to prevent the entry of any substance or matter, which may be a danger to health or adversely affect the portability of water or affect its fitness for use, in—

- (a) the water supply system or plant; and
- (b) any part of the water installation on his or her premises.
- 2. No person shall, in respect of any stream, reservoir, or other place which forms part of the water supply services works:
 - a) Bathe or wash, dispose of or cause or permit to enter therein any animal.
 - b) Throw any rubbish, dirt, filthy or other deleterious matter therein, or wash or cleanse therein any cloth, wool, leather or skin of any animal, clothes or other matter, or
 - c) Cause or permit the water of any sink, sewer, drain, boiler or any other unclean water or liquid for the control of which they are responsible, to run or be brought therein, or do any other act, with the result that water intended for consumers may be polluted.
 - d) Connect to or disconnect the water supply infrastructure, without the permission of the Municipality, causing possible entry of foreign matter into the system, which may result in the pollution of water intended for human consumption.

13. Water Restrictions

- The municipality may for purposes of water conservation or where, in its opinion, drought conditions are imminent or existing, by public notice—
 - (a) prohibit or restrict the consumption of water in the whole or part of its area of jurisdiction—
 - (i) in general, or for specified purposes.
 - (ii) during specified hours of the day or on specified days; and
 - (iii) In a specified manner; and
 - (b) determine and impose-
 - (i) a restriction on the quantity of water that may be consumed over a specified period.

- (ii) charges additional to those prescribed in respect of the supply of water in excess of the restricted quantity; and
- (iii) a general surcharge on the prescribed charges in respect of the supply of water; and
- (c) impose restrictions or prohibitions on the use or manner of use or disposition of an appliance by means of which water is used or consumed, or on the connection of such appliances to the water Installation.
- (2) The municipality may restrict the application of the provisions of a notice contemplated by sub-section (1) to specified areas and categories of customers or users of premises, and activities, and may permit deviations and exemptions from, and the relaxation of, any of its provisions where there Is reason to do so.
- (3) The municipality—
 - (a) may take, or by written notice require a customer at his own expense to take, such measures, including the Installation of water saving devices, as may In Its opinion be necessary to ensure compliance with a notice published in terms of sub-section (1); or
 - (b) may, subject to notice, and for such period as it may consider fit, restrict the supply of water to any premises in the event of a contravention of these by-laws that takes place on or in such premises or a failure to comply with the terms of a notice published in terms of sub-section (1); and
 - (c) shall where the supply has been discontinued, restore it only when the prescribed charge for discontinuation and reconnecting the supply has been paid.

14. Specific Conditions of Supply

- (1) The granting of a supply of water by the municipality shall not constitute an undertaking by it to maintain at any time or any point in its water supply system—
 - (a) an uninterrupted supply, subject to the provisions of regulations 4 and 14 of Regulation 22355 promulgated in terms of the Act on 8 June 2003; or Page | 25

- (b) a specific pressure or rate of flow in such supply other than requires in terms of regulation 15(2) of Regulation 22355 promulgated in terms of the Act on 8 June 2003,
- (2) The municipality may, subject to the provisions of sub-section (1) (b), specify the maximum pressure to which water will be supplied from the water supply system.
- (3) The municipality may, in an emergency or during maintenance, interrupt the supply of water to any premises without prior notice.
- (4) If in the opinion of the municipality the consumption of water by a customer adversely affects the supply of water to another customer, it may apply such conditions or restrictions as it may consider fit, to the supply of water to customer in order to ensure a reasonable supply of water to the other customer and must notify that customer about the restrictions.
- (5) The municipality shall not be liable for any damage to property caused by water flowing from any water installation that is left open when the water supply is reinstated, after an interruption in supply.
- (6) Every steam boiler, hospital, industry and any premises which requires, for the purpose of the work undertaken on the premises, a continuous supply of water shall have a storage tank, which must comply with the specification for water storage tanks as stipulated in SANS 0252 Part 1, with a capacity of not less than 24 hours water supply calculated as the quantity required to provide the average daily consumption, where water can be stored when the continuous supply Is disrupted.
- (7) No customer shall resell water supplied to him by the municipality, unless approved by the municipality, and only subject to the maximum prescribed reselling price and such other conditions that the municipality may impose.

Part 3: Measurement

15. Measurement of Quantity of Water Supplied

- 1. The municipality-
 - (a) shall provide either a credit meter or a pre-payment meter on every new water supply connection pipe used to supply water to a customer,
 - (b) shall progressively fit a credit meter or a pre-payment meter on every existing water supply connection pipe used to supply water to a customer; and
 - (c) may provide a credit meter or a pre-payment meter on a water supply connection pipe used for a communal water supply.
- 2. The municipality may replace a credit meter with a prepayment meter as a means of limiting the flow to a customer who is in arrears, after meeting the notice requirements provided for in the municipal by-laws relating to credit control and debt collection.
- 3. The municipality shall, at regular Intervals, record the quantity of water that was supplied through a credit meter.
- 4. Any water meter and its associated apparatus through which water is supplied to a customer by the municipality, shall be provided and installed by the municipality, shall remain its property and may be changed and maintained by the municipality when it considers it necessary to do so.
- 5. The municipality may install a water meter, and its associated apparatus, at a point on the water Installation Instead of or in addition to installing a meter on the water connection pipe.
- 6. If the municipality installs a measuring device together with its associated apparatus on a water Installation, the owner shall—
 - (a) provide a place satisfactory to the municipality in which to install it.
 - (b) ensure that unrestricted access Is available to it at all times.
 - (c) be responsible for Its protection and be liable for the costs arising from damage to it, excluding damage arising from normal fair wear and tear.
 - (d) ensure that no connection is made to the pipe in which the measuring device Is installed between the measuring device and the connection pipe serving the installation.

- (e) make provision for the drainage of water which may be discharged from the pipe, in which the measuring device is installed, In the course of work done by the municipality on the measuring device; and
- (f) not use, or permit to be used on any water Installation, any fitting, machine or appliance which causes damage or which, in the opinion of the municipality, is likely to cause damage to any meter.
- 7. No person other than the municipality shall—
 - (a) disconnect a water meter and its associated apparatus from the pipe on which they are installed.
 - (b) break a seal which the municipality has placed on a meter; or
 - (C) in any other way interfere with a water meter and its associated apparatus.
- 8. If the municipality considers that, in the event of the measuring device being a meter, the size of the meter is unsuitable by reason of the quantity of water supplied to premises, it may install a meter of such size as it may deem necessary and may recover from the owner of the premises concerned the prescribed fees for the installation of the replacement meter.
- 9. The municipality may, at the owner's expense, install or require the installation, of a measuring device to each business or dwelling unit on any premises, if such units are in separate occupancy, for use in determining the quantity of water supplied to each such unit: Provided that where a fixed quantity water delivery system is used, a single measuring device may be used to supply more than one unit.
- 10. Failure by the municipality to comply with the period of 180 days referred to in subsection (1), will not disentitle the Council from recovering any monies due to it by a consumer.

16. Measuring of Water Supply to Several Customers on the Same Premises

- (1) Where water is supplied to any premises on which several occupiers are located, the municipality may, in Its discretion, provide, and install either—
 - (a) a single water meter in respect of the premises as a whole or any number of such occupiers; or
 - (b) a separate water meter for each occupier or any number thereof; or
 - (c) a bulk meter supplying all Individual meters.
- (2) Where the municipality has Installed more than one meter, there shall be a separate agreement for water supplied through each meter in terms of the credit control and debt collection by-laws.

17. Quantity of Water Supplied to Customer

(1) For the purposes of ascertaining the quantity of water that has been measured by a measuring device that has been installed by the municipality and that has been supplied to a customer over a specific period, it will, for the purposes of these by-laws, be presumed except in any criminal proceedings, unless the contrary is proved, that—

(a) the quantity, where the measuring device designed to provide an uncontrolled volume of water, is the difference between measurements taken at the beginning and end of that period;

(b) the quantity, where the measuring device designed to provide a controlled volume of water, is the volume dispensed by the measuring device;

(c) the measuring device was accurate during that period; and

(d) the entries in the records of the municipality were correctly made; and

(e) if water is supplied to, or taken by, a customer without having passed through a measuring device, the estimate by the municipality of the quantity of that water shall be presumed, except in any criminal proceedings, to be correct unless the contrary is proved.

(2) Where water supplied by the municipality to any premises is in any way taken by the customer without the water passing through any measuring device

provided by the municipality, the municipality may, for the purpose of rendering an account, estimate, in accordance with subsection (1).

- (3) the quantity of water supplied to the customer during the period that water is so taken by the customer. For the purposes of subsection (2), an estimate of the quantity of water supplied to a customer shall, as the municipality may decide, be based either on—
 - a) the average monthly consumption of water on the premises recorded over three succeeding measuring periods after the date on which an irregularity referred to in subsection (2) has been discovered and rectified, or
 - b) the average monthly consumption of water on the premises during any three consecutive measuring periods during the twelve months immediately before the date on which an irregularity referred to in sub-section (2) was discovered.
- (4) Nothing in these by-laws shall be construed as imposing on the municipality an obligation to cause any measuring device installed by the municipality on any premises to be measured at the end of every month or any other fixed period, and the municipality may charge the customer for an average consumption during the interval between successive measurements by the measuring device.
- (5) Until the time when a measuring device has been installed in respect of water supplied to a customer, the estimated or shared consumption of that customer during a specific period, must be based on the average consumption of water supplied to the specific supply zone within which the customer's premises are situated.
- (6) Where in the opinion of the municipality it is not reasonably possible or cost effective to measure water that is supplied to each customer within a determined supply zone, the municipality may determine a tariff or charge based on the estimated or shared consumption of water supplied to that supply zone.
- (7) The municipality must within seven days, on receipt of a written notice from the customer and subject to payment of the determined charge, measure the quantity of water supplied to the customer at a time, or on a day, other than that upon which it would normally be measured.

(8) If a contravention of subsection (7) occurs, the customer must pay to the municipality the cost of whatever quantity of water was, in the opinion by the municipality, supplied to him.

18. Special Measurement

- (1) If the municipality requires, for purposes other than charging for water consumed, to ascertain the quantity of water which is used in a part of a water installation, the municipality may, after written notice and at its own cost, install a water meter at any point in the water installation that it may specify.
- (2) The installation of a measuring device referred to in subsection (1), its removal, and the restoration of the water installation after such a removal shall be carried out at the expense of the municipality.

19. No reduction of Amount Payable for Water Wasted

A customer shall not be entitled to a reduction of the amount payable for water wasted or lost in a water installation.

Part 4: Audit

20. Water Audit

- 1) The municipality may require a customer to undertake a water audit at the customer's own cost.
- 2) The audit may include a report on the following
 - (a) the amount of water used during the financial year of the municipality.
 - (b) the amount paid for water during the financial year of the municipality.
 - (c) the number of people living on the stand or premises.
 - (d) the number of people permanently working on the stand or premises.
 - (e) the seasonal variation in demand through monthly consumption figures for the financial year of the municipality.
 - (f) the water pollution monitoring methods.
 - (g) the current initiatives for the management of the demand for water.

- (h) the plans to manage the demand for water.
- (i) a comparison of the report with any report that may have been made during the previous three years.
- (j) estimates of consumption by various components of use; and
- (k) a comparison of the above factors with those reported in each of the previous three years, where available.

Part 5: Installation Work

21. Approval of Installation Work

- (1) An owner must obtain the municipality's approval prior to doing installation work; provided that approval shall not be required in the case of water installations in dwelling units or installations where no fire installation is required in terms of SANS 0400 or in terms of any Municipal by-laws, or for the repair or replacement of an existing pipe or water fitting.
- (2) Application for the approval referred to in sub-section (1) shall be made on an approved form and shall be accompanied by—
 - (a) the prescribed charge, if applicable; and
 - (b) copies of the drawings as may be determined by the municipality, giving information in the form required by Clause 4,1.1 of SANS Code 0252: Part 1.
 - (c) a certificate certifying that the installation has been designed in accordance with SANS Code 0252: Part I by a professional engineer.
- (3) The municipality may specify the validity period for any approval to do installation work.
- (4) A complete set of approved drawings of the installation work must be available at the site of the work at all times until the work has been completed.
- (5) If installation work has been done in contravention of sub-section (1) or(2), the municipality may on notice order the owner—

- (a) to rectify the contravention within a specified period.
- (b) If work is in progress, to cease the work; and
- (c) to remove all such work which does not comply with these by-laws.

22. Persons Permitted to do Installation and Other Work

- (1) Only a plumber, a person working under the control of a plumber, or another person authorised in writing by the municipality, shall be permitted to.
 - (a) do Installation work other than the replacement or repair of an existing pipe or water fitting.
 - (b) replace a fixed water heater or its associated protective devices.
 - (c) inspect, disinfect and test a water installation, fire Installation or storage tank.
 - (d) service, repair or replace a back-flow preventer; or
 - (e) install, maintain or replace a meter provided by an owner in a water installation.
- (2) No person shall require or engage a person who is not a plumber to do the work referred to in sub-section (1).
- (3) Notwithstanding the provisions of sub-section (1), the municipality may permit a person who is not a plumber to do installation work on his own behalf on premises owned and occupied solely by himself and his immediate household, provided that such work must be inspected and approved by a plumber at the direction of the municipality.

23. Provision and maintenance of water installations.

(1) An owner must provide and maintain his water installation at his own cost and except where approved by the municipality, must ensure that the installation is situated within the boundary of his premises.

- (2) An owner must install an isolating valve at a suitable point on the service pipe immediately inside the boundary of the property in the case of a meter installed outside the boundary, and in the case of a meter installed on the premises at a suitable point on his service pipe.
- (3) Before doing work in connection with the maintenance of a portion of his water installation, which is situated outside the boundary of his premises, an owner shall obtain the written consent of the municipality or the owner of the land on which the portion is situated, as the case may be.

24. Technical requirements for a water installation and an electrical storage water heater

All water installations shall comply with SANS 0252 Part 1 and all fixed electrical storage water heaters shall comply with SANS 0254.

25. Use of pipes and water fittings to be approved.

- No person shall, without the prior approval of the municipality, install or use a pipe or water fitting in a water installation unless it—
 - (a) bears the standardisation mark of the South African Bureau of Standards in respect of the relevant SANS specification issued by the Bureau.
 - (b) bears a certification mark issued by the South African Bureau of Standards to certify that the pipe or water fitting complies with a SANS Mark specification, or a provisional specification issued by the SANS; or
 - (c) is on a schedule of pipes and fittings specifically approved by the municipality.
- (2) The municipality may, in respect of any pipe or water fitting whether or not certified by SANS or whether or not it Is included on a schedule of pipes and fittings specifically approved by the municipality, impose such conditions, as it may consider necessary in respect of the use or method of Installation.

(3) The municipality may sell copies of the schedule of specifically approved pipes and fittings as well as its conditions of use and installation at the prescribed charge.

26. Labelling of Terminal Water Fittings and Appliances

All terminal water fittings and appliances using or discharging water shall be marked, or have included within its packaging, the following information:

- (a) the range of pressure in kPa over which the water fitting or appliance is designed to operate.
- (b) The flow rate, in litres per minute, related to the design pressure range, provided that this information shall be given for at least the following pressures:
 - i 20 kPa,
 - ii 100kPa and
 - iii 400 kPa.

27. Water Demand Management

- In any water installation where the dynamic water pressure is more than 200 kPa at a shower control valve, and where the plumbing has been designed to balance the water pressures on the hot and cold water supplies to the shower control valve, a shower head with a maximum flow rate of greater than 10 litres per minute must not be installed.
- 2. The maximum flow rate from any tap installed on a wash hand basin must not exceed 6 litres per minute.

PART 6: Communal Water Supply Services

28. Provision of Water Supply to Several Consumers

 The Municipality may install a communal standpipe for the provision of water supply services to several consumers at a location it considers appropriate, provided that a majority of consumers, who in the opinion of the Municipality, constitute a substantial majority, and to whom water services will be provided by the standpipe, has been consulted by him or the municipality.

2. The Municipality may provide communal water supply services through a communal installation designed to provide a controlled volume of water to several consumers.

Part 7: Temporary Water Supply Services

29. Water supplied from a hydrant.

- (1) The municipality may approve a temporary supply of water from one or more fire hydrants specified by it, subject to such conditions imposed by it and for any period and on payment of such prescribed charges, including a deposit.
- (2) Application for such a water supply from a fire hydrant must be made on an approved form.
- (3) The municipality shall install a water meter and the fittings necessary to enable the temporary supply of water from a fire hydrant on payment of the prescribed deposit.
- (4) The water meter and fittings provided by the municipality for the temporary supply of water from a fire hydrant remain the property of the municipality.

Part 8: Boreholes

30. Notification of Boreholes

- (1) No person may sink a borehole on premises situated in a dolomite area, and before sinking a borehole, a person must determine if the premises on which the borehole is to be sunk are situated within a dolomite area.
- (2) The municipality may, by public notice, require—
 - (a) the owner or occupier of any premises to register the borehole on an approved form and to provide it with such information about the borehole that it may require; and
 - (b) that the sinking of a borehole may not commence without the prior approval of the municipality.

- (3) The municipality may require the owner or occupier of any premises who applies to sink a borehole, to undertake an environmental impact assessment of the intended borehole, before granting approval for the borehole.
- (4) The municipality may by notice to an owner or occupier or by public notice, require an owner or occupier who has an existing borehole that is used for water supply services to—
 - (a) obtain approval from it for the use of a borehole for potable water supply services in accordance with sections 6, 7 and 22 of the Act; and
 - (b) the municipality may impose conditions in respect of the use of a borehole for potable water services.

Part 9: Fire Extinguishing Connections and Installations

31. Fire Extinguishing Connections

- The municipality may at its sole discretion grant or refuse an application for the connection of a fire extinguishing installation to the municipality's main and may at its sole discretion impose conditions for such a connection.
- 2) No water connection shall be made to any fire extinguishing Installation until the municipality has approved that the Installation complies with the requirements of these and any other by-laws of the municipality.
- 3) If in the municipality's opinion a fire extinguishing installation is not being properly maintained or is being used for purpose other than for fire extinguishing, the municipality may on 14 (fourteen) working days' notice order the Installation to be disconnected from the main or may itself disconnect it at the customer's expense.
- A fire extinguishing Installation must comply with the provisions of SANS Code 0252-1: 1994 or any revision or substitution thereof.
- 5) No new fire extinguishing installation may share a connection with a water supply installation unless otherwise approved by the municipality, and subject to any conditions that the municipality may impose.

- 6) Every connection pipe to a fire extinguishing installation must be fitted with valves and a water meter which shall be:
 - (a) supplied by the municipality at the expense of the owner of the premises; and
 - (b) installed in such a position as may be determined by the municipality.
- 7) The municipality does not guarantee any minimum or maximum pressure at any time in any connection used for fire extinguishing purposes.
- 8) The pipe leading from a header tank to a fire extinguishing sprinkler installation may be in direct communication with the main, provided that. such a pipe must be equipped with a reflux valve which, if for any reason the pressure in the main falls or is reduced, will prevent backflow from the header tank to the main.
- 9) Where a fire extinguishing sprinkler installation is provided with a duplicate supply from a separate main, each supply pipe must be equipped with a reflux valve situated within the premises.

Part 10: Commercial water services

 Every commercial industry or institution which require, for the purpose of the work undertaken on the premises, a continuous supply of water shall have a storage tank, which must comply with the specification for water storage tanks as stipulated in SANS 0252 Part 1, with a capacity of not less than 24 hours water supply calculated as the quantity required to provide the average daily consumption, where water can be stored when the continuous supply is disrupted.

2. Protection of water supply system

The owner shall take such measures as may be required by the Municipality to prevent the backflow of water from the water installation to the water supply system in the case of—

- (a) a fire or combined installation on premises; and
- (b) a general installation serving the following activities—
 - (i) medical treatment of people or animals;

- (ii) medical, pharmaceutical or chemical research and manufacturing;
- (iii) agriculture, including dairies and nurseries;
- (iv) photographic processing;
- (v) laundering and dry-cleaning;
- (vi) metal plating;
- (vii) treatment of skins and hides;
- (c) a general installation serving-
 - (i) mortuaries;
 - (ii) abattoirs;
 - (iii) sewage purification works;
 - (iv) refuse processing plants;
 - (v) oil processing and storage facilities;
 - (vi) wineries, distillers, breweries, yeast and cold drink factories;
 - (vii) car washes, taxi ranks, gardens, public toilets, sports facilities; or (viii) any other premises on which an activity is carried out which in the opinion of the Municipality is likely to cause a danger to health or affect the potability of water in the event of a substance resulting from such activity entering the water supply system.

32. Use of Water from a Fire Installation Connection

- (1) A connection pipe for the sole purpose of fire extinguishing services may only be used for extinguishing fires or for servicing and testing the fire extinguishing Installation and no water may be taken for any other purpose.
- (2) Except where a system Is a combined fire extinguishing and general water supply installation with a combination meter, all private hydrants and hose-reels must be sealed by the municipality and the seals must not, except for the purposes of opening the hydrant or using the hose when there is a fire be broken by any person other than by the municipality in the course of servicing and testing.

- (3) The owner must give the municipality at least 48 hours' notice prior to a fire extinguishing installation being serviced and tested.
- (4) The cost of resealing fire hydrants and fire hose-reels shall be borne by the owner except when the seals are broken by the municipality's authorised officers or agents for testing purposes.
- (5) Any water consumed through a fire installation or sprinkler system shall be paid for by the owner at the charges determined by the municipality.

CHAPTER 5: CONDITIONS FOR SANITATION SERVICES

Part 1: Connection to Sanitation System

33. Obligation to Connect to Sanitation System

- (1) All premises on which sewage is produced must be connected to the municipality's sanitation system if a connecting sewer is available, unless the municipality has approved the use of on-site sanitation services either for the individual premises or for a specified area.
- (2) The municipality may, by notice, order the owner of premises not connected to the municipality's sanitation system to connect to the sanitation system.
- (3) An owner of any premises who connects the premises to the municipality's sanitation system must inform the municipality in writing of any sanitation services, provided by the municipality on the site, which will no longer required as a result of the connection to the sanitation system,
- (4) The owner of premises will be liable for any charge payable in respect of sanitation services on the site, until an agreement for rendering those services has been concluded in accordance with the municipality's by-laws relating to credit control and debt collection.
- (5) If the owner fails to connect the premises to the sanitation system after having had a notice in terms of sub-section (2) the municipality, notwithstanding any other action that it may take in terms of these bylaws, may impose the prescribed penalty.

34. Provision of Connecting Sewer

- (1) If an agreement for sanitation services in respect of premises has been concluded in accordance with the municipality's by-laws relating to credit control and debt collection and no connecting sewer exists in respect of the premises, the owner shall make application on the approved form, and pay the prescribed tariffs and charges for the installation of a connecting sewer.
- (2) If an application is made for sanitation services which are of such an extent or so situated that it will become necessary to extend, modify or upgrade the sanitation system in order to provide sanitation services to any premises, the municipality may require the owner to pay for the cost, as determined by the municipality, of the extension, modification or upgrading of the services.
- (3) Only the municipality may install a connecting sewer; but the owner may connect the sanitation Installation to the connection pipe.
- (4) No person may commence any development on any premises that must be connected to the municipality's sanitation system unless the municipality has installed a connecting sewer.

35. Location of Connecting Sewer

- A connecting sewer that has been provided and installed by the municipality must—
 - (a) be located in a position determined by the municipality and be of a suitable size determined by the municipality; and
 - (b) terminate at—
 - (I) the boundary of the premises; or
 - (il) at the connecting point if it is situated on the premises.
- (2) The municipality may on the application of the owner, approve, subject to any conditions that it may impose, a connection to a connecting sewer other than one that Is most readily available for the provision of sanitation services to the premises; In which event the owner shall be responsible for any extension of the drainage installation to the connecting point designated by the municipality and Page | 41

for obtaining, at his own cost, any servitude over other premises that may be necessary.

- (3) Where an owner is required to provide a sewage lift as provided for in terms of the Building Regulations, or the premises are at a level where the drainage installation cannot discharge into the sewer by gravitation, the rate and time of discharge into the sewer must be approved by the municipality.
- (4) The prescribed connection charges must be paid before a connection to the connecting sewer may be made.
- 36. Provision of one connecting sewer for several customers on same premises
- Unless otherwise approved, only one connecting sewer to the sanitation system may be provided for the disposal of sewage from any premises.
- (2) Where the provision of more than one connecting sewer is approved by the municipality, the prescribed tariffs and charges for the provision of a connecting sewer are payable in respect of each sewage connection so provided.

37. Interconnection between Premises

An owner of premises must ensure, unless he has obtained the prior approval of the municipality and complies with any conditions that it may have imposed, that no interconnection exists between the drainage installation on his premises and the drainage installation on any other premises.

38. Disconnection of Connecting Sewer

The municipality may disconnect a drainage installation from the connection pipe and remove the connection pipe on the termination of an agreement for the provision of water supply services in accordance with the municipality's by-laws relating to credit control and debt collection.

Part 2: Standards

39. Standards for Sanitation Services

Sanitation services provided by the municipality must comply with the minimum standards set for the provision of sanitation services in terms of the section 9 of the Act.

Part 3: Methods for Determining Charges

40. Measurement of Quantity of Domestic Effluent Discharged

The quantity of domestic effluent discharged shall be determined as a fixed or variable percentage of water supplied by the municipality to the customer and supplied from other sources if any; provided that where the municipality is of the opinion that such a percentage in respect of specific premises is excessive, having regard to the purposes for which water is consumed on those premises, the municipality may reduce the percentage applicable to those premises to a figure which, in its opinion and in the light of the available information, reflects the proportion between the likely quantity of sewage discharged from the premises and the quantity of water supplied.

41. Measurement of Quantity and Determination of Quality of Industrial Effluent Discharged

- (1) The quantity of industrial effluent discharged into the sanitation system must be determined—
 - (a) where a meter is installed on the connecting sewer, by the quantity of Industrial effluent discharged from the premises as measured by that meter; or
 - (b) until the time that a meter is installed on the sewer connection, by a fixed percentage of the water supplied by the municipality and supplied from other sources to those premises.
- (2) The municipality may require the owner of any premises to install on any drainage installation conveying Industrial effluent to a sewer, a meter of an approved type and in the control of the municipality for the purpose of

ascertaining to the satisfaction of the municipality, the tempo, volume, and composition of the effluent.

- (3) The municipality may install and maintain a meter referred to in subsection (2) at the expense of the owner of the premises on which it is installed.
- (4) The municipality may at its discretion enter into an agreement with any person discharging industrial effluent into the sanitation system, establishing an alternative method of assessing the quantity and tempo of effluent so discharged,
- (5) Charges relating to the quality of industrial effluent will be based on the prescribed formula for industrial effluent discharge charges as prescribed in Schedule C.
- (6) The following conditions apply in respect of the assessment of the concentrations and properties of the industrial effluent discharged for purposes of determining the effluent discharge quality charges:
 - (a) each customer must conduct the tests prescribed in the approval to discharge industrial effluent and report the results to the municipality.
 - (b) the method of testing must comply with the methods established by SANS, and if not prescribed, then according to a method approved by the municipality.
 - (c) the municipality may conduct random compliance tests to confirm the tests referred to in sub-section (a) and, if discrepancies are found, the values of the municipality shall, unless proved otherwise be presumed to be correct.
 - (d) whenever the municipality takes a sample for testing purposes, a sample taken at the same point and at the same time must be made available to the customer.
 - (e) the weighted average results of the tests taken during the period of charge, will be used to determine the effluent discharge quality charges payable.

(7) At the discretion of the municipality, the charges for industrial effluent may be changed to a fixed monthly charge determined by taking into consideration the strength and volume of the effluent discharged by a customer.

Part 4: Drainage Installations

42. Technical Requirements for Drainage Installations

All drainage installations shall comply with SANS code 0252 and the National Building Regulations.

43. Installation of Drainage Installations

- (1) An owner must maintain his drainage installation at his own cost, unless the installation constitutes a basic sanitation facility as determined by the municipality and the owner is registered as an indigent for purposes of receiving subsidised services in terms of the by-laws relating to debt collection and credit control, and except where otherwise approved by the municipality, must ensure that the installation is situated within the boundary of his premises.
- (2) The municipality may prescribe the point in the sewer, and the depth below the ground, at which any drainage installation is to be connected and the route to be followed by the drain to the connecting point and may require the owner not to commence the construction or connection of the drainage installation until the municipality's connecting sewer has been.
- (3) The top level of all service access holes, inspection chambers and gullies must be above the 1 in 50 years flood level,
- (4) A drainage installation passing through ground which in the opinion of the municipality is susceptible to movement, shall be laid on a continuous bed of river sand or similar granular material not less than 100 mm thick under the barrel of the pipe and with a surround of similar material and thickness, and the joints of such drains must be flexible joints approved by the municipality.
- (5) A drainage installation or part of it may only be laid within, or under or passing through a building, with the approval of the municipality.

- (6) A drainage installation or part of it which is laid in an inaccessible position under a building may not bend or change gradient.
- (7) After the completion of any drainage installation, or after any alteration to any drainage installation is completed, the plumber responsible for the execution of the work must submit to the building inspection section of the municipality a certificate certifying that the work was completed to the standards set out in the National Building Regulations, these by-laws and any other relevant law or bylaws.
- (8) No person shall permit the entry of any liquid or solid substance whatsoever, other than clean water for testing purposes, to enter any drainage installation before the drainage installation has been connected to the sewer.

44. Approval of Drainage Installation Work

- (1) A person may only commence with drainage installation work after obtaining the municipality's approval.
- (2) Application for the approval referred to in sub-section (1) must be made on the approved form and shall be accompanied by—
 - (a) the prescribed charge, if such a charge is prescribed.
 - (b) copies of all drawings that may be required and approved by the municipality; and
 - (c) a certificate by a professional engineer certifying that the installation has been designed in accordance with any applicable SANS Codes.
- (3) The municipality may specify the duration for which the approval is valid.
- (4) When approval has been given in terms of sub-section (1), a complete set of the drawings that have been required and approved by the municipality must be available for inspection at the site during working hours until the work has been completed.
- (5) If installation work has been done in contravention of sub-sections (1) or
 - (2), the municipality may require the owner-

- (a) to rectify the contravention within a specified time.
- (b) if work is in progress, to cease the work; and
- (c) to remove all work that does not comply with these by-laws,

45. Persons Permitted to do drainage Installation and Other Work

- (1) No person who is not a plumber, or working under the control of a plumber, shall be permitted to—
 - (a) do drainage installation work other than the replacement or repair of an existing pipe or sanitation fitting.
 - (b) Inspect, disinfect and test a drainage installation, fire installation or storage tank.
 - (c) service, repair or replace a back flow preventer; or
 - (d) install, maintain or replace a meter provided by an owner in a drainage Installation.
- (2) No person shall require or engage a person who is not a plumber to do the work referred to in sub-section (1).
- (3) Notwithstanding the provisions of sub-sections (1) and (2), the municipality may permit a person, who is not a plumber, to do installation work at his own premises if they are occupied by himself or his own household, but if permission is given, the work must be inspected and approved by a plumber under the direction of or who has been nominated by, the municipality.

46. Use of Approved Pipes and Sanitation Fittings

- (1) No person shall, without the prior approval of the municipality, install or use a pipe or sanitation fitting in a drainage installation within the municipality's area of jurisdiction unless—
 - (a) it bears the standardisation mark of the South African Bureau of Standards In respect of the relevant SANS specification issued by the Bureau; or

- (b) it bears a certification mark issued by the South African Bureau of Standards to certify that the pipe or sanitation fitting—
 - (I) complies with a SANS Mark specification; or
 - (ii) a provisional specification Issued by the SANS.
- (c) is on a schedule of pipes and fittings specifically approved by the municipality.
- (2) The municipality may, in respect of any pipe or fitting whether or not certified by SANS or whether or not it is included on a schedule of specifically approved pipes and fittings, impose such conditions, as it may consider necessary in respect of the use or method of installation.
- (3) The municipality may sell copies of the schedule of specifically approved pipes and fittings and conditions of use and method of installation at the prescribed charge.

47. Testing of Drainage Installations

- (1) No drainage installation, nor any part of one, shall be connected to on-site sanitation services nor shall the municipality's sanitation system be connected to an existing approved Installation, unless any one or more of the following tests have been applied in the presence and to the satisfaction of the municipality, before the draining installation has been enclosed.
 - (a) the interior of every pipe or series of pipes between two points of access shall be inspected throughout its length by means of a mirror and a source of light, and during the inspection, a full circle of light must appear to the observer, and the pipe or series of pipes must be seen to be unobstructed.
 - (b) a smooth ball having a diameter 12mm less than the nominal diameter of the pipe shall, when inserted at the higher end of the pipe, roll down without assistance or Interruption to the lower end.
 - (c) After all openings to the pipe or series of pipes to be tested have been plugged or sealed and after all traps associated with them have been

filled with water, air shall be pumped into the pipe or pipes until a manometric pressure of 38mm of water is indicated, after which the pressure must remain greater than 25mm of water for a period of at least 3 (three) minutes without further pumping; and

- (d) all parts of the drainage installation are subjected to and required to withstand an internally applied hydraulic test pressure of not less than a 3m head of water for a period of not less than 10 minutes.
- (2) If the municipality has reason to believe that any drainage Installation or any part of it is defective, It may require the owner of any premises to conduct any or all of the tests prescribed in sub-sections (1) and (2) and, if the installation fails to pass any test, or all the tests, to the satisfaction of the municipality, the municipality may by notice require the owner to take all reasonable measures that may be necessary to enable the installation to satisfy any or all of them.

48. Disconnection of Drainage Installations

- (1) Except for the purpose of carrying out maintenance or repair work, no drainage installation may be disconnected from the connection point other than in accordance with this section.
- (2) Where any part of a drainage installation is disconnected from the remainder because it will no longer be used, the disconnected part must be destroyed or entirely removed from the premises on which it was used, unless the municipality approves otherwise.
- (3) When a disconnection has been made after all the requirements of the National Building Regulations in regard to disconnection have been compiled with, the municipality must upon the request of the owner, issue a certificate certifying that the disconnection has been completed in terms of the Building Regulations.
- (4) Charges raised in respect of the disconnected drainage installation shall cease to be levied from the end of the month during which such a certificate was Issued.

(5) When a drainage Installation Is disconnected from a sewer, the municipality must seal the opening caused by the disconnection and may recover the cost of doing so from the owner of the premises on which the installation is disconnected.

49. Maintenance of Drainage Installations

- (1) An owner must maintain his drainage installation at his own cost.
- (2) Where any part of a drainage installation is used by two or more owners or occupiers, they shall be jointly and separately liable for the maintenance of the Installation,
- (3) The owner of any premises must ensure that all manholes and cleaning eyes on the premises are permanently visible and accessible.

50. Drainage installation and Sewer Blockages

- When the owner or occupier of premises has reason to believe that a blockage has occurred in the sewer system, he shall immediately inform the municipality.
- (2) Where a blockage has been removed from a sewer system by the municipality and the removal necessitated the disturbance of an owners paving, lawn or other artificial surface, the municipality shall not be required to restore them to their previous condition and shall not be responsible for any damage to them unless caused by the wrongful act or negligence of the municipality.
- (3) When the owner or occupier of premises has reason to believe that a blockage has occurred in any drainage installation in or on It, he shall take immediate steps to have it cleared.
- (4) Should any drainage installation on any premises overflow as a result of an obstruction in the sewer, and if the municipality Is reasonably satisfied that the obstruction was caused by objects emanating from the drainage Installation, the owner of the premises served by the drainage installation shall be liable for the cost of clearing the blockage.

(5) Where a blockage has been removed from a drainage installation or portion of a drainage installation which serves two or more premises, the owners are jointly and severally liable for the cost of clearing the blockage.

51. Grease Traps

- (1) A grease trap of an approved type, size and capacity must be provided in respect of all premises that discharge sewage to on-site sanitation systems,
- (2) Grease traps, tanks or chambers of an approved design must be provided in respect of all premises that discharge industrial and commercial effluent which contains, or which, in the opinion of the municipality, is likely to contain, grease, oil, fat of inorganic solid matter.
- (3) No person may cause or permit an accumulation of grease, oil, fat, solid matter, or any other substance in any trap, tank, or chamber that may cause its blockage or ineffective operation.
- (4) Any person discharging effluent to a tank or chamber must remove grease, oil, fat, or solid matter regularly from the tank or chamber and must maintain a register recording—
 - (a) the dates on which the tank or chamber was cleaned.
 - (b) the name of any the persons employed by him to clean the tank or chamber or, if he cleaned it himself, that fact that he did so; and
 - (c) a certificate from the person employed to clean it certifying that the tank or chamber has been cleaned and stating the manner in which the contents of the tank or chamber were disposed of, or, if he cleaned it himself, his own certificate to that effect.

52. Mechanical Appliances for Lifting Sewage

(1) The owner of any premise must obtain the approval of the municipality before installing any mechanical appliance for the raising or transfer of sewage in terms of the Building Regulations.

- (2) Approval must be applied for by a professional engineer and must be accompanied by drawings prepared in accordance with the relevant provisions of the National Building Regulations and must show details of the compartment containing the appliance, the sewage storage tank, the stilling chamber and their position, and the position of the drains, ventilation pipes, rising main, and the sewer connection.
- (3) Notwithstanding any approval given in terms of sub-section (1), the municipality shall not be liable for any injury, loss or damage to life or property caused by the use, malfunctioning or any other condition arising from the installation or operation of a mechanical appliance for the raising or transfer of sewage unless the injury or damage be caused by the wrongful Intentional or negligent act or negligence of an employee of the municipality.
- (4) Every mechanical appliance installed for the raising or transfer of sewage shall be specifically designed for the purpose and shall be fitted with a discharge pipe, sluice valves and non-return valves located in approved positions.
- (5) Unless otherwise permitted by the municipality, such mechanical appliances shall be Installed in duplicate, and each such appliance shall be so controlled that will Immediately begin to function automatically in the event of failure of the other.
- (6) Every mechanical appliance forming part of a drainage Installation shall be located and operated so as to not cause any nuisance through noise or smell or otherwise, and every compartment containing any such appliance must be effectively ventilated.
- (7) The maximum discharge rate from any mechanical appliance, and the times between which the discharge may take place, shall be as determined by the municipality who may, at any time, require the owner to install such fittings and regulating devices as may in his opinion, be necessary to ensure that the determined maximum discharge rate shall not be exceeded.
- (8) Except where sewage storage space is Incorporated as an Integral part of a mechanical appliance, a sewage storage tank must be provided in conjunction with such appliance and such a sewage storage tank must—

- (a) be constructed of hard, durable materials and must be watertight and the Internal surfaces of the walls and floor must be smooth and impermeable.
- (b) have a storage capacity below the level of the inlet equal to the quantity of sewage discharged there into it in 24 hours or 900 litres, whichever is the greater quantity.
- (c) be so designed that its maximum storage capacity shall be emptied at each discharge cycle of the mechanical appliance; and
- (d) be provided with a ventilation pipe in accordance with the municipality's specifications.

Part 5: On-Site Sanitation Services and Associated Services

53. Installation of On-Site Sanitation Services

- (1) If approval for on-site sanitation services in respect of premises has been granted, or if it is not reasonably possible or cost effective for the municipality to install a connecting sewer, the owner must install sanitation services specified by the municipality on the site unless the owner is registered as an indigent in terms of the municipality's bylaws on credit control and debt collection and the municipality has undertaken to provide the service or subsidise the service.
- (2) The municipality may undertake or require to be undertaken at the owner's expense such investigations as it may deem necessary to determine if a sanitation facility would have a detrimental impact on health or the environment.

54. Ventilated Improved Pit Latrines

(1) The municipality may, on such conditions as it may prescribe, having regard to factors such as the nature and permeability of the soil, the depth of the water table, the size of, and access to the site and the availability of a piped water supply, approve the disposal of human excrement by means of a ventilated improved pit (VIP) latrine. (2) A ventilated Improved pit latrine must have-

- (a) a pit of $2 \text{ m}^{3 \text{ capacity}}$.
- (b) Lining as required
- (c) a slab covering the pit designed to support the superimposed loading.
- (d) protection preventing children from falling into the pit.
- (e) the pit must be ventilated by means of a pipe, sealed at the upper end with durable insect proof screening fixed firmly in place.
- (f) the ventilation pipe must project not less than 0.5 m above the latrines roof, must be of at least 150 mm in diameter, and must be installed vertically with no bend.
- (g) the interior of the superstructure must be finished smooth so that it can be kept in a clean and hygienic condition.
- (h) the superstructure must be well-ventilated in order to allow the free flow of air into the pit to be vented through the pipe.
- (i) the opening through the slab must be of adequate size as to prevent fouling. The rim must be raised so that liquids used for washing the floor do not flow into the pit. It shall be equipped with a lid to prevent the egress of flies and other Insects when the toilet is not in use.

(I) the pit latrine must be sited in a position that is independent of the dwelling unit.

- (j) the pit must be sited in a position that is accessible to road vehicles having a width of 3.0 m in order to facilitate the emptying of the pit.
- (k) in situations where there is the danger of polluting an aquifer due to the permeability of the soil, the pit must be lined with an Impermeable material that is durable and will not crack under stress; and
- (I) In situations where the ground in which the pit is to be excavated Is unstable, suitable support is to be given to prevent the collapse of the soil.

55. Septic Tanks and Treatment Plants

- (1) The municipality may, on such conditions as it may prescribe, approve the disposal of sewage or other effluent by means of septic tanks or other onsite sewage treatment plants.
- (2) A septic tank or other sewage treatment plant on a site must not be situated closer than 3 metres to any dwelling unit or to any boundary of the premises on which it is situated.
- (3) Effluent from a septic tank or other on-site sewage treatment plant must be disposed of to the satisfaction of the municipality.
- (4) A septic tank must be watertight, securely covered and provided with gastight means of access to its interior adequate to permit the inspection of the inlet and outlet pipes and adequate for the purpose of removing sludge.
- (5) A septic tank serving a dwelling unit must—
 - (a) have a capacity below the level of the invert of the outlet pipe of not less than 500 litres per bedroom or 2 500 litres, whichever is the greater.
 - (b) have an internal width of not less than 1 metre measured at right angles to the direction of the flow.
 - (c) have an Internal depth between the cover and the bottom of the tank of not less than metre; and
 - (d) retain liquid to a depth of not less than 1,4 metre.
- (6) Septic tanks serving premises other than a dwelling unit must be designed and certified by a professional civil engineer.
- (7) No rainwater, stormwater, or effluent other than that approved by the municipality may be discharged into a septic tank.

56. French-drains

- (1) The municipality may, on such conditions as it may prescribe having regard to the quantity and the nature of the effluent and the nature of the soil as determined by the permeability test prescribed by the South African Bureau of Standards, approve the disposal of wastewater or other effluent by means of a french-drain, soakage pit or other approved work.
- (2) A french-drain, soakage pit or other similar work shall not be situated closer than 5 m to any dwelling unit or to any boundary of any premises on which it is situated, or In any such position that will, in the opinion of the municipality, cause contamination of any borehole or other source of water which is, or may be, used for drinking purposes, or cause dampness in any building.
- (3) The dimensions of any french-drain, soakage pit or other similar work shall be determined in relation to the absorbent qualities of the soil and the nature and quantity of the effluent,
- (4) A french-drain serving premises other than a dwelling unit must be designed and certified by a professional engineer.

57. Conservancy Tanks

- (1) The municipality may, on such conditions as it may prescribe; approve the construction of a conservancy tank and ancillary appliances for retention of sewage or effluent.
- (2) No rainwater, stormwater, or effluent other than approved by the municipality may be discharged into a conservancy tank,
- (3) No conservancy tank must be used as such unless-
 - (a) the invert of the tank slopes towards the outlet at a gradient of not less than 1 ln 10.
 - (b) the tank Is gas and watertight.
 - (C) the tank has an outlet pipe, 100 mm in internal diameter, made of wrought iron, cast iron or other approved material, and except if otherwise approved

by the municipality, terminating at an approved valve and fittings for connection to the municipality's removal vehicles.

- (d) the valve and fittings referred to in paragraph (c) or the outlet end of the pipe, as the case may be, are located in a chamber that has hinged cover approved by the municipality and which is situated in a position required by the municipality.
- (e) access to the conservancy tank must be provided by means of an approved manhole fitted with a removable cast iron cover placed immediately above the visible spigot of the Inlet pipe.
- (4) The municipality may, having regard to the position of a conservancy tank or of the point of connection for a removal vehicle, require the owner or customer to Indemnify the municipality, in writing, against any liability for any damages that may result from rendering of that service as a condition for emptying the tank.
- (5) Where the municipality's removal vehicle has to traverse private premises for the emptying of a conservancy tank, the owner shall provide a roadway at least 3,5 m wide, so hardened as to be capable of withstanding a wheel load of 4 metric tons in all weather, and shall ensure that no gateway through which the vehicle is required to pass to reach the tank, shall be less than 3,5 m wide for such purposes.
- (6) The owner or occupier of premises on which a conservancy tank is installed shall at all times maintain the tank in good order and condition to the satisfaction of the municipality.

58. Operation and Maintenance of On-Site Sanitation Services

(1) The operation and maintenance of on-site sanitation services and all costs pertaining to it remains the responsibility of the owner of the premises, unless the occupier is registered as an indigent in accordance with the municipality's by-laws relating to credit control and debt collection. (2) The charges for removing or disposing of any sludge from on-site sanitation systems by the municipality shall be assessed in accordance with the prescribed charges.

59. Disused Conservancy and Septic Tanks

If an existing conservancy tank or septic tank is no longer required for the storage or treatment of sewage, or if approval for its use is withdrawn, the owner must either cause it to be completely removed or to be completely filled with earth or other suitable material, provided that the municipality may require a tank to be dealt with in another way, or approve its use for other purposes, subject to any conditions specified by him.

Part 6: Industrial Effluent

60. Approval to Discharge Industrial Effluent

- No person shall discharge or cause or permit industrial effluent to be discharged into the sanitation system except with the approval of the municipality.
- (2) A person must apply for approval to discharge industrial effluent into the sanitation system of the municipality on the prescribed form attached as Schedule B to these by-laws.
- (3) The municipality may, if in its opinion the capacity of the sanitation system is sufficient to permit the conveyance and effective treatment and lawful disposal of the industrial effluent, for such period and subject to such conditions it may impose, approve the discharge of industrial effluent into the sanitation system.
- (4) Any person who wishes to construct or cause to be constructed, a building which shall be used as a trade premises, must at the time of lodging a building plan in terms of section 4 of the National Building Regulations and Building Standards 103 of 1977, also lodge applications for the provision of sanitation services and for approval to discharge industrial effluent,

61. Withdrawal of Approval to Discharge Industrial Effluent

- (1) The municipality may withdraw any approval to a commercial customer, who has been authorised to discharge Industrial effluent into the sanitation system, upon giving notice, If the customer—
 - (a) falls to ensure that the Industrial effluent discharged conforms to the Industrial effluent standards prescribed in Schedule A of these by-laws or a standard that has been otherwise approved by the municipality.
 - (b) falls or refuses to comply with any notice lawfully served on him in terms of these by-laws, or contravenes any provisions of these bylaws or any condition imposed in terms of any permission granted to him; or
 - (c) fails to pay the charges in respect of any Industrial effluent discharged.
- (2) The municipality may on withdrawal of any approval—
 - (a) in addition to any steps required by in these by-laws, and on written notice, authorise the closing or sealing of the connecting sewer of the said premises; and
 - (b) refuse to receive any industrial effluent until it is satisfied that adequate steps to ensure that the industrial effluent that is to be discharged conforms to the standards required by these by-laws.

62. Quality Standards for Disposal of Industrial Effluent.

- (1) A commercial customer to whom approval has been granted must ensure that no industrial effluent is discharged into the sanitation system of the municipality unless it complies with the standards and criteria set out in Schedule A.
- (2) The municipality may approve standards other than the standards In Schedule A, provided that it is satisfied that such a relaxation will not detrimentally affect the operations of the sewage treatment plant.
- (3) Test samples may be taken at any time, without notice, by the municipality to ascertain whether the industrial effluent complies with Schedule A or any other approved standard.

63. Conditions for the Discharge of Industrial Effluent

- (1) The municipality may on granting approval for the discharge of Industrial effluent, or at any time that it considers appropriate, by notice, require a commercial customer to—
 - (a) subject the industrial effluent to such preliminary treatment as in the opinion of the municipality will ensure that the industrial effluent conforms to the standards prescribed in Schedule A or other approved standard before being discharged into the sanitation system; .
 - (b) install equalising tanks, valves, pumps, appliances, meters and other equipment which, In the opinion of the municipality, will be necessary to control the rate and time of discharge into the sanitation system in accordance with the conditions imposed by it.
 - (c) install for the conveyance of the industrial effluent into the sanitation system at a given point, a drainage installation separates from the drainage installation for other sewage and may prohibit a commercial customer from disposing of his industrial effluent at any other point.
 - (d) construct on any pipe conveying industrial effluent to any sewer, a service access hole or stop-valve in such position and of such dimensions and materials as the municipality may prescribe.
 - (e) provide all information that may be required by the municipality to enable it to assess the tariffs or charges due to the municipality and compliance with the standards of the municipality.
 - (f) provide adequate facilities including, but not limited to, level or overflow detection devices, standby equipment, overflow catch-pits, or other appropriate means of preventing a discharge into the sanitation system in contravention of these by-laws.
 - (g) cause a meter installed in terms of this section to be calibrated by an independent authority at the cost of the commercial customer at such Intervals as may be required by the municipality and copies of the calibration to be forwarded to It by the commercial customer; and

- (h) cause industrial effluent to be tested as often, and in whatever manner, as may be determined by the municipality and to provide It with the results of these tests.
- (2) The cost of any treatment, plant, work or analysis, which a person may be required to carry out, construct or install in terms of sub-section (1), shall be borne by the customer.
- (3) If industrial effluent that neither complies with the standards in Schedule A nor has been otherwise approved by the municipality Is discharged into the sanitation system, the discharger must Inform the municipality of the noncompliance and of the reasons for it as soon as the discharger becomes aware of the non-compliant discharge.

Part 7: Sewage Delivered by Road Haulage

64. Acceptance of Sewage Delivered by Road Haulage

The municipality may, on its discretion, and subject to such conditions as it may specify, accept sewage for disposal that is delivered to the municipality's sewage treatment plants by road haulage.

65. Approval for Delivery of Sewage by Road Haulage

- (1) No person shall deliver sewage by road haulage in order to discharge it into the municipality's sewage treatment plants except with the approval of the municipality and subject to any conditions, and any times, that may on reasonable grounds be imposed by the municipality.
- (2) The charges for any sewage delivered for disposal to the municipality's sewage treatment plants shall be assessed by the municipality in accordance with the prescribed tariffs of charges.

66. Withdrawal of Permission for Delivery of Sewage by Road Haulage

(1) The municipality may on notice withdraw any approval, given in terms of section 64 if a person who has been allowed to discharge sewerage by road haulage—

- (a) fails to ensure that the sewage conforms to the standards prescribed either in Schedule A or other approved standard, or a condition of approval; or
- (b) fails or refuses to comply with any notice served on him in terms of these by-laws or contravenes any provision of these by-laws or any condition has been imposed on him as a condition of approval; and
- (c) falls to pay all the charges applicable to the delivery of sewage.

67. Conditions for Delivery of Sewage by Road Haulage

(1) When sewage is to be delivered by road haulage—

- (a) the time and place when delivery is to be made shall be arranged in consultation with the municipality; and
- (b) the municipality must approve before a delivery is made, that the sewerage is of a nature suitable for road haulage and that the delivery would comply with the provisions, of these by-laws.

Part 8: Other Sanitation Services

68. Stables and Similar Premises

(1) The municipality may approve the connection of a drainage installation to stables, cowsheds, dairies, kennels, other premises for the accommodation of animals, and tanneries, subject to the payment of all applicable charges and the fulfilment of any condition that the municipality may impose; but approval will be given only if—

- (a) the floor of the premises is paved with an Impervious material that is approved by the municipality and graded to a silt trap, grease trap or gully of adequate capacity; and
- (b) every part of the floor of the premises is covered by a roof, or another . protective device, in a way that adequately prevents the entry of rain or storm water into the drainage Installation.

69. Mechanical Food-Waste or Other Disposal Units

(1) The municipality may approve the connection or incorporation of a mechanical waste food disposal unit or garbage grinder; into a drainage installation, that has a capacity in excess of 500W, subject to the payment of all applicable charges and to any condition that the municipality may impose, but approval will be given only lf—

- (a) a measurement device is installed by the municipality; and
- (b) the municipality is satisfied that the municipality's sewerage and sewage treatment system will not be adversely affected.

CHAPTER 6: UNAUTHORISED WATER SERVICES

70. Unauthorised Services

- (1) No person may gain access to water services unless it is in terms of an agreement entered into with the municipality for the rendering of those services in accordance with the municipality's by-laws on credit control and debt collection.
- (2) The municipality may, irrespective of any other action it may take against a person in terms of these by-laws.

(a) by written notice of 14 (fourteen) working days:

(I) order a person who is using unauthorised services to apply for such services; and undertake any work that may be necessary to ensure that the customer installation, by means of which access was gained, complies with the provisions of these or any other relevant by-laws, or

- (ii) rectify the non-compliance and recover the cost from the unauthorised user; or
- (b) disconnect the service.

71. Interference with Infrastructure for the Provision of Water Services

- (1) No person other than the municipality shall manage, operate, or maintain infrastructure through which water services are provided.
- (2) No person other than the municipality shall make a connection to infrastructure through which water services are provided.
- (3) The municipality may recover any costs associated with repairing damage caused as a result of a contravention of sub-sections (1) and (2) including, but not limited to, the cost associated with repairing the damage, any exploratory investigation, surveys, plans, specifications, schedules of quantities, supervision, administration charge, the use of tools, the expenditure of labour involved in disturbing or rehabilitation of any part of a street or ground affected by the repairs and the environmental cost.
- (4) The municipality may enter any premises for the purposes as indicated in subsection (1) and (2), at all reasonable times, after having given reasonable written notice to the occupier of the premises of the Intention to do so where appropriate.

72. Obstruction of Access to Infrastructure for the Provision of Water Services

- (1) No person shall prevent or restrict the physical access of the municipality to infrastructure through which water services are provided.
- (2) If a person contravenes sub-section (1), the municipality may-
 - (a) by written notice require such person to restore access at his own expense within a specified period; or
 - (b) on notice restore access Itself and recover the cost from such person.
- (3) The costs recoverable by the municipality is the full cost associated with restoring access including, but not limited to, any exploratory investigation, surveys, plans, specifications, schedules of quantities, supervision, administration charge, the use of tools, the expenditure of labour Involved in disturbing or rehabilitation of any part of a street or ground affected by restoring access and the environmental cost.

73. Waste of Water

- (1) No customer shall permit—
 - (a) the purposeless or wasteful discharge of water from terminal water fittings.
 - (b) pipes or water fittings to leak.
 - (c) the use of maladjusted or defective water fittings; or
 - (d) an overflow of water to persist.
- .(2) An owner shall repair or replace any part of his water and sanitation Installation which is in such a state of disrepair that it is either causing or is likely to cause an occurrence listed in sub-section (1).
- (3) If an owner fails to take measures as contemplated in sub-section (2), the municipality shall, by written notice, require the owner to comply with the provisions of sub-section (1).

(4) The municipality may, by written notice, prohibit the use by a customer of any equipment in a water or sanitation Installation if, in Its opinion, its use of water is Inefficient. Such equipment shall not be returned to use until Its efficiency has been restored and a written application to do so has been approved by the municipality.

74. Unauthorised and Unlawful Discharges

- (1) No person may discharge or cause or permit any sewage to be discharged directly or indirectly into a storm water drain, river, stream or other watercourse, whether natural or artificial.
- (2) No person shall allow the discharge or leakage of any liquid other than natural runoff or potable water to any street, storm water drain or watercourse, whether natural or artificial, except where the municipality has approved such discharge.
- (3) Where the hosing down or flushing by rainwater of an open area on any premises Is In the opinion of the municipality' Is likely to cause the discharge of objectionable matter into any street, storm water drain, river, stream or other watercourse, whether natural or artificial, or to cause or contribute towards the pollution of any such watercourse, the municipality. may, by notice, require the owner of the premises to take reasonable measures to prevent or minimise such discharge or pollution.
- (4) No person may discharge or cause or permit the discharge into a drainage installation of
 - a) any substance, including storm water or swimming pool backwash, other than sewage, domestic wastewater or approved Industrial effluent.
 - b) any sewage, industrial effluent or other liquid or substance which-
- i. in the opinion of the municipality may be offensive to or may cause a nuisance to the public.
- ii. is in the form of steam or vapour or has a temperature exceeding 44^oC at the point where it enters the sewer.
- iii. has a pH value less than 6.0.

- iv. contains any substance of whatsoever nature likely to produce or release explosive, flammable, poisonous or offensive gases or vapours in any sewer or treatment plant.
- v. contains any material of whatsoever nature, including oil, grease, fat or detergents capable of causing obstruction to the flow in sewers or drains or interference with the proper operation of a sewerage treatment works.
- vi. shows any visible signs of tar or associated products or distillates, bitumen's, or asphalts.
- vii. contains any substance in such concentration to produce an undesirable taste after chlorination or an undesirable odour or colour, or excessive foam.
- viii. has either a greater PV or COD (Chemical Oxygen Demand) value, a lower pH value, or a higher caustic alkalinity or electrical conductivity than specified In Schedule A, without the prior approval and subject to the payment of relevant charges and such conditions as the municipality may impose.
- ix. contains any substance which in the opinion of the municipality
 - a. cannot be treated at the sewage treatment work to which It could be discharged; or
 - b. will negatively affect the treatment processes at the sewage treatment work to which it could be discharged or
 - c. will negatively Impact on the ability of the sewage treatment work to produce discharges that meet the wastewater discharge standards set in terms of the National Water Act, 1998 (Act No 36 of 1998), or
- (x) either alone or in combination with other substance may
 - a. generate or constitute a toxic substance dangerous to the health of persons employed at the sewage treatment works or entering.
 - b. be harmful to sewers, treatment plant or land used. for the disposal of treated wastewater; or
 - adversely affect any of the processes whereby sewage is treated or any re-use of sewage effluent.
 - (5) No person shall cause or permit the accumulation of grease, oil, fat or solid matter in any drainage installation that will adversely affect its effective functioning.

(6) The municipality may, notwithstanding any other actions that may be taken in terms of these by-laws, recover from any person who discharges industrial effluent or any substance which is unauthorised or illegal all costs incurred, by the municipality as a result of such discharges, including costs that result from injury to persons, damage to the sanitation system.

75. Unauthorised and Unlawful Re-Connections

- No customer whose access to water supply services have been restricted or disconnected may reconnect to services without approval.
- (2) A customer who contravenes sub-section (1) shall be disconnected and the customer shall be responsible for the costs thereof.

76. Interference with Infrastructure

- (1) No person may Interfere with infrastructure through which the municipality provides municipal services,
- (2) If a person contravenes sub-section (1), the municipality may—
 - (a) by written notice require such person to seize or rectify the Interference at his own expense within a specified period; or
 - (b) on notice itself, prevent or rectify the interference and recover the cost from such person.

77. Pipes in Streets or Public Places

No person shall lay or construct a pipe or associated component on, in or under a street, public place or other land owned by or under the control of any municipality, except with the approval of the municipality and subject to such conditions as it may impose.

78. Use of Water from Sources Other than the Water Supply System

(1) No person shall use or permit the use of water for domestic, commercial, or industrial purposes obtained from a source other than from the municipal water supply system or from rainwater tanks which are not connected to the water Page | 68 installation, except with the prior approval of the municipality, and in accordance with such conditions as it may impose.

- (2) Any person applying for the approval referred to in sub-section (1) shall provide the municipality with evidence that the quality of the water referred to in subsection (1) complies, whether as a result of treatment or otherwise, with the requirements of SANS 241: Drinking Water, or that the use of such water does not or will not constitute a danger to health,
- (3) Any consent given in terms of sub-section (1) may be withdrawn if, in the opinion of the municipality
 - (a) a condition imposed in terms of sub-section (1) is breached; or
 - (b) the water quality no longer conforms to the requirements referred to in sub-section (2).
- (4) The municipality may take samples of water obtained from a source, other than the water supply system and cause the samples to be tested for compliance with the requirements referred to in sub-section (2).
- (5) The prescribed charge for the taking and testing of the samples referred to in subsection (4) above shall be paid by the person to whom consent was granted in terms of sub-section (1).
- (6) If water obtained from a borehole or other source of supply on any premises is used for a purpose which gives rise to the discharge of such water or a portion thereof into the municipality's sewerage system, the municipality may Install a water meter in the pipe leading from such borehole or other source of supply to the point or points where it is so used.
- (7) The provisions of section 13 shall apply Insofar as they may be applicable in respect of the water meter referred to in sub-section (4).

CHAPTER 7: EMERGENCY SITUATIONS

79. Declaration of Emergency Situations

- (1) The municipal council may at any time declare by public notice, that an emergency situation exists in a supply zone or geographical area in respect of a municipal service, if, in its opinion, a significant risk to the financial viability or sustainability of the municipality, or the sustainable rendering of a specific municipal service to the community exists.
- (2) In the event of the declaration of a supply zone as an emergency area in accordance with sub-section (1) the municipal services to that supply zone may be limited.
- (3) The municipality must submit a monthly report to the municipal council on the status of the emergency and of actions being taken to relieve the emergency.
- (4) The municipal council must by public notice declare an area no longer to be an emergency area if the situation on which the declaration was based Improves to such an extent that the risks referred to in sub-section (1) no longer warrants that supply zone being declared an emergency area.

CHAPTER 8: NOTICES

80. Power to Serve and Compliance with Notices

- (1) The municipality may, by written notice, order an owner, customer or any other person who fails, by act or omission, to comply with the provisions of these bylaws, or to fulfil any condition imposed in it, to rectify his failure within a reasonable period specified in the notice.
- (2) If a person fails to comply with a written notice served on him by the municipality in terms of these by-laws within the specified period, it may take such action that in its opinion is necessary to ensure compliance, including—
 - (a) undertaking the work necessary itself and recovering the cost of such action or work from that owner, customer or other person.

- (b) restricting or discontinuing the provision of services; and
- (c) instituting legal proceedings,
- (3) A notice in terms of sub-section (1) must-
 - (a) give details of any provision of the by-laws that has not been complied with.
 - (b) give the owner, customer, or other person a reasonable opportunity to make representations and state his case, in writing, to the municipality within a specified period, unless the owner, customer or other person was given such an opportunity before the notice was issued.
 - (c) specify the steps that the owner, customer of other person must take to rectify the failure to comply.
 - (d) specify the period within which the owner, customer or other person must take the steps specified to rectify such failure; and
 - (e) indicate that the municipality-

(I) may undertake any work that Is necessary to rectify a failure to comply with a notice and the cost to the municipality of rectification may be recovered from the owner, customer or other person who has failed to comply with It; and

(ii) may take any other action that it considers necessary for ensuring compliance.

- (4) In the event of an emergency the municipality may, without prior notice to anyone, undertake the work required by sub-section (3)(e)(I) and recover the costs from a person who, but for the emergency, would have to be notified in terms of subsection (1).
- (5) The costs recoverable by the municipality in terms of sub-sections (3) and (4) are the full costs associated with that work including, but not limited to, any exploratory investigation, surveys, plans, specifications, schedules of quantities, supervision, administration charge, the use of tools, the expenditure of labour involved in

disturbing or rehabilitation of any part of a street or ground affected by the work and the environmental cost.

CHAPTER 9: APPEALS

81. Appeals Against Decisions of the Municipality

- A customer may appeal in writing against a decision of, or a notice Issued by, the municipality in terms of these by-laws.
- (2) An appeal in terms of sub-section (1) must be made in writing and lodged with the municipality within 14 (fourteen) working days after a customer was informed of the decision or notice and must
 - a. set out the reasons for the appeal; and
 - b. be accompanied by any security determined by the municipality for the testing of a water meter, if the testing of a water meter was requested.
- (3) The customer must be informed of the outcome of the appeal and the reasons for the municipality's decision within 21 (twenty-one) working days after an appeal was lodged, or if the municipality is unable to decide the matter within that time, the municipality must inform the customer when the appeal will be decided.
- (4) The decision of the municipality is final.
- (5) The municipality may condone the late lodging of appeals or other procedural Irregularities.

CHAPTER 10: OFFENCES

82. Offences

- (1) Subject to sub-section (2), any person who-
 - (a) obstructs or hinders the municipality in the exercising of the powers or performance of functions or duties under these by-laws.

- (b) uses, tampers, or interferes with municipal equipment, the water supply system, sanitation system and reticulation network or consumption of services rendered.
- (c) contravenes or fails to comply with a provision of these by-laws other than a provision relating to payment for municipal services.
- (d) fails to comply with the terms of a notice served upon him in terms of these by-laws.
- (2) No person shall be liable to imprisonment if he is unable to afford to pay a fine and shall instead be liable to a period of community service.
- (3) Any person committing a breach of the provisions of these by-laws shall be liable to recompense the municipality for any loss or damage suffered or sustained by it in consequence of the breach.
 - (a) reconnects or restores services that have been disconnected or limited without the municipality's approval.
 - (b) is guilty of an offence and liable on conviction to a fine or in default of payment to imprisonment for a period not exceeding 6 months.

CHAPTER 11: GENERAL PROVISIONS

83. Customer care

- (1) The municipality must develop a statement that reflects Its Intention and commitment on service standards in delivering services towards its consumers.
- (2) The municipality should as far as reasonably possibly ensure that consumers are aware of their rights and obligations regarding the use of water services.
- (3) The municipality may make provision for incentive schemes in order to promote the following: -
 - (a) repotting of the illegal tampering with municipal infrastructure;

(b) reporting of any leaks and other damage to municipal Infrastructure;

IMPORTANT: REGULATIONS 13 OF SECTION 19 OF THE WATER SERVICES ACT STIPULATES THAT A WATER SERVICE PROVIDER (WSP) SHOULD PREPARE AND PUBLISH A CONSUMER CHARTER. THIS CHARTER SHOULD BE CONSISTENT WITH THE BY-LAWS OF THE WATER SERVICE AUTHORITY (WSA) AND OTHER REGULATIONS APPROVED BY THE WSA.

FURTHERMORE, CHAPTER 3 OF THE STRATEGIC FRAMEWORK FOR WATER SERVICES STITULATES THAT A WSP MUST HAVE A CONSUMER CHARTER IF IT PROVIDES RETAIL SERVICES TO CONSUMERS.

IT IS IMPERATIVE THAT THIS CLAUSE BE ADAPTED TO SUIT THE SITUATION OF THE MUNICIPALITY.

84. Provision of Information

An owner, occupier, customer, or person within the area of supply of the municipality must provide the municipality with accurate information requested by the municipality that is reasonably required by the municipality for the implementation or enforcement of these by-laws.

85. Power of Entry and Inspection

- (1) An authorised official or agent of the municipality may enter and inspect any premises for any purpose connected with the implementation or enforcement of these by-laws, at all reasonable times, after having given reasonable written notice to the occupier of the premises of the intention to do so.
- (2) Any entry and Inspection must be conducted in conformity with the requirements of the Constitution of South Africa, 1996, and any other law and, in particular,

with strict regard to decency and order, respect for a person's dignity, freedom and security, and personal privacy,

- (3) The authorised official or agent of the municipality may be accompanied by an Interpreter and any other person reasonably required to assist the authorised official in conducting the Inspection.
- (4) The authorised official or agent of the municipality must, on request, provide his identification.

86. Indemnification from Liability

Neither employees of the municipality nor any person, body, organisation, or corporation acting on behalf of the municipality is liable for any damage arising from any omission or act done in good faith in the course of their duties.

87. Exemption

- (1) The municipality may, In writing exempt an owner, customer, any other person or category of owners, customers, ratepayers, users of services from complying with a provision of these by-laws, subject to any conditions It may impose, if it is of the opinion that the application or operation of that provision would be unreasonable, provided that the municipality shall not grant exemption •from any section of these by-laws that may result In—
 - (a) the wastage or excessive consumption of water supply services.
 - (b) significant adverse effects on public health, safety or the environment.
 - (c) the non-payment for services, other than as provided for in the bylaws on credit control and debt collection
 - (d) the Act, or any regulations made in terms of it, not being complied
- (2) The municipality may at any time after giving written notice of at least 14 (fourteen) working days, withdraw any exemption given in terms of subsection (1).

88. Conflict of Law

If there Is any conflict between these by-laws and any other by-laws of the municipality, the most recently approved by-laws will prevail.

89. Repeal of Existing Municipal Water Services By-laws

The provisions of any previous by-laws relating to water supply and sanitation services by the municipality are hereby repealed Insofar as they relate to matters provided for in these by-laws.

90. Transitional Arrangements

- (1) Installation work authorised by the municipality prior to the commencement date of these by-laws or authorised Installation work In progress on that date shall be deemed to have been authorised in terms of these by-taws; and the municipality may, for a period of 90 (ninety) working days after the commencement of these by-laws, authorise installation work In accordance with the by-laws that regulated that work Immediately prior to the promulgation of these by-laws.
- (2) Any reference in these by-laws to a charge prescribed by the municipal council Shali be deemed to be a reference to a charge prescribed by the municipal council under the by-laws repealed by these bylaws, until the effective date of any applicable charges that may be prescribed by the municipal council in terms of these by-laws, or the by-laws relating to credit control and debt collection, and any reference to a provision In the by-laws repealed by these by-laws shall be deemed to be a reference to a corresponding provision In these by-laws.
- (3) Any approval, consent or exemption granted under the by-laws repealed by these by-laws shall, save for the provisions of sub-sections (2) and (4), remain valid.
- (4) No customer shall be required to comply with these by-laws by altering a water installation or part of it which was installed in conformity with any by-laws applicable Immediately prior to the commencement of these bylaws; provided that if, in the opinion of the municipality, the Installation, or part, is so defective

or In a condition or position that could cause waste or undue consumption of water, pollution of the water supply or a health hazard, the municipality may by notice require the customer to comply with the provisions of these by-laws.

91. Short Title and Commencement

- These by-laws are called the Water Services By-laws of the Harry Gwala District Municipality.
- 2) The municipality may, by notice in the Provincial Gazette, determine that provisions of these by-laws, listed in the notice, do not apply in certain areas within its area of jurisdiction listed in the notice from a date specified in the notice.
- Until any notice contemplated in sub-section (2) is issued, these by-laws are binding.

SCHEDULE A: LIMITS OF CONCENTRATION OF SUBSTANCES THAT MAY BE DISCHARGED TO THE MUNICIPALITY'S SANITATION SYSTEM

Parameter	Allowed
	Specification
PV-not exceed	1400 ml/l
Ph within range	6,0 -10,0
Electrical conductivity – not greater than	500 mS / M at 20 ℃
Caustic alkalinity (expressed as CaC03)	2 000 mg / l
Substance not in solution (including fat, oil, grease	2 000 mg / l
waxes and like substances)	
Substances soluble in petroleum ether	500 mg / l
Sulphides, hydrosulphides and polysulphides	50 mg / l
(expressed as S)	
Substances from which hydrogen cyanide can be	20 mg / I
liberated in the drainage installation, sewer or sewage	
treatment works (expressed as HCN)	
Formaldehyde (expressed as HCHO)	50 mg / I

Non – organic solids in suspension	100 mg / I
Chemical oxygen demand (CO)	5 000 mg / l
All sugars and / or starch (expressed as glucose)	1 500 mg / l
Available chlorine (expressed as glucose)	100 mg / I
Sulphates (expressed as SO4)	1 800 mg / l
Fluorine – containing compounds (expressed as F)	5 mg / I
Anionic surface-active agents	500 mg /

METALS:

Group 1:

Metal	Expressed as
Manganese	Mn
Chromium	Cr
Copper	Cu
Nickel	Ni
Zinc	Zn
Iron	Fe
Silver	Ag
Cobalt	Со
Tungsten	W
Titanium	Ti
Cadmium	Cd

The total collective concentration of all metals in Group 1 (expressed as indicated above) in any sample of the effluent, shall not exceed 50 mg / l, nor shall the concentration of any individual metal in a sample exceed 20 mg / l.

Group 2:

Metal	Expressed as
Lead	Pb
Selenium	Se

Mercury	Hg
	0 0 /

The total collective concentration of all metals In Group 2 (expressed as indicated above) in any sample of the effluent shall not exceed 10 mg / l, nor shall the concentration of any Individual metal in any sample exceed 5 mg / l.

OTHER ELEMENTS

Element	Expressed as
Arsenic	As
Boron	В

The total collective concentration of all elements (expressed as indicated above) in any sample of the effluent shall not exceed 20 mg / I.

RADIO-ACTIVE WASTES

Radio-active wastes or Isotopes: Such concentration as may be laid down by the Atomic Energy Board or any National Department:

Provided that, notwithstanding the requirements set out in this Part, the municipality reserves the right to limit the total mass of any substance or impurity discharged per 24 hours into the sanitation system from any premises.

METHOD OF TESTING

The method of testing in order to ascertain the concentration of any substance in this Schedule, shall be the test normally used by the municipality for these purposes, any person discharging any substance referred to in this Schedule shall ascertain the details of the appropriate test from the municipality.

SCHEDULE B: APPLICATION FORM FOR THE DISCHARGE OF INDUSTRIAL EFFLUENT TO THE MUNICIPALITY'S SANITATION SYSTEM

(Please complete application in block capitals)

and hereinafter referred to as the applicant, hereby apply in terms of the Water Services By-laws of the municipality for approval to discharge industrial effluent into the municipality's sanitation system in accordance with the information provided herein.

PART I

1, NATURE OF THE BUSINESS OR INDUSTRY CONCERNED:

2. NAME OR STYLE UNDER WHICH THE BUSINESS OR INDUSTRY IS CONDUCTED:

3. POSTAL ADDRESS OF THE BUSINESS OR INDUSTRY:

4. PHYSICAL STREET ADDRESS:

ERF NO OR FARM PTN: _____TOWNSHIP OR FARM: _____

5. If the business or industry is conducted by a company or closed corporation, state the name of the secretary, and if it is a partnership state the names of the partners:

6. THIS IS A NEW OR ESTABLISHED BUSINESS:

7. DESCRIPTION OF INDUSTRIAL OR TRADE PROCESS BY WHICH THE EFFLUENT WILL BE PRODUCED.

8, INFORMATION RELATING TO EMPLOYEES:

	Office	Factory
(1) Total number of dally employees not included in 4		
(2) Number of shifts worked per day:		
3 Number of da s worked er week:		
(4) Number of persons resident on the premises:		
5 Is a canteen provided?		

PART II

INFORMATION RELATING TO THE CONSUMPTION OF WATER

1. TOTAL NUMBER OF LITRES OF WATER CONSUMED IN SIX MONTHS:

	Meter No	Meter No	Meter No	Total
Water purchased from the municipality				
Water from borehole or other source				
Water entering with raw materials				
Section of plant served by meter				

Total A				
---------	--	--	--	--

2. WATER CONSUMPTION

(1) Industrial	kl/Month
(I) Quantity of water in product	
(ii) Quantity of water lost by evaporation	
(lii) Quantity of water used as boiler make-up	
(iv) Quantity of water for other uses (e.g. cooling, gardens, TOTAL B	etc)
(2) Domestic use	kl/Month
(ii) Total number of employees (Allow 1 kilolitre/person/mor	1th)
(i)Total number of employees permanently resident on t hostels (Allow1 kilolitre/person/month)	he premises e.g.
TOTAL C	
3. EFFLUENT DISCHARGE INTO SANITATION SYSTEM	1
(1) Metered volume (if known)Month.	kl/
(2) Estimated un-metered volume (see below*)	kl/
(3) Estimated rate of discharge	
(4) Period of maximum discharge (e.g. 07:00 to 08:00)	

* In the event that no effluent meter is installed on the premises, the estimated volume of un-metered effluent discharge to sewer is calculated as follows:

$$A - (B + C) =$$

······KI /Month

PART III

INFORMATION REGARDING THE COMPOSITION OF INDUSTRIAL EFFLUENT

Information relating to the chemical and physical characteristics of the effluent to be discharged:

- (1) Maximum temperature of effluent °C
 - (2) pH value
 - (3) Nature and amount of settleable solids
 - (4) Organic Content (Expressed as Chemical Oxygen Demand)
 - (5) Maximum total daily discharge (kilolitres)
 - (6) Maximum rate of discharge (kilolitres / hr)
 - (7) Periods of maximum discharge, (e.g. 7:00 am to 8:00 am)
 - (8) If any of the substances or their salts, specified in the table, are formed on the premises, a cross must be placed in the space in which the substance appears, and, if possible, the average concentration of this substance likely to be present in any effluent must also be stated.

TABLE

ELEMENTS	COMPOUNDS	OTHER SUBSTANCES
Arsenic mg/I	Ammonium mg/l	Grease and / or oil mg/l
Boron mg/l	Nitrate mg/l	Starch and / or sugars mg/I

84

Cadmium mg/l	Sul hide m /l	Synthetic detergents mg/
Chromium mg/l	Sul hate m II'	Tar and / or tar oils mg/l
Cobalt mg/l	Other (Specify) mg/l	Volatile Solvents mg/l
Copper mg/l	Others (Specify) mg/l	
Iron mg/I		
Lead mg/		
Manganese mg/l		
Mercury mg/		
Nickel mg/l		
Selenium mg/l		
Tungsten mg/l		
Titanium mg/l		
Zinc mg/l		
Other (Specify) mg/l		

(9) Any further Information as to kind or character, chemical compositions, concentrations or other properties peculiar to the industrial effluent to be furnished on a separate sheet and attached hereto.

PART IV

CONDITIONS RELATING TO THE ACCEPTANCE OF INDUSTRIAL EFFLUENT

- The applicant shall attach descriptions and a statement of the dimensions of grease and oil traps, screens, dilution and neutralising tanks and any other provision made for the treatment of the effluent prior to discharge to the sanitation system.
- 2. The applicant shall submit to the municipality, if requested, plans showing the reticulation systems on his premises for water and industrial effluent,
- 3. The applicant shall, in addition to complying with the provisions of the municipality's Water Services By-laws aimed at the protection of its employees, sewers and treatment plant from damage, comply with any direction concerned with such protection given by the municipality verbally or in writing for the purpose of ensuring the applicant's compliance with the said by-laws.
- 4. The applicant shall notify the municipality, as soon as possible after he becomes aware thereof, or at least 14 days before anything Is done to cause material alteration in the nature or quantity of the industrial effluent specified in this application or in any of the facts stated by him therein.
- 5. The applicant shall, within 30 days from the date of signature of this application, procure an accurately representative sample of not less than 5 litre of the industrial effluent to be discharged into the sewer, which sample shall be free of domestic sewage, and shall submit one half thereof to the municipality for analysis and also submit to the municipality a report on the sample made by an analyst appointed by him: Provided that in the case of a newly established Industry the period specified may be extended by the municipality for a period not exceeding six months or such further extended periods as the municipality In Its discretion may approve.
- 6. The applicant hereby declares and warrants that the Information given by him in this form, or otherwise, in connection with this application 1st to the best of his knowledge and belief, in all respects correct.
- 7. The applicant agrees that the said Information, being in all respects correct, shall form the basis on which this application Is granted by the municipality.

Signature and capacity of the applicant

2.

SCHEDULE C: FORMULA FOR THE CALCULATION OF EFFLUENT DISCHARGE CHARGES

1. The additional charge for industrial effluent for the disposal of high strength sewage to a wastewater treatment plant shall be determined in accordance with the following formula:

$$T_{e} = Q_{d} \left[o \left(\frac{COD_{e} - COD_{d}}{COD_{d}} \right) + b \left(\frac{P_{e} - P_{d}}{P_{d}} \right) + c \left(\frac{N_{e} - N_{d}}{N_{d}} \right) \right]$$

Where Tc = Extraordinary' Treatment Cost to Customer QC wastewater Volume discharged by customer in kl t = Unit Treatment cost of wastewater in R/kl

CODd = Total COD of wastewater discharged by customer in milligrams/litre and is Inclusive of both the biodegradable and nonbiodegradable portion of the COD

CODd = Total COD of domestic wastewater in milligrams per litre

Pc = Ortho-phosphate concentration of wastewater discharged by customer in milligrams phosphorus per litre

Pd = Ortho-phosphate concentration of domestic wastewater in milligrams phosphorus per litre

Nc = Ammonia concentration of wastewater discharged by customer in milligrams of nitrogen per litre

Nd = Ammonia concentration of domestic wastewater in milligrams of nitrogen per litre

a = Portion of the costs directly related to COD

b = Portion of the costs directly related to the removal of phosphates

c = Portion of the costs directly related to the removal of nitrates

Different terms	Value
Т	R0,82/kl
CODd	600 mg/l
Pd	10 mg/l

PROVINCIAL NOTICE 776 OF 2024

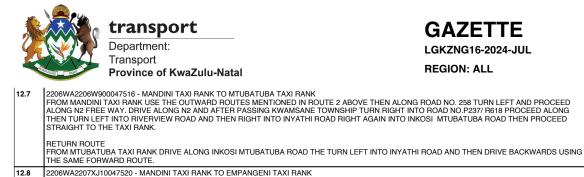
		transport Department: Transport Province of KwaZulu-Natal		GAZETTE LGKZNG16-2024-JUL REGION: ALL
1)	Application Nur	nber: APP0179131	2)	Gazette Number: LGKZNG16-2024-JUL
3)	Applicant: BM N ID NO. 5204105 Association: NO	703089	4)	Applicant Address: 49 MPUNGOSE STREET SITHEMBILE,GLENCOE 3000
5)	Existing Licenc ID NO. 4501155	e Holder: MM DESAI 105052	6)	Existing Licence Holder Address: 49 MPUNGOSE STREET SITHEMBILE GLENCOE 3000
7)	Type of application	ion: NORMAL TRANSFER	8)	Operating Licence Number: LGKZN0201000153
9)	Vehicle Type: B	US	10)	1 X 37 (SEATED) + 3 (STANDING)
11)	Region: UMZIN	/ATHI		
12.1	 KZPRERC2962503 - VARIOUS BUS ROUTES – DESAI – FROM ECONOMIC SUPPLY STORE AND RETURN PERSONS AND THEIR PERSONAL EFFECTS: ROUTE: FROM ECONOMIC SUPPLY STORE IN GANDHI ROAD VIA BIGGAR STREET, KAREL LANDMAN STREET, BLACK STREET & CELLE STREET TO THE TEMBALIHLE LOC (KHUMALO STORE) AND RETURN. FROM ECONOMIC SUPPLY STORE IN GANDHI ROAD VIA BIGGAR STREET, KAREL LANDMAN STREET, CELLE STREET TO TEMBALIHLE LOC (KHUMALO STORE) AND RETURN. FROM ECONOMIC SUPPLY STORE IN GANDHI ROAD ALONG DOYLES ROAD ONTO PROVINCIAL ROAD N0.376 THEN ONTO DISTRICT ROAD 190 TO BLEOMHOF AND RETURN. FROM ECONOMIC SUPPLY STORE IN GANDHI ROAD ALONG BIGGAR STREET, KAREL LANDMAN STREET, BLACK STREET, CELLE STREET, BIGGAF STREET, BOUNDARY ROAD THEN ALONG DISTRICT ROAD ALONG BIGGAR STREET, KAREL LANDMAN STREET, BLACK STREET, CELLE STREET, BIGGAF STREET, BOUNDARY ROAD THEN ALONG DISTRICT ROAD 461 PASS THE CEMETRY TO PROVINCIAL ROAD N0.33 THEN ALONG PROVINCIAL ROAD NO.33 TO INDUMENI MINE AND RETURN. FROM ECONOMIC SUPPLY STORE IN GANDHI ROAD ALONG BIGGAR STREET ONTO PROVINCIAL ROAD NO.356 TO NORTHFIELD COLLIERY GATE AND RETURN. 			

		transport Department: Transport Province of KwaZulu-Natal		GAZETTE LGKZNG16-2024-JUL REGION: ALL
1)	Application Nun	nber: APP0158545	2)	Gazette Number: LGKZNG16-2024-JUL
3)	Applicant: BM H ID NO. 55071252 Association: PM		4)	Applicant Address: P O BOX 337 UNDERBERG 3257
5)	Existing Licence ID NO. NOT APF	e Holder: NOT APPLICABLE ² LICABLE	6)	Existing Licence Holder Address: NOT APPLICABLE
7)	Type of applicat	ion: ADD AUTHORISATIONS/ROUTES	8)	Operating Licence Number: LGKZN0403000746
9)	Vehicle Type: M	IDIBUS	10)	1 X 22 (SEATED) + 0 (STANDING)
11)	Region: UMGUN	IGUNDLOVU		
12.1	FROM SYMONS ROAD JOIN N3 F PROCEED AND DROP OFF PASS RETURN ROUTE FROM TONGAAT HIGHWAY) PRO PROCEED PASS	ROCEED ALONG N3 AND TURN LEFT TO JOIN N2 PROC I TURN LEFT TO MAIN ROAD (GOPALALL HURBANS ROAD SENGERS AND PICK UP PASSENGERS AND RETURN BA(TAXI RANK INTO MARKET LANE THEN TURN LEFT INTO CEED AND TURN RIGHT TO TONGAAT PLAZA AND JOIN I	EED AND TA) PROCEED CK.) MAIN ROAD N2 PROCEED	Z STREET, LEFT TO ALBERT LUTHULI STREET BECOMING DURBAN KE TONGAAT OFF RAMPTURN LEFT INTO M43 (WATSON HIGHWAY) AND TURN RIGHT TO MARKET LANE TO TONGAAT TAXI RANK 0 (GOPALALL HURBANS ROAD) TURN RIGHT TO M43 (WATSON 0 AND TAKE N3 PIETERMARITZBURG AT SPAGHETTI JUNCTION MOTALA OFF RAMP TURN LEFT TO CHURCH STREET RIGHT INTO
12.2	FROM APPROVE PROCEED TO N TURN LEFT TO I	EW ENGLAND ROAD TURN RIGHT TO N3 PROCEED STR/	AIGHT WITH	TO LANGALIBALELE STREET, TURN RIGHT TO BOSHOFF STREET N3 THEN TURN LEFT TO N2 AND TURN RIGHT TO P237 ROAD, XI RANK. OFFLOAD AND RETURN WITH PASSENGERS TO

		transport Department: Transport Province of KwaZulu-Natal		GAZETTE LGKZNG16-2024-JUL REGION: ALL
1)	Application Nun	nber: APP0179200	2)	Gazette Number: LGKZNG16-2024-JUL
3)	Applicant: LB SI ID NO. 77022855 Association: KL		4)	Applicant Address: P.O BOX 3907 LADYSMITH 3370
5)	Existing Licence ID NO. NOT APP	e Holder: NOT APPLICABLE PLICABLE	6)	Existing Licence Holder Address: NOT APPLICABLE
7)	Type of applicat	tion: INCREASE IN CARRYING CAPACITY AND COV	8)	Operating Licence Number: LGKZN0303000616
9)	Vehicle Type: M	IDIBUS	10)	1 X 22 (SEATED) + 0 (STANDING)
11)	Region: UTHUK	ELA		
12.1	INBOUND. FROM APPROVED TAXI RANK AT SECTION E SUPERMARKET, CHIEF LUTHULI STREET TURN RIGHT INTO MOSES MABIDA STREET, TURN LEFT INT P333 ROAD, TURN RIGHT INTO PIETERS ROAD, TURN LEFT TO HELPMEKAAR ROAD, DANSKRAAL LOAD AND OFFLOAD, PROCEED TO HELPMEKA ROAD, TURN LEFT INTO NEWCASTLE ROAD AND TURN LEFT INTO THOMPSON ROAD, ILLING ROAD LOAD AND OFFLOAD, TURN RIGHT INTO ALFF STREET, TURN LEFT INTO CRAWSHAW ROAD INTO LYELL STREET TURN LEFT INTO LYELL STREET, ALTERNATIVELY, PROCEED ALONG ALFRED STREET TURN LEFT INTO MURCHISON STREET OFF LOAD ALONG MURCHISON AND TURN LEFT INTO KING STEED AND LEFT INTO LYELL STREET TURN RIGHT INTO LYELL STREET TAXI RANK. OUTBOUND. FROM ILLING ROAD TAXI RANK, TURN RIGHT INTO ALFRED STREET, TURN RIGHT INTO NEWCASTLE ROAD N11, TURN LEFT INTO DRIEFONTEIN R TURN LEFT INTO D287 ROAD ALONG D287 OFFLOAD AND LOAD, TURN LEFT OR RIGHT INTO ESIDAKENI BURFORD TAXI RANK. NB: LOAD AND OFFLOAD AT APPROVED AREAS ONLY.			
12.3	INBOUND. FROM QINISA TAXI RANK ,ALONG QINISA ROAD INTO PIETERS INDUSTRIAL AREA PICK UP OR OFFLOAD PASSENGERS AND PROCEED ALONG QINIS ROAD TURN RIGHT INTO PIETERS ROAD ALONG PIETERS ROAD TURN LEFT INTO HELPMEKAAR ROAD,ALONG HELPMEKAAR ROAD TURN LEFT INT NEWCASTLE N11 ALONG NEWCASTLE ROAD N11 TURN LEFT INTO THOMPSON ROAD INTO ILLING ROAD OFFLOAD ALONG ILLING ROAD TURN RIGH INTO ALFRED STREET ALONG ALFRED STREET TURN LEFT INTO CRAWSHAW ROAD ALONG CRAWSHAW ROAD INTO LYELL STREET ALONG LYELL STREET TURN LEFT INTO LYELL STREET TAXI RANK. OR FROM ALFRED STREET TURN LEFT INTO MURCHISON STREET ALONG MURCHISON STREET TURN LEFT INTO KING STREET,ALONG KING STREET TURN LEFT INTO LYELL STREET,ALONG LYELL STREET TURN RIGHT INTO LYELL STREET TURN LEFT INTO KING STREET,ALONG KING STREET TURN LEFT INTO LYELL STREET,ALONG LYELL STREET TURN RIGHT INTO LYELL STREET TURN LEFT INTO KING STREET,ALONG KING STREET TURN LEFT INTO LYELL STREET,ALONG LYELL STREET TURN RIGHT INTO LYELL STREET TAXI RANK.			
	ALONG CRAWS		LE N11 T	STREET TURN RIGHT INTO LYELL STREET INTO CRAWSHAW ROAD URN RIGHT INTO HELPMEKAAR ROAD ALONG HELPMEKAAR ROAD ALONG QINISA ROAD INTO QINISA TAXI RANK.

		transport Department: Transport Province of KwaZulu-Natal		GAZETTE LGKZNG16-2024-JUL REGION: ALL
1)	Application Nur	nber: APP0178558	2)	Gazette Number: LGKZNG16-2024-JUL
3)	Applicant: TZ M ID NO. 45111653 Association: KV		4)	Applicant Address: 925 KWAMAKHUTHA T/SHIP AMANZIMTOTI 4126
5)	Existing Licence ID NO. NOT APP	e Holder: NOT APPLICABLE PLICABLE	6)	Existing Licence Holder Address: NOT APPLICABLE
7)	Type of applicat	tion: INCREASE IN CARRYING CAPACITY AND COV	8)	Operating Licence Number: LGKZN1103001130
9)	Vehicle Type: M	IDIBUS	10)	1 X 22 (SEATED) + 0 (STANDING)
11)	Region: NINGIZ	MU 1		
12.1	-			
	CLINICON THE F ROADTURN LEF RAMP, TURN LEF STRAIGHT INTO LEFT INTO M4 F MOORE ROAD, I RUSSEL STREE	T TO JOIN M37 PASS SOUTHGATE INDUSTRIAL AREA, PROC FT TO JOIN KINGSWAY ROAD, (PROCEED TO PASS KINGSW THE TAXI RANK IN ABOURTOWN. FROM ABOURTOWN MALI REEWAYNORTH BOUND, PROCEED AND TURN LEFT INTO J RIGHT INTO WARWICK AVENUE, RIGHT INTO ALICE STREET T, LEFT INTO ALEXANDRA STREET, AND PROCEED TO THE	AKHUTH, CEED TO VAY HOS L TURN IACOBS T, RIGHT TAXI RA	A SERVICE STATION ON THE LEFT, TURN RIGHT INTO MASON D CROSS THE FREEWAY OVER THE BRIDGE PASS MOSSKOLNIK ON SPITAL). TURN LEFT IN TO OPPENHEIMER ROAD AND PROCEED LEFT INTO ABOUR ROAD, TURN RIGHT INTO DICKENS ROAD, TURN OFF RAMP (DROP ONLY) BACK TO FREEWAY, TURN LEFT INTO INTO GREY STREET, RIGHT INTO SMITH STREET, RIGHT INTO INTO SITU STREET, RIGHT INTO SMITH STREET, RIGHT INTO INK IN NO: 108 AND RETURN USING THE SAME APPROVED ROUTE.
12.3	FROM AN APPR ON THE RIGHT, NEXT TO THE FI ON THE LEFT JC ROAD, TURN RI RANK IN ARBOU RIGHT, PASS SF PROSPECTOON TURN RIGHT TC	PASS KWASHABALALA, TURN LEFT INTO SOMPUKANE ROA JUL GOSPEL CHURCH (KWAMAKHUTHA CEMETERY ON THE JIN M37, TURN RIGHT INTO PARKS BRIDGE INTO KYNOCHR GHT INTO OPPENHEIMER, PASS EZIMBOKODWENI RAILWAY JR TOWN. FROM ARBOUR TOWN TAXI RANK CROSS ARBOU IELL GARAGE (GRANTS), ON THE LEFT, CROSS OVER THE F ROAD, PASS DEPT OF HOME AFFAIRS ON THE LEFT, PASS	4N PASS D, PASS E RIGHT) OAD, PA Y STATIC JR ROAL FREEWA TRADE JD RETU	COASTAL COLLEGE ON THE LEFT PASS KWAMAKHUTHA CLINIC KWAMAKHUTHA SERVICE STATION ON THE RIGHT, TURN RIGHT , PROCEED STRAIGHT TILL PASSING ZUZUMQHELE HIGH SCHOOL SS SIYADUMA DEPOT ON THE RIGHT, TURN LEFT INTO DICKEN DN, TURN RIGHT INTO ARBOUR ROAD, AND PROCEED TO TAXI DTO JOIN OPPENHEIMER ROAD, PASS CHICKEN LICKEN ON THE Y, TURN LEFT INTO KINGS WAY ROAD, PROCEED TO CENTRE ON THE LEFT, TURN INTO ISIPINGO OLD MAIN ROAD, INN USING THE SAME ROUTE. NO PICKING UP OF PASSENGERS
12.4		00148159 - ARBOURTOWN TO KWAMAKHUTHA.		
	PROCEED STRA	ED TAXI IN ARBOURTOWN TURN RIGHT INTO M37, PASSING IGHT AND TURN TO P14, THEN RIGHT INTO M37 KWAMAKHI ND RETURN USING THE SAME APPROVED ROUTE.	UTHA, T	FACTORY PROCEED STRAIGHT, PASS WOODHOUSE USING M37 URN LEFT TO MAIN ROAD AND PROCEED TO KWA MAKHUTHA TAXI
12.5	2209WC2206ME	00148160 - KWAMAKHUTHA TO ATHLONE PARK VIA ARBOU	RTOWN	
	GARAGE, PASS KINGSWAY ROA CENTRE IN RAN FREEWAY, TUR	THE SOUTH GATE INDUSTRIAL AREA ON THE RIGHT HAND D, PASSKINGSWAY HOSPITAL ON THE LEFT. TURN LEFT IN K 66. FROM ATHLONE PARK CENTRE RANK 66, TURN LEFT I N RIGHT INTO ABOUR ROAD AND PROCEED TO TAXI RANK EOCONDITIONS:THE APPLICANTS ARE ALLOWED TO RANK/	SIDE, TU TO KING NTO LIN	LEFT INTO M37E, PROCEED STRAIGHT PASS WOODHOUSE URN LEFT TO CROSS OVER THE FREEWAY AND TURN LEFT INTO 8 ROAD TURN LEFT INTO WARNER ROAD, TO ATHLONE PARK IXOUT ROAD, TURN RIGHT INTO DICKING ROAD, CROSS OVER THE JUTOWN, TURN TO KWAMAKHUTHA USING THE SAME EHICLES ACCORDING TO THE NUMBER OF BAYS ALLOCATED BY
12.6	FROM WADE RO			OODHOUSE SUPERMARKET THEN TURN RIGHT M35, PASSING ENT PRIMARY SCHOOL IN LOTUS PARK STRAIGHT TO ISIPINGO
12.7	FROM KWAMAK	TO MOSS KOLNICK ROAD TURN LEFT TO LAVENDER GATE [ISING OL DRIVE TO	LD MAIN ROAD (M35), TURN TO AMANZIMTOTI ROAD TURN LEFT TO O INDUSTRIAL PARK AUNDE FACTORY AND RETURN ALONG THE

	transport Department: Transport Province of KwaZulu-Natal		GAZETTE LGKZNG16-2024-JUL REGION: ALL
)	Application Number: APP0177120	2)	Gazette Number: LGKZNG16-2024-JUL
)	Applicant: NP MHLONGO ID NO. 7509060914085 Association: MANDINI-SUNDUMBILI AND TUGELA TAXI O.A	4)	Applicant Address: P O BOX 3863 MANDENI 4491
)	Existing Licence Holder: NOT APPLICABLE ID NO. NOT APPLICABLE	6)	Existing Licence Holder Address: NOT APPLICABLE
)	Type of application: NEW OPERATING LICENCE Vehicle Type: MIDIBUS	8) 10)	Operating Licence Number: LGKZN0903000537 1 X 17-35 (SEATED) + 0 (STANDING)
1)	Region: ILEMBE		
2.1	2206WA2206W900047517 - MANDINI TAXI RANK TO NONGOMA		
	FROM MANDINI TAXI RANK USE THE OUTWARDS ROUTES AS STATED I BECOMING KING DINIZULU HIGHWAY IN ULUNDI WHICH CHANGES BAC THEN IN NONGOMA STILL ALONG THE SAME ROUTE TURN LEFT INTO N	K TO R66 AF	TER PASSING ULUNDI,
	REVERSE ROUTE.		
2.2	FROM NONGOMA TAXI RANK TURN RIGHT INTO R66 THEN PROCEED S 2206WA1205GJ10047523 - MANDINI TO STANGER	TRAIGHT TO	THE STARTING POINT USING THE SAME FORWARD ROUTE.
2.2			
2.3	FROM MANDINI TAXI RANK MAKE USE OF OUTWARD ROUTES AS DETA BLYTHEDALE BEACH IN STANGER TURN RIGHT INTO LINK STREET ANI RANK. RETURN USING THE SAME ROUTE 2206WA2206LS10047529 - MANDINI TAXI RANK TO DURBAN TAXI RANK		
	FROM MANDINI TAXI RANK PROCEED ALONG AN OUTWARD ROAD FRO TURN LEFT INTO ROAD NO.258 THEN PROCEED ONTO AN ON RAMP TO BLYTHEDALE BEACH DRIVE ALONG R74 AND THEN JOIN INTO N2 FREE LEFT INTO M4, THEN PROCEED TOWARDS THE CITY CENTRE ALONG AN ROAD, PROCEED ALONG AND TURN RIGHT INTO LEOPOLD STREET TH SMITH STREET THEN RIGHT INTO WARWICK AVENUE. RIGHT INTO ALIC INTO THE TEACHER'S CENTRE TAXI RANK.	0 R102, TURN WAY. PROCI M4 AND TURI EN LEFT MA	I LEFT SOUTHWARDS ALONG R102.AT STANGER TURN LEFT IN EED ALONG N2 FREEWAY AND TURN LEFT AT UMHLANGA INTO I N RIGHT INTO M17W ARGYLE ROAD THEN LEFT INTO R102 UMGI RKET ROAD AND THEN JOIN WILLIAMS ROAD. TURN RIGHT INTO
	ALTERNATIVE ROUTE FROM MANDINI TAXI RANK PROCEED AS STATED ABOVE IN ROUTE 1.A CLOETE JUNCTION TURN LEFT INTO N3 TOWARDS EAST THEN JOIN OL PROCEED ALONG AND DROP OFF PASSENGERS AT BEREA STATION TI AND PROCEED AS STATED ABOVE TO THE FINAL DESTINATION.	D DUTCH R	OAD BECOMING ALICE STREET THEN RIGHT INTO MARKET ROA
	RETURN ROUTE FROM TEACHER'S CENTRE TAXI RANK EITHER RIGHT INTO UMGENI RO PROCEED STRAIGHT INTO N3 FREEWAY AND DRIVE BACKWARDS USIN ROAD THEN PROCEED AS STATED IN THE FORWARD ROUTE ABOVE.		
2.4	2206WA2100DX10047487 - MANDINI TAXI RANK TO MELMOTH TAXI RANI FROM MANDINI TAXI RANK USE THE OUTWARD ROUTES AS STATED IN STREET TURN RIGHT INTO VICTORIA STREET AND THEN TURN LEFT IN	ROUTE 2 AE	BOVE THEN ALONG R66/ R34 MELMOTH BECOMING PIET RETIEF I'H TAXI RANK.
	FROM MELMOTH TAXI RANK TURN RIGHT INTO VICTORIA STREET AND BACKWARDS TO THE STARTING POINT USING THE SAME FORWARD RO		PIET RETIEF STREET BECOMING R66 PROCEED ALONG
2.5	2206WA22076110047489 - MANDINI TAXI RANK TO ULUNDI TAXI RANK FROM MANDINI TAXI RANK USE THE OUTWARD ROUTES AS STATED IN INTO KING DINIZULU HIGHWAY IN ULUNDI TURN RIGHT INTO PRINCESS	ROUTE 2 A	
	REVERSE ROUTE. FROM ULUNDI TAXI RANK TURN RIGHT INTO PRINCESS MAGOGO STRE BACKWARDS ALONG THE SAME FORWARD ROUTE.	EET THEN LE	EFT INTO KING DINIZULU HIGHWAY BECOMING R66 THEN DRIVE
2.6	2206WA22071T10047514 - MANDINI TO ESHOWE		
	FROM MANDINI TAXI RANK TURN LEFT INTO ROAD NO.P459 BECOMING ALSO CHANGES INTO ROAD NO.P265, PROCEED ALONG AND TURN LEF PROCEED ALONG R66, TURN LEFT INTO ROAD NO.P233 BECOMING JOI OSBORNE ROAD AND INTO A ROAD WHICH LEADS TO ESHOWE TAXI R.	FT AND JOIN	I R102.TURN LEFT AND
	ALTERNATIVE ROUTE: FROM MANDINI TAXI RANK TURN RIGHT INTO ROAD NO.459 TURN LEFT STRAIGHT AND TURN LEFT INTO R102 THEN DRIVE ALONG AS STATED		
	ALTERNATIVELY: DRIVE ALONG ROAD NO.258 AND TURN LEFT INTO N2 FREE WAY THEN AND PROCEED ALONG R66 THEN LEFT TURN INTO KANGELA ROAD AN BUTHELEZI DRIVE AND LEFT INTO OSBORNE ROAD THEN RIGHT INTO / TAXI RANK.	D LEFT TURI	N IN TO MANGOSUTHU
	REVERSE ROUTE: FROM ESHOWE TAXI RANK TURN LEFT INTO MAIN ROAD THEN RIGHT I BACKWARDS USING THE SAME FORWARD ROUTE OR FROM JOHN ROS MANGOSUTHU BUTHELEZI DRIVE AND RIGHT INTO KANGELA ROAD TH	SS HIGHWAY	PROCEED INTO OSBORNE ROAD, THEN RIGHT INTO



12.8 2206WA2207XJ10047520 - MANDINI TAXI RANK TO EMPANGENI TAXI RANK FROM MANDINI TAXI RANK TO EMPANGENI TAXI RANK, TURN RIGHT FROM MANDINI ROBOT, TURN LEFT INTO R102 (N2), TURN RIGHT USING TANNER ROAD TO EMPANGENI TAXI RANK DROP OFF AND PICK UP AT THE RANK, BACK TO MANDINI USING THE SAME ROUTE

2	Department: Transport Province of KwaZulu-Natal		LGKZNG16-2024-JUL REGION: ALL		
)	Application Number: APP0120545	2)	Gazette Number: LGKZNG16-2024-JUL		
8)	Applicant: TE MNTAMBO ID NO. 8208125713082 Association: OSIZWENI UTRECHT B.TAXI ASSOCIATION	4)	Applicant Address: PO BOX 50137 OSIZWENI 2952		
)	Existing Licence Holder: NOT APPLICABLE ID NO. NOT APPLICABLE	6)	Existing Licence Holder Address: NOT APPLICABLE		
)	Type of application: ADD AUTHORISATIONS/ROUTES	8)	Operating Licence Number: LGKZN0103000326		
))	Vehicle Type: MIDIBUS	10)	1 X 21 (SEATED) + 0 (STANDING)		
1)	Region: AMAJUBA				
12.1	KZPRERC2794678 - NEWCASTLE TAXI RANK TO ERMELO TAXI RANK (FROM NEWCASTLE TAXI RANK IN TERMINUS STREET PROCEED STR. INTO ALLEN STREET TURN LEFT ONTO N11 ROAD TO JOIN VOLKRUS N11 ROAD TO ERMELO WITH KIRKLAND STREET TURN RIGHT INTO JO STREET INTO APPROVED TAXI RANK IN ERMELO AND RETURN.	AIGHT INTO VO	OORTREKKER STREET TURN LEFT INTO KIRKLAND TURN RIGHT OLKRUST WITH LAINGSNEK STREET AMERSFOORT ENTER WITH		
2.2	KZPRERC2794727 - NEWCASTLE TAXI RANK TO PIET RETIEF TAXI RAI FROM NEWCASTLE TAXI RANK IN TERMINUS STREET PROCEED STR. INTO ALLEN STREET TURN LEFT TO N11 PASS CHARLESTOWN INTO TOWNSHIP INTO VAN RIEBIEK STREET AT WAKKERSTROOM TURN LE STREET AT PIET RETIEF TURN RIGHT TO ZUIDEND STREET TURN LEI	AIGHT INTO VO LANGSNEK ST EFT TO KRUGE	JORTREKKER STREET TURN LEFT INTO KIRKLAND TURN RIGHT REET AT VOLKRUST, TURN RIGHT INTO R543 PASS VUKUZAKHE R STREET INTO R543 PASS DURKES DROP (MAPOLA) INTO KERK		
2.3	KZPRERC2794776 - NEWCASTLE TAXI RANK TO SECUNDA (ROUTE NO FROM NEWCASTLE TAXI RANK IN TERMINUS STREET LEFT KIRKLAND PASS STANDERTON PROCEED STRAIGHT TURN LEFT R23 RIGHT INT TAXI RANK AND RETURN.	STREET TUR	N LEFT ALLEN STREET LEFT JOINING N11 PROCEED STRAIGHT RIGHT TO A LUTHULI STREET SOEKODIBENG STREET TO SECUNI		
2.4	KZPRERC2794825 - NEWCASTLE TAXI RANK TO LADYSMITH TAXI RANK (ROUTE NO 56) FROM NEWCASTLE TAXI RANK IN TERMINUS STREET PROCEED STRAIGHT INTO VOORTREKKER STREET TURN LEFT INTO KIRKLAND TURN RIGHT INTO ALLEN STREET TURN RIGHT INTO N11 TURN RIGHT ONTO CROWSHOW STREET TURN LEFT INTO ALEXANDRA STREET TURN RIGHT FORBES STREET TURN RIGHT INTO QUEEN STREET INTO APPROVED TAXI RANK IN LADYSMITH AND RETURN.				
2.5	KZPRERC2794874 - NEWCASTLE TAXI RANK TO FRANKFORT TAXI RANK (ROUTE NO 58) FROM NEWCASTLE TAXI RANK IN TERMINUS STREET PROCEED STRAIGHT INTO VOORTREKKER STREET TURN LEFT INTO KIRKLAND TURN RIGHT INTO ALLEN STREET TURN LEFT INTO R34 TURN RIGHT INTO R103 TURN LEFT INTO R34 ENTER WITH BACK STREET IN FRANKFORT TURN RIGHT INTO NAMAHADI STREET INTO APPROVED TAXI RANK IN FRANKFORT AND RETURN.				
2.6	KZPRERC2795168 - UTRECHT TAXI RANK TO WITBANK TAXI RANK (ROUTE NO 67) FROM UTRECHT TAXI RANK HOOK STREET TURN RIGHT TO VAN ROYEN STREET TURN LEFT VOOR STREET TURN RIGHT TO R34 TURN RIGHT TO N1 AMERSFOORT SCHOENING STREET TURN LEFT TO SYBRAND VAN NIEKERK STREET R39 TO MARGEZON R39 TURN RIGHT TO R17 TURN LEFT TO R3 TO BETHEL R545 CHURCH STREET TURN RIGHT WITH CLER STREET TURN R545 TURN LEFT TO PROVINCIAL ROAD TURN RIGHT TO VOORTREKKER STREET TURN LEFT TO EADIE STREET TO WITBANK TAXI RANK AND RETURN.				
2.7	KZPRERC2795021 - UTRECHT TAXI RANK TO FRANKFORT TAXI RANK UTRECHT TAXI RANK HOOG STREET TURN RIGHT TO VAN ROOYEN S TURN RIGHT TO RIO3 TURN LEFT INTO R34 WITH BACK STREET IN FF FRANKFORT AND RETURN.	STREET TURN	LEFT VOOR STREET TURN RIGHT R34 TURN LEFT N11 RIGHT R34		
12.8	KZPREFC2917570 - OSIZWENI TO THEKU MALL FROM MAKHANYA TAXI RANK TAKE LEFT TO OA75 STREET, CROSS OA63 STREET, TURN RIGHT TO OSIZWENI 3 STREET PROCEED STRAIGHT, JOIN OB53 STREET, PROCEED TOWARDS XOLANI HIGH SCHOOL AND QHUBIMFUNDO PRIMARY ON THE LEFT, TURN LEFT TO OB1/ MADIBA STREET, PROCEED STRAIGHT, TURN LEFT TO OB STREET THEN TURN RIGHT TO P483, PROCEED TOWARDS GLOBAL FUELING STATION, AT THE ROBOT TURN RIGHT AND TURN RIGHT TOWARDS THEKU MALL TAXI RANK AND RETURN TO OSIZWENI THE SAME ROUTE, ON THE ROUTE THERE IS PICKING UP AND DROPPING OF PASSENGERS.				
2.9	KZPRERC2794629 - NEWCASTLE TAXI RANK TO VEREENIGING TAXI R FROM NEWCASTLE TAXI RANK IN TERMINUS STREET PROCEED STR. INTO ALLEN STREET TURN LEFT INTO R34 TURN LEFT INTO GENERA VEREENIGING (ORANGE VAAL) TAXI RANK AND RETURN.	AIGHT INTO VO	ORTREKKER STREET TURN LEFT INTO KIRKLAND TURN RIGHT		
2.10	KZPRERC2794972 - UTRECHT TAXI RANK TO PARK CITY (JHB) TAXI RANK (ROUTE NO 57) FROM UTRECHT TAXI RANK TO HOOG STREET RIGHT VAN ROYEN STREET LEFT VOOR STREET RIGHT R84 MEMEL ROAD PROCEED AND JOIN N3 TURN LEFT TO JOHANNESBURG INTO M2 WEST OFF RAMP LEFT HARROW ROAD LEFT MOSLEY STREET 6 RIGHT END STREET LEFT JOBBE STREET INTO VAN WELLEIGH LEFT PLEIN STREET RIGHT RISSIK STREET RIGHT BEVIER STREET LEFT WANDERER LEFT TO PARK CITY TAXI RANK AND				
2.11	RETURN. KZPRERC2795070 - UTRECHT TAXI RANK TO BARAGWANETH TAXI RANK (ROUTE NO 60) FROM UTRECHT TAXI RANK HOOK STREET TURN RIGHT TO VAN ROYEN STREET TURN LEFT VOOR STREET TURN RIGHT TO R34 TURN RIGHT TO N11 INTO VOLKSRUST TURN LEFT ADELAIDE TAMBO TURN RIGHT R33 LEFT ONTO N3 LEFT INTO M2 WEST TURN LEFT INTO M1 SOUTH ONTO VAN DER BYL PARK/ SOWETO (131) FOLLOW 115A SOWETO ROUTE BARAGWANETH TAXI RANK AND RETURN.				
2.12					
2.13					

2		transport		GAZETTE
2		Transport Province of KwaZulu-Natal		REGION: ALL
1)	Application Nun	nber: APP0120513	2)	Gazette Number: LGKZNG16-2024-JUL
3)	Applicant: JM N ID NO. 52010757	XUMALO	4)	Applicant Address: PO BOX 51155 NEWCASTLE 2940
5)	Existing Licence ID NO. NOT APF	• Holder: NOT APPLICABLE LICABLE	6)	Existing Licence Holder Address: NOT APPLICABLE
7) 9) 11)	Type of applicat Vehicle Type: M Region: AMAJU		8) 10)	Operating Licence Number: LGKZN0103000212 1 X 15 (SEATED) + 0 (STANDING)
12.1	FROM NEWCAS INTO ALLEN STE N11 ROAD TO E	REET TURN LEFT ONTO N11 ROAD TO JOIN VOLKRU	RAIGHT INTO VO	ORTREKKER STREET TURN LEFT INTO KIRKLAND TURN RIGHT OLKRUST WITH LAINGSNEK STREET AMERSFOORT ENTER WITH ET TURN LEFT INTO ENNIS STREET TURN RIGHT INTO NAUDE
12.2	KZPRERC279472 FROM NEWCAS INTO ALLEN STF TOWNSHIP INTO	27 - NEWCASTLE TAXI RANK TO PIET RETIEF TAXI R ILE TAXI RANK IN TERMINUS STREET PROCEED ST IEET TURN LEFT TO N11 PASS CHARLESTOWN INT(VAN RIEBIEK STREET AT WAKKERSTROOM TURN	RAIGHT INTO VO D LANGSNEK STI LEFT TO KRUGE	46) DORTREKKER STREET TURN LEFT INTO KIRKLAND TURN RIGHT REET AT VOLKRUST, TURN RIGHT INTO R543 PASS VUKUZAKHE R STREET INTO F543 PASS DURKES DROP (MAPOLA) INTO KERK END STREET INTO POET RETIEF TAXI RANK AND RETURN.
12.3	FROM NEWCAS	TON PROCEED STRAIGHT TURN LEFT R23 RIGHT IN	ND STREET TURI	N LEFT ALLEN STREET LEFT JOINING N11 PROCEED STRAIGHT RIGHT TO A LUTHULI STREET SOEKODIBENG STREET TO SECUNDA
12.4	KZPRERC2794825 - NEWCASTLE TAXI RANK TO LADYSMITH TAXI RANK (ROUTE NO 56) FROM NEWCASTLE TAXI RANK IN TERMINUS STREET PROCEED STRAIGHT INTO VOORTREKKER STREET TURN LEFT INTO KIRKLAND TURN RIGHT INTO ALLEN STREET TURN RIGHT INTO N11 TURN RIGHT ONTO CROWSHOW STREET TURN LEFT INTO ALEXANDRA STREET TURN RIGHT INTO FORBES STREET TURN RIGHT INTO QUEEN STREET INTO APPROVED TAXI RANK IN LADYSMITH AND RETURN.			
12.5	KZPRERC2794874 - NEWCASTLE TAXI RANK TO FRANKFORT TAXI RANK (ROUTE NO 58) FROM NEWCASTLE TAXI RANK IN TERMINUS STREET PROCEED STRAIGHT INTO VOORTREKKER STREET TURN LEFT INTO KIRKLAND TURN RIGHT INTO ALLEN STREET TURN LEFT INTO R34 TURN RIGHT INTO R103 TURN LEFT INTO R34 ENTER WITH BACK STREET IN FRANKFORT TURN RIGHT INTO NAMAHADI STREET INTO APPROVED TAXI RANK IN FRANKFORT AND RETURN.			
12.6	KZPRERC2795168 - UTRECHT TAXI RANK TO WITBANK TAXI RANK (ROUTE NO 67) FROM UTRECHT TAXI RANK HOOK STREET TURN RIGHT TO VAN ROYEN STREET TURN LEFT VOOR STREET TURN RIGHT TO R34 TURN RIGHT TO N11 AMERSFOORT SCHOENING STREET TURN LEFT TO SYBRAND VAN NIEKERK STREET R39 TO MARGEZON R39 TURN RIGHT TO R17 TURN LEFT TO R39 TO BETHEL R545 CHURCH STREET TURN RIGHT WITH CLER STREET TURN R545 TURN LEFT TO PROVINCIAL ROAD TURN RIGHT TO VOORTREKKER STREET TURN LEFT TO EADIE STREET TO WITBANK TAXI RANK AND RETURN.			
12.7	UTRECHT TAXI I	R103 TURN LEFT INTO R34 WITH BACK STREET IN	I STREET TURN I) .EFT VOOR STREET TURN RIGHT R34 TURN LEFT N11 RIGHT R34 RN RIGHT INTO NAMAHADI STREET INTO APPROVED TAXI RANK IN
12.8	FROM MAKHAN OB53 STREET, F PROCEED STRA RIGHT AND TUR	ROCEED TOWARDS XOLANI HIGH SCHOOL AND QH IGHT, TURN LEFT TO OB STREET THEN TURN RIGH	IUBIMFUNDO PR T TO P483, PROC	TURN RIGHT TO OSIZWENI 3 STREET PROCEED STRAIGHT, JOIN IMARY ON THE LEFT, TURN LEFT TO OB1/ MADIBA STREET, SEED TOWARDS GLOBAL FUELING STATION, AT THE ROBOT TURN WENI THE SAME ROUTE, ON THE ROUTE THERE IS PICKING UP
12.9	FROM NEWCAS		RAIGHŤ INTO VC	IO 44) ORTREKKER STREET TURN LEFT INTO KIRKLAND TURN RIGHT DAD TURN LEFT INTO UNION STREET TURN LEFT INTO
12.10	KZPRERC27949 FROM UTRECHT TURN LEFT TO	2 - UTRECHT TAXI RANK TO PARK CITY (JHB) TAXI TAXI RANK TO HOOG STREET RIGHT VAN ROYEN 3 OHANNESBURG INTO M2 WEST OFF RAMP LEFT HA	STREET LEFT VO ARROW ROAD LE	O 57) OOR STREET RIGHT R84 MEMEL ROAD PROCEED AND JOIN N3 FT MOSLEY STREET 6 RIGHT END STREET LEFT JOBBE STREET REET LEFT WANDERER LEFT TO PARK CITY TAXI RANK AND
12.11	KZPRERC2795070 - UTRECHT TAXI RANK TO BARAGWANETH TAXI RANK (ROUTE NO 60) FROM UTRECHT TAXI RANK HOOK STREET TURN RIGHT TO VAN ROYEN STREET TURN LEFT VOOR STREET TURN RIGHT TO R34 TURN RIGHT TO N11 INTO VOLKSRUST TURN LEFT ADELAIDE TAMBO TURN RIGHT R33 LEFT ONTO N3 LEFT INTO M2 WEST TURN LEFT INTO M1 SOUTH ONTO VAN DER BYL PARK SOWETO (131) FOLLOW 115A SOWETO ROUTE BARAGWANETH TAXI RANK AND REFURN.			
12.12	KZPRERC2795119 - UTRECHT TAXI RANK TO VEREENIGING TAXI RANK (ROUTE NO 66) FROM UTRECHT TAXI RANK HOOK STREET TURN RIGHT TO VAN ROVEN STREET TURN LEFT VOOR STREET TURN RIGHT TO R34 TURN RIGHT TO N11 TURN RIGHT R34 RIGHT R103 TURN R51 TURN RIGHT INTO N3 TURN LEFT R54 TO VEREENIGING INTO GENERAL HERTZOG STREET TURN LEFT TO UNION STREET TURN LEFT TO VEREENIGING (ORANGE VAAL TAXI RANK) AND RETURN.			
12.13	UNION STREET TURN LEFT TO VEREENIGING (ORANGE VAAL TAXI RANK) AND RETURN. KZPRERC2794923 - NEWCASTLE TAXI RANK TO ULUNDI TAXI RANK (ROUTE NO 59) FROM NEWCASTLE TAXI RANK IN TERMINUS STREET PROCEED STRAIGHT INTO VOORTREKKER STREET TURN LEFT INTO KIRKLAND STREET TURN RIGHT INTO ALLEN STREET LEFT INTO N11 TURN RIGHT TO JOIN P483 TURN RIGHT INTO R34 TURN LEFT AT BLOOD RIVER INTO R34 TOWARDS STILLWATER CONTINUE TOWARDS VRYHEID AND TURN RIGHT TO JOIN MEL MOTH ROAD LEFT INTO ULUNDI TURN OFF PROCEED UNTIL ULUNDI TAXI RANK AND RETURN.			
12.14	2100F52100FK10	047393 - CHARTER SERVICE		
	FROM OSIZWEN	I/ NEWCASTLE TAXI RANK TO POINTS WITHIN THE I	PROVINCE OF KV	VAZULU-NATAL ONLY.

		transport Department: Transport Province of KwaZulu-Natal		GAZETTE LGKZNG16-2024-JUL REGION: ALL
1)	Application Nur	nber: APP0175300	2)	Gazette Number: LGKZNG16-2024-JUL
3)	Applicant: CY J. ID NO. 69102800 Association: UN		4)	Applicant Address: P O BOX 539 UMZIMKHULU 3297
5)	Existing Licence ID NO. 69050257	e Holder: T H JAWUZA 715081	6)	Existing Licence Holder Address: P.O. BOX 539 UMZIMKULU KWA-ZULU NATAL 3297
7)	Type of applicat LICENCE	tion: DECEASED TRANSFER AND NEW OPERATING	8)	Operating Licence Number: LGKZN0503000177
9)	Vehicle Type: M	IINIBUS TAXI	10)	1 X 9-16 (SEATED) + 0 (STANDING)
11)	Region: HARRY	' GWALA		
12.1	FROM UMZIMKU TURN RIGHT JO		ED AND	D AND PASS IBISI TOWNSHIP, RIETVLEI LOCATION PROCEED AND TURN LEFT JOIN R56 PASS CEDAVILLE PROCEED AND TURN RIGHT ITE.
12.2	PROCEED AND		HENI JU	OCEED PASS CLYDSDALE J.S.S. PROCEED AND PASS IBISI/ SHIP JCTION PROCEED AND TURN RIGHT JOIN R56, PASS WIMPY AD TAXI RANK AND RETURN ON THE SAME ROUTE.
12.3	3100LL21007710047955 - FROM UMZIMKULU TO DESTINATION :HARDING FROM UMZIMKULU TAXI RANK TURN RIGHT JOIN R56 PROCEED AND PASS CLYDESDALE PROCEED AND PASS IBISI TOWNSHIP PROCEED AND PASS RIETVLEI SECONDARY SENIOR SECONDARY SCHOOL PROCEED AND TURN RIGHT TO RIETVLEI TAXI RANK AND HOSPITAL THERE ARE DROP-OFF AND PICK-UPS RETURN BACK AND TURN RIGHT JOIN R56 PROCEED ABND TURN LEFT AT MAGALELA JOIN N2 DROP -OFF AND PICK-UPS PROCEED AND TURN RIGHT JOIN MARCHISON STREET AND CROSS MASGRAVE STREET PROCEED AND TURN LEFT JOIN FIELD STREET TO HARDING TAXI RANK AND RETURN ON THE SAME ROUTE.			
12.4	3100LL3100LL00	0047956 - UMZIMKULU - RIETVLEI		
	FROM UMZIMKHULU TAXI RANK TURN RIGHT JOIN R56 PROCEED AND PASS CLYDESDALE PASS MABHOLIDI BRANCH AND THERE ARE DROP-OFFS & PICK-UPS PASS STRAL HOEK BRANCH (DROP-OFF & PICK-UPS) PROCEED TO ELUTHUMENI THERE ARE (DROP-OFFS & PICK-UPS) PROCESS TO KWAZULU AND SLOVAS (DROP-OFFS & PICK-UPS) PROCESS TO DUZE & S.DAMOYI THERE ARE (DROP-OFFS & PICK-UPS) PROCEED AND CROSS MATUGULU BRIDGE, TO MLOZANA (DROP-OFFS & PICK-UPS) PROCEED AND CROSS IBISI LOCATION TO ESIMPINTSHWENI & ESIHLAHLENI (DROP-OFF & PICK-UPS) PROCEED & CROSS ELUCINGWENI BRIDGE TO KOKSHILL STOP (DROP-OFF & PICKUPS) PROCEED TO KWANKOSI STOP (DROP-OFF PICKUPS) PROCEED TO KWANKOSI STOP (DROP-OFFS & PICK-UPS) PROCESS & PASS GRAVE YARD TO PHOLAPAKI & MAHOBE BRANCH (DROP-OFF & PICK-UPS) PROCEED TO KWANKOSI STOP (DROP-OFFS & PICK-UPS) PROCESS & PASS GRAVE YARD TO PHOLAPAKI & MAHOBE BRANCH (DROP-OFF & PICK-UPS) PROCEED AND PASS KWANOBILA SCHOOL & RIETVLEI J.S.S. PROCEED AND CROSS DONKERHOEK BRIDGE & PASS BRIDGE PASS ERHAWUKA BRANCH TURN RIGHT TAXI RANK AND RETURN ON THE SAME ROUTE.			
12.5	3100LT100MF10047957 - UMZIMKULU TO WELKOM FROM:UMZIMKULU TO WELKOM :FROM UMZIMKULU TAXI RANK TURN LEFT JOIN R56 PROCEED AND PASS UMLAAS ROAD AND THORNVILLE PROCEED AND JOIN ALEXANDER ROAD TURN LEFT JOIN CHIEF ALBERT LUTHULI STREET AND JOIN HOWICK ROAD JOIN N3 PROCEED AND PASS HOWICJK,MOOI RIVER PASS TUGELA TOLL PLAZA PROCEED AND PASS VANREEN PASS MENTROSE PROCEED AND JOIN SPASS HARRISMITH PROCEED AND PASS KERKTEL,BETHLEHEM SENEGAL TURN RIGHT JOIN R70 PAS VENTERBURG PROCEED AND PASS VIRGINIA PROCEED AND TURN RIGHT JOIN R30 PROCEED AND TURN RIGHT TO WELKOM MOTUSI TAXI RANK AND RETURN ON THE SAME ROUTE.			
12.6	3100L12059J10047959 - FROM:UMZIMKULU TO JOHANNESBURG: FROM UMZIMKULU TAXI RANK TURN LEFT JOIN R56 PASS IXOPO PROCEED AND RICHMOND PROCEED AND JOIN ALEXANDER ROAD TURN LEFT AND JOIN CHIEF ALBERT LUTHULI STREET PROCEED JOIN HOWICK ROAD JOIN N3 PROCEED JOIN HOWICK ROAD JOIN N3 PROCEED AND PASS HOWICK, MOOI RIVER PROCEED AND PASS TUGELA PLAZA PROCEED AND PASS VAN RENEEN PROCEED AND PASS WENTROSE PROCEED JOIN N5 TURN RIGHT TO HARRISMITH TAXI RANK, THERE ARE DROP-OFFS PROCEED JOIN N5 TO WARDEN PROCEED AND PASS VILLIERS TOLL PLAZA PROCEED AND PASS HILDELBURG PROCEED AND TURN LEFT TO VOLSRORUS TAXI RANK THERE ARE DROP-OFFS AND JOIN N3 PROCEED AND TURN LEFT JOIN RIGHT TO HARRISMITH TAXI RANK, THERE ARE DROP-OFFS PROCEED JOIN N5 TO WARDEN PROCEED AND PASS VILLIERS TOLL PLAZA PROCEED AND PASS HILDELBURG PROCEED AND TURN LEFT TO VOLSRORUS TAXI RANK THERE ARE DROP-OFFS AND JOIN N3 PROCEED AND TURN LEFT JOIN RISKI STREET PROCEED JOIN DI DEVILLIERS STREET, TRUMPH STREET TURN RIGHT TO (WEST GATE) SELBY, MARTIN STREET. THERE ARE DROP-OFFS PROCEED AND TURN LEFT JOIN RISKI STREET PROCEED AND TURN LEFT JOIN RIGHT JOIN PLISO STREET PROCEED AND JOIN BREE STREET THERE ARE DROP-OFFS PROCEED TURN LEFT JOIN RISKI STREET PROCEED TURN RIGHT JOIN PLISO STREET TURN LEFT JOIN WANDERERS STREET PROCEED AND TURN LEFT TO JOHANNESBURG PARK CITY TAXI RANK AND RETURN ON THE SAME ROUTE.			
12.7	FROM UMZIMKL AND JOIN ALEX PROCEED AND R546 PROCEED	ANDER ROAD TURN LEFT JOIN CHIEF ALBERT STREET PRO PASS HARRISMITH, WARDEN PROCEED TURN LEFT JOIN R1	CEED A 03 PRO	CHMOND PROCEED AND UMLAZI ROAD, THORNVILLE PROCEED ND JOIN HOWICK ROAD JOIN N3 PASS HOWICK, MOOI RIVER ICEED TURN RIGHT JOIN R34 PASS VREDE STANDERTON AND JOIN I STREET PROCEED AND TURN RIGHT TO MBALENTLE TAXI RANK
12.8	2202D4220B750	0175689 - UMZIMKHULU TO SEKALANI.		
	PROCEED AND JOIN P750 PROC PASS KWAMADI	PASS RIETVLEI PROCEED AND PASS MAGLELA (MABER) PR CEED LANGEWANGHT OFFICES PROCEED AND PASS KWAF	OCEED	CLYDESDALE PROCEED AND PASS ETEMBI AND PASS IBISI AND PASS INGELI FOREST MOTEL PROCEED AND TURN RIOGHT ATION PROCEED AND PASS REEDSDALE LOCATION PROCEED AND KHULU SEKALANI TAXI RANK (ON THE RIGHT) AND RETURN ON THE

		transport		GAZETTE	
Z		Transport Province of KwaZulu-Natal		REGION: ALL	
1)	Application Nur	nber: APP0175308	2)	Gazette Number: LGKZNG16-2024-JUL	
3)	Applicant: ZN M ID NO. 9601041 Association: M/		4)	Applicant Address: PO BOX 8210 ULUNDI 3838	
5)	Existing Licenc ID NO. 72070454	e Holder: ZE MASANGO 422080	6)	Existing Licence Holder Address: P.O. BOX 8210 ULUNDI	
7)	Type of applica	tion: DECEASED TRANSFER	8)	3838 Operating Licence Number: LGKZN0803001251	
9) 11)	Vehicle Type: M Region: ZULUL/		10)	1 X 15 (SEATED) + 0 (STANDING)	
12.1	2206YH21004R1	0051909 - ULUNDI TO DURBAN			
	STRAIGHT INTO TURN RIGHT IN ARGYLE STREE	N3. PROCEED ALONG N3 UNTIL DURBAN, TURN LEFT IN TO OSBORNE TAXI RANK (DURBAN STATION) OFF-LOAD	NTO ALICE S AND LOAD, GE INTO N2	ROCEED LEFT ALONG R66 UNTIL JOINING DOKODWENI RAM PLAZA ITREET AND OFF-LOAD, TURN RIGHT UMNGENI ROAD (R102) AND PROCEED WITH STAMFORT HILL ROAD AND TURN RIGHT INTO NORTH OR PROCEED WITH M4 NORTH AND JOIN N2 NORTH AT IE.	
12.2	FROM ULUNDI F BIYELA STREET	TO OK TAXI RANK, OFFLOADING AND LOADING , REJOI		O KIND DINIZULU HIGHWAY (R66) AND JOIN R34 AND TURN INTO AXWELL OLD TAXI RANK LOAD AND OFF-LOAD. RETURN TO ULUNDI	
12.3					
12.5	2206YH2206Y410051906 - ULUNDI TO MELMOTH FROM ULUNDI PLAZA TAXI RANK JOIN PRINCESS MAGOGO ROAD AND PROCEED TO KIND DINIZULU HIGHWAY (R66) AND JOIN R34, TURN LEFT TO MELMOTH, TURN LEFT INTO VICTORIA STREET INTO MELMOTH TAXI RANK. RETURN TO ULUNDI PLAZA TAXI RANK USING THE SAME ROUTE.				
12.4	,	051908 - ULUNDI TO NONGOMA			
	FROM ULUNDI PLAZA TAXI RANK JOIN PRINCESS MAGOGO ROAD AND PROCEED TO KIND DINIZULU HIGHWAY, TURN RIGHT INTO R66 AND PROCEED TO NONGOMA, OFF-LOAD AND LOAD. RETURN TO ULUNDI PLAZA TAXI RANK USING THE SAME ROUTE.				
12.5	2206YH2209QU1	10051910 - ULUNDI TO MANDINI			
	FROM ULUNDI F GINGINDLOVU, SAME ROUTE.	PLAZA TAXI RANK JOIN PRINCESS MAGOGO ROAD AND TURN RIGHT INTO MANDINI ROAD AND PROCEED TO M	JOIN R66, PI ANDINI PLAZ	ROCEED UNTIL JOINING R102 AND TURN RIGHT PASSING A TAXI RANK. RETURN TO ULUNDI PLAZA TAXI RANK USING THE	
12.6	2206YH2207EP1	0051913 - ULUNDI TO NKANDLA			
	PROCEED TO N	KANDLA TAXI RANK, OFF-LOAD AND LOAD. RETURN TO		OUTH AND JOIN R68 NORTH. TURN LEFT INTO NKANDLA ROAD AND AZA TAXI RANK USING THE SAME ROUTE.	
12.7	FROM ULUNDI F			DUTH AND JOIN R68 TO BABANANGO, OFF-LOAD AT BABANANGO RETURN BACK TO ULUNDI PLAZA TAXI RANK USING THE SAME	
12.8	KZPRERC27970 FROM ULUNDI F GUMEDE STREE LOADING AND C	ET WHICH BECOMES UMKHULUTSHANE STREET AND TU	JRN TO JOIN ESERVOIR 1	S KING DINIZULU GO STRAIGHT AND TURN LEFT WITH INKOSI I P734 ROAD TO NDLOVANE HIGH SCHOOL ROAD.GO STRAIGHT, TANKS TOWARDS MHLAHLANE RESERVE LOADING AND ING THE SAME ROUTE.	
12.9	FROM ULUNDI F	KZPRERC2797079 - ULUNDI TO MKHAZANA (LOCAL) FROM ULUNDI PLAZA TAXI RANK TURN RIGHT TO JOIN PRINCESS MAGOGO CROSS KING DINIZULU STRAIGHT TO MKHAZANE LOADING AND OFF- LOADING ALONG THE ROAD STRAIGHT AND PASS MAQHINGA HIGH SCHOOL TURN RIGHT TOWARDS GODLUMKHONTO PRIMARY SCHOOL AND TURN BACK TOWARDS WHITE UMFOLOZI BRIDGE TOWARDS KWAMJIBHA RESERVE AND TURN BACK TO ULUNDI PLAZA TAXI RANK USING THE SAME			
12.10	FROM ULUNDI F	28 - ULUNDI TO UNIT A (LOCAL) PLAZA TAXI RANK TURN RIGHT TO JOIN PRINCESS MAG AD TURN LEFT TO JOIN MFOLOZI STREET AND TURN BA	OGO AND TI	JRN LEFT TO JOIN KING DINIZULU STREET, TURN LEFT TO JOIN NDI PLAZA TAXI RANK USING THE SAME ROUTE.	
12.11	KZPRERC2797177 - ULUNDI TO UNIT C & D (LOCAL) FROM ULUNDI PLAZA TAXI RANK TURN RIGHT TO JOIN PRINCESS MAGOGO STREET AND TURN LEFT JOIN KING ZWELITHINI STREET PROCEED AND PASS UNIT C LOADING AND OFF LOADING ALONG THE ROAD PASS, PRINCE DABULAMANZI SCHOOL TURN RIGHT TO JOIN KING SHAKA STREET TO SECTION D AND TURN LEFT TO JOIN DR. DENNIS MADIDE STREET PROCEEDING TO EMTHONJANENI STREET LOADING AND OFF LOADING ALONG THE ROAD TURN RIGHT TO JON F.T MDLALOSE STREET LOADING AND OFF LOADING ALONG THE ROAD. TURN BACK TO ULUNDI PLAZA TAXI RANK USING THE SAME ROUTE.				
12.12	FROM ULUNDI F		URN RIGHT	JRN RIGHT TO JOIN KING DINIZULU ROAD LOADING AND OFF TO JOIN P702 LOADING AND OFF LOADING ALONG THE ROAD K USING THE SAME ROUTE.	
12.13	FROM ULUNDI F JOIN P244\MAYI PROCEED TO K LOADING ALON	WANE-MASHONA JUNCTION TURN RIGHT WITH D1721 T WAPHINDANGENE RESERVE LOADING AND OFF LOADIN	O NKONJEN IG ALONG T	ET AND TURN RIGHT TO JOIN KING DINIZULU AND TURN LEFT TO I HOSPITAL LOADING AND OFF LOADING ALONG THE ROAD HE ROAD, PROCEED TO KWANGLAZI STORE LOADING AND OFF YA AND TURN RIGHT WITH P244 BACK TO ULUNDI PLAZA TAXI	

		transport Department: Transport	GAZETTE LGKZNG16-2024-JUL REGION: ALL		
12.14	FROM ULUNDI F	PROCEED TO MHLAHLANE RESERVE LOADIN	REGION. ALL ESS MAGOGO STREET AND TURN RIGHT TO JOIN KING DINIZULU STREET AND TURN IG AND OFF LOADING ALONG THE ROAD,PASS THWASANE HIGH SCHOOL PROCEED TO THE ROAD AND TURN BACK TO ULUNDI PLAZA TAXI RANK USING THE SAME ROUTES.		
12.15	FROM ULUNDI F RIGHT TO JOIN ROAD AND PRO ALONG THE RO LOMO RESERVE PROCEED WITH	P702 PROCEED AND PASS MASHONA, PASS S CEED TO XOLO LOADING AND OFF LOADING AD AND TURN LEFT TO XASANA RESERVE LO. E LOADING AND OFF LOADING ALONG THE RC I P702 AND PASS LOMO CLINIC LOADING AND	ESS MAGOGO STREET AND TURN RIGHT TO JOIN KING DINIZULU HIGHWAY AND TURN T FRANSIS, PASS KWAVUTHELA RESERVE, LOADING AND OFF LOADING ALONG THE ALONG THE ROAD PROCEED TO ISPHIVA RESERVELOMO LOADING AND OFF LOADING ADING AND OFF LOADING ALONG THE ROAD.AND TURN BACK TO P702 PROCEED TO AD ,PROCEED TO ISIPHIVA RESERVE LOADING AND OFF LOADING ALONG THE ROAD OFF LOADING ALONG THE ROAD AND PASS MTHUNZIWOXOLO SCHOOL PROCEED D TURN BACK TO ULUNDI PLAZA TAXI RANK USING THE SAME ROUTE.		
12.16	FROM ULUNDI F RIGHT TO JOIN RESERVE LOAD	P702 AND PROCEED TO NTANDAKUWELA RES	ESS MAGOGO STREET AND TURN RIGHT TO JOIN KING DINIZULU HIGHWAY, TURN SERVE LOADING AND OFF LOADING ALONG THE ROAD, PROCEED TO MANEKWANE IOCEED TO SANGOYANE RESERVE LOADING AND OFF LOADING AND OFF LOADING RANK USING THE SAME ROUTE.		
12.17	FROM ULUNDI-F WITH P702 AND		ESS MAGOOGO STREET AND TURN RIGHT TO JOIN KING DINIZULU AND TURN RIGHT ID OFF LOADING ALONG THE ROAD, PASS WELA PRIMARY SCHOOL AND TURN BACK		
12.18	FROM ULUNDI -	20 - ULUNDI TO ZONDELA (LOCAL) - PLAZA TAXI RANK TURN LEFT TO JOIN PRINC NDE STREET, PASS KING MAGEBA PUBLIC SC	ESS MAGOGO AND TURN LEFT TO JOIN KING ZWELITHINI ROAD, AND TURN RIGHT TO HOOL AND BACK TO ULUNDI –PLAZA TAXI RANK WITH SAME ROUTE.		
12.19	FROM ULUNDI - KING CETSHWA	YO HIGHWAY\P700 TURN RIGHT TOWARDS TH	ICESS MAGOGO STREET, AND TURN LEFT TO JOIN KING DINIZULU, TURN LEFT TO JOIN IENGISANGAYE PRIMARY SCHOOL AND PASS THOKOZA STORE LOADING AND OFF TE AND RETURN BACK WITH SAME ROUTE TO ULUNDI-PLAZA TAXI RANK.		
12.20	FROM ULUNDI-F		ESS MAGOGO STREET AND TURN LEFT TO JOIN KING DINIZULU AND TURN LEFT TO EFT TO NDAYINI AND BACK TO JOIN P700 TOWARDS EZIHLABENI RESERVE AND BACK TO		
12.21	KZPRERC2797667 - ULUNDI TO NHLUNGWANE (LOCAL) FROM ULUNDI - PLAZA TAXI RANK TURN RIGHT TO JOIN PRINCESS MAGOGO AND TURN LEFT TO JOIN KING CETSHWAYO HIGHWAY \P700 PASS NQUNQE PRIMARY SCHOOL, PASS MLABA TRIBAL AUTHORITY SCHOOL, TURN LEFT TO NTILINGWE RESERVE LOADING AND OFF LOADING ALONG THE ROAD AND TURN BACK TO P700 TURN LEFT TO KWATHUTHU, PROCEED TO NKONJANE LOADING AND OFF LOADING ALONG THE ROAD ,AND TURN BACK TO P700,TURN LEFT TO NTABANKULU RESERVE LOADING AND OFF LOADING ALONG THE ROAD. TURN BACK TO P700 PROCEED TO DINDI RESERVE WITH P700 LOADING AND OFF LOADING ALONG THE ROAD, TURN RIGHT WITH D1702 TO NJOMELWANE RESERVE LOADING AND OFF LOADING ALONG THE ROAD AND TURN BACK TO P700 PROCEED AND PASS NHLUNGWANE HIGH SCHOOL TURN LEFT TO ZILULWANE RESERVE LOADING ALONG THE ROAD AND TURN BACK TO P700 PROCEED AND PASS NHLUNGWANE HIGH SCHOOL TURN LEFT TO ZILULWANE RESERVE LOADING ALONG THE ROAD AND BACK TO P700 PROCEED AND TURN RIGHT WITH D1733 TO NOULWANE RESERVE LOADING AND OFF LOADING ALONG THE ROAD AND BACK TO P700 PROCEED AND TURN LEFT WITH HLUSHWANA PRIMARY SCHOOL TO BHEKIMBAZO RESERVE AND BACK TO ULUNDI-PLAZA TAXI RANK USING THE SAME ROUTE.				
12.22	FROM ULUNDI F		ESS MAGOGO STREET, AND TURN LEFT TO JOIN KING DINIZULU HIGHWAY AND TURN .OADING AND OFF LOADING ALONG THE ROAD PROCEED TO OKHUKHO MINE AND TURN		
12.23	FROM ULUNDI F	RESERVE LOADING AND OFF LOADING ALONG	ESS MAGOGO STREET AND TURN LEFT TO KING CETSHWAYO\P700 AND TURN RIGHT THE ROAD PASS TSHENILOLWAZI SCHOOL PROCEED TO DUMANENI AND PASS ND TURN BACK TO ULUNDI-PLAZA TAXI RANK USING THE SAME ROUTE.		
12.24	FROM ULUNDI-F	YO AND TURN LEFT WITH D1700 PROCEED TO	VAGOGO STREET AND TURN LEFT TO KING DINIZULU HIGHWAY AND TURN LEFT TO D HLOPHEKHULU TURN RIGHT TO D1715 PASS KWAGIJIMA STORE AND TURN BACK AND D ULUNDI-PLAZA TAXI RANK USING THE SAME ROUTE.		
12.25	FROM ULUNDI F HIGHWAY PROC LOADING AND C P52/R66 AND TU TO EZIMFABENI ROAD, PROCEE LOADING ALON THULASIZWE RI HOSPITAL AND	SEED TO JOIN P522, PROCEED TO MADAKA RE OFF LOADING ALONG THE ROAD, PROCEED TO INN LEFT WITH P487 TO KWACEZA PROCEE RESERVE LOADING AND OFF LOADING ALON D TO DAMBA RESERVE LOADING AND OFF LO G THE ROAD, PROCEED TO KWA BRUSH RESE ESERVE LOADING AND OFF LOADING ALONG	TO JOIN PRINCESS MAGOGO STREET AND TURN RIGHT TO JOIN KING DINUZULU SERVE LOADING AND OFF LOADING ALONG THE ROAD, PROCEED TO NDINDE RESERVE D MAME RESERVE, LOADING AND OFF LOADING ALONG THE ROAD PROCEED WITH O TO PHANGODE RESERVE LOADING AND OFF LOADING ALONG THE ROAD, PROCEED G THE ROAD,PROCEED TO DLABANE RESERVE LOADING AND OFF LOADING ALONG THE ADING ALONG THE ROAD, PROCEED TO NHLONGA RESERVE LOADING AND OFF RVE LOADING AND OFF LOADING ALONG THE ROAD, TURN WITH D1722 TO THE ROAD, PROCEED TO KWADUVELA RESERVE, AND TURN LEFT TO THULASIZWE O MPHONGOZINI SCHOOL LOADING AND OFF LOADING ALONG THE ROAD, PROCEED TO		
12.26	FROM ULUNDI-1 LEFT TO JOIN P KWAMAHLEZA F TO JOIN P704,F OGODWENI RES TURN BACK WIT	244 AND PROCEED PASS NKONJENI AREA, AI RESERVE AND TURN RIGHT TO JOIN 2292,PRC ROCEED AND PASS IDLEBE STORE AND TURI SERVE PROCEED TO D1718 AND TURN RIGHT	SS MAGOGO STREET AND TURN RIGHT TO JOIN KING DINIZULU HIGHWAY AND TURN ND PROCEED TO MHLAHLANE RESERVE AND TURN RIGHT TO JOIN P704 PROCEED TO CEED TO GOQO RESERVE, PROCEED TO KWANGENETSHENI RESERVE AND TURN BACK N RIGHT TO D1718, PASS IDLEBE SCHOOL AND TURN RIGHT WITH 2293 PROCEED TO I WITH P704 PASS MWELASE PRIMARY SCHOOL PROCEED TO MLOVU RESERVE AND ETEMU RESERVE LOADING AND OFF LOADING ALONG THE ROAD AND TURN BACK TO		
12.27	FROM ULUNDI F TO P522 PASS N ROAD PROCEE LOADING AND C	NDINDE RESERVE PROCEED PASS KWAMAME D PASS SONKESHANA PRIMARY SCHOOL LOA DFF LOADING ALONG THE ROAD PROCEED AN	ESS MAGOGO STREET AND TURN RIGHT TO JOIN KING DINIZULU HIGHWAY PROCEED TURN LEFT WITH D1820 TO OSUTU RESERVE LOADING AND OFF LOADING ALONG THE DING AND OFF LOADING ALONG THE ROAD ,PROCEED AND PASS OSUTHU SCHOOL ID PASS QUEEN KAMSWELI SCHOOL LOADING AND OFF LOADING ALONG THE ROAD ADING ALONG THE ROAD AND TURN BACK TO ULUNDI PLAZA TAXI RANK USING THE		

		transport	
4	And And	Transport Province of KwaZulu-Nata	REGION: ALL
12.28	FROM ULUNDI P TURN RIGHT TO LANDULWAZI PF	JOIN R34 LOADING AND OFF LOADIN RIMARY SCHOOL AND PROCEED TO E RIMARY SCHOOL LOADING AND OFF L	L) D JOIN PRINCESS MAGOGO STREET AND TURN LEFT TO JOIN KING DINIZULU HIGHWAY AND G ALONG THE ROAD PROCEED AND PASS MAKHOSINI RESERVE AND TURN RIGHT TO SIGODIPHOLA RESERVE LOADING AND OFF LOADING ALONG THE ROAD, PROCEED AND PASS OADING ALONG THE ROAD AND TURN BACK TO ULUNDI PLAZA TAXI RANK USING THE SAME
12.29	FROM ULUNDI P PROCEED TO UI PROCEED AND (STORE LOADING LOADING ALONG PENTECOSTAL (LUNDI 19 WITH P52 AND TURN RIGHT CROSS MAPHOMA BRIDGE PASS MP6 à AND OFF LOADING ALONG THE RO/ à THE ROAD AND TURN LEFT PASS M CHURCH LOADING AND OFF LOADING	AL) JOIN PRINCESS MAGOGO STREET AND TURN LEFT TO JOIN KING DINIZULU HIGHWAY TO JOIN R34, PROCEED TO EMAKHOSINI RESERVE LOADING AND OFF LOADING ALONG THE JFAZANA CRÈCHE PROCEED TO P47 AND TURN RIGHT TO DENNY DALTON PASS MDUMEZWENI ND PROCEED AND TURN RIGHT WITH PASS BUHLEBELANGA SCHOOL LOADING AND OFF PUNGAMHLOPHE POLICE STATION LOADING AND OFF LOADING ALONG THE ROAD PASS 3 ALONG THE ROAD PROCEED WITH D 3142 LOADING AND OFF LOADING ALONG THE ROAD AND SERVE AND TURN BACK TO ULUNDI-PLAZA TAXI RANK USING THE SAME ROUTE.
12.30	FROM ULUNDI – PROCEED TO UI OFF LOADING A PROCEED TO P2	LUNDI 19 WITH R 66 TO JOIN R34 PAS LONG THE ROAD PROCEED WITH P43 250,LOADING AND OFF LOADING ALO	DISTANCE) TO JOIN PRINCESS MAGOGO STREET AND TURN LEFT TO JOIN KING DINIZULU HIGHWAY, AND S EMAKHOSINI RESERVE AND TURN LEFT TO BABANANGO RESERVE WITH P432 LOADING AND 22 TO BABANAGO PASS KONINGSDAL FARM PROCEED AND CROSS MPEMBENI BRIDGE NG THE ROAD TURN RIGHT TO JOIN P48 PROCEED TO BABANANGO LOADING AND OFF LOADING SEED TO BABANANGO TAXI RANK AND TURN BACK TO ULUNDI –PLAZA TAXI RANK USING THE
12.31	FROM ULUNDI-F TO JOIN P522,PF LOADING ALONG LEFT TO KWA-C LOADING AND C DAMBA RESERV PROCEED TO KU LOADING ALONG	ACCEED TO MADAKA RESERVE LOAD THE ROAD, PROCEED TO MAME RE EZA PROCEED TO PHANGODE RESEI FF LOADING ALONG THE ROAD, PRO E LOADING AND OFF LOADING ALON VA-BRUSH RESERVE LOADING AND O THE ROAD, PROCEED TO KWADUVI	ID (LONG DISTANCE) N PRINCESS MAGOGO STREET AND TURN RIGHT TO JOIN KING DINIZULU HIGHWAY PROCEED NIG AND OFF LOADING ALONG THE ROAD, PROCEED TO NDINDE RESERVE LOADING AND OFF SERVE, LOADING AND OFF LOADING ALONG THE ROAD PROCEED WITH P522\ R66 AND TURN VVE LOADING AND OFF LOADING ALONG THE ROAD, PROCEED TO EZIMFABENI RESERVE, CEED TO DLABANE RESERVE LOADING AND OFF LOADING ALONG THE ROAD, PROCEED TO G THE ROAD, PROCEED TO NHLONGA RESERVE LOADING AND OFF LOADING ALONG THE ROAD, SFE LOADING ALONG THE ROAD, TURN WITH D172 TO THULASIZWE RESERVE LOADING AND OFF LARSERVE PROCEED TO PA87 TURN RIGHT TO JOIN R34, TURN RIGHT AND PROCEED TO TO KWADUVELA USING THE SAME ROUTE.
12.32	FROM ULUNDI P		N PRINCESS MAGOGO STREET AND TURN LEFT TO JOIN KING DINUZULU AND TURN LEFT TO PROCEED TO DUMANENI RESERVE LOADING AND OFFLOADING AND BACK THROUGH THE SAME
12.33	FROM ULUNDI T ULUNDI19 AND 1	URN RIGHT TO JOIN R34 PROCEED A	NCE) CESS MAGOGO AND TURN LEFT TO JOIN KING DINIZULU HIGHWAY JOIN R66, PROCEED TO ND TURN LEFT TO JOIN R33, TURN LEFT AND PROCEED WITH R33 TO DUNDEE AND TURN RIGHT (TO ULUNDI USING THE SAME ROUTE.
12.34	FROM ULUNDI T 19 TURN RIGHT	TO JOIN R34, PROCEED TO R33, PRO	STANCE) VCESS MAGOGO STREET, TURN LEFT TO JOIN KING DINUZULU HIGHWAY, PROCEED TO ULUNDI CEED TO DUNDEE PROCEED TO R602, PROCEED TO N11 BECOMING NEWCASTLE ROAD, IEET OFF LOADING AND LOADING AND BACK TO ULUNDI USING THE SAME ROUTE.

2		transport Department:		GAZETTE
Z	ALL	Transport Province of KwaZulu-Natal		REGION: ALL
1)	Application Nur	nber: APP0175309	2)	Gazette Number: LGKZNG16-2024-JUL
3)		118080 AHLABATHINI-ULUNDI TRANS. ASSOCIATION	4)	Applicant Address: PO BOX 8210 ULUNDI 3838
5)	Existing Licence ID NO. 72070454	e Holder: ZE MASANGO 122080	6)	Existing Licence Holder Address: P.O. BOX 8210 ULUNDI
7) 9)	Type of applicat Vehicle Type: M	ion: RENEWAL AND DECEASED TRANSFER	8) 10)	3838 Operating Licence Number: LGKZN0803000137 1 X 15 (SEATED) + 0 (STANDING)
11)	Region: ZULULA	AND		
12.1	2206YH21004R1	0051909 - ULUNDI TO DURBAN		
	STRAIGHT INTO TURN RIGHT IN ARGYLE STREE	N3. PROCEED ALONG N3 UNTIL DURBAN, TURN LEFT IN TO OSBORNE TAXI RANK (DURBAN STATION) OFF-LOAD	TO ALICE S AND LOAD, GE INTO N2	ROCEED LEFT ALONG R66 UNTIL JOINING DOKODWENI RAM PLAZA TREET AND OFF-LOAD, TURN RIGHT UMNGENI ROAD (R102) AND PROCEED WITH STAMFORT HILL ROAD AND TURN RIGHT INTO NORTH OR PROCEED WITH M4 NORTH AND JOIN N2 NORTH AT E.
12.2	FROM ULUNDI F BIYELA STREET	TO OK TAXI RANK, OFFLOADING AND LOADING , REJOIN		O KIND DINIZULU HIGHWAY (R66) AND JOIN R34 AND TURN INTO AXWELL OLD TAXI RANK LOAD AND OFF-LOAD. RETURN TO ULUNDI
12.3				
12.3	2206YH2206Y410051906 - ULUNDI TO MELMOTH FROM ULUNDI PLAZA TAXI RANK JOIN PRINCESS MAGOGO ROAD AND PROCEED TO KIND DINIZULU HIGHWAY (R66) AND JOIN R34, TURN LEFT TO MELMOTH, TURN LEFT INTO VICTORIA STREET INTO MELMOTH TAXI RANK. RETURN TO ULUNDI PLAZA TAXI RANK USING THE SAME ROUTE.			
12.4	2206YH2207J510	0051907 - ULUNDI TO VRYHEID		
	FROM ULUNDI PLAZA TAXI RANK JOIN PRINCESS MAGOGO ROAD AND PROCEED TO KIND DINIZULU HIGHWAY (R66). TURN LEFT INTO R34 AND PROCEED ALONG THE ROAD INTO VRYHEID AND JOIN CHURCH STREET INTO VRYHEID PLAZA TAXI RANK, OFF-LOAD AND LOAD. PROCEED TO STRETCH CRESCENT STREET DIRECT TO THE RAILWAY STATION TAXI RANK. RETURN TO ULUNDI PLAZA TAXI RANK USING THE SAME ROUTE.			HEID PLAZA TAXI RANK, OFF-LOAD AND LOAD. PROCEED TO
12.5		051908 - ULUNDI TO NONGOMA YLAZA TAXI BANK JOIN PRINCESS MAGOGO BOAD AND F	PROCEED T	O KIND DINIZULU HIGHWAY, TURN RIGHT INTO R66 AND PROCEED
10.0	TO NONGOMA,	OFF-LOAD AND LOAD. RETURN TO ULUNDI PLAZA TAXI F		
12.6	FROM ULUNDI F GINGINDLOVU,	0051910 - ULUNDI TO MANDINI 'LAZA TAXI RANK JOIN PRINCESS MAGOGO ROAD AND J TURN RIGHT INTO MANDINI ROAD AND PROCEED TO MA	ioin R66, pf .ndini plaz	ROCEED UNTIL JOINING R102 AND TURN RIGHT PASSING A TAXI RANK. RETURN TO ULUNDI PLAZA TAXI RANK USING THE
12.7	SAME ROUTE.	0051912 - ULUNDI TO JOHANNESBURG		
	FROM ULUNDI F PASSING VOLKE EAST TURNING	LAZA TAXI RANK JOIN PRINCESS MAGOGO ROAD AND J RUST AND JOIN N3 NORTH AND TURN LEFT INTO VOSLO	ORUS TAXI DEVILLIERS	UTH, PROCEED AND JOIN R34 NORTH, JOIN N11 NORTH TO R23 RANK, OFFLOAD AND REJOIN N3 NORTH. JOIN M1 NORTH INTO M2 S STREET AND TURN LEFT INTO WANDERERS STREET, PARK CITY IE SAME ROUTE.
12.8	FROM ULUNDI F			UTH AND JOIN R68 NORTH. TURN LEFT INTO NKANDLA ROAD AND
12.9		KANDLA TAXI RANK, OFF-LOAD AND LOAD. RETURN TO 0051915 - ULUNDI TO NQUTHU VIA BABANANGO	ULUNDI PL	AZA TAXI RANK USING THE SAME ROUTE.
12.9	FROM ULUNDI F	LAZA TAXI RANK JOIN PRINCESS MAGOGO ROAD AND J	IOIN R66 SC AND LOAD.	UTH AND JOIN R68 TO BABANANGO, OFF-LOAD AT BABANANGO RETURN BACK TO ULUNDI PLAZA TAXI RANK USING THE SAME
12.10	KZPRERC279703 FROM ULUNDI F GUMEDE STREE LOADING AND C	KUPTE. KZPRERC2797030 - ULUNDI TO MABEDLANA (LOCAL) FROM ULUNDI PLAZA TAXI RANK TURN RIGHT TO JOIN PRINCESS MAGOGO CROSS KING DINIZULU GO STRAIGHT AND TURN LEFT WITH INKOSI GUMEDE STREET WHICH BECOMES UMKHULUTSHANE STREET AND TURN TO JOIN P734 ROAD TO NDLOVANE HIGH SCHOOL ROAD.GO STRAIGHT, LOADING AND OFFLOADING ALONG THE ROAD, TURN RIGHT ON THE RESERVOIR TANKS TOWARDS MHLAHLANE RESERVE LOADING AND OFFLOADING ALONG THE ROAD AND TURN BACK TO ULUNDI PLAZA TAXI RANK USING THE SAME ROUTE.		
12.11	FROM ULUNDI F	G THE ROAD STRAIGHT AND PASS MAQHINGA HIGH SCH	IOOL TURN	KING DINIZULU STRAIGHT TO MKHAZANE LOADING AND OFF- RIGHT TOWARDS GODLUMKHONTO PRIMARY SCHOOL AND TURN TURN BACK TO ULUNDI PLAZA TAXI RANK USING THE SAME
12.12	FROM ULUNDI F	28 - ULUNDI TO UNIT A (LOCAL) 'LAZA TAXI RANK TURN RIGHT TO JOIN PRINCESS MAGC AD TURN LEFT TO JOIN MFOLOZI STREET AND TURN BA		JRN LEFT TO JOIN KING DINIZULU STREET, TURN LEFT TO JOIN NDI PLAZA TAXI RANK USING THE SAME ROUTE.
12.13	FROM ULUNDI F PASS UNIT C LC SECTION D AND	ADING AND OFF LOADING ALONG THE ROAD PASS, PRI TURN LEFT TO JOIN DR. DENNIS MADIDE STREET PROC N RIGHT TO JON F.T MDLALOSE STREET LOADING AND C	NCE DABUL	T AND TURN LEFT JOIN KING ZWELITHINI STREET PROCEED AND AMANZI SCHOOL TURN RIGHT TO JOIN KING SHAKA STREET TO D EMTHONJANENI STREET LOADING AND OFF LOADING ALONG IG ALONG THE ROAD. TURN BACK TO ULUNDI PLAZA TAXI RANK

		transport		0 A 7 F T F
25		transport Department:		GAZETTE
		Transport		LGKZNG16-2024-JUL
	ALL	Province of KwaZulu-Natal		REGION: ALL
12.14	FROM ULUNDI P LOADING ALONO	G THE ROAD, PASS MAHLABATHINI PRI	PRINCESS MAGOGO AND TURN RIGHT TO JOI MARY SCHOOL TURN RIGHT TO JOIN P702 LOA TO ULUNDI PLAZA TAX RANK USING THE SAM	ADING AND OFF LOADING ALONG THE ROAD
12.15	FROM ULUNDI P JOIN P244\MAYI PROCEED TO K	NANE-MASHONA JUNCTION TURN RIG NAPHINDANGENE RESERVE LOADING & THE ROAD, PROCEED WITH D1717	HT WITH D1721 TO NKONJENI HOSPITAL LOADI	ED TO KWANGILAZI STORE LOADING AND OFF
12.16	FROM ULUNDI P LEFT WITH P244	PROCEED TO MHLAHLANE RESERVE	PRINCESS MAGOGO STREET AND TURN RIGH LOADING AND OFF LOADING ALONG THE ROAD LONG THE ROAD AND TURN BACK TO ULUNDI	D, PASS THWASANE HIGH SCHOOL PROCEED TO
12.17	FROM ULUNDI P RIGHT TO JOIN I ROAD AND PRO ALONG THE RO/ LOMO RESERVE PROCEED WITH	2702 PROCEED AND PASS MASHONA, CEED TO XOLO LOADING AND OFF LO AD AND TURN LEFT TO XASANA RESEF I LOADING AND OFF LOADING ALONG " P702 AND PASS LOMO CLINIC LOADIN	PASS ST FRANSIS, PASS KWAVUTHELA RESER	VA RESERVE'LOMO LOADING AND OFF LOADING IOAD.AND TURN BACK TO P702 PROCEED TO OADING AND OFF LOADING ALONG THE ROAD ASS MTHUNZIWOXOLO SCHOOL PROCEED
12.18	FROM ULUNDI P RIGHT TO JOIN I RESERVE LOAD	P702 AND PROCEED TO NTANDAKUWE ING AND OFF LOADING ALONG THE RC	AL). I PRINCESS MAGOGO STREET AND TURN RIGH I A RESERVE LOADING AND OFF LOADING ALO JAD, PROCEED TO SANGOYANE RESERVE LOA A TAXI RANK USING THE SAME ROUTE.	ING THE ROAD, PROCEED TO MANEKWANE
12.19	FROM ULUNDI-P WITH P702 AND	71 - ULUNDI TO WELA (LOCAL) LAZA TAXI RANK TURN RIGHT TO JOIN TURN RIGHT TO WELA RESERVE LOAE JTE TO ULUNDI-PLAZA TAXI RANK.	I PRINCESS MAGOOGO STREET AND TURN RIG ING AND OFF LOADING ALONG THE ROAD, PA	SHT TO JOIN KING DINIZULU AND TURN RIGHT SS WELA PRIMARY SCHOOL AND TURN BACK
12.20	FROM ULUNDI -		I PRINCESS MAGOGO AND TURN LEFT TO JOIN ILIC SCHOOL AND BACK TO ULUNDI –PLAZA TA	I KING ZWELITHINI ROAD, AND TURN RIGHT TO XI RANK WITH SAME ROUTE.
12.21	FROM ULUNDI – KING CETSHWA	YO HIGHWAY\P700 TURN RIGHT TOWA	IN PRINCESS MAGOGO STREET, AND TURN LE RDS THENGISANGAYE PRIMARY SCHOOL AND RESERVE AND RETURN BACK WITH SAME ROU	
12.22	FROM ULUNDI-P		I PRINCESS MAGOGO STREET AND TURN LEFT 'URN LEFT TO NDAYINI AND BACK TO JOIN P70	TO JOIN KING DINIZULU AND TURN LEFT TO 0 TOWARDS EZIHLABENI RESERVE AND BACK TO
12.23	FROM ULUNDI - NQUNQE PRIMA THE ROAD AND TURN BACK TO DINDI RESERVE LOADING ALONG LOADING ALONG	RY SCHOOL, PASS MLABA TRIBAL AUT TURN BACK TO P700 TURN LEFT TO KI P700, TURN LEFT TO NTABANKULU RES WITH P700 LOADING AND OFF LOADIN & THE ROAD AND TURN BACK TO P700 FF LOADING ALONG THE ROAD AND T	N PRINCESS MAGOGO AND TURN LEFT TO JOID HORITY SCHOOL, TURN LEFT TO NTILINGWE F WATHUTHU, PROCEED TO NKONJANE LOADING SERVE LOADING AND OFF LOADING ALONG TH IG ALONG THE ROAD. TURN RIGHT WITH D1702 PROCEED AND PASS NHLUNGWANE HIGH SC URN BACK TO P700 TURN RIGHT WITH H10733 T EED AND TURN LEFT WITH HLUSHWANA PRIM.	TESERVE LOADING AND OFF LOADING ALONG 3 AND OFF LOADING ALONG THE ROAD, AND E ROAD. TURN BACK TO P700 PROCEED TO 2 TO NJOMELWANE RESERVE LOADING AND OFF HOOL TURN LEFT TO ZILULWANE RESERVE 0 NQULWANE RESERVE LOADING AND OFF
12.24	FROM ULUNDI P LEFT TO KING C			T TO JOIN KING DINIZULU HIGHWAY AND TURN E ROAD PROCEED TO OKHUKHO MINE AND TURN
12.25	FROM ULUNDI P TO DUMANENI F	ESERVE LOADING AND OFF LOADING	PRINCESS MAGOGO STREET AND TURN LEFT ALONG THE ROAD PASS TSHENILOLWAZI SCH HOOL AND TURN BACK TO ULUNDI-PLAZA TAX	OOL PROCEED TO DUMANENI AND PASS
12.26	FROM ULUNDI-P KING CETSHWA	YO AND TURN LEFT WITH D1700 PROC	ÍCESS MAGOGO STREET AND TURN LEFT TO K	5 PASS KWAGIJIMA STORE AND TURN BACK AND
12.27	FROM ULUNDI P HIGHWAY PROC LOADING AND C P52'R66 AND TU TO EZIMFABENI ROAD, PROCEEI LOADING ALONG THULASIZWE RE HOSPITAL AND	EED TO JOIN P522, PROCEED TO MAD/ FF LOADING ALONG THE ROAD, PROC RN LEFT WITH P487 TO KWACEZA PF RESERVE LOADING AND OFF LOADING D TO DAMBA RESERVE LOADING AND G THE ROAD, PROCEED TO KWA BRUSI SERVE LOADING AND OFF LOADING A	EED TO MAME RESERVE, LOADING AND OFF L ROCEED TO PHANGODE RESERVE LOADING AN 3 ALONG THE ROAD,PROCEED TO DLABANE RE OFF LOADING ALONG THE ROAD, PROCEED TO H RESERVE LOADING AND OFF LOADING ALON LONG THE ROAD, PROCEED TO KWADUVELA F	ONG THE ROAD, PROCEED TO NDINDE RESERVE OADING ALONG THE ROAD PROCEED WITH ND OFF LOADIND ALONG THE ROAD, PROCEED ESERVE LOADING AND OFF LOADING ALONG THE D NHLONGA RESERVE LOADING AND OFF G THE ROAD, TURN WITH D1722 TO
12.28	FROM ULUNDI-T LEFT TO JOIN P2 KWAMAHLEZA F TO JOIN P704,P OGODWENI RES TURN BACK WIT	244 AND PROCEED PASS NKONJENI A IESERVE AND TURN RIGHT TO JOIN 22 ROCEED AND PASS IDLEBE STORE AN IERVE PROCEED TO D1718 AND TURN	PRINCESS MAGOGO STREET AND TURN RIGHT REA, AND PROCEED TO MHLAHLANE RESERVE 92,PROCEED TO GOQO RESERVE, PROCEED T D TURN RIGHT TO D1718, PASS IDLEBE SCHOO I RIGHT WITH P704 PASS MWELASE PRIMARY S	AND TURN RIGHT TO JOIN P704 PROCEED TO O KWANGENETSHENI RESERVE AND TURN BACK OL AND TURN RIGHT WITH 2293 PROCEED TO

		transport Department: Transport Province of KwaZulu-Na		GAZETTE LGKZNG16-2024-JUL REGION: ALL
12.29	FROM ULUNDI F TO P522 PASS N ROAD PROCEE LOADING AND C	IDINDE RESERVE PROCEED PASS I D PASS SONKESHANA PRIMARY SO DFF LOADING ALONG THE ROAD PR	KWAMAME TURN LEFT WITH D1820 TO C CHOOL LOADING AND OFF LOADING ALO ROCEED AND PASS QUEEN KAMSWELI SC	URN RIGHT TO JOIN KING DINIZULU HIGHWAY PROCEED SUTU RESERVE LOADING AND OFF LOADING ALONG THE NG THE ROAD ,PROCEED AND PASS OSUTHU SCHOOL CHOOL LOADING AND OFF LOADING ALONG THE ROAD D TURN BACK TO ULUNDI PLAZA TAXI RANK USING THE
12.30	FROM ULUNDI F TURN RIGHT TO LANDULWAZI PF	DI JOIN R34 LOADING AND OFF LOAD RIMARY SCHOOL AND PROCEED TO RIMARY SCHOOL LOADING AND OF	TO JOIN PRINCESS MAGOGO STREET A DING ALONG THE ROAD PROCEED AND P DESIGODIPHOLA RESERVE LOADING AN	ND TURN LEFT TO JOIN KING DINIZULU HIGHWAY AND YASS MAKHOSINI RESERVE AND TURN RIGHT TO ID OFF LOADING ALONG THE ROAD, PROCEED AND PASS I BACK TO ULUNDI PLAZA TAXI RANK USING THE SAME
12.31	FROM ULUNDI F PROCEED TO U PROCEED AND STORE LOADING LOADING ALONG PENTECOSTAL	LUNDI 19 WITH P52 AND TURN RIGH CROSS MAPHOMA BRIDGE PASS M 3 AND OFF LOADING ALONG THE R 3 THE ROAD AND TURN LEFT PASS CHURCH LOADING AND OFF LOADI	TO JOIN PRINCESS MAGOGO STREET A HT TO JOIN R34, PROCEED TO EMAKHOS IPOFAZANA CRÈCHE PROCEED TO P47 A OAD PROCEED AND TURN RIGHT WITH F & MPUNGAMHLOPHE POLICE STATION LC NG ALONG THE ROAD PROCEED WITH D	ND TURN LEFT TO JOIN KING DINIZULU HIGHWAY SINI RESERVE LOADING AND OFF LOADING ALONG THE ND TURN RIGHT TO DENNY DALTON PASS MDUMEZWENI PASS BUHLEBELANGA SCHOOL LOADING AND OFF DADING AND OFF LOADING ALONG THE ROAD PASS 3142 LOADING AND OFF LOADING ALONG THE ROAD AND LAZA TAXI RANK USING THE SAME ROUTE.
12.32	FROM ULUNDI – PROCEED TO U OFF LOADING A PROCEED TO P	LUNDI 19 WITH R 66 TO JOIN R34 P/ LONG THE ROAD PROCEED WITH F 250,LOADING AND OFF LOADING AL	IT TO JOIN PRINCESS MAGOGO STREET ASS EMAKHOSINI RESERVE AND TURN L 2432 TO BABANAGO PASS KONINGSDAL _ONG THE ROAD TURN RIGHT TO JOIN P.	AND TURN LEFT TO JOIN KING DINIZULU HIGHWAY, AND LEFT TO BABANANGO RESERVE WITH P432 LOADING AND FARM PROCEED AND CROSS MPEMBENI BRIDGE 48 PROCEED TO BABANANGO LOADING AND OFF LOADING D TURN BACK TO ULUNDI –PLAZA TAXI RANK USING THE
12.33	FROM ULUNDI-F TO JOIN P522,PI LOADING ALONI LEFT TO KWA-C LOADING AND C DAMBA RESERV PROCEED TO K LOADING ALONI	ROCEED TO MADAKA RESERVE LO, G THE ROAD, PROCEED TO MAME F EZA PROCEED TO PHANGODE RES OFF LOADING ALONG THE ROAD, PF /E LOADING AND OFF LOADING ALO WA-BRUSH RESERVE LOADING ANI G THE ROAD, PROCEED TO KWADU	JOIN PRINCESS MAGOGO STREET AND T ADING AND OFF LOADING ALONG THE R RESERVE, LOADING AND OFF LOADING A BERVE LOADING AND OFF LOADING ALO ROCEED TO DLABANE RESERVE LOADIN DNG THE ROAD, PROCEED TO NHLONGA D OFF LOADING ALONG THE ROAD, TURP	URN RIGHT TO JOIN KING DINIZULU HIGHWAY PROCEED OAD, PROCEED TO NDINDE RESERVE LOADING AND OFF ALONG THE ROAD PROCEED WITH P522\ R66 AND TURN NG THE ROAD, PROCEED TO EZIMFABENI RESERVE, G AND OFF LOADING ALONG THE ROAD, PROCEED TO RESERVE LOADING AND OFF LOADING ALONG THE ROAD, N WITH D172 TO THULASIZWE RESERVE LOADING AND OFF RN RIGHT TO JOIN R34, TURN RIGHT AND PROCEED TO UTE.
12.34	FROM ULUNDI F	55 - ULUNDI TO DUMANENI (LOCAL) PLAZA TAX RANK TURN RIGHT TO J SHWAYO P700 PASS ONDINI MUSEU	OIN PRINCESS MAGOGO STREET AND TU	URN LEFT TO JOIN KING DINUZULU AND TURN LEFT TO OADING AND OFFLOADING AND BACK THROUGH THE SAME
12.35	FROM ULUNDI T ULUNDI 19 AND	TURN RIGHT TO JOIN R34 PROCEEL	RINCESS MAGOGO AND TURN LEFT TO JO	DIN KING DINIZULU HIGHWAY JOIN R66, PROCEED TO FFT AND PROCEED WITH R33 TO DUNDEE AND TURN RIGHT
12.36	FROM ULUNDI T 19 TURN RIGHT	TO JOIN R34, PROCEED TO R33, PF	RINCESS MAGOGO STREET, TURN LEFT ROCEED TO DUNDEE PROCEED TO R602	T TO JOIN KING DINUZULU HIGHWAY, PROCEED TO ULUNDI , PROCEED TO N11 BECOMING NEWCASTLE ROAD, D BACK TO ULUNDI USING THE SAME ROUTE.

		transport Department: Transport Province of KwaZulu-Natal		GAZETTE LGKZNG16-2024-JUL REGION: ALL
1)		nber: APP0175310	2)	Gazette Number: LGKZNG16-2024-JUL
3)	Applicant: ZN M ID NO. 9601041 Association: MA		4)	Applicant Address: PO BOX 8210 ULUNDI 3838
5)	Existing Licenc ID NO. 72070454	e Holder: ZE MASANGO 422080	6)	Existing Licence Holder Address: P.O. BOX 8210 ULUNDI
	Turne of each lines			3838
7)			8)	Operating Licence Number: LGKZN0803001382
9) 11)	Vehicle Type: M Region: ZULUL/		10)	1 X 15 (SEATED) + 0 (STANDING)
12.1		0051909 - ULUNDI TO DURBAN		
	FROM ULUNDI F STRAIGHT INTO TURN RIGHT IN ARGYLE STREE	PLAZA TAXI RANK JOIN PRINCESS MAGOGO ROAD AND JU N3. PROCEED ALONG N3 UNTIL DURBAN, TURN LEFT INT TO OSBORNE TAXI RANK (DURBAN STATION) OFF-LOAD A	TO ALICE S AND LOAD, SE INTO N2	ROCEED LEFT ALONG R66 UNTIL JOINING DOKODWENI RAM PLAZA STREET AND OFF-LOAD, TURN RIGHT UMNGENI ROAD (R102) AND PROCEED WITH STAMFORT HILL ROAD AND TURN RIGHT INTO NORTH OR PROCEED WITH M4 NORTH AND JOIN N2 NORTH AT TE.
12.2	2206YH2207XJ1	0051905 - ULUNDI TO EMPANGENI		
	BIYELA STREET			O KIND DINIZULU HIGHWAY (R66) AND JOIN R34 AND TURN INTO AXWELL OLD TAXI RANK LOAD AND OFF-LOAD. RETURN TO ULUNDI
12.3	2206YH2206Y41	0051906 - ULUNDI TO MELMOTH		
	FROM ULUNDI PLAZA TAXI RANK JOIN PRINCESS MAGOGO ROAD AND PROCEED TO KIND DINIZULU HIGHWAY (R66) AND JOIN R34, TURN LEFT TO MELMOTH, TURN LEFT INTO VICTORIA STREET INTO MELMOTH TAXI RANK. RETURN TO ULUNDI PLAZA TAXI RANK USING THE SAME ROUTE.			
12.4	2206YH2207J510	0051907 - ULUNDI TO VRYHEID		
	PROCEED ALON	NG THE ROAD INTO VRYHEID AND JOIN CHURCH STREET	INTO VRY	O KIND DINIZULU HIGHWAY (R66). TURN LEFT INTO R34 AND HEID PLAZA TAXI RANK, OFF-LOAD AND LOAD. PROCEED TO 'URN TO ULUNDI PLAZA TAXI RANK USING THE SAME ROUTE.
12.5	2206YH22076I10	0051908 - ULUNDI TO NONGOMA		
	TO NONGOMA,	OFF-LOAD AND LOAD. RETURN TO ULUNDI PLAZA TAXI R		O KIND DINIZULU HIGHWAY, TURN RIGHT INTO R66 AND PROCEED G THE SAME ROUTE.
12.6	2206YH2209QU1	10051910 - ULUNDI TO MANDINI		
				ROCEED UNTIL JOINING R102 AND TURN RIGHT PASSING ZA TAXI RANK. RETURN TO ULUNDI PLAZA TAXI RANK USING THE
12.7	2206YH11008Z1	0051912 - ULUNDI TO JOHANNESBURG		
	PASSING VOLKI EAST TURNING	RUST AND JOIN N3 NORTH AND TURN LEFT INTO VOSLOO	DRUS TAXI	DUTH, PROCEED AND JOIN R34 NORTH, JOIN N11 NORTH TO R23 RANK, OFFLOAD AND REJOIN N3 NORTH. JOIN M1 NORTH INTO M2 S STREET AND TURN LEFT INTO WANDERERS STREET, PARK CITY HE SAME ROUTE.
12.8	2206YH2207EP1	0051913 - ULUNDI TO NKANDLA		
				OUTH AND JOIN R68 NORTH. TURN LEFT INTO NKANDLA ROAD AND
12.9		KANDLA TAXI RANK, OFF-LOAD AND LOAD. RETURN TO U 20051915 - ULUNDI TO NQUTHU VIA BABANANGO	JLUNDI PL	AZA TAAL DAING THE SAME KUUTE.
	FROM ULUNDI F	PLAZA TAXI RANK JOIN PRINCESS MAGOGO ROAD AND JO		DUTH AND JOIN R68 TO BABANANGO, OFF-LOAD AT BABANANGO RETURN BACK TO ULUNDI PLAZA TAXI RANK USING THE SAME
12.10	KZPRERC27970 FROM ULUNDI F GUMEDE STREE LOADING AND C		RN TO JOIN	
12.11				S KING DINIZULU STRAIGHT TO MKHAZANE LOADING AND OFF- RIGHT TOWARDS GODLUMKHONTO PRIMARY SCHOOL AND TURN
12.12	FROM ULUNDI F	28 - ULUNDI TO UNIT A (LOCAL) PLAZA TAXI RANK TURN RIGHT TO JOIN PRINCESS MAGO AD TURN LEFT TO JOIN MFOLOZI STREET AND TURN BAC		URN LEFT TO JOIN KING DINIZULU STREET, TURN LEFT TO JOIN NDI PLAZA TAXI RANK USING THE SAME ROUTE.
12.13	FROM ULUNDI F PASS UNIT C LC SECTION D AND	DADING AND OFF LOADING ALONG THE ROAD PASS, PRIN D TURN LEFT TO JOIN DR. DENNIS MADIDE STREET PROC N RIGHT TO JON F.T MDLALOSE STREET LOADING AND O	ICE DABUL	ET AND TURN LEFT JOIN KING ZWELITHINI STREET PROCEED AND AMANZI SCHOOL TURN RIGHT TO JOIN KING SHAKA STREET TO D EMTHONJANENI STREET LOADING AND OFF LOADING ALONG NG ALONG THE ROAD. TURN BACK TO ULUNDI PLAZA TAXI RANK

		transport Department: Transport Province of KwaZulu-Nata		GAZETTE LGKZNG16-2024-JUL REGION: ALL
12.14	FROM ULUNDI F	26 - ULUNDI TO MASHONA (LOCAL) 'LAZA TAXI RANK TURN RIGHT TO JOIN G THE ROAD, PASS MAHLABATHINI PR	I I PRINCESS MAGOGO AND TURN RIGHT TO JOIN MARY SCHOOL TURN RIGHT TO JOIN P702 LOAD < TO ULUNDI PLAZA TAX RANK USING THE SAME	DING AND OFF LOADING ALONG THE ROAD
12.15	FROM ULUNDI F JOIN P244\MAYI PROCEED TO K LOADING ALON	WANE-MASHONA JUNCTION TURN RIG WAPHINDANGENE RESERVE LOADING	N PRINCESS MAGOGO STREET AND TURN RIGH HT WITH D1721 TO NKONJENI HOSPITAL LOADIN AND OFF LOADING ALONG THE ROAD, PROCEED O VEZUNYAWO AND NOMDIYA AND TURN RIGHT	G AND OFF LOADING ALONG THE ROAD
12.16	KZPRERC27973 FROM ULUNDI F LEFT WITH P244	24 - ULUNDI TO NHLAZATSHE (LOCAL) 2LAZA TAXI RANK TURN RIGHT TO JOIN 4 PROCEED TO MHLAHLANE RESERVE	I PRINCESS MAGOGO STREET AND TURN RIGHT LOADING AND OFF LOADING ALONG THE ROAD, ALONG THE ROAD AND TURN BACK TO ULUNDI P	PASS THWASANE HIGH SCHOOL PROCEED TO
12.17	FROM ULUNDI F RIGHT TO JOIN ROAD AND PRO ALONG THE RO LOMO RESERVE PROCEED WITH	P702 PROCEED AND PASS MASHONA, CEED TO XOLO LOADING AND OFF LO AD AND TURN LEFT TO XASANA RESEI E LOADING AND OFF LOADING ALONG I P702 AND PASS LOMO CLINIC LOADIN	I PRINCESS MAGOGO STREET AND TURN RIGHT PASS ST FRANSIS, PASS KWAVUTHELA RESERV JADING ALONG THE ROAD PROCEED TO ISPHIVA RVE LOADING AND OFF LOADING ALONG THE RO THE ROAD ,PROCEED TO ISIPHIVA RESERVE LO/ G AND OFF LOADING ALONG THE ROAD AND PA OAD AND TURN BACK TO ULUNDI PLAZA TAXI RA	E, LOADING AND OFF LOADING ALONG THE A RESERVELOMO LOADING AND OFF LOADING NAD.AND TURN BACK TO P702 PROCEED TO ADING AND OFF LOADING ALONG THE ROAD SS MTHUNZIWOXOLO SCHOOL PROCEED
12.18	FROM ULUNDI F RIGHT TO JOIN RESERVE LOAD	P702 AND PROCEED TO NTANDAKUWE	AL). I PRINCESS MAGOGO STREET AND TURN RIGHT ELA RESERVE LOADING AND OFF LOADING ALON DAD, PROCEED TO SANGOYANE RESERVE LOAD A TAXI RANK USING THE SAME ROUTE.	G THE ROAD, PROCEED TO MANEKWANE
12.19	FROM ULUNDI-F WITH P702 AND		N PRINCESS MAGOOGO STREET AND TURN RIGH DING AND OFF LOADING ALONG THE ROAD, PAS	
12.20	FROM ULUNDI -	20 - ULUNDI TO ZONDELA (LOCAL) - PLAZA TAXI RANK TURN LEFT TO JOII NDE STREET, PASS KING MAGEBA PUE	N PRINCESS MAGOGO AND TURN LEFT TO JOIN K BLIC SCHOOL AND BACK TO ULUNDIPLAZA TAXI	KING ZWELITHINI ROAD, AND TURN RIGHT TO I RANK WITH SAME ROUTE.
12.21	FROM ULUNDI – KING CETSHWA	YO HIGHWAY\P700 TURN RIGHT TOWA	IN PRINCESS MAGOGO STREET, AND TURN LEFT IRDS THENGISANGAYE PRIMARY SCHOOL AND P ESERVE AND RETURN BACK WITH SAME ROUTE	ASS THOKOZA STORE LOADING AND OFF
12.22	FROM ULUNDI-F		N PRINCESS MAGOGO STREET AND TURN LEFT T TURN LEFT TO NDAYINI AND BACK TO JOIN P700	
12.23	FROM ULUNDI - NQUNQE PRIMA THE ROAD AND TURN BACK TO DINDI RESERVE LOADING ALONU LOADING AND C LOADING ALONU	RY SCHOOL, PASS MLABA TRIBAL AU TURN BACK TO P700 TURN LEFT TO K P700, TURN LEFT TO NTABANKULU RE: WITH P700 LOADING AND OFF LOADIN G THE ROAD AND TURN BACK TO P700 OFF LOADING ALONG THE ROAD AND T	IN PRINCESS MAGOGO AND TURN LEFT TO JOIN HORITY SCHOOL, TURN LEFT TO NTILINGWE RE WATHUTHU, PROCEED TO NKONJANE LOADING A SERVE LOADING AND OFF LOADING ALONG THE IG ALONG THE ROAD, TURN RIGHT WITH D1702 T PROCEED AND PASS NHLUNGWANE HIGH SCHO URN BACK TO P700 TURN RIGHT WITH D1733 TO SED AND TURN LEFT WITH HLUSHWANA PRIMAF	SERVE LOADING AND OFF LOADING ALONG AND OFF LOADING ALONG THE ROAD ,AND ROAD. TURN BACK TO P700 PROCEED TO TO NJOMELWANE RESERVE LOADING AND OFF JOL TURN LEFT TO ZILULWANE RESERVE NQULWANE RESERVE LOADING AND OFF
12.24	FROM ULUNDI F	16 - ULUNDI TO OKHUKHO (LOCAL) PLAZA TAXI RANK TURN RIGHT TO JOIN ETSHWAYO\P700 PASS MGABABA RES DI PLAZA TAXI RANK USING THE SAME	PRINCESS MAGOGO STREET, AND TURN LEFT SERVE LOADING AND OFF LOADING ALONG THE ROUTE.	TO JOIN KING DINIZULU HIGHWAY AND TURN ROAD PROCEED TO OKHUKHO MINE AND TURN
12.25	FROM ULUNDI F	RESERVE LOADING AND OFF LOADING	N PRINCESS MAGOGO STREET AND TURN LEFT T ALONG THE ROAD PASS TSHENILOLWAZI SCHOO CHOOL AND TURN BACK TO ULUNDI-PLAZA TAXI F	OL PROCEED TO DUMANENI AND PASS
12.26	FROM ULUNDI-F KING CETSHWA	YO AND TURN LEFT WITH D1700 PROC	.) NCESS MAGOGO STREET AND TURN LEFT TO KIN SEED TO HLOPHEKHULU TURN RIGHT TO D1715 F BACK TO ULUNDI-PLAZA TAXI RANK USING THE S.	PASS KWAGIJIMA STORE AND TURN BACK AND
12.27	FROM ULUNDI F HIGHWAY PROC LOADING AND C P52/R66 AND TU TO EZIMFABENI ROAD, PROCEE LOADING ALONI THULASIZWE RI HOSPITAL AND	SEED TO JOIN P522, PROCEED TO MAD OFF LOADING ALONG THE ROAD, PROC INN LEFT WITH P487 TO KWACEZA P RESERVE LOADING AND OFF LOADING D TO DAMBA RESERVE LOADING AND G THE ROAD, PROCEED TO KWA BRUS SERVE LOADING AND OFF LOADING A	RIGHT TO JOIN PRINCESS MAGOGO STREET AN AKA RESERVE LOADING AND OFF LOADING ALO SEED TO MAME RESERVE, LOADING AND OFF LO ROCEED TO PHANGODE RESERVE LOADING AND G ALONG THE ROAD, PROCEED TO DLABANE RES OFF LOADING ALONG THE ROAD, PROCEED TO T H RESERVE LOADING AND OFF LOADING ALONG ALONG THE ROAD, PROCEED TO WADUVELA RE SCEED TO MPHONGOZINI SCHOOL LOADING AND	NG THE ROAD, PROCEED TO NDINDE RESERVE ADING ALONG THE ROAD PROCEED WITH 0 OFF LOADIND ALONG THE ROAD, PROCEED SERVE LOADING AND OFF LOADING ALONG THE VHLONGA RESERVE LOADING AND OFF THE ROAD, TURN WITH D1722 TO SERVE, AND TURN LEFT TO THULASIZWE
12.28	FROM ULUNDI-T LEFT TO JOIN P. KWAMAHLEZA F TO JOIN P704,P OGODWENI RES TURN BACK WIT	244 AND PROCEED PASS NKONJENI A RESERVE AND TURN RIGHT TO JOIN 22 ROCEED AND PASS IDLEBE STORE AN SERVE PROCEED TO D1718 AND TURI	DCAL) PRINCESS MAGOGO STREET AND TURN RIGHT T REA, AND PROCEED TO MHLAHLANE RESERVE A 292,PROCEED TO GOQO RESERVE, PROCEED TO ID TURN RIGHT TO D1718,PASS IDLEBE SCHOOL N RIGHT WITH P704 PASS MWELASE PRIMARY SC TO ISITETEMU RESERVE LOADING AND OFF LOA	ND TURN RIGHT TO JOIN P704 PROCEED TO KWANGENETSHENI RESERVE AND TURN BACK AND TURN RIGHT WITH 2293 PROCEED TO HOOL PROCEED TO MLOVU RESERVE AND

		transport Department: Transport		GAZETTE LGKZNG16-2024-JUL
	State State	Province of KwaZulu-Nat	al	REGION: ALL
12.29	FROM ULUNDI P TO P522 PASS N ROAD PROCEE LOADING AND C	IDINDE RESERVE PROCEED PASS K D PASS SONKESHANA PRIMARY SCH DFF LOADING ALONG THE ROAD PRO	DIN PRINCESS MAGOGO STREET AND TURN RIGI WAMAME TURN LEFT WITH D1820 TO OSUTU RE HOOL LOADING AND OFF LOADING ALONG THE F ICEED AND PASS QUEEN KAMSWELI SCHOOL LO ID OFF LOADING ALONG THE ROAD AND TURN B	ESERVE LOADING AND OFF LOADING ALONG THE ROAD ,PROCEED AND PASS OSUTHU SCHOOL DADING AND OFF LOADING ALONG THE ROAD
12.30	FROM ULUNDI P TURN RIGHT TO LANDULWAZI PF	DOIN R34 LOADING AND OFF LOADI RIMARY SCHOOL AND PROCEED TO RIMARY SCHOOL LOADING AND OFF	TO JOIN PRINCESS MAGOGO STREET AND TURN NG ALONG THE ROAD PROCEED AND PASS MAK	CHOSINI RESERVE AND TURN RIGHT TO DADING ALONG THE ROAD, PROCEED AND PASS
12.31	FROM ULUNDI P PROCEED TO UI PROCEED AND STORE LOADING LOADING ALONG PENTECOSTAL	LUNDI 19 WITH P52 AND TURN RIGH CROSS MAPHOMA BRIDGE PASS MP 3 AND OFF LOADING ALONG THE RC 3 THE ROAD AND TURN LEFT PASS I CHURCH LOADING AND OFF LOADIN	TO JOIN PRINCESS MAGOGO STREET AND TURN T TO JOIN R34, PROCEED TO EMAKHOSINI RESE OFAZANA CRÈCHE PROCEED TO P47 AND TURN AD PROCED AND TURN RIGHT WITH PASS BUI- MPUNGAMIHLOPHE POLICE STATION LOADING AI	RVE LOADING AND OFF LOADING ALONG THE N RIGHT TO DENNY DALTON PASS MDUMEZWENI ILEBELANGA SCHOOL LOADING AND OFF ND OFF LOADING ALONG THE ROAD PASS ADING AND OFF LOADING ALONG THE ROAD AND
12.32	FROM ULUNDI – PROCEED TO U OFF LOADING A PROCEED TO P2	LUNDI 19 WITH R 66 TO JOIN R34 PA LONG THE ROAD PROCEED WITH P4 250,LOADING AND OFF LOADING ALC	TO JOIN PRINCESS MAGOGO STREET AND TUF SS EMAKHOSINI RESERVE AND TURN LEFT TO B 132 TO BABANAGO PASS KONINGSDAL FARM PF	EED TO BABANANGO LOADING AND OFF LOADING
12.33	FROM ULUNDI-F TO JOIN P522,PF LOADING ALONI LEFT TO KWA-C LOADING AND C DAMBA RESERV PROCEED TO K' LOADING ALONI	ROCEED TO MADAKA RESERVE LOA G THE ROAD, PROCEED TO MAME RI EZA PROCEED TO PHANGODE RESE DFF LOADING ALONG THE ROAD, PRO //E LOADING AND OFF LOADING ALON WA-BRUSH RESERVE LOADING AND G THE ROAD, PROCEED TO KWADUV	DIN PRINCESS MAGOGO STREET AND TURN RIG DING AND OFF LOADING ALONG THE ROAD, PRO SERVE, LOADING AND OFF LOADING ALONG TH RVE LOADING AND OFF LOADING ALONG THE R DCEED TO DLABANE RESERVE LOADING AND OF NG THE ROAD, PROCEED TO NHLONGA RESERV	IOAD, PROCEED TO EZIMFABENI RESERVE, FF LOADING ALONG THE ROAD, PROCEED TO 'E LOADING AND OFF LOADING ALONG THE ROAD, 172 TO THULASIZWE RESERVE LOADING AND OFF
12.34	FROM ULUNDI P	55 - ULUNDI TO DUMANENI (LOCAL) PLAZA TAX RANK TURN RIGHT TO JO SHWAYO P700 PASS ONDINI MUSEUN	IN PRINCESS MAGOGO STREET AND TURN LEFT I/ PROCEED TO DUMANENI RESERVE LOADING A	TO JOIN KING DINUZULU AND TURN LEFT TO AND OFFLOADING AND BACK THROUGH THE SAME
12.35	FROM ULUNDI T ULUNDI19 AND	TURN RIGHT TO JOIN R34 PROCEED	NCESS MAGOGO AND TURN LEFT TO JOIN KING	DINIZULU HIGHWAY JOIN R66, PROCEED TO PROCEED WITH R33 TO DUNDEE AND TURN RIGHT
12.36	FROM ULUNDI T 19 TURN RIGHT	TO JOIN R34, PROCEED TO R33, PRO	ISTANCE) INCESS MAGOGO STREET, TURN LEFT TO JOIN OCEED TO DUNDEE PROCEED TO R602, PROCEE REET OFF LOADING AND LOADING AND BACK T	

		transport Department: Transport Province of KwaZulu-Natal		GAZETTE LGKZNG16-2024-JUL REGION: ALL
1)	Application Nun	nber: APP0178994	2)	Gazette Number: LGKZNG16-2024-JUL
3)	Applicant: MI ZI ID NO. 73101303 Association: NC		4)	Applicant Address: ESKOM NO:17116 MNDOZO OSIZWENI 2952
5)	Existing Licence ID NO. NOT APF	e Holder: NOT APPLICABLE LICABLE	6)	Existing Licence Holder Address: NOT APPLICABLE
7)	Type of applicat	ion: NEW OPERATING LICENCE	8)	Operating Licence Number: NOTAVAILABLE
9)	Vehicle Type: M	INIBUS	10)	1 X 15 (SEATED) + 1 (STANDING)
11)	Region: AMAJU	ЗА		
12.1	1 KZPRERC2983867 - SCHOLARS AND THEIR PERSONAL EFFECTS: ESKOM NO.17116 MND0Z0 FARM (OSIZWENI TOWNSHIP) TO KHETHOKUHLE PRIMARY SCHOOL STARTING POINT ESKOM NO.17116 MND0Z0 FARM (OSIZWENI TOWNSHIP), DRIVE STRAIGHT TURN LEFT TO HOUSE NO.20H35 PICK UP TWO (2) CHILDREN, DRIVE STRAIGHT TO HOUSE NO.17H58 MNDOZO FARM (OSIZWENI TOWNSHIP) PICK UP ONE (1) CHILD, DRIVE STRAIGHT TURN LEFT TO HOUSE NO.38H13 MND0Z0 FARM (OSIZWENI TOWNSHIP) PICK UP ONE (1) CHILD, DRIVE STRAIGHT TURN LEFT TO HOUSE NO.38H13 MND0Z0 FARM (OSIZWENI TOWNSHIP) PICK UP ONE (1) CHILD, TURN LEFT TO MZILKAZI HIGH SCHOOL GATE DROP OFF SIX (6) LEARNERS, MAKE A U-TURN DRIVE STRAIGHT TURN LEFT TO HOUSE NO.2010 MND0Z0 FARM (OSIZWENI TOWNSHIP) PICK UP ONE (1) CHILD, DRIVE STRAIGHT TO HOUSE NO.503 MND0Z0 FARM (OSIZWENI TOWNSHIP) PICK UP ONE (1) CHILD, DRIVE STRAIGHT TURN LEFT TO HOUSE NO.17H18 MND0Z0 FARM (OSIZWENI TO UNSHIP) PICK UP TWO (2) CHILDREN, DRIVE STRAIGHT TURN LEFT TO HOUSE NO.2010 MND0Z0 FARM (OSIZWENI TOWNSHIP) PICK UP ONE (1) CHILD, DRIVE STRAIGHT TO HOUSE NO.503 MND0Z0 FARM (OSIZWENI TOWNSHIP) PICK UP ONE (1) CHILD, DRIVE STRAIGHT TO HOUSE NO.17H18 MND0Z0 FARM (OSIZWENI TOWNSHIP) PICK UP ONE (1) CHILD, DRIVE STRAIGHT TO HOUSE NO.23453 MND0Z0 FARM (OSIZWENI TOWNSHIP) PICK UP ONE (1) CHILD, DRIVE STRAIGHT TO NDUSE ON.17H18 MND0Z0 FARM (OSIZWENI TOWNSHIP) PICK UP ONE (1) CHILD, DRIVE STRAIGHT TO HOUSE NO.18H10 MND0Z0 FARM (OSIZWENI TOWNSHIP) UP TWO (2) CHILDREN, DRIVE STRAIGHT TO HOUSE NO.23453 MND0Z0 FARM (OSIZWENI TOWNSHIP) PICK UP ONE (1) CHILD, DRIVE STRAIGHT TURN LEFT TO KHETHOKUHLE PRIMARY SCHOOL GATE DROP OFF SIX (6) LEARNERS, THEN DRIVE BACK HOME. IN THE AFTERNOON I USE THE SAME ROUTE TO PICK UP ALL LEARNERS AND DROP THEM AT THEIR HOMES.			

	transport Department: Transport Province of KwaZulu-Natal		GAZETTE LGKZNG16-2024-JUL REGION: ALL
1)	Application Number: APP0178998	2)	Gazette Number: LGKZNG16-2024-JUL
3)	Applicant: TL ZWANE ID NO. 7607270992089 Association: NOT AVAILABLE	4)	Applicant Address: C1250 OSIZWENI 2952
5)	Existing Licence Holder: NOT APPLICABLE ID NO. NOT APPLICABLE	6)	Existing Licence Holder Address: NOT APPLICABLE
7)	Type of application: NEW OPERATING LICENCE	8)	Operating Licence Number: NOTAVAILABLE
9)	Vehicle Type: MINIBUS	10)	1 X 15 (SEATED) + 0 (STANDING)
11)	Region: AMAJUBA		
12.1	KZPRERC2983916 - SCHOLARS AND THEIR PERSONAL EFFECTS: HOUSE NO.C 1250 OSIZWENI TOWNSHIP TO ANUBINFUNDO PRIMARY S STARTING POINT HOUSE NO.C 1250 OSIZWENI TOWNSHIP TURN LEFT D PICK UP TWO (2) CHILDREN, DRIVE STRAIGHT TURN RIGHT TO HOUSE I DRIVE STRAIGHT TURN RIGHT, DRIVE STRAIGHT TURN LEFT, DRIVE ST ONE (1) CHILD, DRIVE STRAIGHT TO HOUSE NO.7777 NYONINI (OSIZWEI STRAIGHT TURN LEFT TO QHUBIMFUNDO PRIMARY SCHOOL GATE DRC NO.3302 OSIZWENI TOWNSHIP PICK UP ONE (1) CHILD, DRIVE STRAIGHT STRAIGHT TURN LEFT TO HOUSE NO.3311 OSIZWENI TOWNSHIP PICK U PICK UP THREE (3) CHILDREN, DRIVE STRAIGHT TURN LEFT TO QHUBIN HOME. IN THE AFTERNOON I USE THE SAME ROUTE TO PICK UP ALL LEARNER	DRIVE STRAI NO.4227 NXU RAIGHT TO I NI TOWNSHI DP SIX (6) CF T TO HOUSE JP ONE (1) C IFUNDO PRI	IMARO STAND (OSIZWENI TOWNSHIP) PICK UP ONE (1) CHILD, HOUSE NO.3818 NXUMATO STAND (OSIZWENI TOWNSHIP) PICK UP P) PICK UP ONE (1) CHILD, DRIVE STRAIGHT TURN RIGHT DRIVE IILDREN, MAKE A U-TURN DRIVE STRAIGHT TURN LEFT TO HOUSE NO.3306 OSIZWENI TOWNSHIP PICK UP ONE (1) CHILD, DRIVE HILD, DRIVE STRAIGHT TO HOUSE NO.3313 OSIZWENI TOWNSHIP MARY SCHOOL GATE DROP SIX (6) LEARNERS, THEN DRIVE BACK

-

	transport Department: Transport Province of KwaZulu-Natal		GAZETTE LGKZNG16-2024-JUL REGION: ALL
1)	Application Number: APP0179119	2)	Gazette Number: LGKZNG16-2024-JUL
3)	Applicant: LE SOKHELA ID NO. 9608140094088 Association: OSIZWENI UTRECHT B.TAXI ASSOCIATION	4)	Applicant Address: P.O BOX 1666 NEWCASTLE 2940
5)	Existing Licence Holder: MP SOKHELA ID NO. 7309095471080	6)	Existing Licence Holder Address: P.O. BOX 1666 NEWCASTLE
7)	Type of application: DECEASED TRANSFER AND NEW OPERATING LICENCE	8)	2940 Operating Licence Number: LGKZN0103000176
9)	Vehicle Type: MINIBUS	10)	1 X 15 (SEATED) + 0 (STANDING)
11)	Region: AMAJUBA		
12.1	2100F52100NE10047395 - NEWCASTLE TO EMPANGENI		
	FROM NEWCASTLE TAXI RANK TURN LEFT INTO KIRKLAND STREET, TURN RIGHT INTO ALLEN STREET, TURN LEFT INTO N11, TURN RIGHT INTO MR483, TURN RIGHT INTO R34, INTO THE TAXI RANK IN EMPANGENI AND RETURN.		
12.2	2100F52100GN10047396 - NEWCASTLE TO NQUTHU		
	FROM NEWCASTLE TAXI RANK LEFT KIRKLAND RIGHT ALLEN STREET LEF RANK AND RETURN.	T N11 RI	GHT MR483 RIGHT R34 ONTO NKANDE ROAD TO NQUTHU TAXI
12.3	2100F52100M110047397 - NEWCASTLE TO DUMBE		
	FROM NEWCASTLE TAXI RANK, LEFT KIRKLAND RIGHT ALLEN LEFT N11 LI PAULPIETERSBURG AND RETURN.	EFT MR48	3 RIGHT R34 LEFT R33 RIGHT DUMBE TAXI RANK IN
12.4	2100F521004R10047398 - NEWCASTLE TO VRYHEID		
	FROM NEWCASTLE TAXI RANK, LEFT INTO KIRKLAND RIGHT ALLEN STREI RETURN.	ET LEFT N	IR483 RIGHT R34 LEFT R33 LEFT TO R33 VRYHEID TAXI RANK AND
12.5	2100F521003Q10047401 - NEWCASTLE TO DUNDEE		
	FROM NEWCASTLE TAXI RANK, LEFT KIRKLAND RIGHT ALLEN STREET RIC	GHT N11 L	EFT R621 LEFT R68 TO DUNDEE TAXI RANK AND RETURN.
12.6	2100F521003Q10047402 - UTRECHT TO NEWCASTLE		
	FROM UTRECHT TAXI RANK INTO R34, INTO MR483, INTO N11, INTO ALLEN RANK IN NEWCASTLE.	N STREET	RIGHT INTO VOORTREKKER STREET TO TERMINAS STREET TAXI
12.7	2100F57100LX10047419 - OSIZWENI TO MADADENI		
	FROM OSIZWENI TOWNSHIP ALL UNITS TO MADADENI TOWNSHIP ALL SE	CTIONS A	ND RETURN.
12.8	2202BQ2202BQ00189240 - UTRECHT TO NEWCASTLE		
	FROM UTRECHT TAXI RANK INTO R34 THEN INTO MR483 THEN INTO N11 T TO TERMINAS STREET TAXI RANK IN NEWCASTLE.	THEN INTO	DALLEN STREET THEN RIGHT INTO VOORTREKKER STREET THEN
12.9	2202BQ2207GY10189245 - NEWCASTLE TO NQUTHU		
	FROM NEWCASTLE TAXI RANK TURN LEFT INTO KIRKLAND THEN TURNS I RIGHT INTO MR483 THEN TURNS RIGHT INTO R34 ONTO NKANDE ROAD T		
12.10	2202BQ2207XJ10189246 - NEWCASTLE TO EMPANGENI		
	FROM NEWCASTLE TAXI RANK, TURN LEFT INTO KIRKLAND STREET THEN RIGHT INTO MR483 THEN TURN RIGHT INTO R34 THEN TO THE TAXI RANK		

		transport Department: Transport Province of KwaZulu-Natal		GAZETTE LGKZNG16-2024-JUL REGION: ALL
1)	Application Nur	nber: APP0177828	2)	Gazette Number: LGKZNG16-2024-JUL
3)	Applicant: T ZU ID NO. 87031007 Association: NC		4)	Applicant Address: PO BOX 1851 NONGOMA 3950
5)	Existing Licence ID NO. 80120162	e Holder: C ZUNGU 257088	6)	Existing Licence Holder Address: P O BOX 1851 NONGOMA
				3950
7)		ion: DECEASED TRANSFER	8)	Operating Licence Number: LGKZN0803000312
9)	Vehicle Type: M		10)	1 X 15 (SEATED) + 0 (STANDING)
11) 12.1	Region: ZULUL/	AND 51383 - NONGOMA TO MAHHASHINI		
12.2	(R) ALONG ROA R618 AND PROC PICKED UP BAC 22076I2209QU10	D R66. AT MSHANELO AREA TÙRN (L) ON ROAD D18 IEED TO MAHHASHINI AREA TURN (L) ALONG ROAE K TO NONGOMA ALONG THE SAME ROUTE (PICK A 1151384 - NONGOMA TO MANDENI	317 TO ESIQOKO D D1820 WHERE (ND DROP IS MAE	
	MELMOTH (DRC BECOME R66 AI TURN (R) TO RC PROCEED TO M	IP CAN BE MADE, NO PICK-UP) AND PROCEED ALO) ND REACH ESHOWE, (DROP OFF IS MADE NO PICK- NAD R258 VIA AMATIKULU DROP OFF NO PICK UPS , ANDENI TAXI RANK WHERE PASSENGERS WILL BE	NG THE SAME RO UP) AND PROCE AND PROCEED T	PROCEED TO THE JUNCTION, TURN (L) AND PROCEED TO DAD BUT RETURN TO BE R34 TO NDUNDULE WHERE THE ROAD ED TO GINGNDLOVU AND TURN (R) ALONG RD R102 TO DARNAL. O ISITHEBE ON THE SAME ROAD, OFF LOADING IS MADE AND ETURN TRIP.
12.3	2.3 22074422074400146170 - MONZI TO MTUBATUBA			
	AND JOIN ROAD	P237AND TURN LEFT VIA PINE CAM SAFCOL, 121 E		ITUBATUBA VIA EGALOFINI, ESILENGENI, EMBANGWENI, E ONE DAZE DIRECT AND RETURN.
12.4	2207611205GJ10151381 - NONGOMA TO JOHANNESBURG FROM NONGOMA TAXI RANK TURN LEFT AT JUNCTION ALONG ROAD R618 PROCEED STRAIGHT ALONG THE MAIN ROAD PASS NGOME BEFORE VRYHIED TURN LEFT INTO ROAD R69 AND CROSS OVER R34 AND REACH T JUNCTION TAK LEFT ON ROAD R33 TO DUNDEE. AT BLOOD RIVER TURN RIGHT TO ROAD R34 PROCEED STRAIGHT ALONG THE MAIN ROAD PASS UTRECHT (NO PICK OR DROP) AND PROCEED TO NEWCASTLE T JUNCTION TURN RIGHT ALONG N11 PROCEED STRAIGHT ALONG THE MAIN ROAD PASS UTRECHT (NO PICK OR DROP) AND PROCEED TO NEWCASTLE T JUNCTION THE ROBOTS TURN LEFT ALONG ROAD R23 TO HEILDELBERG PROCEED STRAIGHT ALONG THE MAIN ROAD PAST BELFOUP) AND PROCEED TO THE ROBOTS TURN LEFT ALONG ROAD R23 TO HEILDELBERG PROCEED STRAIGHT ALONG THE MAIN ROAD PAST BELFOUR (DROP CAN BE MADE AT BELFOUR NO PICK UPS) AND PROCEED BEFORE REACHING HEILDELBERG CROSS OVER N3 SUBWAY AND TURN RIGHT ENTERING N3 HIGHWAY TO JOHANNESBURG PROCEED STRAIGHT ALONG THE MAIN ROAD PASS BOKSBURG REACHING VOSLOORUS (NO PICK OR DROP) IS MADE) AND EXIT LEFT ROAD M2 TO THE CITY, WHEN IN TOWN LEFT FROM M2 AND TAKE RISSIK STREET AND TURN RIGHT AT THE ROBOTS TURN RIGHT ALONG WANDERERS STREET AND TURN LEFT TURN LEFT TO THE TAXI CITY AS OUR DESTINATION, LOAD WILL BE TAKEN AND RETURN ALONG THE SAME ROUTE, NO DROP WILL BE MADE UNTIL REACHING NONGOMA MAGISTERIAL DISTRICT.			
12.5		151386 - NONGOMA TO ULUNDI.		-
	FROM THE TAXI APPROVED TAX ALONG THE RO	I RANK IN ULUNDI WHERE LOAD OFF PASSENGERS	R66 AND PROCE S WILL BE PICKEI	ED TO ULUNDI, AT THE SECOND ROBOT, TURN LEFT INTO D UP AT THE RANK IN RETURN (DROP AND PICK UP WILL BE MADE
12.6	22076I1205CN10	151387 - NONGOMA TO VOSLOORUS.		
	VRYHEID TURN TURN RIGHT IN JUNCTION TURI PROCEED TO R PICK UPS) ON P BE DROPPED O	LEFT INTO ROAD R69 AND CROSS OVER R34 REAC TO ROAD R34 PROCEED STRAIGHT ALONG THE MA N RIGHT ALONG N11 PROCEED STRAIGHT TO VOLK OBOTS TURN LEFT ALONG ROAD R23 TO HEIDELBU ROCEEDING JUST BEFORE HEIDELBURG CROSS C FF, TURN RIGHT AND ENTER N3 HIGHWAY TO JOH/ AOSS OVER TO ROBOTS TO THE APPROVED TAXI F	CHING T JUNCTIC IN ROAD PASS U RUST AS OUR RI JRG PROCEED S VER N3 SUBWAY ANNESBURG. AT	ED STRAIGHT ALONG THE MAIN ROAD PASS NGOME BEFORE IN TAKE LEFT ALONG ROAD R33 TO DUNDEE AT BLOOD RIVER TRECHT (NO PICK UP OR DROP) AND PROCEED TO NEWCASTLE T EFREHMENT POINT (NO PASSENGERS WILL BE PICKED UP) AND TRAIGHT TO BELFOUR (DROP CAN BE MADE AT BELFOUR, NO (, DROP CAN BE MADE AT HEILDELBURG IF NO PASSENGERS TO BOKSBURG VOLKRUST TURN LEFT ALONG BARRY MARIAN RN WITH A LOAD ALONG THE SAME ROUTE (NO PICK UPS TO BE
12.7		151388 - NONGOMA TO MTUBATUBA:		
	FROM NONGOM	A TAXI RANK TURN LEFT TO MAIN ROAD AND TUR 618, CROSS OVER N2 TO MTUBATUBA TAXI RANK V	N RIGHT ALONG VHERE OFF-LOA	R618 VIA HLABISA, DROP IS MADE (NO PICK-UPS) AND PROCEED DING AND LOADING IS DONE ON RETURN. (NO PICK-UPS SHALL BE

		4		~
M		transport		GAZETTE
Sh		Department: Transport		LGKZNG16-2024-JUL
	SAUL SAUL	Province of KwaZulu-Nata	I	REGION: ALL
12.8	22076l21004R10	050355 - NONGOMA TO DURBAN		
	MELMOTH (NO D ESHOWE TOWN PASS GINGINDL PASS THROUGH TO DURBAN INT REACHING WAR	DROP OR PICK UP WILL BE MADE). PRI TURN LEFT TO TOTAL GARAGE (WHIC OVU (NO DROP OR PICK UP WILL BE N I UMVOTI PLAZA AND PASS BALLITO A O ORDINANCE ROAD, TURN LEFT INT WICK AVENUE, TURN RIGHT AND (DRI	GHT TO NONGOMA MAIN ROAD INTO R66, PROCE OCEED INTO R34 AND PASS NDUNDULU AND TUR CH IS REFRESHMENT AREA. NO DROP OR PICK UV MADE), AND PROCEED TO DOKODWENI N2 ON-RAI IND TURN INTO RIGHT INTO M4 (DROP MAY BE MA O SOLDIERS WAY (DROP OFF AT THE KINGS GATE OP CAN BE MADE AT MARKET, NO PICK-UPS. PRO CIT AT THE APPROVED TAXI RANK. OFF LOAD, LOA	N RIGHT INTO R66 AND PASS ESHOWE. FROM P WILL BE MADE). PROCEED ALONG R66 AND MP TURN RIGHT AND JOIN N2 TOLL ROAD, I.DE, NO PICKUPS), AND PROCEED ALONG M4 E), TURN RIGHT INTO LEOPOLD ROAD CEED TO ALBERT ROAD AND TURN RIGHT TO
	UMVOTI PLAZA	ED TAXI RANK IN NONGOMA FOLLOW I AND EXIT TO R102 AT THE GATEWAY I	ROUTE AS PER NO.1 ABOVE UP TO BALLITO, PRO MALL TO UMNGENI ROAD, TURN LEFT AND DROP PROCEED ALONG AS DETAILED ABOVE.	
	ENGEN GARAGE RANK AT OSBOR	ED TAXI RANK IN NONGOMA, PROCEEI E, CROSS OVER TO WARWICK AVENU RNE STREET AND RETURN ALONG RO	D TO N2 TOLL ROAD, EXITING LEFT INTO N3. PROC E, INTO ALICE ROAD (DROP WILL BE MADE AT GRI UTE NUMBER 1 ABOVE.	
12.9		050359 - NONGOMA TO NEWCASTLE		
	TO R33 ALONG CAN BE MADE C	VRYHEID. PROCEED ALONG R33 AND NLY). PROCEED ALONG R34 AND PAS	PROCEED ALONG R618 TO NGOME (DROP ONLY), BLOOD RIVIER T-JUNCTION TURN RIGHT INTO R3 S OSIZWENI AND MADADENI (NO DROP ONLY) AN RN ALONG THE FORWARD ROUTE IN REVERSE.	4 PROCEED ALONG R34 TO UTRECHT (DROP
12.10	22076l2207J5100	050360 - NONGOMA TO VRYHEID		
	FROM NONGOM	A TAXI RANK, TURN LEFT INTO R618, I D R69, PROCEED ALONG TO VRYHEID	PROCEED ALONG R618 TO NGOME (DROP CAN BE TAXI RANK. OFFLOAD, LOAD AND RETURN ALONG	E MADE ONLY), PROCEED ALONG R618 AND & FORWARD ROUTE IN REVERSE.
12.11	220761220761000	50361 - NONGOMA TO PONGOLA		
	MAGUDU ALONO	A TAXI RANK, TURN RIGHT INTO R66, 3 R66, AT THE T JUNCTION TURN LEFT LOAD, LOAD AND RETURN ALONG FO	PROCEED ALONG R66 AND PASS MAHLANGASI (D F ALONG N2 ROAD, ENTERING TOWN, AND TURN F RWARD ROUTE IN REVERSE.	ROP CAN BE MADE), AND PROCEED TO RIGHT TO THE APPROVED TAXI RANK IN
12.12	22076l22077Z100	050362 - NONGOMA TO MKHUZE		
	LEFT ALONG P2	34, AND PASS EKUTHOKOZENI (PICK MKHUZE MAIN ROAD AND TURN LEFT	AD AND PROCEED TO THE JUNCTION AND TAKE -UPS IS MADE SUBJECT TO CONDITION 5 BELOW) TO APPROVED TAXI RANK AT MKHUZE. OFFLOAI	, PROCEED ALONG P234 TO N2 AND CROSS
12.13	22076l2207XJ100	050363 - NONGOMA TO EMPANGENI		
	(NO PICK AND D MADE, NO PICK	ROP MADE), PROCEED TO MATUBATU	N ROAD AT THE JUNCTION TURN RIGHT ALONG RU JBA, AT THE N2 JUNCTION, TURN RIGHT INTO N2 / INGENI AND DROP OFF ONLY PASSENGERS AT 'B REVERSE.	AND PROCEED TO RICHARDS BAY (DROP IS
	WILL BE MADE (A TAXI RANK, TURN RIGHT ALONG R6	6 AND PASS ULUNDI (NO PICK OR DROP) AND PRONDULU (DROP ONLY), AND PROCEED ALONG R34 VARD ROUTE IN REVERSE.	
12.14	22076l11008Z100	050364 - NONGOMA TO JOHANNESBUR	RG	
	AND PASS VRYH PICK UP OR DRO PICK), TURN LEH INTO N3 SUBWA AND TURN LEFT	IEID AND CROSS OVER INTO R33; AT I PP WILL BE MADE). AT NEWCASTLE TI TI INTO R23 AND PROCEED TO STANE Y AND TURN RIGHT INTO N3. PROCEE INTO M2. PROCEED ALONG M2 AND T	AT JUNCTION, TURN RIGHT INTO R618, PROCEED BLOOD RIVIER T JUNCTION TURN RIGHT INTO R3- JRN RIGHT INTO N11. PROCEED ALONG N11 TO V DERTON, HEIDELBERG AND BALFOUR (DROP CAN ED ALONG N3 TO JOHANNESBURG, AND PASS BO' URN LEFT INTO RISSIK STREET, INTO WOLMARAI NK. OFFLOAD AND LOAD AND RETURN ALONG TH	I, AND PASS UTRECHT AND NEWCASTLE (NO OLKRUST (REFRESHMENT POINT) (NO PICK UP BE MADE, NO PICKS UPS), AND PROCEED (SBURG, VOSLORUS (NO PICK OR DROP) NS STREET, TURN RIGHT INTO WANDERERS
12.15		50365 - NONGOMA TO UMFOLOZI		
	L428 TO EZIMPIS D1819 TO KWA-I D1818 AND PRO PHANGODE AND TO R66. PROCE REVERSE.	SINI AREA (DROPPING ONLY) AND REI MINYA AREA, INTO R618, TURN RIGHT CEED TO KWAMPUNZA AREA AND RE D RETURN TO R66. PROCEED ALONG I ED ALONG R66 TO KWA-MUSI AREA AI	SHT INTO R66, PROCEED ALONG R66 AND PASS H I'URN TO R66, PROCEEDING ALONG R66 TO DENG TO NONGOMA TOWN 2 INTO R66 AND PROCEED TURN TO R66. PROCEED ALONG R66 TO ESIGANG R66 TO MFEMFENI AREA, TURN LEFT INTO P703 TC ND TO MFOLOZI APPROVED TAXI RANK AND RETU	E AREA (DROP ONLY), TURN RIGHT INTO TO KWA-GOMONDO AREA, TURN LEFT ALONG ENI AREA AND TURN RIGHT INTO D1821 TO D MATHENI AREA AND UKHUKHO AND RETURN
12.16		50366 - NONGOMA TO MAPHOPHOMA		
	LEFT INTO D185 PASS MPUMALA BACK INTO D18	5 TO EKUVUKENI AREA AND RETURN NGA AREA AND RETURN BACK INTO I 10. PROCEED ALONG D1810 AND PAS	FT INTO MAIN ROAD, INTO ESIKHALENI AREAS TUF BACK INTO D1810. PROCEED ALONG D1810 AND T D1810. PROCEED ALONG D1810 AND TURN LEFT IN S HLAMBANYATHI AREA., INTO R618 AND PASS HL N ALONG THE FORWARD ROUTE IN REVERSE.	URN RIGHT INTO D1853 TO SHELEZA AND NTO D1903 TO DABHAZI AREA AND RETURN

		transport Department: Transport Province of KwaZulu-Natal	GAZETTE LGKZNG16-2024-JUL REGION: ALL
12.17	220761220761000	50367 - NONGOMA TO BUXEDEN	
			ANWENI TURN RIGHT INTO D1801 TO ESIKHOKHWANENI, TURN RIGHT INTO ID PASS NJAMPELA AREA INTO D1810, TURN RIGHT INTO R66 INTO NONGOMA
	TO R618 AND PF	D TAXI RANK IN NONGOMA UP TO R618 PROCEED TO	DUSHWINI, TURN LEFT INTO D1857 TO DONGOTHULI AREA, AND RETURN BACK 12032 TO MTHWADLANA AREA AND RETURN BACK INTO R618 TO BUXEDEN TAXI N REVERSE.
12.18	220761220761000	50368 - NONGOMA TO USUTHU	
		ED TAXI RANK IN NONGOMA TURN LEFT INTO R66, AT I HU APPROVED TAXI RANK. OFFLOAD, LOAD AND RETU	SIGANGENI AREA TURN RIGHT TO D1821 TO PHANGODE, TURN RIGHT INTO IRN ALONG THE FORWARD ROUTE IN REVERSE.

		transport Department: Transport Province of KwaZulu-Natal		GAZETTE LGKZNG16-2024-JUL REGION: ALL
1)	Application Nun	nber: APP0177814	2)	Gazette Number: LGKZNG16-2024-JUL
3)	Applicant: K ZU ID NO. 00012160 Association: NC		4)	Applicant Address: PO BOX 1851 NONGOMA 3950
5)	Existing Licence ID NO. 81082709	e Holder: NN FAKUDE 950085	6)	Existing Licence Holder Address: PO BOX 1851 NONGOMA 3950
7)	Type of applicat	ion: NORMAL TRANSFER	8)	Operating Licence Number: LGKZN0803000841
9)	Vehicle Type: M	INIBUS	10)	1 X 15 (SEATED) + 0 (STANDING)
11)	Region: ZULULA	AND		
12.1	22076l2207SN10	050372 - NONGOMA TO HLABISA		
	FROM NONGOM	A TO HLABISA AND RETURN		
12.2	FROM AN APPR MELMOTH (NO I ESHOWE TOWN PASS GINGINDL PASS THROUGH TO DURBAN INT REACHING WAR	DROP OR PICK UP WILL BE MÅDE). PROCEED INTO O TURN LEFT TO TOTAL GARAGE (WHICH IS REFRES OVU (NO DROP OR PICK UP WILL BE MADE). AND P I UMVOTI PLAZA AND PASS BALLITO AND TURN INT O ORDINANCE ROAD, TURN LEFT INTO SOLDIERS V WICK AVENUE, TURN RIGHT AND (DROP CAN BE M.	R34 AND PASS N SHMENT AREA. N ROCEED TO DOI O RIGHT INTO M NAY (DROP OFF ADE AT MARKET	D INTO R66, PROCEED ALONG R66 AND PASS ULUNDI AND DUNDULU AND TURN RIGHT INTO R66 AND PASS ESHOWE. FROM O DROP OR PICK UP WILL BE MADE). PROCEED ALONG R66 AND YODWENI N2 ON-RAMP TURN RIGHT AND JOIN N2 TOLL ROAD, 4 (DROP MAY BE MADE, NO PICKUPS), AND PROCEED ALONG M4 AT THE KINGS GATE), TURN RIGHT INTO LEOPOLD ROAD , NO PICK-UPS. PROCEED TO ALBERT ROAD AND TURN RIGHT TO INK. OFF LOAD, LOAD AND RETURN ALONG THE FORWARD ROUTE
	UMVOTI PLAZA	ED TAXI RANK IN NONGOMA FOLLOW ROUTE AS PE AND EXIT TO R102 AT THE GATEWAY MALL TO UMN AND DROP OFF AT KING'S GATE AND PROCEED AL	IGENI ROAD, TUP	IP TO BALLITO, PROCEED ALONG N2 TOLL ROAD THROUGH RN LEFT AND DROP OFF AT THE DURBAN STATION, PROCEED TO ED ABOVE.
	ENGEN GARAGE	ED TAXI RANK IN NONGOMA, PROCEED TO N2 TOLL	ROAD (DROP W	LEFT INTO N3. PROCEED ALONG N3, EXIT TO M13. DROP-OFF AT ILL BE MADE AT GREY STREET), PROCEED TO AN APPROVED

	transport Department: Transport		GAZETTE LGKZNG16-2024-JUL
	Province of KwaZulu-Natal		REGION: ALL
1)	Application Number: APP0179242	2)	Gazette Number: LGKZNG16-2024-JUL
3)	Applicant: FB GAMEDE ID NO. 5911130708087 Association: KLIPRIVER TAXI ASSOCIATION	4)	Applicant Address: PRIVATE BAG X9905 EZAKHENI 3381
5)	Existing Licence Holder: NOT APPLICABLE ID NO. NOT APPLICABLE	6)	Existing Licence Holder Address: NOT APPLICABLE
7)	Type of application: NEW OPERATING LICENCE	8)	Operating Licence Number: LGKZN0303001312
9)	Vehicle Type: MINIBUS	10)	1 X 15 (SEATED) + 0 (STANDING)
11)	Region: UTHUKELA		
12.1	2202DH2202DH00051140 - FROM KLIPRIVER TAXI RANK TO POINTS W DOWN OF PASSENGERS EN ROUTE.	ITHIN THE PRO	DVINCE OF KWAZULU-NATAL ONLY. NO PICKING UP OR SETTING
12.2	2202DH2100BF00051106 - EZAKHENI TO LADYSMITH/EMNAMBITHI		
	P333 ROAD, TURN RIGHT INTO PIETERS ROAD, TURN LEFT TO HELPH ROAD, TURN LEFT INTO NEWCASTLE ROAD AND TURN LEFT INTO TH STREET, TURN LEFT INTO CRAWSHAW ROAD INTO LYELL STREET TI STREET TURN LEFT INTO MURCHISON STREET OFF LOAD ALONG MU TURN RIGHT INTO LYELL STREET TAXI RANK. OUTBOUND. FROM ILLING ROAD TAXI RANK, TURN RIGHT INTO ALFRED STREET, TURN LEFT INTO D287 ROAD ALONG D287 OFFLOAD AND LOAD, TUR	IOMPSON ROA JRN LEFT INTO JRCHISON ANI JRCHISON ANI	LD, ILLING ROAD LOAD AND OFF LOAD, TURN RIGHT INTO ALFRED D LYELL STREET, ALTERNATIVELY, PROCEED ALONG ALFRED D TURN LEFT INTO KING STEED AND LEFT INTO LYELL STREET AND NTO NEWCASTLE ROAD N11, TURN LEFT INTO DRIEFONTEIN ROAD,
	NB: LOAD AND OFFLOAD AT APPROVED AREAS ONLY.		
12.3	2202DH2202DH00051141 - CONDITIONS/RESTRICTIONS PASSENGERS MAY BE PICKED UP AND/OR SET DOWN ONLY AT DESI ON THE INBOUND TRIP TO DURBAN, NEWCASTLE, DUNDEE, COLENS THE MAGISTERIAL OF KLIPRIVER UNTIL REACHING THE DESTINATIO	O, GREYTOW	
	ON THE RETURN TRIP TO KKLIPRIVER, NO PASSENGERS MAY BE SE	T DOWN UNTI	REACHING THE MAGISTERIAL DISTRICT OF KLIPRIVER.
	ENTRY OR RANKING ON PRIVATE PROPERTY IS NOT PERMITTED WIT TO THE BOARD BEFORE ISSUE OPERATING LICENCE.	THOUT PERMIS	SSION OF THE LANDLORD, A COPY OF WHICH MUST BE SUPPLIED
	WITHOUT HAVING ENTERED INTO AN AGREEMENT WITH OTHER OPE ACT 22 OF 2000, THE PICKING UP OR SETTING DOWN OF PASSENGEI BE SUPPLIED TO THE BOARD.		
	AT RANKS, WHETHER ON -STREET OR OFF-STREET, ONLY THE TAXIS RANK, EXCESS VEHICLES MUST HOLD ELSEWHERE AT DESIGNATED		
	RANK PERMITS OR LETTERS OF AUTHORITY MUST BE PRODUCED IN TOWNS AND CITIES.	I RESPECT OF	ALL RANKS IN MUNICIPAL ARREARS, IN PARTICULAR MAJOR
	THE ALLOCATION OF ANY ROUTE OR PORTION OF A ROUTE IS SUBJ GOOD FAITH AND THAT SUCH ROUTE WILL BE INVALID SHOULD IT TH CONFLICT DUE TO IT HAVING BEEN APPROVED BASED ON INCORRE ERROR. IN SUCH INSTANCE THE OPERATING LICENCE MUST BE RET	RANSPIRE THA	AT THE ROUTE OR PORTION THEREOF WILL, OR HAS CAUSED
	THE VEHICLE MUST BE COVERED BY MOTOR VEHICLE INSURANCE A	S WELL AS PE	ERSONAL LIABILITY INSURANCE.

		transport Department: Transport Province of KwaZulu-Natal		GAZETTE LGKZNG16-2024-JUL REGION: ALL
1)	Application Num	ber: APP0178701	2)	Gazette Number: LGKZNG16-2024-JUL
3)	Applicant: F NW ID NO. 84061801 Association: NC	30081	4)	Applicant Address: 24 GAZZA PLACE ACACIAVALE LADYSMITH 3370
5)	Existing Licence ID NO. NOT APP	e Holder: NOT APPLICABLE LICABLE	6)	Existing Licence Holder Address: NOT APPLICABLE
7)	Type of applicat	ion: NEW OPERATING LICENCE	8)	Operating Licence Number: NOTAVAILABLE
9)	Vehicle Type: M	INIBUS	10)	1 X 10 (SEATED) + 0 (STANDING)
11)	Region: UTHUK	ELA		
12.1	HOUSE NO.24 (6) FROM HOUSE NI ONTO KANDAHA CHILD AT NO.33 RIGHT ONTO DA ONTO PROTEA IA CRESCENT TOW DAFFODIL CRES CRESCENT TOW DAFFODIL CRES CRESCENT TOW TOWARD POPPY CHILD AT NO.20 RIGHT ONTO AG KANDAHAR AVE NORTHWEST ON AT ISLAMIC EDV CHILD AT NO.20 RIGHT ONTO AG KANDAHAR AVE	R AVENUE, TURN RIGHT ONTO JANTHA STREET, TURN CALENDULA AVENUE, HEAD SOUTH ON CALENDULA AV ISY LANE PICK UP ONE CHILD AT NO.20 DAISY LANE, HE NRIVE, TURN LEFT ONTO DIANTHUS CRESCENT PICK UF (ARD DAFFODIL CRESCENT PICK UP 1 CHILD AT NO.20 L CCNT, TURN RIGHT ONTO DAFFODIL CRESCENT, PICK UF (ARD DIANTHUS CRESENT, TURN LEFT ONTO DIANTHUS HT ONTO FREESIA ROAD, TURN LEFT ONTO DIANTHUS E AVENUE, TURN LEFT ONTO COLEUS DRIVE PICK UP 1 CRESCENT, TURN RIGHT AT POPPY CRESCENT, TURN B BENGAL ROAD, HEAD WEST ON BENGAL ROAD TOWA RA ROAD PICK UP 1 CHILD AT NO.35 AGRA ROAD, HEAD NUE, TURN RIGHT ONTO DELHI ROAD, TURN RIGHT ON I NEHRU ROAD TOWARD GANDHI ROAD, TURN RIGHT ON	AJANTHA C LEFT ONTO PON CHILD TOW ON CHILD TOW ON CHILD C DIANTHUS C UP 1 CHILD J S CRESCENT NUE TOWAR CHILD AT N LEFT ONTC ARD KANDAH D NORTHWE TO NEHRU F INTO VISHNI RD RIZA AV	RESCENT, TURN RIGHT ONTO AJANTHA CRESCENT, TURN LEFT PROTEA DRIVE, TURN LEFT ONTO CALENDULA AVENUE PICK UP 1 ARD PROTEA DRIVE, TURN LEFT ONTO PROTEA DRIVE, TURN VEST ON DAISY LANE TOWARDS IRIS CRESCENT, TURN RIGHT AT NO.12 DIANTHUS CRESCENT HEAD SOUTH ON DIANTHUS RESCENT, HEAD NORTH ON DIANTHUS CRESCENT TOWARD AT NO.18 DAFFODIL CRESCENT, HEAD SOUTH ON DAFFODIL T, TURN LEFT ONTO PROTEA DRIVE, TURN RIGHT ONTO PANSY RD WILLOW DRIVE, TURN LEFT ONTO VIOLA ROAD, TURN RIGHT IO.14 COLEUS DRIVE, HEAD NORTHWEST ON COLEUS DRIVE CENTENARY ROAD, TURN LEFT ONTO KANDAHAR AVENUE, TURN ST ON AGRA ROAD TOWARD QUALITY STREET, TURN LEFT ONTO KOAD PICK UP 1 CHILD AT HOUSE NO.17 NEHRU ROAD, HEAD J ROAD, TURN LEFT ONTO SIMLA ROAD, DROP OFF 66 CHILDREN ENUE, TURN LEFT ONTO KANDAHAR AVENUE TO DROP OFF 4 SCHOOL AND DROP THEM OFF AT THEIR HOMES.

		transport Department: Transport Province of KwaZulu-Natal		GAZETTE LGKZNG16-2024-JUL REGION: ALL
1)	Application Nun	nber: APP0179392	2)	Gazette Number: LGKZNG16-2024-JUL
3)	Applicant: MR N ID NO. 67010656 Association: BE		4)	Applicant Address: P.O. BOX 397 BERGVILLE KWAZULU-NATAL
5)	Existing Licence ID NO. NOT APP	B Holder: NOT APPLICABLE	6)	3350 Existing Licence Holder Address: NOT APPLICABLE
7)	Type of applicat	ion: NEW OPERATING LICENCE	8)	Operating Licence Number: NOTAVAILABLE
9)	Vehicle Type: M	INIBUS	10)	1 X 15 (SEATED) + 0 (STANDING)
11)	Region: UTHUK	ELA		
12.1	FROM MOYENI 1	0047603 - MOYENI TO BERGVILLE FAXI RANK, STRAIGHT WITH P288, TURN RIGHT T N THE SAME ROUTE.	O KINGSWAY, TURI	N RIGHT TO TATHAM ROAD, TURN LEFT TO BERGVILLE TAXI RANK

		transport Department: Transport Province of KwaZulu-Natal		GAZETTE LGKZNG16-2024-JUL REGION: ALL
1)	Application Nun	nber: APP0179388	2)	Gazette Number: LGKZNG16-2024-JUL
3)	Applicant: IK NE ID NO. 78060750 Association: BE		4)	Applicant Address: P.O BOX 397 BERGVILLE
5)	Existing Licence ID NO. NOT APP	e Holder: NOT APPLICABLE LICABLE	6)	3350 Existing Licence Holder Address: NOT APPLICABLE
7)	Type of applicat	ion: NEW OPERATING LICENCE	8)	Operating Licence Number: NOTAVAILABLE
9)	Vehicle Type: M	INIBUS	10)	1 X 15 (SEATED) + 0 (STANDING)
11)	Region: UTHUK	ELA		
12.1	2202F72202ER00047602 - ZWELISHA- BERGVILLE FROM ZWELISHA TAXI RANK, STRAIGHT WITH P288, TURN RIGHT TO A32886 TO RESERVE B AND RETURN, JOIN D1378, TURN RIGHT TO D1379 AND JOIN P288, TURN RIGHT TO P340, TURN LEFT TO KINGSWAY, TURN RIGHT TO TATHAM, TURN LEFT TO WEST STREET, LEFT TO BERGVILLE TAXI RANK, DIRECT AND RETURN ON THE SAME ROUTE.			

		transport Department: Transport		GAZETTE LGKZNG16-2024-JUL REGION: ALL
	SAM	Province of KwaZulu-Natal		
1)	Application Nur	nber: APP0179432	2)	Gazette Number: LGKZNG16-2024-JUL
3)	Applicant: M NE ID NO. 73030855 Association: Wi		4)	Applicant Address: P.O BOX 121 WEENEN 3325
5)	Existing Licence ID NO. NOT APP	e Holder: NOT APPLICABLE PLICABLE	6)	Existing Licence Holder Address: NOT APPLICABLE
7)	Type of applicat	tion: NEW OPERATING LICENCE	8)	Operating Licence Number: NOTAVAILABLE
9)	Vehicle Type: M	IINIBUS	10)	1 X 15 (SEATED) + 0 (STANDING)
11)	Region: UTHUK	ELA		
12.1	2202DU2202C71	0052756 - WEENEN TO GREYTOWN		
	WEENEN TAXI RANK TURN RIGHT INTO VALLEY STREET, TURN LEFT INTO BOSHOFF STREET, TURN RIGHT INTO ANDRIES PRETORIUS STREET, TURN LEFT ON R74, PROCEED ON R74 TO GREYTOWN, PROCEED ALONG DURBAN STREET, TO GREYTOWN TAXI RANK: OFFLOAD, LOAD AND RETURN ALONG FORWARD ROUTE IN REVERSE			
12.2	2202DU2202C710052771 - MHLANGANO TO GREYTOWN TAXI RANK			
	TURN LEFT TO P	R74, PROCEED ON R74 TO GREYTOWN, PROCEED ALON	NG DURBAN	STREET, DIRECT AND RETURN.
12.3	2202DU2202DU0	00052758 - WEENEN TAXI RANK TO COLENSO TAXI RANK	۲.	
	PROCEED ON R	TO VALLEY STREET, TURN LEFT INTO BOSHOFF STREE 74 TO COLENSO, TURN RIGHT INTO SIR GEORGE STRE RD ROUTE IN REVERSE.	T, TURN RIG ET AND PRC	HT INTO ANDRIES PRETORIUS STREET, TURN RIGHT INTO R74, CEED TO COLENSO TAXI RANK, OFF LOAD, LOAD AND RETURN
12.4	2202DU2202DU0	00052759 - WEENEN TAXI RANK TO SAHLUMBE TAXI RAN	NK VIA TUGE	LA ESTATE.
	TURN RIGHT IN ROAD, TURN RI	TO VALLEY STREET, TURN RIGHT INTO PATTERSON STI GHT TO SAHLUMBE TAXI RANK, OFF LOAD, LOAD AND F	REET, TURN RETURN ALO	RIGHT INTO D280 NKASENI ROAD, TURN LEFT INTO D281 - TUGELA NG FORWARD ROUTE IN REVERSE.
12.5	2202DU2202DU0	00052761 - WEENEN TAXI RANK TO TUGELA – FERRY TA	XI RANK	
	TURN RIGHT IN OFF LOAD, LOA	VALLEY STREET, TURN RIGHT INTO PATTERSON STREI D AND RETURN ALONG FORWARD ROUTE IN REVERSE.	ET, TURN RI	GHT INTO D280 – NKASENI ROAD, PROCEED TO TUGELA FERRY.
12.6	2202DU2202DU0 RANK. OFF LOA		Y STREET A	ND PROCEED STRAIGHT TO THE KWA-NOBAMBA LOCATION TAXI
12.7	2202DU2202DU0	00052766 - WEENEN TAXI RANK TO MNGWENYA TAXI RA	NK	
				NTO RETIEF STREET, PROCEED OVER THE BRIDGE, OVER THE R74, , OFF LOAD, LOAD AND RETURN ALONG THE FORWARD ROUTE IN
12.8	2202DU2202DU0	00052769 - WEENEN TAXI RANK TO MHLUMAYO TAXI RA	NK	
		TO VALLEY STREET, TURN RIGHT INTO PATTERSON STI FT INTO MKHALANDODA ROAD, TURN LEFT INTO MHLU		RIGHT INTO D280, NKASENI ROAD, TURN LEFT INTO D281 TUGELA D, DIRECT AND RETURN.
12.9	INTO ANDRIES F		COLENSO A	ALLEY STREET, TURN LEFT INTO BOSHOFF STREET, TURN RIGHT AT COLENSO TURN RIGHT ON THE R103 TO LADYSMITH TURN LEFT TAXI RANK.
12.10	2202DU2202EN0	00052757 - WEENEN TAXI RANK TO ESTCOURT TAXI RAN	IK	
	STREET, TURN R103, INTO HAR	RIGHT INTO R74, PROCEED ALONG R74 TO ESTCOURT	BRANCH, TU	NTO RETIEF STREET, TURN RIGHT INTO ANDRIES PRETORIUS IRN LEFT ONTO P13, TURN LEFT ONTO R103, PROCEED ALONG INTO ESTCOURT TAXI RANK, OFF LOAD, LOAD AND RETURN

		transport Department: Transport Province of KwaZulu-Natal		GAZETTE LGKZNG16-2024-JUL REGION: ALL
1)	Application Nun	nber: APP0179399	2)	Gazette Number: LGKZNG16-2024-JUL
3)	Applicant: M SI ID NO. 93071555 Association: ZW		4)	Applicant Address: MPANDE NO2 P O BOX PMBURG 3208
5)	Existing Licence ID NO. NOT APP	e Holder: NOT APPLICABLE °LICABLE	6)	Existing Licence Holder Address: NOT APPLICABLE
7)	Type of applicat	ion: NEW OPERATING LICENCE	8)	Operating Licence Number: LGKZN0403001706
9)	Vehicle Type: M		10)	1 X 9-16 (SEATED) + 0 (STANDING)
11)	Region: UMGUN	IGUNDLOVU		
12.1	2202GM238N1W	00051170 - ZWARTKOP TAXI ASSOCIATION.		
	1.1 FROM GUBE	SHE TO RETIEF STREET TERMINAL.		
		I GUBESHE TERMINUS INTO AND ALONG P399 INTO ZM10 (M80), INTO AND ALONG BERG STREET TO THE RANK AT		R139, INTO SWEETWATERS ROAD, INTO SWARTKOP ROAD, INTO NER OF RETIEF AND BERG STREET.
	1.2 FROM RETIE	F STREET TERMINAL TO GUBESHE		
	LEFT INTO VICT		INTO MA	T STREET, LEFT INTO BOOM STREET, RIGHT INTO RETIEF STREET, YORS WALK WHICH BECOMES SWARTKOP ROAD AND INTO 9 GUBESHE TERMINUS.
12.2	22068T22068T00	051191 - HILTON COLLEGE TO PIETERMARITZBURG		
				RETURN TO N3 INTERSECTION AND RIGHT INTO N3, INTO DUNCAN NGMARKET STREET AND LEFT INTO FREEDOM SQUARE(NEW TAXI
				NTO BOSHOFF STREET, INTO CHATTERTON ROAD, INTO THE N3, D HILTON COLLEGE; AS PER THE FORWARD ROUTE IN REVERSE;
	RETURN TO HIL	TON AND PROCEED TO HILTON COLLEGE AS PER THE FO		EFT INTO N3, INTO HILTON (QUARRY SHOPPING CENTRE), OUTE IN REVERSE.
12.3	22068822068T00	051192 - ZAYEKA TO PIETERMARITZBURG		
	FROM ZAYEKA-E	BHEKIZIZWE SCHOOL (D1132), INTO AND ALONG P399 INTO VALK (M80), INTO AND ALONG BERG STREET TO THE RAN	O ZM109, I K AT THE	NTO MR139, INTO SWEETWATERS ROAD, INTO SWARTKOP ROAD, CORNER OF RETIEF AND BERG STREET
	VICTORIA ROAD		ORS WAL	EFT INTO BOOM STREET, RIGHT INTO RETIEF STREET, LEFT INTO K WHICH BECOMES SWARTKOP ROAD AND INTO SWEETWATERS ZIZWE SCHOOL (D1132).

CONTINUES ON PAGE 130 OF BOOK 2

Printed by and obtainable from the Government Printer, Bosman Street, Private Bag X85, Pretoria, 0001. Contact Centre Tel: 012-748 6200. eMail: info.egazette@gpw.gov.za Publications: Tel: (012) 748 6053, 748 6061, 748 6065



KwaZulu-Natal Province KwaZulu-Natal Provinsie

ISIFUNDAZWE SAKWAZULU-NATALI

Provincial Gazette • Provinsiale Koerant • Igazethi Yesifundazwe


(Registered at the post office as a newspaper) • (As 'n nuusblad by die poskantoor geregistreer) (Irejistiwee njengephephandaba eposihhovisi)

Vol: 18

PIETERMARITZBURG 15 AUGUST 2024 15 AUGUSTUS 2024

No: 2727

PART 2 OF 3



not be held responsible for the quality of "Hard Copies" or "Electronic Files" submitted for publication purposes



1		transport			GAZETTE
2		Department:			-
		Transport			LGKZNG16-2024-JUL
	ALGENERATE SALE	Province of KwaZulu-Natal			REGION: ALL
1)	Application Nun	nber: APP0179402		2)	Gazette Number: LGKZNG16-2024-JUL
3)	Applicant: M SIT ID NO. 93071555 Association: ZW			4)	Applicant Address: MPANDE NO2 P O BOX PMBURG 3201
5)	Existing Licence ID NO. NOT APP	e Holder: NOT APPLICABLE LICABLE		6)	Existing Licence Holder Address: NOT APPLICABLE
7)	Type of applicat	ion: NEW OPERATING LICENCE		8)	Operating Licence Number: LGKZN0403001261
9)	Vehicle Type: M	INIBUS TAXI		10)	1 X 9-16 (SEATED) + 0 (STANDING)
11)	Region: UMGUN	IGUNDLOVU			
12.1	2202GM238N1W	00051170 - ZWARTKOP TAXI ASSOCIAT	ION.		
	1.1 FROM GUBE	SHE TO RETIEF STREET TERMINAL.			
		I GUBESHE TERMINUS INTO AND ALON (M80), INTO AND ALONG BERG STREE			R139, INTO SWEETWATERS ROAD, INTO SWARTKOP ROAD, INTO INER OF RETIEF AND BERG STREET.
	1.2 FROM RETIE	F STREET TERMINAL TO GUBESHE			
	LEFT INTO VICT	DM RETIEF STREET TERMINAL INTO BE DRIA ROAD WHICH BECOMES WINSTO ROAD (M80), INTO M139, INTO ZM109,	N ROAD AND RIGHT IN	TO MA	ST STREET, LEFT INTO BOOM STREET, RIGHT INTO RETIEF STREET, AYORS WALK WHICH BECOMES SWARTKOP ROAD AND INTO D GUBESHE TERMINUS.
12.2	22068T22068T00	051191 - HILTON COLLEGE TO PIETER	MARITZBURG		
					, RETURN TO N3 INTERSECTION AND RIGHT INTO N3, INTO DUNCAN DNGMARKET STREET AND LEFT INTO FREEDOM SQUARE(NEW TAXI
	FROM CITY TER INTO HILTON (Q	MINAL (FREEDOM SQUARE), RIGHT IN UARRY SHOPPING CENTRE), RETURN	TO CHURCH STREET, I TO HILTON AND PROC	LEFT I EED T	NTO BOSHOFF STREET, INTO CHATTERTON ROAD, INTO THE N3, O HILTON COLLEGE; AS PER THE FORWARD ROUTE IN REVERSE;
12.3	RETURN TO HIL	MINAL (FREEDOM SQUARE), RIGHT IN TON AND PROCEED TO HILTON COLLE 051192 - ZAYEKA TO PIETERMARITZBU	GE AS PER THE FORW	AND L 'ARD F	.EFT INTO N3, INTO HILTON (QUARRY SHOPPING CENTRE), ROUTE IN REVERSE.
12.5				M100	INTO MR139, INTO SWEETWATERS ROAD, INTO SWARTKOP ROAD,
	INTO MAYORS V	ALK (M80), INTO AND ALONG BERG ST	REET TO THE RANK A	T THE	CORNER OF RETIEF AND BERG STREET EFT INTO BOOM STREET, RIGHT INTO RETIEF STREET, LEFT INTO
	VICTORIA ROAD		D RIGHT INTO MAYOR	S WAL	K WHICH BECOMES SWARTKOP ROAD AND INTO SWEETWATERS
12.4	22068T22068T00	051193 - 4.1 FROM BHOBHONOMA (D11	30) TO PIETERMARITZ	BURG	H, RETIEF STREET TERMINAL.
	INBOUND: FROM MAYORS WALK	1 BHOBHONOMA, INTO AND ALONG P39 (M80), INTO AND ALONG BERG STREE	99 INTO ZM109, INTO M T TO THE RANK AT THI	R139, E COR	INTO SWEETWATERS ROAD, INTO SWARTKOP ROAD, INTO INER OF RETIEF AND BERG STREET.
	4.2 FROM RETIE	F STREET TERMINAL TO BHOBHONOM	A (D1130).		
	LEFT INTO VICTO SWEETWATERS	ORIA ROAD WHICH BECOMES WINSTO ROAD (M80), INTO M139, INTO ZM109,	N ROAD AND RIGHT IN INTO P399 AND PROCE	TO MA	ST STREET, LEFT INTO BOOM STREET, RIGHT INTO RETIEF STREET, AYORS WALK WHICH BECOMES SWARTKOP ROAD AND INTO D BHOBHONOMA.
12.5		0051194 - 5.1 FROM EZIBONIVINI TO RE			
	WALK (M80), IN	O AND ALONG BERG STREET TO THE	RANK AT THE CORNER		TO SWEETWATERS ROAD, INTO SWARTKOP ROAD, INTO MAYORS RETIEF AND BERG STREET.
		F STREET TERMINAL TO EZIBONIVINI (,		
	LEFT INTO VICT		N ROAD AND RIGHT IN	TO MA	ST STREET, LEFT INTO BOOM STREET, RIGHT INTO RETIEF STREET, AYORS WALK WHICH BECOMES SWARTKOP ROAD AND INTO D EZIBONIVINI.
12.6	22068T22068T00	051197 - 6.1. FROM MBUTSHANA (A368	3) TO HILTON HOTEL.		
	INBOUND: FROM	I MBUTSHANA, INTO P139 AND PROCE	D TO HILTON HOTEL D	IRECT	
	6.2. FROM HILTO	ON HOTEL TO MBUTSHANA (A3683).			
		OM HILTON HOTEL, INTO P 139 AND PR			
12.7		0051200 - 7.1. FROM GUBESHE TERMIN			
					AREL ORHTMANN ROAD, INTO DISTRICT ROAD, INTO WILSON STREET AND PROCEED TO SOMME STREET RANK.
	7.2. FROM SOMM	IE STREET RANK TO GUBESHE.			
		OM SOMME STREET RANK, INTO MAIN AD, INTO P367 INTO M139 AND PROCEE			EDERBURGH, INTO WILSON ROAD, DISTRICT ROAD, INTO CAREL



transport Department: Transport Province of KwaZulu-Natal GAZETTE

LGKZNG16-2024-JUL

REGION: ALL

12.8 22068T238N1W00051202 - MBUTSHANA TO RETIEF STREET (PIETERMARITZBURG)

FROM MBUTSHANA, INTO AND ALONG P399 INTO ZM109, INTO MR139, INTO SWEETWATERS ROAD, INTO SWARTKOP ROAD, INTO MAYORS WALK (M80), INTO AND ALONG BERG STREET TO THE RANK AT THE CORNER OF RETIEF AND BERG STREET.

OUTBOUND FROM RETIEF STREET TERMINAL INTO BERG STREET, LEFT INTO EAST STREET, LEFT INTO BOOM STREET, RIGHT INTO RETIEF STREET, LEFT INTO VICTORIA ROAD WHICH BECOMES WINSTON ROAD AND RIGHT INTO MAYORS WALK WHICH BECOMES SWARTKOP ROAD AND INTO SWEETWATERS ROAD (M80), INTO M139, INTO ZM109, INTO P399 AND PROCEED TO MBUTSHANA.

		transport Department: Transport Province of KwaZulu-Natal		GAZETTE LGKZNG16-2024-JUL REGION: ALL
1)	Application Nun	nber: APP0178718	2)	Gazette Number: LGKZNG16-2024-JUL
3)	Applicant: TC M ID NO. 79081610 Association: NC	021081	4)	Applicant Address: 18681 OKHALWENI SWEETWATERS 3201
5)	Existing Licence ID NO. NOT APF	e Holder: NOT APPLICABLE °LICABLE	6)	Existing Licence Holder Address: NOT APPLICABLE
7)	Type of applicat	tion: NEW OPERATING LICENCE	8)	Operating Licence Number: NOTAVAILABLE
9) 11)	Vehicle Type: M Region: UMGUN		10)	1 X 15 (SEATED) + 0 (STANDING)
12.1	18698 MKHWAN, I LEAVE HOME A MHLOLOMBANE OFF NEXT TO TI BASANDA NEXT THEN TURN RIG ZWARTKOP RO/ BRIGDE I TURN STREET, COMM AND THEN LEFT STREET ON MY	ROAD THEN JUST ON THE RIGHT HAND SIDE ON ROAD, I TURN NEXT TO SYANDA HIGH SCHOOL TH E COMMUNT HALL TO JOIN D1135 ZAYEKA ROA TO BHEKIZIZWE PRIMARY SCHOOL. FROM THERE IHT AND GO UP THE ROAD AND TURN LEFT TO JOI D. I GO DOWN STRAIGHT AND PASS UBI, LINPARK TO THE LEFT SIDE BY THE ROBBORT GO AND JOIN ERCIAL STREET AND BOSHOFF STREET UNTIL I RI JOINING GREYLING STREET TO DROP OFF LEARI LEFT SIDE THERE IS A ROBOT (BOOM AND RETIEF	ERS AT 6 O'CLOCK THE SAME ROAD I O PICK UP ZIYAND D, I GO UP THE RC I COME BACK USI N SWEETWATER F K, SHL GARAGE, BC V VICTORIA STREE EACH THE CORNEI VERS AT ALLSTON F STREET) I TURN I	IN THE MORNING PICK UP PHILASANDE ANDALWANDE AT ALSO PICK UP ZOMA, AYABONGA AND LUBANZI AT THE EOF A, NTANDOYENKOSI AND ASIMBONGE, I GO STRAIGHT AND TURN JAD AND PASS THE BRIGDE, NEXT TO THE BRIGDE I PICK UP NG SAME ROAD TO COME AND JOIN MAIN ROAD (IMBUBU ROAD) I JOAD AND PASS BY SWEETWATER TAXI RANK AND GO DOWN TO DTANIC GARDEN AND MAYORS WALK SPARE JUST AFTER THE ET, I GO DOWN THE ROAD PASSING WEST STREET, CHAPEL R OF THE VICTORIA AND RETIEF STREET, I THEN TURN RIGHT PRIMARY SCHOOL. I TURN AND GO UP TO GO BACK TO RETIEF LEFT TO GO AND DROP OFF AT BERG STREET PRIMARY SCHOOL OUTE GOING BACK HOME TO THEIR RESPECTIVE HOMES.

		transport Department: Transport Province of KwaZulu-Natal		GAZETTE LGKZNG16-2024-JUL REGION: ALL
1)	Application Num	iber: APP0178972	2)	Gazette Number: LGKZNG16-2024-JUL
3)	Applicant: PL No ID NO. 78011555 Association: NC	53088	4)	Applicant Address: ZC6 XULU ROAD ASHDOWN PLESSISLEAR 3200
5)	Existing Licence ID NO. NOT APP	e Holder: NOT APPLICABLE LICABLE	6)	Existing Licence Holder Address: NOT APPLICABLE
7)	Type of applicat	ion: NEW OPERATING LICENCE	8)	Operating Licence Number: NOTAVAILABLE
9)	Vehicle Type: M	INIBUS	10)	1 X 15 (SEATED) + 0 (STANDING)
11)	Region: UMGUN	IGUNDLOVU		
12.1	HOUSE NO.ZC6 FROM 06H15 I LE PICK UP 1 SCHC UP 3 SCHOLARS UNTIL I REACH 1 THEN TURN RIG MPUMALANGA P THAT ROAD UNT ROAD UNTIL I R ASHDOWN WHIG UP 2 SCHOLARS TURN LEFT ING THAT T-JUNCTIC THE GATE, THEN DRIVE STRAIGH ANOTHER INTEF LEMBEDE ROAD SCHOLARS BY 0	LAR AT THE GATE, I THEN DRIVE STRAIGHT UNTIL I AT THE GATE THEN DRIVE TOWARDS THE END OF THE BRIDGE WHICH TAKES ME TO ANOTHER SECTIC IOAD TO THE NEXT ROAD, WHICH IS JEQE ROAD, I PIC IOAD TO PICK UP 2 SCHOLARS AT THE GATE, I THEN IL I REACH THE SAME BRIDGE WHICH I CAME IN WI SACH THE INTERSECTION, ON THAT INTERSECTION IN IS GRACELAND, I THEN DRIVE DOWN TAU ROAD I AT THE GATE, I THEN TURN RIGHT, THE NEXT ROAD ID ABULAMANZL ROAD, I DRIVE DOWN TAU ROAD I NI TURN LEFT TO TAU ROAD, I DRIVE STRAIGHT OI VI TURN AT A CIRCLE BACK TO THE SAME ROAD I CA T UNTIL I REACH THE INTERSECTION, CROSS TO B7 SECTION THEN TURN LEFT TO DRIVE TO THE SAME ROAD AND DRIVE	FE FROM MY HO REACH THE ENE GCALEKA ROAD DN OF ASHDOWN K UP 1 SCHOLAF N TURN LEFT TO TH, THEN TURN I , TURN LEFT TO UNTIL I REACH TA N TAU ROAD UNT ME WITH WHICH DRIVE THEN TU UNTIL I REACH. AD, I HAVE REAC	USE I DRIVE TO THE NEXT ROAD WHICH IS MAZIBUKO ROAD TO O OF THE ROAD THEN TURN RIGHT TO GCALEKA ROAD TO PICK I TURN LEFT TO NDABA ROAD, I DRIVE DOWN TO NDABA ROAD WHICH IS NYULUKA, FROM THAT BRIDGE I TURN LEFT, DRIVE R AT THE GATE FROM JEQE ROAD, THEN TURN RIGHT TO THE NEXT ROAD WHICH IS MSMBITHI ROAD, THEN DRIVE DOWN RIGHT TO MOFOLO ROAD, I THEN DRIVE STRAIGHT ON MOLOFO TAU ROAD WHICH TAKES ME TO ANOTHER SECTION OF BLUE CONTAINER WHICH IS GRACELAND TUCK SHOP TO PICK DRIVE UP THAT ROAD UNTIL I REACH THE INTERSECTION, THE HE T-JUNCTION TO PICK UP 2 SCHOLARS AT THE GATE, FROM TIL I REACH JABULANI TUCK SHOP TO PICK UP 3 SCHOLARS AT IS TAU ROAD, I TURN LEFT TO THE NEXT ROAD WHICH IS B3, INN LEFT TO MOFOLO ROAD, DRIVE STRAIGHT UNTIL I REACH ANOTHER INTERSECTION, CROSS DRIVE THEN TURN RIGHT TO CHED ASHDOWN PUBLIC PRIMARY SCHOOL AND OFF LOAD L GATE, I USE THE SAME ROUTE TO DROP THEM OFF IN THEIR

	transport Department: Transport Province of KwaZulu-Natal		GAZETTE LGKZNG16-2024-JUL REGION: ALL
1)	Application Number: APP0178976	2)	Gazette Number: LGKZNG16-2024-JUL
3)	Applicant: NB NDLOVU ID NO. 8109280759086 Association: NOT AVAILABLE	4)	Applicant Address: P O BOX 39 HOPEWELL 3760
5)	Existing Licence Holder: NOT APPLICABLE ID NO. NOT APPLICABLE	6)	Existing Licence Holder Address: NOT APPLICABLE
7)	Type of application: NEW OPERATING LICENCE	8)	Operating Licence Number: NOTAVAILABLE
9)	Vehicle Type: MINIBUS	10)	1 X 15 (SEATED) + 0 (STANDING)
11)	Region: UMGUNGUNDLOVU		
12.1	KZPRERC2984259 - SCHOLARS AND THEIR PERSONAL EFFECTS: HOUSE NO. 185 HOPEWELL TO PIETERMARITZ TRUST ACADEMY FROM HOUSE NO. 185 HOPEWELL OF 6:00AM, I START THE JOURNE TO MKHIZES HOUSE NO. 191 AND FETCH THREE CHILDREN, I GO BA DOORS, I GO TO SHOBANE'S HOUSE NO.4 AND FETCH THREE CHIL UNTIL I REACH R56 ROOD AND TURN RIGHT, GO STRAIGHT WITH R ROAD AND TURN RIGHT TO PRINCE ALFRED ROAD, GO STRAIGHT T PREMISES OF NEWTON SECONDARY SCHOOL WHERE I DROP THRE PIETERMARITZ TRUST ACADEMY PREMISES AND DROP THREE CHIL USE THE SAME ROUTE IN THE AFTERNOON.	CK TO THE CAR DREN, I THEN GO 56 TO ALEXANDA THEN TURN RIGH EE CHILDREN, T	THEN CARRY ON, SKIP 9 HOUSES, PARK ASIDE AND LOCK THE D STRAIGHT UNTIL I REACH P624, TAKE RIGHT AND GO STRAIGHT RA ROAD POLICE STATION, TURN LEFT TO CHIEF ALBERT LUTHULI IT WITH ECHO ROAD, FROM ECHO ROAD THEN GO INSIDE THE URN FROM ECHO ROAD TO JABU NDLOVU STREET GO INSIDE THE

	transport Department: Transport Province of KwaZulu-Natal		GAZETTE LGKZNG16-2024-JUL REGION: ALL	
1)	Application Number: APP0178898	2)	Gazette Number: LGKZNG16-2024-JUL	
3)	Applicant: HA NGOBESE ID NO. 7104130431086 Association: SWAYIMANA TAXI ASSOCIATION	4)	Applicant Address: P.O. BOX 677 WARTBURG 3233	
5)	Existing Licence Holder: NOT APPLICABLE ID NO. NOT APPLICABLE	6)	Existing Licence Holder Address: NOT APPLICABLE	
7)	Type of application: NEW OPERATING LICENCE	8)	Operating Licence Number: LKNKZN016594	
9)	Vehicle Type: MINIBUS TAXI	10)	1 X 9-16 (SEATED) + 0 (STANDING)	
11)	Region: UMGUNGUNDLOVU			
12.1	2202L32100H310049474 - SWAYIMANE TO PIETERMARITZBURG.			
	OUTBOUND ROUTE: FROM APPROVED TAXI RANK AT SWAYIMANE INTO P423, LEFT INTO R614, LEFT INTO R33 INTO GREYTOWN RD, INTO CHURCH STREET, TURN RIGHT INTO RETIEF ST, RIGHT INTO BERG ST TO CHURCH ST RANK NO.5.			
	INBOUND ROUTE: FROM CHURCH ST RANK NO 5 INTO EAST ST, INT APPROVED TAXI RANK AT SWAYIMANE.	O CHURCH ST, I	NTO GREYTOWN RD, INTO R33 RIGHT INTO R614 INTO P423 TO	

	transport Department: Transport Province of KwaZulu-Natal		GAZETTE LGKZNG16-2024-JUL REGION: ALL	
1)	Application Number: APP0179282	2)	Gazette Number: LGKZNG16-2024-JUL	
3)	Applicant: AA ZONDI ID NO. 8907190442085 Association: IMBALI UNIT 1&2 TAXI ASSOCIATION	4)	Applicant Address: 07 KARA LANDMAN ROAD GRANGE PIETERMARITZBURG 3201	
5)	Existing Licence Holder: ZONDI DS ID NO. 7402026615089	6)	Existing Licence Holder Address: 7 KARREL LANDMAN RD GRANG PMB 3200	
7)	Type of application: DECEASED TRANSFER AND NEW OPERATIN	IG 8)	Operating Licence Number: LGKZN0403001272	
9)	Vehicle Type: MINIBUS TAXI	10)	1 X 9-16 (SEATED) + 0 (STANDING)	
11)	Region: UMGUNGUNDLOVU			
12.1	22069J22069J00051757 - IMBALI 1&2 (VIA HLOKOHLOKO ROAD) TO SLAT	TER STREET	T PMB	
	FROM MATHUNGA, HLOKOHLOKO, SIGWACA, HLAKANYATHINKWAZI, N MBHELEMBHELE, NOGWAJA, MPUNZI, NXALA, WILLOFONTEIN, F.J.SITH (LANGALIBALIBALELE), RETIEF, PIETERMARITZ, SLATTER			
		OUTBOUND: FROM PIETERMARITZ, PINE, MOSES MABHIDA (EDENDALE), SUTHERLAND, F.J.SITHOLE, WILLOFONTEIN, NXALA, MPUNZI, NOGWAJA, MBHELEBHELE, SINKWAZI, MPALA, NKWAZIKHOMBE, THENDELE, NQOMFI, NTIYANE, NTENGU, NKWAZI, HLALANYATHI, SIGWACA, HLOKOHLOKO, MATHUNGA		
	ALTERNATIVE ROUTE MATHUNGA, HLOKOHLOKO, SIGWACA, HLAKANYATHINKWAZI, NTENGU, NTIYANE, NQOMFI, THENDELEKHOMBE, NKWAZI, MPALA, SINKWAZI, MBHELEMBHELE, NOGWAJAMPUNZI, NXALA, NKONKA, WILLOWFONTEIN, F.J.SITHOLE, SUTHERLAND, MOSES MABHIDA(EDENDALE), LONG MARKET (LANGALIBALELE), RETIEF, PIETERMARITZ, SLATTER			
	INBOUND OUTBOUND : PIETERMARITZ, PINE, MOSES MABHIDA(EDENDALE) SUTHERLAND, F.J.SITHOLE, WILLOWFONTEIN, NKONKA, NXALA, MPUNZI, NOGWAJA, MBHELEMBHELE, SINKWAZI, MPALA, NKWAZI, KHOMBE, THENDELE NQOMFI, NTIYANE, NTENGU, NKAZI, HLALANYATHI, SIGWACA, HLOKOHLOKO, MATHUNGA			
	FROM C19, C9, CALUZA, MR7, MOSES MABHIDA (EDENDALE), LANGALIE	BALELE (LON	IGMARKET STREET), BOSHOFF STREET	
	OUTBOUND: PIETERMARITZ STREET, PINE STREET, EDENDALE, MR7, C	CALUZA, C9,	C19	
	ALTERNATIVE ROUTE FROM C19, C9, CALUZA, MR7, MOSES MABHIDA (EDENDALE), LANGALIBALELE (LONGMARKET STREET), RETIEF STREET, CHURCH STREET C19, C9, CALUZA, MR7, MOSES MABHIDA (EDENDALE), LANGALIBALELE (LONGMARKET STREET), RETIEF STREET, PIETERMARITZ STREET, BOURKE STREET, CHURCH STREET C19, C9, CALUZA, MR7, MOSES MABHIDA (EDENDALE), LANGALIBALELE (LONGMARKET STREET), RETIEF STREET, PIETERMARITZ STREET, SYMONS, CHURCH STREET, BOSHOFF STREET			
	OUTBOUND: PIETERMARITZ STREET, WEST STREET BUS / TAXI STATIO CALUZA, C9, C19, PIETERMARITZ STREET, WEST STREET BUS / TAXI ST		REET, JABU NDLOVU STREET, MOSES MABHIDA (EDENDALE), MR7,	

	transport Department: Transport Province of KwaZulu-Natal		GAZETTE LGKZNG16-2024-JUL REGION: ALL
1)	Application Number: APP0179285	2)	Gazette Number: LGKZNG16-2024-JUL
3)	Applicant: TL ZIQUBU ID NO. 9112095504084 Association: KWAGCINA TABLE MOUNTAIN TAXI ASSOCIATION	4)	Applicant Address: P O BOX 27400 CUMBERWOOD 3235
5)	Existing Licence Holder: BM ZIQUBU ID NO. 6105025275083	6)	Existing Licence Holder Address: P.O.BOX 27400 CUMBERWOOD KWA-ZULU NATAL 3235
7)	Type of application: NORMAL TRANSFER	8)	Operating Licence Number: LGKZN0403000418
9)	Vehicle Type: MINIBUS	10)	1 X 15 (SEATED) + 0 (STANDING)
11)	Region: UMGUNGUNDLOVU		
12.1	22068T22068T00055658 - KWAGCINA TO PIETERMARITZBURG. 1.FROM APPROVED TAXI RANK AT KWAGCINA WE PICK AND, DROP, FROM MAQONGQO STORE TURN RIGHT VIA NONZILA AND MPISEMHLOPHE TO RETURN TO MAQONGQO STORE, PICK AND DROP GO STRAIGHT TO WARTBURG CROSS, TURN LEFT PICK AND DROP TILL L. C. M. FACTORY, EASTWOOD DROP. TURN RIGHT ON MANNING AVE ROAD GO STRAIGHT PICK AND DROP TURN LEFT TO ORTMAN ROAD (M20) PICK AND DROP, CROSS FREE WAY, TURN RIGHT TO ECHO ROAD PICK AND DROP JOIN EAST STREET ON THE CIRCLE STRAIGHT, TURN LEFT TO LOOP STREET, TURN RIGHT TO RETIEF STREET ON THE CROSS BOSHOP STREET TO MARKET SQUARE TURN RIGHT TO OTTO STREET AND TURN LEFT TO PIETERMARITZ STREET CROSS COMMERCIAL STREET, CHAPEL AND TURN RIGHT BY WEST STREET, RETURN BY BERG STREET PICK AND DROP CROSS CHAPEL, COMMERCIAL, BOSHOP STREET, RETIEF STREET PICK AND DROP CROSS EAST STREET STRAIGHT TO RANK NO.5 AND RETURN.		

		transport Department: Transport Province of KwaZulu-Natal		GAZETTE LGKZNG16-2024-JUL REGION: ALL	
1)	Application Nur	nber: APP0179309	2)	Gazette Number: LGKZNG16-2024-JUL	
3)	Applicant: DM M ID NO. 54011003 Association: SV	INCUBE 362081 VAYIMANA TAXI ASSOCIATION	4)	Applicant Address: 10624 SWAYIMANA WARTBURG 3233	
5)	Existing Licenc ID NO. 5504025	e Holder: FR MNCUBE 710084	6)	Existing Licence Holder Address: P O BOX 696 WARTBURG 3233	
7)	Type of applica	tion: RENEWAL AND DECEASED TRANSFER	8)	Operating Licence Number: LGKZN0403001156	
9)	Vehicle Type: N	IINIBUS	10)	1 X 13 (SEATED) + 0 (STANDING)	
11)	Region: UMGUN	NGUNDLOVU			
12.1	2100M92100H31	0049479 - WARTBURG TO PIETERMARITZBURG			
	CHURCH ST, LE TO CHURCH ST	FT INTO MARKET ST RANK DROP OFF AT MARKET RAN	K. LEFT INTC	FT INTO R614, LEFT INTO R33 INTO OLD GREYTOWN RD, INTO LONG MARKET ST, LEFT INTO RETIEF ST, RIGHT INTO BERG ST RANK NO 5 INTO EAST ST, INTO CHURCH ST, INTO GREYTOWN RD,	
12.2	2100M921004R1	0049475 - SWAYIMANE TO DURBAN VIA HAMMERSDALE	AND PINETO	DWN.	
	OUTBOUND FROM: APPROVED TAXI RANK AT SWAYIMANE, LEFT INTO P423 LEFT INTO NAGEL DAM RD (MR1-3), RIGHT INTO R 103 INTO KELLY RD TO APPROVED TAXI RANK AT HAMMERSDALE DROP OFF PASSENGERS. NO PICKING UP AT HAMMERSDALE. RETURN TO R 103 RIGHT ONTO N3, LEFT AT M13 TAKE PINETOWN / WESTMEAD OFF RAMP, LEFT INTO LOD MAIN RD, RIGHT INTO MOODIE ST, RIGHT INTO N1LL ST, LEFT INTO LINK RD TO APPROVED TAXI RANK AT PINETOWN. DROP OFF ONLY NO PICKING UP AT PINETOWN. INTO CHAPEL ST, RIGHT INTO CROMPTON ST, LEFT INTO M13, INTO N3, LEFT INTO M4, RIGHT INTO MARKET RD, RIGHT INTO UNIVERSITY AVE, RIGHT INTO LANCERS RD TO APPROVED RANK IN DURBAN, LANCERS RD RANK. INBOUND FROM: LANCERS RD RANK DURBAN, LEFT INTO WARWICK AVE, LEFT ONTO N3 NORTHBOUND, TAKE CATO RIDGE OFF RAMP, RIGHT INTO R				
	103, LEFT INTO NAGEL DAM RD, RIGHT INTO P423 TO APPROVED TAXI RANK IN SWAYIMANE. DROP OFF ON ROADS D1017, D457, D 1019 AND D1013 IN SWAYIMANE PERMITTED.				
	ALTERNATIVE INBOUND ROUTE:				
		S RD RANK DURBAN, LEFT INTO WARWICK AVE INTO N3 0 R614 RIGHT INTO WINDYHILL RD LEFT INTO D599 TO A		ND, TAKE OFF RAMP AT GREYTOWN RD PIETERMARITZBURG INTO AXI RANK AT SWAYIMANE.	
12.3	2100M921006S1	0049477 - WARTBURG TO GREYTOWN.			
		DM: APPROVED TAXI RANK IN WARTBURG INTO MILL RI 3, RIGHT ONTO SERGEANT ST, TO APPROVED TAXI RAM		D R614, RIGHT INTO NOODSBURG RD, LEFT INTO KHAMANZI RD, DWN.	
	R614, INTO MILL	RD TO APPROVED TAXI RANK IN WARTBURG.	NT ST INTO F	3 33 INTO KHAMANZI RD, INTO NOODSBURG RD, INTO D681, INTO	
12.4	2202L32100H310	0049474 - SWAYIMANE TO PIETERMARITZBURG.			
		UTE: FROM APPROVED TAXI RANK AT SWAYIMANE INTI RIGHT INTO RETIEF ST, RIGHT INTO BERG ST TO CHUI		INTO R614, LEFT INTO R33 INTO GREYTOWN RD, INTO CHURCH (NO.5.	
	APPROVED TAX	I RANK AT SWAYIMANE.	CHURCH ST,	NTO GREYTOWN RD, INTO R33 RIGHT INTO R614 INTO P423 TO	
12.5	2100M92100H31	0049478 - WARTBURG TO NEW HANOVER			
		UTE: FROM APPROVED TAXI RANK AT WARTBURG INTO VVED TAXI RANK AT NEW HANOVER.) MILL RD, LE	FT INTO R 614, RIGHT INTO SCHROEDER'S RD, LEFT INTO R 33	
	RANK AT WART	BURG.	O R 33 INTO	SCHROEDER RD INTO R 614, INTO MILL RD TO APPROVED TAXI	
12.6	2100M92100H31	0049476 - WARTBURG TO DALTON.			
	FROM APPROV	ED TAXI RANK IN WARTBURG INTO MILL RD, RIGHT INTO II RANK AT DALTON.	O R 614, LEFT	INTO D681 INTO NOODSBURG RD LEFT INTO DALTON TO	
	INBOUND ROUT	E.			

1		transport		GAZETTE
Q		Department:		LGKZNG16-2024-JUL
- 4		Transport		REGION: ALL
	SAME SAME	Province of KwaZulu-Natal		healon. All
1)	Application Nur	nber: APP0179354	2)	Gazette Number: LGKZNG16-2024-JUL
3)	Applicant: WH N ID NO. 62052407		4)	Applicant Address: P O BOX 595
	Association: UN	ITED TAXI ASSOCIATION		WARTBURG
5)	Existing Licence ID NO. NOT APP	e Holder: NOT APPLICABLE PLICABLE	6)	3233 Existing Licence Holder Address: NOT APPLICABLE
7)	Type of applicat	tion: NEW OPERATING LICENCE	8)	Operating Licence Number: NOTAVAILABLE
9)	Vehicle Type: M	IINIBUS	10)	1 X 15 (SEATED) + 0 (STANDING)
11)	Region: UMGUN	IGUNDLOVU		
12.1	2202C721006S0	0047473 - CHARTER SERVICE		
	FROM UNITED T	AXI RANK TO POINT WITHIN THE PROVINCE OF KZN ON	LY. NO PICH	KING UP OR SETTING DOWN OF PASSENGERS EN ROUTE.
12.2	2202C72100GG1	0047470 - CONDITIONS/RESTRICTIONS		
	1.PASSENGERS	MAY BE PICKED UP AND/OR SET DOWN ONLY AT DESIG	GNATED TAX	(I RANK OR TAXI STOP, WHICH SHALL EXCLUDE BUS STOPS.
		NKING ON PRIVATE PROPERTY IS NOT PERMITTED WIT BEFORE ISSUE OPERATING LICENSE.	HOUT PERM	IISSION OF THE LANDLORD, A COPY OF WHICH MUST BE SUPPLIED
	3.WITHOUT HAV ACT 22 OF 2000 BE SUPPLIED TO	, THE PICKING UP OR SETTING DOWN OF PASSENGERS	RATORS ON ON SUCH F	A COMMON ROUTE, AS CONTEMPLATED BY SECTION 88 (2) (B) OF OUTE IS NOT PERMITTED. A COPY OF SUCH AGREEMENT MUST
	4.AT RANKS, WH THE RANK, EXC	HETHER ON -STREET OR OFF-STREET, ONLY THE TAXIS ESS VEHICLES MUST HOLD ELSEWHERE AT DESIGNATE	THAT CAN	BE ACCOMMODATED IN THE DEMARCATED AREA MAY OCCUPY
	5.RANK PERMIT TOWNS AND CIT		RESPECT C	F ALL RANKS IN MUNICIPAL ARREARS, IN PARTICULAR MAJOR
	GOOD FAITH AN CONFLICT DUE	ID THAT SUCH ROUTE WILL BE INVALID SHOULD IT TRAI	NSPIRE THA	CONDITION THAT IT HAS BEEN APPROVED AND ALLOCATED IN IT THE ROUTE OR PORTION THEREOF WILL, OR HAS CAUSED INFORMATION SUPPLIED TO THE BOARD OR AS A RESULT OF AN E BOARD FOR CORRECTION.
	7.THE VEHICLE	MUST BE COVERED BY MOTOR VEHICLE INSURANCE AS	S WELL AS F	PERSONAL LIABILITY INSURANCE.
12.3	2202KR2100H31	0047455 - CLAN SYNDICATE - PIETERMARITZBURG		
	UNNAMED ROA	: CLAN SYNDICATE (KPX0049)TO (DESTINATION): QUEEN D, D239, P9, MR6, BHAMBAHTA (GREYTOWN), D73 CHUR	I STREET TA CH, OLD MA	XI TERMINAL (KPX0030)ROUTE: UNNAMED ROAD, P56, P9, RKET, LANGALIBALELE, (LONGMARKET), MSUKWANA (EAST),
	CALCUTA. OUTBOUND FRO CHURCH, BHAM	DM (ORIGIN): QUEEN STREET TAXI TERMINAL (KP0030) T IBATHA (GREYTOWN), D73MR6, P9, D239, UNNAMED ROA	TO (DESTINA AD, P9, P526	NTON): CLAN SYNDICATE - P526 (KPX0049)ROUTE: CHUTNEY, , UNNAMED ROAD.
12.4	2202KR2202L300	0047461 - CRAMMOND / CLARIDGE		
	(GREYTOWN) C TERMINAL (KPX	HURCH, OLD MARKET, LANGALIBALELE, (LONGMARKET) 0030) TO CRAMMOND - P9 /P526 (KPX0083) ROUTE: CHT) MSUKWAN	RMINAL (KPX0030)ROUTE P9, OTTOS BLUFF, BHAMBATHA, A (EAST), CACUTTA OUTBOUND FROM QUEEN STREET TAXI CH, BHAMBATHA (GREYTOWN), P9
12.5	2202KR2202L300	0047462 - 3.CRAMMOND / CLARIDGE INBOUND		
	(KPX0030)ROUT (EAST),CALCUT	MPOLWENI - MATSHALINI (KP0091)TO (DESTINATION(): (E:A2477,2476,2475,D708,D73,MR6,BHAMBATHA (GREYTC TA.OUTBOUND:FROM (ORIGIN): QUEEN STREET TAXI TE E:CHUTNEY,CHURCH,BHAMBATHA (GREYTOWN),MR6,D	OWN),CHUR(RMINAL (KF	CH,OLD MARKET,(LANGALIBALELE),(LONGMARKET,MSUKWANA X0091)TO(DESTINATION) MPOLWENI - MATHALININ

	transport Department: Transport Province of KwaZulu-Natal		GAZETTE LGKZNG16-2024-JUL REGION: ALL	
1)	Application Number: APP0179372	2)	Gazette Number: LGKZNG16-2024-JUL	
3)	Applicant: BM ZONDI ID NO. 6004035497086 Association: CALUZA MBAMBO TAXI ASSOCIATION	4)	Applicant Address: MPUMUZA WARD1 PIETERMARITZBURG 3201	
5)	Existing Licence Holder: NOT APPLICABLE ID NO. NOT APPLICABLE	6)	Existing Licence Holder Address: NOT APPLICABLE	
7)	Type of application: NEW OPERATING LICENCE	8)	Operating Licence Number: NOTAVAILABLE	
9)	Vehicle Type: MINIBUS	10)	1 X 12 (SEATED) + 0 (STANDING)	
11)	Region: UMGUNGUNDLOVU			
12.1	22068C2100H300049328 - MPUMUZA TO PIETERMARITZBURG			
	FROM LADUMA TERMINUS ON DISTRICT ROAD D1131 INTO CALUZA ROAD, LEFT INTO ROAD MR & INTO EDENDALE ROAD, RIGHT INTO LONGMARKET STREET, LEFT INTO RETIEF STREET RIGHT INTO PIETERMARITZ STREET TO SELGRO TERMINUS AT CORNER PIETERMARITZ STREET AND BOSHOFF STREET.			
	FROM SELGRO TERMINUS INTO PIETERMARITZ STREET LEFT TO TER INTO LOOP STREET LEFT INTO EDENDALE ROAD INTO MR7 ROAD RIG			

-

		transport		GAZETTE			
9		Department:		LGKZNG16-2024-JUL			
-		Transport Province of KwaZulu-Natal		REGION: ALL			
1)	Application Nu	nber: APP0179306	2)	Gazette Number: LGKZNG16-2024-JUL			
3)	Applicant: NG F ID NO. 7411300 Association: BU		4)	Applicant Address: P O BOX 137 IXOPO			
5)	Existing Licenc ID NO. 7302075	e Holder: XP PHAKATHI 484082	6)	3276 Existing Licence Holder Address: BHOBHOYI LOCATION CREIGHTON 3236			
7)	Type of applica	tion: DECEASED TRANSFER	8)	Operating Licence Number: LGKZN0503001055			
9)	Vehicle Type: N		10)	1 X 15 (SEATED) + 0 (STANDING)			
11)	Region: HARRY						
12.1		0051145 - DONNYBROOK TO PIETERMARITZBURG					
	STREET, PITER	BROOK, ROUTE - PASSING: (MR23), MR7, MOSES MA MARITZ STREET, HAVELOCK STREET TO BAVERSTO		LE) ROAD, LANGALIBALELE (LONGMARKET) STREET,RETIEF NAL-OFF PINE/HAVELOCK (KPC0037).			
	OUTBOUND:						
		TOCK TAXI TERMINAL-OFF PINE/HAVELOCK (KPC00)AD, MR7, (MR23) TO DONNYBROOK.	37), ROUTE - PA	SSING:HAVELOCK STREET, PINE STREET, MOSES MABHIDA			
12.2	2206L021004R0	0051147 - BULWER TO DURBAN					
		INBOUND FROM: BULWER, ROUTE - PASSING: D782,MR23, MR7, MOSES MABHIDA (EDENDALE) ROAD, ARCHIE GUMEDE (NEWPORT) ROAD, GLADYS MANZI (MURRAY) ROAD, CB DOWNES, MARKET, N3, M13, OLD MAIN ROAD, CROMPTON ROAD, M13, N3 TO DURBAN.					
	OUTBOUND:						
	FROM: DURBAN ROUTE - PASSING: N3, MARKET ROAD, CB DOWNES, GLADYS MANZI (MURRAY)ROAD, ARCHIE GUMEDE (NEWPRT), MOSES MABHIDA (EDENDALE) ROAD, MR7, MR23,D782 TO BULWER.						
	RESTRICTIONS:						
			D. THE LOADING	OF PASSENGERS IN PINETOWN IS NOT PERMITTED.			
12.3	2206L022069U10051149 - BULWER TO IXOPO.						
	INBOUND FROM: BULWER ROUTE - PASSING: MR7, MR23 TO IXOPO.						
10.4		DM: IXOPO ROUTE - PASSING: MR23,MR7 TO BULWE	ER.				
12.4	2206L02202B910051150 - BULWER TO UNDERBERG INBOUND FROM: BULWER ROUTE - PASSING: MR7.P126 TO UNDERBERG.						
12.5		DM: UNDERBERG ROUTE - PASSING: P126,MR7 TO E 0051152 - CENTECOW MISSION TO IXOPO.	OULWER.				
		1: CENTECOW MISSION ROUTE - PASSING: D1349, D	1345, P427,MR8,	MR23			
	OUTBOUND: FR	OM: IXOPO ROUTE - PASSING: MR23, MR8,P427,D13 MISSION.	45,D1349				
12.6	2206SC2100H31	0051146 - CENTECOW TO PIETEMARITZBURG.					
	ROUTE - PASSI	M CENTECOW MISSION. NG: (D1349, D1345, P427, P422), MR7 MOSES MABHII MARITZ STREET,HAVELOCK STREET TO (DESTINA`	DA (EDENDALE)F TION): BAVERST	ROAD, LANGALIBALELE (LONGMARKET) STREET, RETIEF FOCK TAXI TERMINAL- OFF PINE/HAVELOCK (KPC0037).			
		OM BAVERSTOCK TAXI TERMINAL-OFF PINE/HAVEL NG: HAVELOCK STREET,PINE STREET, MOSES MAB		E) ROAD, MR7, (P422, P427, D1345, D1349) TO CENTECOW MISSION.			
12.7	2206L022068T10051148 - BULWER TO HLANGANANI.						
	INBOUND: FROI ROUTE: MR23, I	M BULWER MR7, D1220, MR7, P419,D1208, RETURN P419, D1208	,TO HLANGANAN	ч.			
	ROUTE - PASSI	OM HLANGANANI NG: P419, MR7 D1220,RETURN D1220, MR7,MR23 TO	BULWER.				
12.8	22068T22068T0	0051151 - DONNYBROOK TO CREIGHTON.					
		M DONNYBROOK NG: MR23,MR8,P246 TO CREIGHTON.					
		om underberg NG: P246, MR8,P89,MR23 to Bulwer.					

		transport Department: Transport		GAZETTE LGKZNG16-2024-JUL		
	AND AND	Province of KwaZulu-Natal		REGION: ALL		
1)	Application Nur	nber: APP0179307	2)	Gazette Number: LGKZNG16-2024-JUL		
3)	Applicant: NG F ID NO. 74113008 Association: BU		4)	Applicant Address: P O BOX 137 IXOPO 3276		
5)	Existing Licence ID NO. 73020754	e Holder : XP PHAKATHI 184082	6)	Existing Licence Holder Address: BHOBHOYI LOCATION CREIGHTON 3236		
7)	Type of applicat	tion: DECEASED TRANSFER	8)	Operating Licence Number: LGKZN0503000152		
9)	Vehicle Type: M	INIBUS	10)	1 X 15 (SEATED) + 0 (STANDING)		
11)	Region: HARRY	GWALA				
12.1		0051153 - CHARTER SERVICE TAXI ASSOCIATION TO POINT WITHIN THE PROVINC	E OF KZN ONLY	. NO PICKING UP OR SETTING DOWN OF PASSENGERS EN ROUTE.		
12.2		0051145 - DONNYBROOK TO PIETERMARITZBURG				
	INBOUND					
				LE) ROAD, LANGALIBALELE (LONGMARKET) STREET, RETIEF		
	- ,	MARITZ STREET, HAVELOCK STREET TO BAVERSTO	ICK TAXI TERMI	NAL-UFF PINE/HAVELOCK (KPC0037).		
	OUTBOUND:					
		TOCK TAXI TERMINAL-OFF PINE/HAVELOCK (KPC003 DAD, MR7, (MR23) TO DONNYBROOK.	37), ROUTE - PAS	SSING:HAVELOCK STREET, PINE STREET, MOSES MABHIDA		
12.3	2206L021004R00	0051147 - BULWER TO DURBAN				
		I: BULWER, ROUTE - PASSING: D782,MR23, MR7, MO3 /) ROAD, CB DOWNES, MARKET, N3, M13, OLD MAIN		EDENDALE) ROAD, ARCHIE GUMEDE (NEWPORT) ROAD, GLADYS FON ROAD, M13, N3 TO DURBAN.		
	OUTBOUND:					
	FROM: DURBAN ROUTE - PASSING: N3, MARKET ROAD, CB DOWNES, GLADYS MANZI (MURRAY)ROAD, ARCHIE GUMEDE (NEWPRT), MOSES MABHIDA (EDENDALE) ROAD, MR7, MR23,D782 TO BULWER.					
	RESTRICTIONS:					
	-). THE LOADING	OF PASSENGERS IN PINETOWN IS NOT PERMITTED.		
12.4	2206L022069U10	0051149 - BULWER TO IXOPO.				
	INBOUND FROM	I: BULWER ROUTE - PASSING: MR7, MR23 TO IXOPO.				
		DM: IXOPO ROUTE - PASSING: MR23,MR7 TO BULWE	R.			
12.5	2206L02202B910051150 - BULWER TO UNDERBERG					
	INBOUND FROM: BULWER ROUTE - PASSING: MR7.P126 TO UNDERBERG.					
12.6		DM: UNDERBERG ROUTE - PASSING: P126,MR7 TO B 0051152 - CENTECOW MISSION TO IXOPO.	ULWER.			
12.0		I: CENTECOW MISSION FO IXOPO.	046 D407 MD0	MD00		
	TO IXOPO.			MH23		
	TO CENTOCOW					
12.7		0051144 - BULWER TO PIETERMARITZBURG.				
	INBOUND: FROM ROUTE: MR7, M STREET TO BAN		E (LONGMARKET C0037).	I) STREET, RETIEF STREET, PIETERMARITZ STREET, HAVELOCK		
		OM BAVERSTOCK TAXI TERMINAL-OFF PINE/HAVELO G: HAVELOCK STREET,PINE STREET,MOSES MABHI		ROAD, MR7 TO BULWER		
12.8	2206SC2100H31	0051146 - CENTECOW TO PIETEMARITZBURG.				
	ROUTE - PASSIN			ROAD,LANGALIBALELE (LONGMARKET) STREET, RETIEF OCK TAXI TERMINAL- OFF PINE/HAVELOCK (KPC0037).		
	ROUTE - PASSIN			E) ROAD, MR7, (P422, P427, D1345, D1349) TO CENTECOW MISSION.		
12.9		1051148 - BULWER TO HLANGANANI.				
		/IR7, D1220, MR7, P419,D1208, RETURN P419, D1208,	TO HLANGANAN	п.		
		OM HLANGANANI NG: P419, MR7 D1220,RETURN D1220, MR7,MR23 TO I	BULWER.			



transport Department: Transport Province of KwaZulu-Natal

GAZETTE LGKZNG16-2024-JUL REGION: ALL

12.10 22068T22068T00051151 - DONNYBROOK TO CREIGHTON. INBOUND: FROM DONNYBROOK ROUTE - PASSING: MR23,MR8,P246 TO CREIGHTON. OUTBOUND: FROM UNDERBERG ROUTE - PASSING: P246, MR8,P89,MR23 TO BULWER.

		transport Department: Transport		GAZETTE LGKZNG16-2024-JUL
	All All	Province of KwaZulu-Natal		REGION: ALL
1)	Application Nur	nber: APP0179210	2)	Gazette Number: LGKZNG16-2024-JUL
3)	Applicant: MA N ID NO. 57043053 Association: MB		4)	Applicant Address: PO BOX 207 MBAZWANA KWAZULU-NATAL
5)	Existing Licenc ID NO. NOT APP	e Holder: NOT APPLICABLE PLICABLE	6)	3974 Existing Licence Holder Address: NOT APPLICABLE
7)	Type of application	tion: NEW OPERATING LICENCE	8)	Operating Licence Number: NOTAVAILABLE
9)	Vehicle Type: N	IINIBUS	10)	1 X 13 (SEATED) + 0 (STANDING)
11)	Region: UMKHA	NYAKUDE		
12.1	22079A11008Z10	0151378 - MBAZWANA TO JOHANNESBURG		
	FROM MBAZWA N2 NORTH VIA F TRICHARDT VIA WALMARUS STF	PHONGOLA VIA TSHELEJUBA HOSPITAL, VIA MAH KING ROASE VIA LESLEY, VIA SPRINGS VIA BEN REET AND TURN TO WANDERERS STREET TO TH	HAMBA AND THE EN	STRAIGHT ONTO R522/58 VIA NKONKONI AND TURN RIGHT ONTO D OF N2/START N17 VIA EMELO PROCEED TO N17 BETHAL VIA N, TAKE COMMERCIAL STREET STRAIGHT AND RIGHT TO NO 1 AND RETURN THE SAME WAY.
12.2		0053141 - MBAZWANA TO UMKUZE		
12.3		NA TAXI RANK TO MKHUZE TAXI RANK, TURN RI 0053138 - MBAZWANA TO MANGUZI	URN LEF	I TO 2234 ALUNG TO MKHUZE.
-			IGHT TO B22 ALONG	TO MANGUZI TAXI RANK AND RETURN TO THE SAME ROUTE.
12.4		0053145 - MBAZWANA TO SODWANA BAY		
	EBOM MBAZWA	NA TAXI RANK, TURN LEFT TO AN UNNUMBERED		٨
12.5	_	0053130 - MBAZWANA TAXI RANK TO DURBAN	TIOAD TO SODWAR	
		IK TURN LEFT TO R22 ALONG N2 DIRECT TO TUP R102 DROP THE PASSENGER AT YMCA	RN LEFT TO M41 ALC	DNG TURN LEFT TO M4 ALONG TURN RIGHT TO M17 W GRAY ROAD
12.6		0053136 - MBAZWANA TO MTUBATUBA		
	FROM MBAZWANA TAXI RANK TO MTUBATUBA TAXI RANK, TURN LEFT TO R22 ALONG TO R543 TURN LEFT TO N2 AND LEFT TO SOMKHELE ROAD TO TAXI RANK.			
12.7		0053134 - MBAZWANA TO MSELENI HOSPITAL		
	FROM MBAZWA THE SAME ROU		HT TO R22 ALONG	TURN RIGHT TO D 1885 TO MSELENI HOSPITAL AND RETURN TO
12.8	22079A2207TM1	0053140 - MBAZWANA TO HLUHLUWE		
	FROM MBAZWA	NA TAXI RANK TO HLUHLUWE TAXI RANK : TURN	LEFT INTO R22 ALC	DNG HLUHLUWE TAXI RANK.
12.9	22079A2207XJ10	0053132 - 2. FROM MBAZWANA TAXI RANK EMPA	NGENI TAXI RANK.	
		O R22, THEN LEFT INTO N2 PROCEED ALONG N2 ROAD AND TURN LEFT INTO EMPANGENI TAXI I		R102, THEN LEFT INTO TANNER ROAD AND TURN RIGHT AND
12.10	FROM MBAZWA LEFT AND JOIN		D RIGHT INTO BULL	UHLUWE TURN LEFT INTO N2 PASS MTUBATUBA, THEN TURN ION BOULEVARD AND THAN TURN RIGHT INTO KRUGER RAND IGERS USING THE SAME ROUTES.
12.11	KZPRERC2788259 - MBAZWANA TO MIDDLEBURG FROM MBAZWANA TAXI RANK TURN LEFT INTO P447 STRAIGHT AND CROSS R22 STRAIGHT JOIN P449 PROCEED PASS JOZINI MALL, THEN TURN LEFT INTO R522/58 PASS JOZINI OLD SHOPPING CENTRE, NKONKONI PROCEED AND RIGHT INTO N2 NORTH STRAIGHT UP TO PHONGOLA PASS TSHELEJUBA HOSPITAL PASS MAHAMBA STRAIGHT UP TO THE END N2 THAN JOIN N17 PASS ERMELO TURN RIGHT INTO N11 PASS HEDRIN UP TO MIDDLEBURG TAXI RANK AND RETURN WITH PASSENGERS USING THE SAME ROUTES.			
12.12	KZPRERC2850685 - MBAZWANA TO MANYAMPISI FROM APPROVED TAXI RANK MBAZWANA INTO LEFT P748 THEN RIGHT TURN R22 ROAD TURN LEFT MBUZINI ROAD D2054 DROP/PICK ALONG STRAIGHT TURN LEFT TO D1882 DROP/PICK PROCEED THEN TURN LEFT D2485 DROP/PICK PROCEED STRAIGHT TO MANYAMPISI AND RETUN ON THE SAME ROUTE IN REVERSE WITH PASSENGERS.			
12.13	FROM APPROVI	34 - MBAZWANA TO NTSHONGWE ED TAXI RANK MBAZWANA INTO LEFT P748 THEN HONGWE AND RETURN ON THE SAME ROUTE IN		ROAD INTO P447 PROCEED ALONG DROP/PICK STRAIGHT TO T- SSENGERS.
12.14	KZPRERC28507 FROM MSELENI	83 - MSELENI HOSPITAL TO NTSHONGWE	NTO RIGHT TURN P4	44 DROP/PICK ALONG PASS VIMBUKHALO SCHOOL PROCEED
12.15				
12.16				



 Applicant ID NO. 66 Association Existing L ID NO. 66 Association Type of al 9) Vehicle Ty 11) Region: U 12.1 22077222 FROM MH 12.2 22077222 FROM MH 12.3 22077222 FROM MH 12.4 22077222 FROM MH 12.5 22077222 FROM MH 12.6 22077222 FROM MH 12.6 22077222 FROM MH 12.6 22077222 FROM MH 12.7 22077222 FROM MH 12.8 22077222 FROM MH 	077Z00050649 - MKUZE TO MHLEKAZI UZE TAXI RANK TO MHLEKAZI MKUZE P-2-8 TURN LEFT D1887 077Z00050651 - MKUZE TO VELAKUKHANYA UZE TAXI RANK TO VELAKUKHANYA MKUZEN2 TURN LEFT D 4 4 NANYA AND RETURN PICK AND DROP ON THE SAME ROUTES. 077Z00050652 - MKUZE TO TSHANENI UZE TAXI RANK TO TSHANENI P2-8 TURN LEFT A 1158 TSHANE 077Z00050653 - MKUZE TO MAVELA UZE TAXI RANK TO MAVELA STORE P2-8 TURN RIGHT P 236 TI JTES.	TO MHLEK		
ID NO. 66 Association 5) Existing L ID NO. NC 7) Type of algorithm 9) Vehicle Tgorithm 11) Region: U 12.1 22077222 FROM MH 12.2 22077222 FROM MH 12.3 22077222 FROM MH 12.4 22077222 FROM MH 12.5 22077222 FROM MH 12.6 22077222 FROM MH 12.7 22077222 FROM MH 12.8 22077222 FROM MH	5070373089 n: MASIBAMBISANE TAXI OWNERS ASSOCIATION cence Holder: NOT APPLICABLE T APPLICABLE plication: NEW OPERATING LICENCE pe: MINIBUS WKHANYAKUDE 777200050646 - MKUZE TO GUNJINI UZE TAXI RANK TO GUJINI MKUZE P2-8 TURN RIGHT P236 TUR 777200050649 - MKUZE TO GUNJINI UZE TAXI RANK TO GUJINI MKUZE P2-8 TURN RIGHT P236 TUR 777200050651 - MKUZE TO MHLEKAZI UZE TAXI RANK TO MHLEKAZI MKUZE P2-8 TURN LEFT D 14 HANYA AND RETURN PICK AND DROP ON THE SAME ROUTES. 777200050652 - MKUZE TO TSHANENI UZE TAXI RANK TO TSHANENI P2-8 TURN LEFT A 1158 TSHANE 177200050653 - MKUZE TO MAVELA UZE TAXI RANK TO MAVELA STORE P2-8 TURN RIGHT P 236 TU 1755. 177200050656 - MKUZE TO PONGOLA	6) 8) 10) TO MHLEK. 164 TURN RI 164 TURN RI 164 TURN RI	PÖ BOX 54 MKUZE KWAZULU-NATAL 3965 Existing Licence Holder Address: NOT APPLICABLE Operating Licence Number: LGKZN0603000335 1 X 15 (SEATED) + 0 (STANDING) 1138 GUJINI AND RETURN PICK AND DROP ON THE SAME ROUTES AZI AND RETURN BACK TO THE SAME ROUTES PICK AND DROP IGHT P2-8 TURN LEFT A1160 TURN RIGHT A1153 TO	
ID NO. NO. 7) Type of al 9) Vehicle Tr 11) Region: U 12.1 22077222 FROM MH 12.2 12.2 22077222 FROM MH 12.3 12.4 22077222 FROM MH VELUKUK 12.4 22077222 FROM MH 12.5 22077222 FROM MH 12.6 22077222 FROM MH 12.7 22077222 FROM MH 12.8 22077222 FROM MH	T APPLICABLE plication: NEW OPERATING LICENCE pe: MINIBUS MKHANYAKUDE 177200050646 - MKUZE TO GUNJINI UZE TAXI RANK TO GUJINI MKUZE P2-8 TURN RIGHT P236 TUR 177200050649 - MKUZE TO MHLEKAZI UZE TAXI RANK TO MHLEKAZI MKUZE P-2-8 TURN LEFT D1887 177200050651 - MKUZE TO VELAKUKHANYA UZE TAXI RANK TO MHLEKAZI MKUZE P-2-8 TURN LEFT D 14 HANYA AND RETURN PICK AND DROP ON THE SAME ROUTES. 177200050652 - MKUZE TO TSHANENI UZE TAXI RANK TO TSHANENI P2-8 TURN LEFT A 1158 TSHANE 177200050653 - MKUZE TO MAVELA UZE TAXI RANK TO MAVELA UZE TAXI RANK TO MAVELA 177200050656 - MKUZE TO PONGOLA	8) 10) RN RIGHT A TO MHLEK. 164 TURN RI 164 TURN RI	Existing Licence Holder Address: NOT APPLICABLE Operating Licence Number: LGKZN0603000335 1 X 15 (SEATED) + 0 (STANDING) 1138 GUJINI AND RETURN PICK AND DROP ON THE SAME ROUTES AZI AND RETURN BACK TO THE SAME ROUTES PICK AND DROP IGHT P2-8 TURN LEFT A1160 TURN RIGHT A1153 TO	
9) Vehicle Ti 11) Region: U 12.1 22077222 FROM MH 12.2 22077222 FROM MH 12.3 22077222 FROM MH 12.4 22077222 FROM MH 12.5 22077222 FROM MH 12.6 22077222 FROM MH 12.6 22077222 FROM MH 12.7 22077222 FROM MH 12.8 22077222 FROM MH	Pe: MINIBUS MKHANYAKUDE 177200050646 - MKUZE TO GUNJINI UZE TAXI RANK TO GUJINI MKUZE P2-8 TURN RIGHT P236 TUR 177200050649 - MKUZE TO MHLEKAZI UZE TAXI RANK TO MHLEKAZI MKUZE P-2-8 TURN LEFT D1887 177200050651 - MKUZE TO VELAKUKHANYA UZE TAXI RANK TO VELAKUKHANYA MKUZEN2 TURN LEFT D 4 HANYA AND RETURN PICK AND DROP ON THE SAME ROUTES. 177200050652 - MKUZE TO TSHANENI UZE TAXI RANK TO TSHANENI P2-8 TURN LEFT A 1158 TSHANE 177200050653 - MKUZE TO MAVELA UZE TAXI RANK TO MAVELA STORE P2-8 TURN RIGHT P 236 TI JTES.	10) RN RIGHT A TO MHLEK. 464 TURN RI ENI RETURI	1 X 15 (SEATED) + 0 (STANDING) 1138 GUJINI AND RETURN PICK AND DROP ON THE SAME ROUTES AZI AND RETURN BACK TO THE SAME ROUTES PICK AND DROP IGHT P2-8 TURN LEFT A1160 TURN RIGHT A1153 TO N BACK PICK AND DROP ON THE SAME ROUTES.	
12.1 22077222 FROM MH FROM MH 12.2 22077222 FROM MH FROM MH 12.3 22077222 FROM MH FROM MH 12.4 22077222 FROM MH FROM MH 12.4 22077222 FROM MH SAME RC 12.5 22077222 FROM MH SAME RC 12.6 22077222 FROM MH FROM MH 12.7 22077222 FROM MH FROM MH 12.8 22077222 FROM MH	177Z00050646 - MKUZE TO GUNJINI UZE TAXI RANK TO GUJINI MKUZE P2-8 TURN RIGHT P236 TUR 177Z00050649 - MKUZE TO MHLEKAZI UZE TAXI RANK TO MHLEKAZI MKUZE P-2-8 TURN LEFT D1887 177Z00050651 - MKUZE TO VELAKUKHANYA UZE TAXI RANK TO VELAKUKHANYA MKUZEN2 TURN LEFT D 4 HANYA AND RETURN PICK AND DROP ON THE SAME ROUTES. 177Z00050652 - MKUZE TO TSHANENI UZE TAXI RANK TO TSHANENI P2-8 TURN LEFT A 1158 TSHANE 177Z00050653 - MKUZE TO MAVELA UZE TAXI RANK TO MAVELA STORE P2-8 TURN RIGHT P 236 TI JTES. 177Z00050656 - MKUZE TO PONGOLA	TO MHLEK	AZI AND RETURN BACK TO THE SAME ROUTES PICK AND DROP IGHT P2-8 TURN LEFT A1160 TURN RIGHT A1153 TO N BACK PICK AND DROP ON THE SAME ROUTES.	
FROM MH 12.2 22077Z22 FROM MH 12.3 22077Z22 FROM MH 12.3 22077Z22 FROM MH 12.4 22077Z22 FROM MH 12.5 22077Z22 FROM MH 12.6 22077Z22 FROM MH 12.7 22077Z22 FROM MH 12.7 22077Z22 FROM MH 12.8 22077Z22 FROM MH	UZE TAXI RANK TO GUJINI MKUZE P2-8 TURN RIGHT P236 TUR 177Z00050649 - MKUZE TO MHLEKAZI UZE TAXI RANK TO MHLEKAZI MKUZE P-2-8 TURN LEFT D1887 177Z00050651 - MKUZE TO VELAKUKHANYA UZE TAXI RANK TO VELAKUKHANYA MKUZEN2 TURN LEFT D 4 HANYA AND RETURN PICK AND DROP ON THE SAME ROUTES. 177Z00050652 - MKUZE TO TSHANENI UZE TAXI RANK TO TSHANENI P2-8 TURN LEFT A 1158 TSHANE 177Z00050653 - MKUZE TO MAVELA UZE TAXI RANK TO MAVELA STORE P2-8 TURN RIGHT P 236 TI JTES. 177Z00050656 - MKUZE TO PONGOLA	TO MHLEK	AZI AND RETURN BACK TO THE SAME ROUTES PICK AND DROP IGHT P2-8 TURN LEFT A1160 TURN RIGHT A1153 TO N BACK PICK AND DROP ON THE SAME ROUTES.	
12.2 22077222 FROM MM FROM MM 12.3 22077222 FROM MM VELUKUP 12.4 22077222 FROM MM FROM MM 12.5 22077222 FROM MM SAME FC 12.6 22077222 FROM MM 12.7 22077222 FROM MM EKUHLEF 12.8 22077222 FROM MM	077Z00050649 - MKUZE TO MHLEKAZI UZE TAXI RANK TO MHLEKAZI MKUZE P-2-8 TURN LEFT D1887 077Z00050651 - MKUZE TO VELAKUKHANYA UZE TAXI RANK TO VELAKUKHANYA MKUZEN2 TURN LEFT D 4 HANYA AND RETURN PICK AND DROP ON THE SAME ROUTES. 077Z00050652 - MKUZE TO TSHANENI UZE TAXI RANK TO TSHANENI P2-8 TURN LEFT A 1158 TSHANE 077Z00050653 - MKUZE TO MAVELA UZE TAXI RANK TO MAVELA STORE P2-8 TURN RIGHT P 236 TO JTES. 077Z00050656 - MKUZE TO PONGOLA	TO MHLEK	AZI AND RETURN BACK TO THE SAME ROUTES PICK AND DROP IGHT P2-8 TURN LEFT A1160 TURN RIGHT A1153 TO N BACK PICK AND DROP ON THE SAME ROUTES.	
FROM MH 12.3 22077222 FROM MH VELUKUF 12.4 22077222 FROM MH 12.5 22077222 FROM MH SAME RC 12.6 22077222 FROM MH FROM MH EKUHLEF 12.8 22077222 FROM MH	UZE TAXI RANK TO MHLEKAZI MKUZE P-2-8 TURN LEFT D1887 177720050651 - MKUZE TO VELAKUKHANYA UZE TAXI RANK TO VELAKUKHANYA MKUZEN2 TURN LEFT D 4 HANYA AND RETURN PICK AND DROP ON THE SAME ROUTES. 177200050652 - MKUZE TO TSHANENI UZE TAXI RANK TO TSHANENI P2-8 TURN LEFT A 1158 TSHANE 177200050653 - MKUZE TO MAVELA UZE TAXI RANK TO MAVELA STORE P2-8 TURN RIGHT P 236 TO JTES. 177200050656 - MKUZE TO PONGOLA	164 TURN RI	IGHT P2-8 TURN LEFT A1160 TURN RIGHT A1153 TO	
12.3 22077222 FROM MW VELUKUF 12.4 22077222 FROM MW FROM MW 12.5 22077222 FROM MW SAME RC 12.6 22077222 FROM MW SAME RC 12.7 22077222 FROM MW 12.7 22077222 FROM MW EKUHLEF 12.8 22077222 FROM MW	177Z00050651 - MKUZE TO VELAKUKHANYA UZE TAXI RANK TO VELAKUKHANYA MKUZEN2 TURN LEFT D 4 HANYA AND RETURN PICK AND DROP ON THE SAME ROUTES. 177Z00050652 - MKUZE TO TSHANENI UZE TAXI RANK TO TSHANENI P2-8 TURN LEFT A 1158 TSHANE 177Z00050653 - MKUZE TO MAVELA UZE TAXI RANK TO MAVELA STORE P2-8 TURN RIGHT P 236 TI JTES. 177Z00050656 - MKUZE TO PONGOLA	164 TURN RI	IGHT P2-8 TURN LEFT A1160 TURN RIGHT A1153 TO	
VELUKUF 12.4 22077222 FROM MF 12.5 22077222 FROM MF SAME RC 12.6 22077222 FROM MF 12.7 22077222 FROM MF EKUHLEF 12.8 22077222 FROM MF	HANYA AND RETURN PICK AND DROP ON THE SAME ROUTES. 177Z00050652 - MKUZE TO TSHANENI UZE TAXI RANK TO TSHANENI P2-8 TURN LEFT A 1158 TSHANE 177Z00050653 - MKUZE TO MAVELA UZE TAXI RANK TO MAVELA STORE P2-8 TURN RIGHT P 236 TI JTES. 177Z00050656 - MKUZE TO PONGOLA	ENI RETURI	N BACK PICK AND DROP ON THE SAME ROUTES.	
FROM MH 12.5 22077222 FROM MH SAME RC 12.6 22077222 FROM MH 12.7 22077222 FROM MH EKUHLEF 12.8 22077222 FROM MH	UZE TAXI RANK TO TSHANENI P2-8 TURN LEFT A 1158 TSHANE 177720050653 - MKUZE TO MAVELA UZE TAXI RANK TO MAVELA STORE P2-8 TURN RIGHT P 236 TU JTES. 1777200050656 - MKUZE TO PONGOLA			
12.5 22077222 FROM MM SAME RC 12.6 22077222 FROM MM FROM MM 12.7 22077222 FROM MM EKUHLEF 12.8 22077222 FROM MM EKUHLEF 12.8 FROM MM)77Z00050653 - MKUZE TO MAVELA UZE TAXI RANK TO MAVELA STORE P2-8 TURN RIGHT P 236 TI JTES.)77Z00050656 - MKUZE TO PONGOLA			
FROM MH SAME RC 12.6 22077222 FROM MH 12.7 22077222 FROM MH EKUHLEH 12.8 22077222 FROM MH	UZE TAXI RANK TO MAVELA STORE P2-8 TURN RIGHT P 236 TU JTES. 177Z00050656 - MKUZE TO PONGOLA	URN LEFT I	D1823 TO MAVEL AAND RETURN BACK PICK AND DROP ON THE	
SAME RC 12.6 22077222 FROM MH 12.7 22077222 FROM MH EKUHLEH 12.8 22077222 FROM MH	JTES.)77Z00050656 - MKUZE TO PONGOLA	URN LEFT I	D1823 TO MAVEL AAND RETURN BACK PICK AND DROP ON THE	
FROM MH 12.7 22077Z22 FROM MH EKUHLEH 12.8 22077Z22 FROM MH				
12.7 22077Z22 FROM Mł EKUHLEH 12.8 22077Z22 FROM Mł	UZE TAXI RANK TO PONGOLA MKUZE N2 TO PONGOLA TOWN .	22077Z20077Z00050656 - MKUZE TO PONGOLA		
FROM MI EKUHLEF 12.8 22077Z22 FROM MI	077Z00050662 - MKUZE TO EKUHLEHLENI	AND RETU	RN BACK PICK ON THE SAME ROUTES.	
FROM M	UZE TAXI RANK TO EKUHLEHLENI MKUZE N2 TURN RIGHT P52 LENI CLINIC AND PICK AND DROP ON THE SAME ROUTES.	22 BHAMBAI	NANA TURN LEFT P443 TO D 1841 TURN LEFT TO D1911	
	177Z00050663 - MKUZE TO MANYISENI			
1 I I I I I I I I I I I I I I I I I I I	UZE TO MANYISENI CLINIC MKUZE N2 TURN RIGHT BHAMBANA JTES PICK AND DROP	ANA TURN I	LEFT P443 TO D1841 TO MANYISENI CLINIC AND RETURN TO THE	
12.9 22077Z22	22077Z22079O00050664 - MKUZE TO INGWAVUMA			
DROP ON	FROM MKUZE TAXI RANK TO INGWAVUMA MKUZE N2 TURN RIGHT P522 BHAMANANA TURN LEFT P443 TO INGWAVUMA AND RETURN BACK PICK AND DROP ON THE SAME ROUTES .MKUZE TO INGWAVUMA MKUZE N2 RIGHT P5232 TURN LEFT D850 P443 TO INGWAVUMA AND RETURN PICK AND DROP ON THE SAME ROUTES.			
	079O00050665 - MKUZE TO INGWAVUMA			
	UZE TAXI RANK TO INGWAVUMA MKUZE N2 TURN RIGHT P522 THE SAME ROUTES.	TURN LEF	T D 850 TURN LEFT D1837 TO INGWAVUMA AND RETURN PICK AND	
12.11 22077Z22	077Z00050666 - MKUZE TO NDUMO			
TO THE S	AME ROUTES PICK AND DROP.	AMBANANA	TURN RIGHT P443 TURN LRFT P435 TO NDUMO AND RETURN BACK	
12.12 22077Z22	077Z00050667 - MKUZE TO HLUHLUWE			
FROM ME ROUTES.	UZE TAXI RANK TO HLUHLUWE MKUZE N2 TURN LEFT TO HLU	JHLUWE AN	D RETURN PICK AND DROP TO MKUZE TAXI RANK AND SAME	
12.13 22077Z22 FROM M	22077Z22077Z00050668 - MKUZE TO MTUBATUBA FROM MKUZE TAXI RANK TO MTUBATUBA MKUZE TAXI RANK EAGLE TO N2 TURN R102 TO MTUBATUBA AND RETURN PICK AND DROP TO MKUZE TAXI			
	RANK AND SAME ROUTES. 2100DX2100DX00050601 - MKUZE TO MBAZWANE			
FROM M	UZE TAXI RANK INTO P2-8 TURN RIGHT P236 TURN RIGHT P44	14 TURN RIG	GHT TO P444 TO MBAZWANE AND RETURN BACK PICK AND DROP	
12.15 22077Z22 FROM M	ON THE SAME ROUTES. 22077Z22077Z00550620 - MKUZE TO MSELENI FROM MKUZE TAXI RANK TO MSELENI MKUZE P2-8 TURN RIGHT P236,TURN RIGHT P444 TO MSELENI D 1885 AND RETURN BACK PICK AND DROP ON THE SAME ROUTES.			
	077Z00050622 - MKUZE TO KWAJOBE			
FROM M		4 TURN RIG	GHT D820 TO KWAJOBE AND RETURN BACK AND DROP.	
12.17 22077Z22 STRAIGH	UZE TAXI RANK INTO P2-8 TURN RIGHT P236 TURN RIGHT P444			



transport Department: Transport Province of KwaZulu-Natal GAZETTE

LGKZNG16-2024-JUL REGION: ALL

12.18	22077Z22077Z00050669 - MKUZE TO EMPANGENI			
	FROM MKUZE TAXI RANK TO EMPANGENI MKUZE TAXI RANK EAGLE TO N2 R34 EMPANGENI STATION AND EMPANGENI TO NKWALINI P393 RETURN PICK AND DROP TO MKUZE TAXI RANK AND SAME ROUTES.			
12.19	22077Z22077Z00050670 - MKUZE TO KWANGWANASE			
	FROM MKUZE TAXI RANK TO KWANGWANASE, MKUZE N2 TURN RIGHT P522 BHAMBANANA TURN RIGHT TO KWANGWANASE AND RETURN BACK PICK AND DROP ON THE ROUTES.			
12.20	22077Z22077Z00050671 - MKUZE TO JOZINI			
	FROM MKUZE TAXI RANK TO JOZINI MKUZE P2-8 TURN RIGHT P236 TURN LEFT P449 TURN LEFT P522 TO JOZINI TOWN RETURN BACK PICK AND DROP ON THE SAME ROUTES.			
12.21	2100DX2206YH10129557 - MKUZE TO MANGQUNGUBEZANA			
	FROM MKUZE TAXI RANK TO MANGQUNGUBEZANA TURN LEFT KLEBE ROAD EAGLE AVE TURN LEFT TO KINGFISHER ROAD TURN LEFT TO P/8 TURN LEFT TO D 1887 PICK AND DROP AND RETURN TO THE SAME ROUTE.			
12.22	2100DX2100DX00140232 - MKUZE TO MANABA FROM MKUZE TAXI RANK, TURN LEFT KLEBE ROAD, TURN RIGHT EAGLE AVE, TURN LEFT KINGFISHER, TURN LEFT P2-8 TURN TO P236, TURN RIGHT TO P444, TURN LEFT D1882, PICK AND DROP AND RETURN ON THE SAME ROUTE.			
12.23	2100DX2100DX00140233 - MKUZE TO EMKHONJENI			
	FROM MKUZE TAXI RANK TO EMKHONJENI, TURN LEFT KLEBE ROAD, TURN RIGHT EAGLE AVE, TURN RIGHT KINGFISHER, TURN RIGHT N2, TURN RIGHT P522, TURN RIGHT P449, 7KM PICK AND DROP AND RETURN ON THE SAME ROUTE.			
12.24	2100DX2100DX00140234 - MKUZE TO EKUKHANYENI			
	FROM MKUZE TAXI RANK, TURN LEFT KLEBE ROAD, TURN RIGHT EAGLE AVE, TURN RIGHT KINGFISHER, TURN RIGHT N2 TURN RIGHT P522, TURN LEFT P443 TO BHAMBANANA, TURN RIGHT P443D1842, PICK AND DROP AND RETURN ON THE SAME ROUTE.			
12.25	2100DX1205D010140236 - MKUZE TO GERMISTON			
	FROM MKUZE TAXI RANK, TURN LEFT KLEBE ROAD, TURN RIGHT EAGLE AVE, TURN RIGHT KINGFISHER, TURN RIGHT STRAIGHT TO PONGOLA, PIET RETIEF, ERMELO TURN RIGHT R23, TURN LEFT MURRAY STREET R29 TO BETHAL, TRICHARD, KINROSS, LEANDRA R51 PAUL KRUGER, HOUFWEG TURN LEFT TO VOORTREKKER, TO BENONI RANK TURN LEFT TO R21, OR R17 TO GERMISTON TAXI RANK AND RETURN ON THE SAME.			
12.26	2100DX2100DX00140237 - MKUZE TO NQUTSHINI			
	MKUZE TAXI RANK TO NQUTSHINI TURN LEFT KLEBE, TURN RIGHT EAGLE AVE, TURN RIGHT KINGFISHER, TURN LEFT N2 TURN, R22 TURN RIGHT D675, PICK AND DROP AND RETURN ON THE SAME ROUTE			
12.27	2100DX2100M110140238 - MKUZE TO VRYHEID FROM MKUZE TAXI RANK, TURN LEFT KLEBE ROAD, TURN EAGLE AVE, TURN RIGHT N2, TURN LEFT R69, TURN LEFT R66,TURN RIGHT TO TAXI RANK AND RETURN ON THE SAME ROUTE.			
12.28	2100DX2100DX00140242 - MKUZE TO EKUHLEHLENI FROM MKUZE TAXI RANK TO EKUHLEHLENI MKUZE N2, TURN RIGHT P522, BHAMBANANA TURN P443 TO D1841 TURN LEFT TO D1911, EKUHLEHLENI CLINIC AND PICK AND DROP OFF ON THE SAME ROUTES.			
12.29	2100DX21004R10140243 - MKUZE TO DURBAN			
	FROM MKUZE TAXI RANK TURN RIGHT EAGLE ROAD, TURN LEFT N2, TURN RIGHT TO EMPANGENI, MTHUNZINI, GINGINDLOVU, STANGER, UMHLALI, SHAKASKRAAL, TONGAAT, VERULAM, MOUNT EDGECOMBE, AVOCA TO DURBAN AND RETURN			
12.30	210DX61009S10140245 - MKUZE RURAL TO KLERKSDORP FROM APPRPOVED TAXI RANK IN MKUZE, TURN LEFT KLEBE ROAD, TURN RIGHT EAGLE ROAD, TO RIGHT TO KINGFISHER, TURN RIGHT N2, STRAIGHT TO PONGOLO, PIET-RETIEF, ERMELO TURN RIGHT TO R23, TURN LEFT TO R21, TURN RIGHT TO R11, TURN LEFT TO MURRAY STREET, R29 TO BETHAL, TURN LEFT TO R29, TRIOCHARD, KINROSE ALENDRA TURN LEFT TO R50, TURN RIGHT TO N17, TURN LEFT TO N3, TURN LEFT TO N12, TURN LEFT TO ANDERSON.			
12.31	2100DX7100MF10129538 · MKUZE TO NONGOMA FROM MKUZE TAXI RANK TO NONGOMA TURN LEFT TO KLEBE ROAD TURN RIGHT TO EAGLE AVE TURN RIGHT TO KINGFISHER ROAD CROSS N2 RE TURN RIGHT TO R66 TO NONGOMA PICK AND DROP AND RETURN TO THE SAME ROUTE.			
12.32	TURN RIGHT TO R66 TO NONGOMA PICK AND DROP AND RETURN TO THE SAME ROUTE. 2100DX11008Z10129551 - MKUZE TO ULUNDI FROM MKUZE TAXI RANK TO ULUNDI TURN LEFT TO KLEBE ROAD, TURN RIGHT TO EAGLE AVE, TURN RIGHT TO KINGFISHER CROSS N2 TO R618 TURN RIGHT TO R66 TO ULUNDI. PICK AND DROP AND RETURN TO THE SAME ROUTE.			
12.33	2100DX11008Z10129553 - MKUZE TO HLABISA			
	FROM MKUZE TAXI RANK TO HLABISA TAXI RANK TURN LEFT KLEBE ROAD TURN RIGHT TO EAGLE AVE TURN RIGHT TO KINGFISHER ROAD TURN LEFT TO N2 TURN RIGHT TO P450 TURN LEFT TO P470 TURN LEFT TO P235/2 TURN RIGHT TO HLABISA TAXI RANK PICK AND DROP AND RETURN TO THE SAME ROUTE.			
12.34	2100DX21004R10129555 - MKUZE TO MASHAVANE FROM MKUZE TAXI RANK TO MASHAVANE TURN LEFT TO KLEBE ROAD TURN RIGHT TO EAGLE AVE TURN RIGHT TO KINGFISHER TURN RIGHT TO N2 TURN RIGHT TO P522 TURN LEFT TO P522 TURN LEFT TO P443 TURN RIGHT D 1842 PICK AND DROP AND RETURN TO THE SAME ROUTE.			
12.35	TURN RIGHT TO P522 TURN LEFT TO P522 TURN LEFT TO P443 TURN RIGHT D 1842 PICK AND DROP AND RETURN TO THE SAME ROUTE. 2100DX61009S10129556 - MKUZE TO NDONSA FROM MKUZE TAXI RANK TO NDONSA TURN LEFT TO KLEBE ROAD TURN RIGHT TO EAGLE AVE TURN RIGHT TO KINGFISHER ROAD TURN RIGHT TO N2 TURN RIGHT TO P522 TURN RIGHT TO P449 PICK AND DROP AND RETURN TO THE SAE ROUTE.			
12.36	2100DX2100DX00140224 - MKUZE TO BIVA			
	FROM MKUZE TAXI RANK TO BIVA TURN LEFT KLEBE ROAD TURN RIGHT EAGLE AVE TURN RIGHT KINGFISHER TURN RIGHT N2 TURN RIGHT P522 TURN P522 TURN P449 TURN LEFT D9 TURN RIGHT D21 STRAIGHT TO BIVA PICK & DROP AND RETURN ON THE SAME ROUTE.			
12.37	2100DX2100DX00140225 - MKUZE TO GOLELA FROM MKUZE TAXI RANK TO GOLELA TURN LEFT KLEBE ROAD, TURN RIGHT TO EAGLE TURN AVE, TURN RIGHT TO KINGFISHER, TURN RIGHT N2, TURN RIGHT TO GOLELA PICK AND DROP OFF AND RETURN ON THE SAME ROUTE.			
12.38	2100DX2100JU10140226 - MKUZE TO STANGER FROM MKUZE TAXI RANK TO STANGER TURN LEFT KLEBE ROAD TURN RIGHT EAGLE AVE TURN RIGHT KINGFISHER TURN LEFT N2 TURN RIGHT R102 A EMPANGENI, MTUNZINI, GINGINDLOVU, MANDENI TO MANDENI TO STANGER TAXI RANK AND RETURN ON THE SAME ROUTE.			
L				

		transport Department: Transport Province of KwaZulu-Natal	GAZETTE LGKZNG16-2024-JUL REGION: ALL	
12.39	2100DX2100DX0	0140227 - MKUZE TO MABUYAKHULU		
	FROM MKUZE TAXI RANK, TURN LEFT KLEBE ROAD, TURN RIGHT EAGLE AVE TURN, RIGHT KINGFISHER TURN RIGHT, N2 TURN RIGHT P522, TURN LEFT P443 TO MABUYAKHULU AND RETURN ON THE SAME ROUTE.			
12.40	2100DX2100DX0	0140229 - MKUZE TO MABIBI		
			GHT EAGLE AVE, TURN LEFT KINGFISHER TO P2-8, TURN RIGHT TO P23 TURN RIGHT TO ICK AND DROP AND RETURN ON THE SAME ROUTE.	
12.41	2100DX2100DX00140230 - MKUZE TO EBUHLENI FROM MKUZE TAXI RANK TO EBUHLENI TURN LEFT KLEBE ROAD TURN RIGHT EAGLEAVE TURN RIGHT KINGFISHER CROSS N2 TO R618 TURN LEFT D180 TURN RIGHT TOD240 TURN RIGHT D1812 PICK AND DROP AND RETURN ON THE SAME ROUTE.			
12.42	2100DX5100KO10140231 - MKUZE TO THABAZIMBI FROM MKUZE TAXI RANK TAXI RANK, TURN LEFT KLEBE ROAD, TURN RIGHT EAGLE AVE, TURN RIGHT KINGFISHER, TURN RIGHT N2. JOIN N17 TURN RIGHT BETHAL R545 TURN LEFT N4 TURN RIGHT N1 TURN LEFT N4 TURNRIGHT R511 TURN R510 TURN RIGHT ELAND STREET, TURN LEFT TO VANDEEJJL, TURN RIGHT TO THABAZIMBI TAXI RANK AND RETURN ON THE SAME ROUTE FROM MKUZE TAXI TO PRETORIA TAXI RANK, TURN LEFT KLEBE ROAD, TURN RIGHT TO THABAZIMBI TAXI RANK AND RETURN ON THE SAME ROUTE FROM MKUZE TAXI TO PRETORIA TAXI RANK, TURN LEFT STREET, TURN RIGHT TURN RIGHT IN PRETORIA TAXI RANK AND RETURN ON THE SAME ROUTE.			
12.43	2100DX7100MF10140247 - MKUZE RURAL TO WELKOM FROM APPROVED TAXI RANK IN MKUZE TO WELKOM, TURN LEFT KLEBE ROAD, TURN EAGLE ROAD, TURN RIGHT TO R11, TURN LEFT TO MURRAY STREET R29, BETHAL TRICHARD KINROSS, ALENDRA, DEVON, SPRING N17 TURN LEFT TO N3, TURN LEFT TO N12 CARLTONVILLE, POTCHEFSTROOM TO WELKOM RANK AND RETURN.			
12.44				
12.45	22077Z1205GJ10	0054689 - MKHUZE TO CARLTONVILLE		
	FROM MKUZE TURN LEFT KELBE ROAD TURN RIGHT EAGLE ROAD TO RIGHT TO KINGFISH ROADTURN RIGHT N2 STRAIGHT TO PONGOLA, PIET RETIEF ERMELO, TURN RIGHT EAGLE ROAD TO RIGHT TO KINGFISHER TURN RIGHT TO R23 TURN LEFT TO R21.			
12.46	FROM APPROVE PONGOLA, PIET TRIOCHARD KIN R29 TURN LEFT DIVILLERS TO P	RETIEF, EMELO TURN RIGHT R23 TURN LEF IROS ALENDRA, AND SPRINGS N17 TURN RIG TO VOORTREKKER STRAIGHT TO BENONI T	ROAD TURN RIGHT EAGLE ROAD TURN RIGHT TO KINGFISHER TURN TO N2 STRAIGHT TO T R21 TURN RIGHT R11 TURN LEFT MURRAY STREET R29 TO BETHAL, TURN LEFT R29 HT VYFDELAAN R29, TURN RIGHT R51 PAUL KRUGER HOOFWEG TURN, LEFT TO BENONI AXI RANK TURN, TO PIANTATION STREET M2, TURN LEFT TO RISSIK TURN RIGHT T JEOXLOVO, TURN LEFT TO WOLMARNE AND TURN LEFT HARRISION TO DEVILLERS TO	

 CHARTERS CREEK, SHIKISHELA AREA, TURN LEFT ONTO R618 ROAD TO MTUBATUBA TOWN TAXI RANK AND RETURN USING THE SAME 12.4 2207TM22076I10146457 - HLUHLUWE TAXI RANK TO NONGOMA TAXI RANK. FROM HLUHLUWE TURN RIGHT TO R22 ROAD PASS MKONGE FARM AND CROSS N2 ROAD PASS TREE LODGE TURN RIGHT ONTO P475 ZIFUNDENI NGODINI AREA, BHEKUMTHETHWA, IMONA STORE, EVUKANE AREA CROSS IWELA RIVER AND PROCEED TURN RIGHT ONTO P475 ZIFUNDENI NGODINI AREA, BHEKUMTHETHWA, IMONA RIVER TO NONGOMA TAXI RANK AND RETURN TO THE SAME ROUTE. 12.5 2207TM22077I0146452 - HLUHLUWE TO MKUZE FROM HLUHLUWE TOWN, TURN ONTO R22 ROAD, TURN LEFT ONTO N2 ROAD, PASS NGWENI, MHLOSINGA, BAYALA, TURN RIGHT ONTO TO MKHUZE TAXI RANK AND BACK. 12.6 2207TM2207TM00051957 - HLUHLUWE TO MKUZE FROM HLUHLUWE TOWN, TURN ONTO R22 ROAD, TURN LEFT ONTO N2 ROAD, PASS NGWENI, MHLOSINGA, BAYALA, TURN RIGHT ONTO TAXI RANK AND BACK. 12.7 2207TM2207TM00051957 - HLUHLUWE TO MKUZE FROM HLUHLUWE TOWN, TURN ONTO R22 ROAD, TURN LEFT ONTO N2 ROAD, PASS NGWENI, MHLOSINGA, BAYALA, TURN RIGHT ONTO TAXI RANK AND BACK. 12.7 2207TM2207TM00146454 - NHLWATHI TO HLUHLUWE TAXI RANK. FROM NHLWATHI CLINIC P451 ROAD PASS TEBHA, MATSHAMHLOPHE, KWESA MATHONGA TURN ONTO P475 PASS ZIBAYENI TRIBAL, N 		GAZETTE LGKZNG16-2024-JUL REGION: ALL			bepartment: Transport Province of KwaZulu-N	
 Applicant: SS ZEONAGO B. Applicant: SS ZEONAGO Association: HLUHLUWE LAND LDIST. TAXI OWNERS ASS. Existing Licence Holder: NOT APPLICABLE C. DEX SIGNAGO Type of application: NEW OPERATING LICENCE D. ON ON TAPPLICABLE Type of application: NEW OPERATING LICENCE D. Operating Licence Number: NOT APPLICABLE Type of application: NEW OPERATING LICENCE D. Operating Licence Number: NOT APPLICABLE Type of application: NEW OPERATING LICENCE D. Operating Licence Number: NOT APPLICABLE Type of application: NEW OPERATING LICENCE D. Operating Licence Number: NOT AVAILABLE Type of application: NEW OPERATING LICENCE D. Operating Licence Number: NOT AVAILABLE Type of application: NEW OPERATING LICENCE D. Operating Licence Number: NOT AVAILABLE Type of application: NEW OPERATING LICENCE D. Operating Licence Number: NOT AVAILABLE Type of application: NEW OPERATING LICENCE D. Operating Licence Number: NOT AVAILABLE Type of application: NEW OPERATING NUMBER TAN TIAKA NO RETURN THE SAME ROUTE. Type of application: NEW OPERATING LICENCE Type of application: NEW OPERATING NUMBER TO NTO AVAILABLE TO NTO NEW ROUTE. Type OF APPLICABLE TOWN NUMB NOTION TO REP COAD, PASS MKONGE FARM, TURN LEFT ONTO NE ROAD, PASS BUSHANDS AREA. M COMPARISANT NUMBER AND RETURN TO NOTOAMA TAN RAWK AND RETURN NOR THE SAME NOR ROUTE. Type OF APPLICABLE TOWN TAK RAWK AND RETURN TO NONGOM TAK RAWK AND RETURN NOR THE SAME NOR DETURN TO NOT RAWK AND RETURN NOR THE SAME NOR DETURN TO NOT RAWK AND RETURN NOR THE SAME NOR DETURN TO NOT RAWK AND RETURN NOR THE SAME NOR DETURN TO NOT RAWK AND RETURN NOR THE SAME NOR DETURN TO NOT RAWK AND RETURN NOR THE SAME NOR]	Cozotto Number: CKZNG16 2024			Application Number: APP0170407	4
System Existing Lieence Holder: NOT APPLICABLE 6) Existing Lieence Number: NOT APPLICABLE 7) Type of application: NEW OPERATING LICENCE 6) Operating Licence Number: NOT AVAILABLE 9) Vehicle Type: MNIBUS 10) 1 X 15 (SEATED) + 0 (STANDING) 111 Region: UMKHANYAKUDE 10) 1 X 15 (SEATED) + 0 (STANDING) 121 2207TM2007X104456 - HLUHUWE TAXI RANK TO HLABISA. PROM HUUHUWE TAXI RANK TURN RIGHT TO PROCEED TO P22 POAD PASS MICONGE FARM AND CROSS N2 ROAD PASS TREE LODGE AND TURN RIGHT ONTO P475 ROAD PASS TELEUDORE SOLOS SUCES MICONGE FARM. TURN LET ONTO N2 ROAD, PASS MICSAMETANGA, KWATEL LET CONTO P475 ROAD PASS TREE LODGE AND TAXI RANK AND RETURN THE SAME ROUTE. 122 2207TM202741005164 - HLUHULWE TO MTUBATUBA TORN THE SAME ROUTE. 123 123 2207TM20274105164 - HLUHULWE TO MTUBATUBA TORN TAXI RANK AND RETURN THE SAME ROUTE. 124 124 2207TM20274105164 - HLUHULWE TO MTUBATUBA. PERON HUUHUWE TOWN, TURN RIGHT INTO R2 ROAD, PASS MICONGE FARM. TURN LEFT ONTO N2 ROAD. PASS BUSHLANDS AREA. M 124 2207TM20274105164 - HLUHUWE TO MTUBATUBA. PERON HUUHUWE TOWN RIGHT TO R2 ROAD. PASS MICONGE FARM. AND RETURN TON N2 ROAD. PASS BUSHLANA RAD RETURN TOR AND RATE. 124 2207TM2027721046457 - HLUHUWE TO MTUBATUBA. PERON HUUHUWE TOWN RIGHT TO R2 ROAD. PASS MICONGE FARM. AND RETURN TON TAXI RANK AND RETURN TOR TA		Applicant Address: P.O. BOX 599 HLUHLUWE		. TAXI OWNERS ASS.	Applicant: SS ZISONGO ID NO. 6711275394084	3)
 9) Vehicle Type: MINIBUS 10) 1X 15 (SEATED) + 0 (STANDING) 117 Region: UMKHANYAKUDE 128 2027TM21007X10146466 - HUHLUWE TAXI RANK TO HLABISA. 129 FROM HLUHLUWE TAXI RANK TURN RIGHT TO PROCEED TO R22 ROAD PASS MKONGE FARM AND CROSS N2 ROAD PASS TREE LODGE AND TURN RIGHT ONTO PATR ROAD PASS ZIE UNDEN SCHOOL NOCODINI AREA. EZBAVENI TIBBAL PASS KWESAMATHONGA, KWATER HLABISA SHORTAL TO HLABISA TAXI BANK KUBAN RIGHT MTO PROCEED TO R22 ROAD PASS MKONGE FARM AND CROSS WELA RIVER AND RIZIMATENI RIVER FI HLABISA HOSPTAL TO HLABISA TAXI BANK KAND RETURN THE SAME ROUTE. 120 207TM2074410051954 - HLUHLUWE TO MTUBATUBA FROM HLUHLUWE TOWN, TURN RIGHT INTO R22 ROAD, PASS MKONGE FARM, TURN LEFT ONTO N2 ROAD, PASS BUSHLANDS AREA. M CHARTERS CREEK, SINKISHELA AREA, TUNN LEFT ONTO RISI ROAD TO MTUBATUBA TOWN TAXI RANK AND RETURN USING THE SAME 2027TM220741046449 - HLUHLUWE TO MTUBATUBA. 123 2027TM220740146449 - HLUHLUWE TO MTUBATUBA. 124 2027TM22074104649 - HLUHLUWE TOWN LEFT ONTO ROTO ROB ROAD TOM TUBATUBA TOWN TAXI RANK AND RETURN USING THE SAME 2027TM2207210146457 - HLUHLUWE TOM RIGHT INTO R22 ROAD, PASS MKONGE FARM, TURN LEFT ONTO N2 ROAD, PASS BUSHLANDS AREA, M CHARTERS CREEK, SINKISHELA AREA, TUNN LEFT ONTO ROB ROAD TOM TUBATUBA TOWN TAXI RANK AND RETURN USING THE SAME 2027TM2207210146457 - HLUHLUWE TOM NUE TOXI ROAD, PASS MKONGE FARM ND CROSS N2 ROAD PASS TREE LODGE TURN RIGHT ONTO PA75 EROM HLUHLUWE TOWN, TURN ONTO R22 ROAD, TURN RIVET O NOTO ROB ROADS AND REVEN TAXI RANK AND RETURN USING THE SAME 2027TM2207Z10146452 - HLUHLUWE TO MKU2E 125 2027TM2207Z10146454 - NHLWE TO MKU2E 126 2027TM2207Z10146454 - NHLWE TO MKU2E 127 2027TM2207Z10146454 - NHLWE TO MKU2E 128 2027TM2207Z10146454 - NHLWE TO MCU2E 129 2027TM2207Z10146454 - NHLWE TO MKU2E 120 2027TM2207Z10146454 - NHLWE TO MKU2E 120 2027TM2207Z10146454 - NHLWE TO MKU2E 121 2027TM2207Z10146454 - NHLWE TO MKU2E 121 2027TM2207Z1		Existing Licence Holder Address:	6)	BLE		
 FROM HLUHLUWE TAXI RANK TURN RIGHT TO PROCEED TO R22 ROAD PASS MKONGE FARM AND CROSS N2 ROAD PASS TREE LODGE AND TURN RIGHT ONTO P27 SASS MKLWATHI CUNC, PROCEED AND PASS SOKEMONCE STORE CROSS WELA RIVER AND KINAMANEMI NIVER PP LABISA MOSPITAL TO HLABISA TAXI RANK AND RETURN THE SAME ROUTE. 2207TM2207410051854 - HLUHLUWE TO MTUBATUBA CHARTERS CREEK, SHINKISHELA AREA. TURN LEFT NO ROBE ASS MKONGE FARM. TURN LEFT ONTO N2 ROAD, PASS BUSHLANDS AREA. M CHARTERS CREEK, SHINKISHELA AREA. TURN LEFT NO ROBE ADD TO MTUBATUBA CHARTERS CREEK, SHINKISHELA AREA. TURN LEFT NO ROBE ADD TO MTUBATUBA CHARTERS CREEK, SHINKISHELA AREA. TURN LEFT NO ROBE ADD TO MTUBATUBA CHARTERS CREEK, SHINKISHELA AREA. TURN LEFT NO ROBE ADD TO MTUBATUBA CHARTERS CREEK, SHINKISHELA AREA. TURN LEFT NO ROBE ADD TO MTUBATUBA TOWN TAXI RANK AND RETURN USING THE SAM CHARTERS CREEK, SHINKISHELA AREA. TURN LEFT NO ROBE ADD TO MTUBATUBA TOWN TAXI RANK AND RETURN USING THE SAM CHARTERS CREEK, SHINKISHELA AREA. TURN LEFT NO ROBE ADD TO MTUBATUBA TOWN TAXI RANK AND RETURN USING THE SAM CHARTERS CREEK, SHINKISHELA AREA. TURN LEFT NO ROBE ADD TO MTUBATUBA TOWN TAXI RANK AND RETURN USING THE SAM PROM HLUHLUWE TURN RIGHT NO R2 ROAD PASS MKONGE FARM AND CROSS NZ ROAD PASS TREE LODGE TURN RIGHT ON TO P47 ZEFUNDEUN RGODIN AREA ZIBAYEN ITRAEM, MTI WADLANA STORE, EVUKAWE AREA CROSSI WELA RIVER AND PROCEED TURN RIGHT ON MILUWE TURN RIGHT NO R2 ROAD, TURN LEFT ON TO N2 ROAD, PASS NGWEN, MHLOSINGA, BAYALA, TURN RIGHT ONTO TO MKHUET TAXI RANK AND BACK. 2007TM2207710104364 - HULHUWE TO MKUZZE 2007TM2207710104365 - HLUHLUWE TO MKUZZE 2007TM2207710016367 - HULHULUWE TOXI RANK. 2007TM2207710104364 - HULHUWE TOXI RANK. 2007TM2207710104364 - HULHUWE TOXI RANK. 2007TM2207710014364 - HULHUWE TOXI RANK. 2007TM2207710014364 - HULHUWE TOXI RANK. 2007M22077101014464 - HULHUWE TOXI RANK. 2007M22077101014464 - HULHUWE TOXI RANK. 200	ABLE			LICENCE	Vehicle Type: MINIBUS	9)
 AND TURN RIGHT ONTO P475 ROAD PASS ZIEUNDENI SCHOOL NGOODINI AREA, ZUBAVENI TRIBLA, PASS KWESAMATHONGA, KWATEL LEFT ONTO P475 PASS JINUKATHI CURINC, PROCED AND PASS SOKEMBONE STORE CROSS WELA RIVER AND INZIMANENI RIVER PF HLABISA HOSFITAL TO HLABISA TAXI RANK AND RETURN THE SAME ROUTE. 12.2 207TM207410103594 - HULHLUWE TO MTUBATUBA FROM HLUHLUWE TOWN, TURN RIGHT INTO R22 ROAD, PASS MKONGE FARM, TURN LEFT ONTO N2 ROAD, PASS BUSHLANDS AREA, M CHARTENS CHEEK, SMKISHELA AREA, TURN LEFT ONTO RIB ROAD TO MTUBATUBA TOWN TXXI RANK AND RETURN USING THE SAME 12.3 207TM207410104494 - HULHLUWE TO MTUBATUBA. FROM HLUHLUWE TOWN, TURN RIGHT INTO R22 ROAD, PASS MKONGE FARM, TURN LEFT ONTO N2 ROAD, PASS BUSHLANDS AREA, M CHARTENS CHEEK, SMKISHELA AREA, TURN LEFT ONTO RIB ROAD TO MTUBATUBA. 12.4 207TM207710104462 - HULHUWE TURN RIGHT TO R2 ROAD PASS MKONGE FARM, AND CROSS NE ROAD PASS TREE LODE TURN RIGHT ONTO PATS AND RETURN NOROMA TXXI RANK AND RETURN VIGIN TONE PASS TREE LODE TURN RIGHT ONTO PATS ZIEVINDENI NOROMIN ATXI RANK AND RETURN VIGIN ONTO PATS PASS MVULAZI AREA, BHEXIMTHETHWA, IMONA RIVER TO NONGOMA TAXI RANK AND RETURN TO THE SAME ROUTE. 12.5 207TM20771014462 - HULHLUWE TO MKUZE FROM HLUHLUWE TURN, TURN ONTO R22 ROAD, TURN LEFT ONTO N2 ROAD, PASS NGWENI, MHLOSINGA, BAYALA, TURN RIGHT ONTO TAXI RANK AND BACK. 12.6 2027TM207TM00146454 - HULHLUWE TO MKUZE FROM HLUHLUWE TOWN, TURN ONTO R22 ROAD, TURN LEFT ONTO N2 ROAD, PASS NGWENI, MHLOSINGA, BAYALA, TURN RIGHT ONTO TAXI RANK AND BACK. 12.6 2027TM207TM00146454 - NHLWATHI TO HULHLUWE TAXI RANK. 12.6 2027TM207TM00146454 - NHLWATHI TO HULHLUWE TAXI RANK. 12.7 2027TM207TM00146454 - NHLWATHI TO HULHLUWE TAXI RANK. 12.8 2027TM207TM00146454 - NHLWATHI TO HULHLUWE TAXI RANK. 12.9 2027TM207TM00146454 - NHLWATHI TO HULHLUWE TAXI RANK. 12.1 2207TM207TM00146454 - NHLWATHI TO HUL				I RANK TO HLABISA.	2207TM21007X10146456 - HLUHLUWE TAXI RANK	12.1
 FROM HLUHLUWE TOWN, TURN RIGHT INTO R22 ROAD, PASS MKONGE FARM, TURN LEFT ONTO R PAAD, PASS BUSHLANDS AREA. M CHARTERS CREEK, SHIKISHELA AREA, TURN LEFT ONTO REIS ROAD TO MTUBATUBA TOWN TAXI RANK AND RETURN USING THE SAMI 2207TM2207410146449 - HLUHLUWE TO MTUBATUBA. FROM HLUHLUWE TOWN, TURN RIGHT INTO R22 ROAD, PASS MKONGE FARM, TURN LEFT ONTO R PAAD, PASS BUSHLANDS AREA. M CHARTERS CREEK, SHIKISHELA AREA, TURN LEFT ONTO REIS ROAD TO MTUBATUBA TOWN TAXI RANK AND RETURN USING THE SAMI 2207TM2207610146457 - HLUHLUWE TAXI RANK TO NONGOMA TAXI RANK. FROM HLUHLUWE TURN RIGHT TO R22 ROAD PASS MKONGE FARM AND CROSS N2 ROAD PASS TREE LODGE TURN RIGHT ONTO P475 ZIFUNDEIN INGODINI AREA ZIBAYENI THIBAL, MTHWADLANA STORE, EVUKANE AREA CROSS IWELA RIVER AND PROCEED TURN RIGHT ONTO PASS MVULAZI RAREA, BHEKUMITHETHWA, MNONA RIVER TO NONGOMA TAXI RANK AND RETURN TO THE SAME ROUTE. 2207TM22077710146452 - HLUHLUWE TO MKUZE FROM HLUHLUWE TOWN, TURN ONTO R22 ROAD, TURN LEFT ONTO N2 ROAD, PASS NGWENI, MHLOSINGA, BAYALA, TURN RIGHT ONTO TO MKHUZE TAXI RANK AND BACK 2207TM2207TM0051857 - HLUHLUWE TO MKUZE FROM HLUHLUWE TOWN, TURN ONTO R22 ROAD, TURN LEFT ONTO N2 ROAD, PASS NGWENI, MHLOSINGA, BAYALA, TURN RIGHT ONTO TAXI RANK AND BACK. 12.6 2207TM2207TM00146454 - NHLWATHI TO HLUHLUWE TAXI RANK. FROM NHUHLUWE TOWN, TURN ONTO R22 ROAD, TURN LEFT AT NGANWINI ONTO R22 ROAD PASS SIMOLO AREA TREE LODGE UMZINENE RIVE NA ROAD PROCEED AND PASS MKONGE FARM TO HLUHLUWE TAXI RANK. FROM NHUGOROKAZI INTO R22 ROAD PASS TEBHA, MATSHAMHLOPHE, KWESA MATHONGA TURN ONTO P475 PASS ZIBAYENI TRIBAL, N AND PASS ZIEUNDENI MACABUZELA AND TURN LEFT AT NGANWINI ONTO R22 ROAD PASS SIMOLO AREA TREE LODGE UMZINENE RIVE NA ROAD PROCEED AND PASS MKONGE FARM TO HLUHLUWE TAXI RANK AND RETURN. 12.8 2207TM2207TM00146462 - NHUWATHI TO HLUHLUWE TAXI RANK. 2207TM2207TM0	WATEBA AND TURN	ZIBAYENI TRIBAL, PASS KWESAMATHONGA, KWATEBA AI	AREA, EZ BONE STO	ZIEUNDENI SCHOOL NGOODIN PROCEED AND PASS SOKESIN	AND TURN RIGHT ONTO P475 ROAD PASS ZIEUNE LEFT ONTO P475 PASS NHLWATHI CLINIC, PROCE	
 12.3 2207TM2207T410146449 - HLUHLUWE TO MTUBATUBA. 12.4 PROM HLUHLUWE TOWN, TURN RIGHT INTO R22 ROAD, PASS MKONGE FARM, TURN LEFT ONTO N2 ROAD, PASS BUSHLANDS AREA, M CHARTERS CREEK, SNIKISHELA AREA, TURN LEFT ONTO R8 ROAD TO MTUBATUBA TOWN TAXI RANK AND RETURN USING THE SAM 12.4 2207TM22076110146457 - HLUHLUWE TAXI RANK TO NONGOMA TAXI RANK. 12.4 2207TM22076110146457 - HLUHLUWE TAXI RANK TO NONGOMA TAXI RANK. 12.6 TROM HLUHLUWE TURN RIGHT TO R22 ROAD PASS MKONGE FARM AND CROSS N2 ROAD PASS TREE LODGE TURN RIGHT ONTO P475 ZIFUNDENI NGOINN RAFAZ JBAYEN TIRIBAL, MTHWADLANA STORE EVUKANE AREA CROSS IWELA RIVER AND PROCEED TURN RIGHT ROAD PASS MWULAZI AREA, BHEKUMTHETHWA, IMONA RIVER TO NONGOMA TAXI RANK AND RETURN TO THE SAME ROUTE. 12.5 2207TM22077210146452 - HLUHLUWE TO MKUZE 12.6 FROM HLUHLUWE TOWN, TURN ONTO R22 ROAD, TURN LEFT ONTO N2 ROAD, PASS NGWENI, MHLOSINGA, BAYALA, TURN RIGHT ONTO TOMKHUZE TAXI RANK AND BACK. 12.6 TROM HLUHLUWE TOWN, TURN ONTO R22 ROAD, TURN LEFT ONTO N2 ROAD, PASS NGWENI, MHLOSINGA, BAYALA, TURN RIGHT ONTO TAXI RANK AND BACK. 12.7 2207TM2207TM00051957 - HLUHLUWE TO MKUZE 12.7 207TM2207TM00144645 - NHLWATHI TO HLUHLUWE TAXI RANK. 12.7 207TM2207TM00144645 - NHLWATHI TO HLUHLUWE TAXI RANK. 12.8 PROM NHLWATHI CLINIC P451 ROAD PASS TEBHA, MATSHAMHLOPHE, KWESA MATHONGA TURN ONTO P475 PASS ZIBAYENI TRIBAL, N AND PASS ZIPUNDENI MACABUZELA AND TURN LEFT AT INGANIWI ONTO R22 ROAD PASS SIMOLO AREA TREE LODGE UMZINENE RIVE NZ RANK AND BACK. 12.8 207TM2207TM00144646 - NHLWATHI TO HLUHLUWE TAXI RANK. 12.9 207TM2207TM00144646 - NHUWATHI CO HLUHLUWE TAXI RANK AND RETURN. 12.10 KZINRGBCGNINTI ARANG PARS TO HLUHLUWE TAXI RANK AND RETURN. 12.11 KLWER KWARASA FARM, FALSE BAY TO HLUHLUWE TAXI RANK. 12.12 FROM HLUHLUWE TAXI RANK TURN RIGHT INTO R22 ROAD PASS MKONGO FARM CROSS NZ ROAD MACA				TO R22 ROAD, PASS MKONGE F	FROM HLUHLUWE TOWN, TURN RIGHT INTO R22	12.2
 12.4 2207TM22078I10146457 - HLUHLUWE TAXI RANK TO NONGOMA TAXI RANK. 12.6 FROM HLUHLUWE TURN RIGHT TO P22 ROAD PASS MKONGE FARM AND CROSS N2 ROAD PASS TREE LODGE TURN RIGHT ONTO P475 ZIEUNDENI RIGOLTI NERA ZIBAVENI TRIBAL. MTHAVDLANA STORE. EVUKANE AREA CROSS IWELA RIVETA ND PROCEED TURN RIGHT ONTO P475 ROAD PASS MVULAZI AREA, BHEKUMTHETHWA, IMONA RIVER TO NONGOMA TAXI RANK AND RETURN TO THE SAME ROUTE. 12.5 2207TM22077Z10146452 - HLUHLUWE TO MKUZE FROM HLUHLUWE TOWN, TURN ONTO R22 ROAD, TURN LEFT ONTO N2 ROAD, PASS NGWENI, MHLOSINGA, BAYALA, TURN RIGHT ONTO TO MKHUZE TAXI RANK AND BACK 12.6 2207TM2207TM0051967 - HLUHLUWE TO MKUZE FROM HLUHLUWE TOWN, TURN ONTO R22 ROAD, TURN LEFT ONTO N2 ROAD, PASS NGWENI, MHLOSINGA, BAYALA, TURN RIGHT ONTO TAXI RANK AND BACK 12.7 2207TM2207TM00146454 - NHLUHLUWE TO MKUZE FROM HLUHLUWE TOWN, TURN ONTO R22 ROAD, TURN LEFT ONTO N2 ROAD, PASS NGWENI, MHLOSINGA, BAYALA, TURN RIGHT ONTO TAXI RANK AND BACK. 12.7 2207TM2207TM00146454 - NHLWATHI TO HLUHLUWE TAXI RANK. FROM NHLWATH CLINC PAST BOAD PASS TEBHA, MATSHAMHLOPHE, KWESA MATHONGA TURN ONTO P475 PASS ZIBAYENI TRIBAL N AND PASS ZIFUNDENI MACABUZELA AND TURN LEFT AT INGANINI ONTO R22 ROAD PASS SIMOLO AREA TREE LODGE UMZINENE RIVE N2 ROAD PASS SIMOLO AND CR52 SIMOLO AREA TREE LODGE UMZINENE RIVE N2 ROAD PASS MACINGE FARM TO HLUHLUWE TAXI RANK FROM MILVATH CLINC PAST BOAD PASS KWAGIBA SCHOOL, EMADOLWENI KWAMDUKU AREA, MAKHASA TRIBAL, PROCEED AND PASS MICHORE FARM TO HLUHLUWE TAXI RANK. FROM MINOBOKAZI INTO R22 ROAD PASS KWAGIBA SCHOOL, EMADOLWENI KWAMDUKU AREA, MAKHASA TRIBAL, PROCEED AND PASS MAZINA AND RETURN TO THE SAME ROUTE. 12.9 2207TM2207TM00146463 - NOMPONDO TO HLUHLUWE TAXI RANK. FROM MINOBOKAZI INTO R22 ROAD PASS KWAGIBA SCHOOL, EMADOLWENI KWAMDUKU AREA, MAKHASA TRIBAL, PROCEED AND PASS MAZINYWENI, KWABHEJANE, MSA KWASIMOLO AND CROSS MANDON TO RE2 ROAD PROCEED AND PASS MAZINYWENI, KWABHEJANE, MAK MA	REA, MFEKAYI,	2207TM22074410146449 - HLUHLUWE TO MTUBATUBA. FROM HLUHLUWE TOWN, TURN RIGHT INTO R22 ROAD, PASS MKONGE FARM, TURN LEFT ONTO N2 ROAD, PASS BUSHLANDS AREA, MFEKAYI,				12.3
 FROM HLUHLUWE TURN RIGHT TO R22 ROAD PASS MKONGE FARM AND CROSS N2 ROAD PASS TREE LODGE TURN RIGHT ONTO P475 ZIFUNDENI NGODINI AREA ZIBAYENI TRIBAL, MTHWADLANA STORE, EVUKANE AREA CROSS IWELA RIVER AND PROCEED TURN RIGHT ROAD PASS MYULAZI AREA, BHEKUMTHETTWA, IMONA RIVER TO NONGOMA TAXI RANK AND RETURN TO THE SAME ROUTE. 2207TM22077Z10146452 - HLUHLUWE TO MKUZE FROM HLUHLUWE TOWN, TURN ONTO R22 ROAD, TURN LEFT ONTO N2 ROAD, PASS NGWENI, MHLOSINGA, BAYALA, TURN RIGHT ONTO TO MKHUZE TAXI RANK AND BACK 2207TM2207TM00051957 - HLUHLUWE TO MKUZE FROM HLUHLUWE TOWN, TURN ONTO R22 ROAD, TURN LEFT ONTO N2 ROAD, PASS NGWENI, MHLOSINGA, BAYALA, TURN RIGHT ONTO TAXI RANK AND BACK 2207TM2207TM00146454 - NHLWATHI TO HLUHLUWE TAXI RANK. FROM MHLWATHI CLINIC P451 ROAD PASS TEBHA, MATSHAMHLOPHE, KWESA MATHONGA TURN ONTO P475 PASS ZIBAYENI TRIBAL N AND PASS ZIFUNDENI MACABUZEL AND TURN LEFT AT INGANINI ONTO R22 ROAD PASS SIMOLO AREA TREE LODGE UMZINENE RIVE N2 ROAD PROCEED AND PASS MKONGE FARM TO HLUHLUWE TAXI RANK 2207TM2207TM00146462 - MNQOBOKAZI TO HLUHLUWE TAXI RANK FROM MNCOBOKAZI INTO R22 ROAD PASS KWAGIBA SCHOOL, EMADOLWENI KWAMDUKU AREA, MAKHASA TRIBAL, PROCEED AND PASS MKONGE FARM TO HLUHLUWE TAXI RANK FROM NOMPONDO STORE ONTO D856 PASS NCEMANE TURN ONTO R22 ROAD PROCEED AND PASS MAZINYWENI, KWABHEJANE, MAG KWASIMOLO AND CROSS UM ZINENE RIVER PASS TREUDE LODGE AND CROSS N2 ROAD MKONGE FARM TO HLUHLUWE AXI RANK FROM NOMPONDO STORE ONTO D856 PASS NCEMANE TURN ONTO R22 ROAD PROCEED AND PASS MAZINYWENI, KWABHEJANE, MAG KWASIMOLO AND CROSS UM ZINENE RIVER PASS STELE LODGE AND CROSS N2 ROAD MKONGE FARM TO HLUHLUWE AND RETURN TO ROUTE. 12.10 KZNNRCBC601NS114874 - HLUHLUWE TO NAKHOWE FROM HLUHLUWE TAXI RANK TURN RIGHT INTO DESS PASS NCEMANE TURN ONTO R22 ROAD PROCEED AND PASS MAZINYENI, KWABHEJANE, MAG KWASIMOLO AND CROSS UM ZINENE RIVER PASS STELE	E SAME ROUTE.	JBA TOWN TAXI RANK AND RETURN USING THE SAME RC				12.4
 12.5 2207TM22077Z10146452 - HLUHLUWE TO MKUZE FROM HLUHLUWE TOWN, TURN ONTO R22 ROAD, TURN LEFT ONTO N2 ROAD, PASS NGWENI, MHLOSINGA, BAYALA, TURN RIGHT ONTO TO MKHUZE TAXI RANK AND BACK 12.6 2207TM2207TM00019597 - HLUHLUWE TO MKUZE FROM HLUHLUWE TOWN, TURN ONTO R22 ROAD, TURN LEFT ONTO N2 ROAD, PASS NGWENI, MHLOSINGA, BAYALA, TURN RIGHT ONTO TAXI RANK AND BACK 12.7 2207TM2207TM00146454 - NHLWATHI TO HLUHLUWE TAXI RANK. FROM NHLWATHI CLINIC P451 ROAD PASS TEBHA, MATSHAMHLOPHE, KWESA MATHONGA TURN ONTO P475 PASS ZIBAYENI TRIBAL, N AND PASS ZIFUNDENI MACABUZELA AND TURN LEFT AT NGANWINI ONTO R22 ROAD PASS SIMOLO AREA TREE LODGE UMZINENE RIVE N2 ROAD PROCEED AND PASS MKONGE FARM TO HLUHLUWE TAXI RANK AND RETURN. 12.8 2207TM2207TM00146462 - MNQOBOKAZI TO HLUHLUWE TAXI RANK AND RETURN. 12.8 2207TM2207TM00146463 - NOMPONDO TO HLUHLUWE TAXI RANK FROM MNQOBOKAZI INTO R22 ROAD PASS KWAGIBA SCHOOL, EMADOLWENI KWAMDUKU AREA, MAKHASA TRIBAL, PROCEED AND PASS RIVER, KWAKAAS FARM, FALSE BAY TO HLUHLUWE TAXI RANK FROM NMOODBO STORE ONTO D856 PASS NCEMANE TURN ONTO R22 ROAD PROCEED AND PASS MAZINYWENI, KWABHEJANE, MGA KWASIMOLO AND CROSS UM ZINENE RIVER PASS TREE LODGE AND CROSS N2 ROAD MKONGE FARM TO HLUHLUWE AND RETURN TO ROUTE. 12.10 KZNINRCBC601NS114874 - HLUHLUWE TO MAKHOWE FROM HLUHLUWE TAXI RANK TURN RIGHT INTO R22 ROAD PASS MKHONGO FARM CROSS N2 PASS THREE LODGE, PASS MZINENE RIV RIGHT INTO P470 PAS ECHIBINI CHURCH, PASS HUHLUWE PRIMARY SCHOOD PICK AND DROP, TURN RIGHT INTO MAKHOWE PICK AND DROP AND R THE SAME ROUTE TO HLUHLUWE TO MAKHOWE FROM HLUHLUWE TAXI RANK. TURN RIGHT INTO R22 ROAD PASS MKHONGO FARM CROSS N2 PASS THREE LODGE, PASS MZINENE RIV RIGHT INTO D475 PASS ECHIBINI CHURCH, PASS HUHLUWE PRIMARY SCHOOL PICK AND DROP, TURN RIGHT INTO MAKHOWE PICK AND DROP AND R THE SAME ROUTE TO HLUHLUWE TO NIBLEA FROM HLUHLUWE TAXI RANK. TURN LEFT INTO MAIN ROAD AND TURN LEFT INTO R22 TURN LEFT ON THE CIRCLE PASS MULIN		EA CROSS IWELA RIVER AND PROCEED TURN RIGHT ONT	CROSS N2 ANE ARE	DAD PASS MKONGE FARM AND AL, MTHWADLANA STORE, EVU	FROM HLUHLUWE TURN RIGHT TO R22 ROAD PAS ZIFUNDENI NGODINI AREA ZIBAYENI TRIBAL, MTH	
 TO MKHUZE TAXI RANK AND BACK 12.6 2207TM2207TM0005157 - HLUHLUWE TO MKUZE FROM HLUHLUWE TOWN, TURN ONTO R22 ROAD, TURN LEFT ONTO N2 ROAD, PASS NGWENI, MHLOSINGA, BAYALA, TURN RIGHT ONTO TAXI RANK AND BACK. 12.7 2207TM2007TM00146454 - NHLWATHI TO HLUHLUWE TAXI RANK. 12.8 2207TM2207TM00146454 - NHLWATHI TO HLUHLUWE TAXI RANK. 12.8 207TM2207TM00146462 - MNQOBOKA2I TO HLUHLUWE TAXI RANK. AND PASS ZIFUNDENI MACABUZELA AND TURN LEFT AT NGANWINI ONTO R22 ROAD PASS SIMOLO AREA TREE LODGE UMZINENE RIVE N2 ROAD PROCEED AND PASS MKONGE FARM TO HLUHLUWE TAXI RANK AND RETURN. 12.8 2207TM2207TM00146462 - MNQOBOKA2I TO HLUHLUWE TAXI RANK AND RETURN. 12.8 2207TM2207TM00146463 - MNQOBOKAZI TO HLUHLUWE TAXI RANK FROM MNQOBOKAZI INTO R22 ROAD PASS KWAGIBA SCHOOL, EMADOLWENI KWAMDUKU AREA, MAKHASA TRIBAL, PROCEED AND PAS RIVER, KWAKAAS FARM, FALSE BAY TO HLUHLUWE TOWN AND RETURN TO THE SAME ROUTE. 12.9 2207TM2207TM00146463 - NOMPONDO TO HLUHLUWE TAXI RANK. FROM NOMPONDO STORE ONTO DS6P PASS NCEMANE TURN ONTO R22 ROAD PROCEED AND PASS MAZINYWENI, KWABHEJANE, MGA RUVER, KWAKIAOS GNOS UM ZINENE RIVER PASS TREE LODGE AND CROSS N2 ROAD MKONGE FARM TO HLUHLUWE AND RETURN TO ROUTE. 12.10 KZINRCBC601NS114874 - HLUHLUWE TO MAKHOWE FROM HLUHLUWE TAXI RANK TURN RIGHT INTO P22 ROAD PASS MKHONGO FARM CROSS N2 PASS THREE LODGE, PASS MZINENE RIV. RIGHT INTO PA70 PAS ECHIBIN CHURCH, PASS HLUHLUWE PRIMARY SCHOOL PICK AND DROP TURN RIGHT INTO D1917 GO STARIGH ZINTAMBENE SCHOOL, THE ROAD IS LIKE A CIRCLE UNTIL YOU JOINT P470 AGAIN TURN LEFT INTO MAKHOWE PICK AND DROP PASS KASI FARM, PASS I TURN RIGHT INTO D475 PASS MULVU CINIC STRAIGHT PICK AND DROP PASS MKONGE FARM CROSS N2 ROAS MKONGE FARM CROSS N2 ROAS MKANGWE FIRAM, PASS I TURN RIGHT INTO D675 PASS MULVU CINIC STRAIGHT PICK AND DROP PASS SMKONGE FARM CROSS N2 ROAD, TREE L TURN RIGHT INTO D675 PASS MULVU CLINIC STRAIGHT PICK AND DROP PASS MKON						12.5
 12.6 2207TM2207TM00051957 - HLUHLUWE TO MKUZE FROM HLUHLUWE TOWN, TURN ONTO R22 ROAD, TURN LEFT ONTO N2 ROAD, PASS NGWENI, MHLOSINGA, BAYALA, TURN RIGHT ONTO TAXI RANK AND BACK. 12.7 2207TM2207TM00146454 - NHLWATHI TO HLUHLUWE TAXI RANK. FROM NHLWATHI CLINIC P451 ROAD PASS TEBHA, MATSHAMHLOPHE, KWESA MATHONGA TURN ONTO P475 PASS ZIBAYENI TRIBAL, N AND PASS ZIFUNDENI MACABUZELA AND TURN LEFT AT NGANWINI ONTO R22 ROAD PASS SIMOLO AREA TREE LODGE UMZINENE RIVE N2 ROAD PROCEED AND PASS MKONGE FARM TO HLUHLUWE TAXI RANK AND RETURN. 12.8 2207TM2207TM00146462 - NNQOBOKAZI TO HLUHLUWE TAXI RANK FROM MNQOBOKAZI INTO R22 ROAD PASS KWAGIBA SCHOOL, EMADOLWENI KWAMDUKU AREA, MAKHASA TRIBAL, PROCEED AND PAS RIVER, KWAKAAS FARM, FALSE BAY TO HLUHLUWE TAXI RANK. FROM NOMPONDO STORE ONTO D856 PASS NCEMARE TURN ONTO R22 ROAD PROCEED AND PASS MAZINYWENI, KWABHEJANE, MGA KWASIMOLO AND CROSS UM ZINENE RIVER PASS TREE LODGE AND CROSS N2 ROAD MKONGE FARM TO HLUHLUWE AND RETURN TO ROUTE. 12.10 KZINNRCBC601NS114874 - HLUHLUWE TO MAKHOWE FROM HLUHLUWE TAXI RANK TURN RIGHT INTO R22 ROAD PASS MKHONGO FARM CROSS N2 PASS THREE LODGE, PASS MZINENE RIVER ROUTE. 12.11 KZINNRCBC601NS114874 - HLUHLUWE TO MAKHOWE FROM HLUHLUWE TAXI RANK TURN RIGHT INTO R22 ROAD PASS MKHONGO FARM CROSS N2 PASS THREE LODGE, PASS MZINENE RIVER RIGHT INTO P470 PAS ECHIBINI CHURCH, PASS HLUHLUWE PRIMARY SCHOOL PICK AND DROP, TURN RIGHT INTO D1917 GO STRAIGH THE SAME ROUTE TO HLUHLUWE TO MAKHOWE 12.11 KZINNRCBC601NS114874 - HLUHLUWE TO MIBLA FROM HLUHLUWE TAXI RANK TURN LEFT INTO MAIN ROAD AND TURN LEFT INTO R22 TURN LEFT INTO MAKHOWE PICK AND DROP AND R THE SAME ROUTE TO HLUHLUWE TO NIBELA FROM HLUHLUWE TAXI RANK TURN LEFT INTO MAIN ROAD AND TURN LEFT INTO R22 TURN USING THE SAME ROUTE. 12.12 KZNNRCBC601NS114936 - HLUHLUWE TO GABADELA FROM HLUHLUWE TAXI RANK TURN LEFT INTO MAIN ROAD AND TURN RIGHT PICK AND DROP PASS KASI FARM, PASS I T	T ONTO ROAD	SS NGWENI, MHLOSINGA, BAYALA, TURN RIGHT ONTO	DAD, PAS	2 ROAD, TURN LEFT ONTO N2 F		
 FROM NIHLWATHI CLINIC P451 ROAD PASS TEBHA, MATSHAMHLOPHE, KWESA MATHONGA TURN ONTO P475 PASS ZIBAYENI TRIBAL, N AND PASS ZIFUNDENI MACABUZELA AND TURN LEFT AT NGANWINI ONTO R22 ROAD PASS SIMOLO AREA TREE LODGE UMZINENE RIVE N2 ROAD PROCEED AND PASS MKONGE FARM TO HLUHLUWE TAXI RANK AND RETURN. 2207TM2207TM00146462 - MNQOBOKAZI TO HLUHLUWE TAXI RANK AND RETURN. 2207TM2207TM00146462 - MNQOBOKAZI TO HLUHLUWE TAXI RANK FROM MNQOBOKAZI INTO R22 ROAD PASS KWAGIBA SCHOOL, EMADOLWENI KWAMDUKU AREA, MAKHASA TRIBAL, PROCEED AND PAS RIVER, KWAKAAS FARM, FALSE BAY TO HLUHLUWE TOWN AND RETURN TO THE SAME ROUTE. 2207TM2207TM00146463 - NOMPONDO TO HLUHLUWE TOWN AND RETURN TO THE SAME ROUTE. 2207TM2207TM00146463 - NOMPONDO TO HLUHLUWE TAXI RANK. FROM NOMPONDO STORE ONTO D856 PASS NCEMANE TURN ONTO R22 ROAD PROCEED AND PASS MAZINYWENI, KWABHEJANE, MGA KWASIMOLO AND CROSS UM ZINENE RIVER PASS TREE LODGE AND CROSS N2 ROAD MKONGE FARM TO HLUHLUWE AND RETURN TO ROUTE. 12.10 KZNNRCBC601NS114874 - HLUHLUWE TO MAKHOWE FROM HLUHLUWE TAXI RANK TURN RIGHT INTO R22 ROAD PASS MKHONGO FARM CROSS N2 PASS THREE LODGE, PASS MZINENE RIVE RIGHT INTO P470 PAS ECHIBINI CHURCH, PASS HLUHLUWE PRIMARY SCHOOL PICK AND DROP, TURN RIGHT INTO D1917 GO STRAIGHT ZINTAMBENE SCHOOL, THE ROAD IS LIKE A CIRCLE UNTIL YOU JOINT P470 AGAIN TURN LEFT INTO MAKHOWE PICK AND DROP AND R THE SAME ROUTE TO HLUHLUWE TAXI RANK. 12.11 KZNNRCBC601NS114905 - HLUHLUWE TO NIBELA FROM HLUHLUWE TAXI RANK TURN LEFT INTO MAIN ROAD AND TURN LEFT INTO R22 TURN LEFT ON THE CIRCLE PASS BUILD IT SHOP RIGHT AND PROCEED WITH R22, PASS RALIWAY LINE, PASS UMZINENE RIVER GO STRAIGHT PICK AND DROP PASS KASI FARM, PASS I TURN RIGHT INTO D675 PASS MDUKU CLINIC STRAIGHT PICK AND DROP AND RETURN USING THE SAME ROUTE. 12.12 KZNNRCBC601NS114936 - HLUHLUWE TO GABADELA FROM HLUHLUWE TAXI RANK TURN LEFT INTO MAIN ROAD AND TURN RIGHT INTO R22 PASS MKONGE FARM	T ONTO TO MKHUZE	SS NGWENI, MHLOSINGA, BAYALA, TURN RIGHT ONTO TO	DAD, PAS		2207TM2207TM00051957 - HLUHLUWE TO MKUZE FROM HLUHLUWE TOWN, TURN ONTO R22 ROAD,	12.6
 AND PASS ZIFUNDENI MACABUZELA AND TURN LEFT AT NGANWINI ONTO R22 ROAD PASS SIMOLO AREA TREE LODGE UMZINENE RIVE N2 ROAD PROCEED AND PASS MKONGE FARM TO HLUHLUWE TAXI RANK AND RETURN. 2207TM2207TM00146462 - MNQOBOKAZI TO HLUHLUWE TAXI RANK FROM MNQOBOKAZI INTO R22 ROAD PASS KWAGIBA SCHOOL, EMADOLWENI KWAMDUKU AREA, MAKHASA TRIBAL, PROCEED AND PAS RIVER, KWAKAAS FARM, FALSE BAY TO HLUHLUWE TOWN AND RETURN TO THE SAME ROUTE. 2207TM2207TM00146463 - NOMPONDO TO HLUHLUWE TOWN AND RETURN TO THE SAME ROUTE. 2207TM2207TM00146463 - NOMPONDO TO HLUHLUWE TAXI RANK. FROM NOMPONDO STORE ONTO D856 PASS NCEMANE TURN ONTO R22 ROAD PROCEED AND PASS MAZINYWENI, KWABHEJANE, MGA KWASIMOLO AND CROSS UM ZINENE RIVER PASS TREE LODGE AND CROSS N2 ROAD MKONGE FARM TO HLUHLUWE AND RETURN TO ROUTE. KZNNRCBC601NS114874 - HLUHLUWE TO MAKHOWE FROM HLUHLUWE TAXI RANK TURN RIGHT INTO R22 ROAD PASS MKHONGO FARM CROSS N2 PASS THREE LODGE, PASS MZINENE RIV RIGHT INTO P470 PAS ECHIBINI CHURCH, PASS HLUHLUWE PRIMARY SCHOOL PICK AND DROP, TURN RIGHT INTO D1917 GO STRAIGHT ZINTAMBENE SCHOOL, THE ROAD IS LIKE A CIRCLE UNTIL YOU JOINT P470 AGAIN TURN LEFT INTO MAKHOWE PICK AND DROP AND R THE SAME ROUTE TO HLUHLUWE TO NIBELA FROM HLUHLUWE TAXI RANK, TURN LEFT INTO MAIN ROAD AND TURN LEFT INTO R22 TURN LEFT ON THE CIRCLE PASS BUILD IT SHOP RIGHT AND PROCEED WITH R22, PASS RAILWAY LINE, PASS UMZINENE RIVER GO STRAIGHT PICK AND DROP PASS KASI FARM, PASS I TURN RIGHT INTO D675 PASS MDUKU CLINIC STRAIGHT PICK AND DROP AND RETURN USING THE SAME ROUTE. KZINNRCBC601NS114936 - HLUHLUWE TO GABADELA FROM HLUHLUWE TAXI RANK TURN LEFT INTO MAIN ROAD AND TURN RIGHT INTO R22 PASS MKONGE FARM CROSS N2 ROAD, TREE LI TURN RIGHT ON TOP 470 ROAD PICK UP AND DROP PASSENGERS PASS ECHIBINI CHURCH PROCEED PASS UMZINENE RIVER, HLUHLU SCHOOL, PASS EMAKHOWE CLINIC EMAKHOWE STORE, PICK AND DROP PROCEED TO GABADELA PRIMARY SCHOOL AND RETURN TO ROUTE TO HLUHLUWE TAXI				ILUHLUWE TAXI RANK.	2207TM2207TM00146454 - NHLWATHI TO HLUHLUV	12.7
FROM MNQOBOKAZI INTO R22 ROAD PASS KWAGIBA SCHOOL, EMADOLWENI KWAMDUKU AREA, MAKHASA TRIBAL, PROCEED AND PAS RIVER, KWAKAAS FARM, FALSE BAY TO HLUHLUWE TOWN AND RETURN TO THE SAME ROUTE. 12.9 2207TM2207TM00146463 - NOMPONDO TO HLUHLUWE TAXI RANK. FROM NOMPONDO STORE ONTO D856 PASS NCEMANE TURN ONTO R22 ROAD PROCEED AND PASS MAZINYWENI, KWABHEJANE, MGA KWASIMOLO AND CROSS UM ZINENE RIVER PASS TREE LODGE AND CROSS N2 ROAD MKONGE FARM TO HLUHLUWE AND RETURN TO ROUTE. 12.10 KZNNRCBC601NS114874 - HLUHLUWE TO MAKHOWE FROM HLUHLUWE TAXI RANK TURN RIGHT INTO R22 ROAD PASS MKHONGO FARM CROSS N2 PASS THREE LODGE, PASS MZINENE RIV RIGHT INTO P470 PAS ECHIBINI CHURCH, PASS HLUHLUWE PRIMARY SCHOOL PICK AND DROP, TURN RIGHT INTO D1917 GO STRAIGH ZINTAMBENE SCHOOL, THE ROAD IS LIKE A CIRCLE UNTIL YOU JOINT P470 AGAIN TURN LEFT INTO MAKHOWE PICK AND DROP AND R THE SAME ROUTE TO HLUHLUWE TAXI RANK. 12.11 KZNNRCBC601NS114905 - HLUHLUWE TO NIBELA FROM HLUHLUWE TAXI RANK TURN LEFT INTO MAIN ROAD AND TURN LEFT INTO R22 TURN LEFT ON THE CIRCLE PASS BUILD IT SHOP RIGHT AND PROCEED WITH R22, PASS RAILWAY LINE, PASS UMZINENE RIVER GO STRAIGHT PICK AND DROP PASS KASI FARM, PASS I TURN RIGHT INTO D675 PASS MDUKU CLINIC STRAIGHT PICK AND DROP AND RETURN USING THE SAME ROUTE. 12.12 KZNNRCBC601NS114936 - HLUHLUWE TO GABADELA FROM HLUHLUWE TAXI RANK TURN LEFT INTO MAIN ROAD AND TURN RIGHT INTO R22 PASS MKONGE FARM CROSS N2 ROAD, TREE LI TURN RIGHT ON TOP 470 ROAD PICK UP AND DROP PASSENGERS PASS ECHIBINI CHURCH PROCEED PASS UMZINENE RIVER, HLUHLU SCHOOL, PASS EMAKHOWE CLINIC EMAKHOWE STORE, PICK AND DROP PROCEED TO GABADELA PRIMARY SCHOOL AND RETURN TO ROUTE TO HLUHLUWE TAXI RANK.		FROM NHLWATHI CLINIC P451 ROAD PASS TEBHA, MATSHAMHLOPHE, KWESA MATHONGA TURN ONTO P475 PASS ZIBAYENI TRIBAL, NGODINI ARI AND PASS ZIFUNDENI MACABUZELA AND TURN LEFT AT NGANWINI ONTO R22 ROAD PASS SIMOLO AREA TREE LODGE UMZINENE RIVER AND CRO N2 ROAD PROCEED AND PASS MKONGE FARM TO HLUHLUWE TAXI RANK AND RETURN.				
RIVER, KWÄKAAS FARM, FALSE BAY TO HLUHLUWE TOWN AND RETURN TO THE SAME ROUTE. 12.9 2207TM2207TM00146463 - NOMPONDO TO HLUHLUWE TAXI RANK. FROM NOMPONDO STORE ONTO D856 PASS NCEMANE TURN ONTO R22 ROAD PROCEED AND PASS MAZINYWENI, KWABHEJANE, MGA KWASIMOLO AND CROSS UM ZINENE RIVER PASS TREE LODGE AND CROSS N2 ROAD MKONGE FARM TO HLUHLUWE AND RETURN TO ROUTE. 12.10 KZNNRCBC601NS114874 - HLUHLUWE TO MAKHOWE FROM HLUHLUWE TAXI RANK TURN RIGHT INTO R22 ROAD PASS MKHONGO FARM CROSS N2 PASS THREE LODGE, PASS MZINENE RIV. RIGHT INTO P470 PAS ECHIBINI CHURCH, PASS HLUHLUWE PRIMARY SCHOOL PICK AND DROP, TURN RIGHT INTO D1917 GO STRAIGH ZINTAMBENE SCHOOL, THE ROAD IS LIKE A CIRCLE UNTIL YOU JOINT P470 AGAIN TURN LEFT INTO MAKHOWE PICK AND DROP AND R THE SAME ROUTE TO HLUHLUWE TO NIBELA FROM HLUHLUWE TAXI RANK TURN LEFT INTO MAIN ROAD AND TURN LEFT INTO R22 TURN LEFT ON THE CIRCLE PASS BUILD IT SHOP RIGHT AND PROCEED WITH R22, PASS RAILWAY LINE, PASS UMZINENE RIVER GO STRAIGHT PICK AND DROP PASS KASI FARM, PASS I TURN RIGHT INTO D675 PASS MDUKU CLINIC STRAIGHT PICK AND DROP AND RETURN USING THE SAME ROUTE. 12.12 KZNNRCBC601NS114936 - HLUHLUWE TO GABADELA FROM HLUHLUWE TAXI RANK TURN LEFT INTO MAIN ROAD AND TURN RIGHT INTO R22 PASS MKONGE FARM CROSS N2 ROAD, TREE LO TURN RIGHT INTO P470 ROAD PICK UP AND DROP PASSENGERS PASS ECHIBINI CHURCH PROCEED TASS UMZINENE RIVER, HLUHLU SCHOOL, PASS EMAKHOWE CUNC CINIC STRAIGHT PICK AND DROP PROCEED TO GABADELA PRIMARY SCHOOL AND RETURN TO ROUTE TO HLUHLUWE TAXI RANK.				O HLUHLUWE TAXI RANK	2207TM2207TM00146462 - MNQOBOKAZI TO HLUH	12.8
 FROM NOMPONDO STORE ONTO D856 PASS NCEMANE TURN ONTO R22 ROAD PROCEED AND PASS MAZINYWENI, KWABHEJANE, MGA KWASIMOLO AND CROSS UM ZINENE RIVER PASS TREE LODGE AND CROSS N2 ROAD MKONGE FARM TO HLUHLUWE AND RETURN TO ROUTE. 12.10 KZNNRCBC601NS114874 - HLUHLUWE TO MAKHOWE FROM HLUHLUWE TAXI RANK TURN RIGHT INTO R22 ROAD PASS MKHONGO FARM CROSS N2 PASS THREE LODGE, PASS MZINENE RIV. RIGHT INTO P470 PASS ECHIBINI CHURCH, PASS HLUHLUWE PRIMARY SCHOOL PICK AND DROP, TURN RIGHT INTO D1917 GO STRAIGHT ZINTAMBENE SCHOOL, THE ROAD IS LIKE A CIRCLE UNTIL YOU JOINT P470 AGAIN TURN RIGHT INTO D1917 GO STRAIGHT ZINTAMBENE SCHOOL, THE ROAD IS LIKE A CIRCLE UNTIL YOU JOINT P470 AGAIN TURN RIGHT INTO D1917 GO STRAIGHT ZINTAMBENE SCHOOL, THE ROAD IS LIKE A CIRCLE UNTIL YOU JOINT P470 AGAIN TURN LEFT INTO MAKHOWE PICK AND DROP AND R THE SAME ROUTE TO HLUHLUWE TAXI RANK. 12.11 KZNNRCBC601NS114905 - HLUHLUWE TO NIBELA FROM HLUHLUWE TAXI RANK TURN LEFT INTO MAIN ROAD AND TURN LEFT INTO R22 TURN LEFT ON THE CIRCLE PASS BUILD IT SHOP RIGHT INTO D675 PASS MDUKU CLINIC STRAIGHT PICK AND DROP AND RETURN USING THE SAME ROUTE. 12.12 KZNNRCBC601NS114936 - HLUHLUWE TO GABADELA FROM HLUHLUWE TAXI RANK TURN LEFT INTO MAIN ROAD AND TURN RIGHT INTO R22 PASS MKONGE FARM CROSS N2 ROAD, TREE LITURN RIGHT ON TOP 470 ROAD PICK UP AND DROP PASSENGERS PASS ECHIBINI CHURCH PROCEED PASS UMZINENE RIVER, HLUHLU SCHOOL, PASS EMAKHOWE CLINICE CMAKHOWE STORE, PICK AND DROP PROCEED TO GABADELA PRIMARY SCHOOL AND RETURN TO ROUTE TO HLUHLUWE TAXI RANK. 	ND PASS ISIBHIAYI					
 KWASIMOLO AND CROSS UM ZINENE RIVER PASS TREE LODGE AND CROSS N2 ROAD MKONGE FARM TO HLUHLUWE AND RETURN TO ROUTE. 12.10 KZNNRCBC601NS114874 - HLUHLUWE TO MAKHOWE FROM HLUHLUWE TAXI RANK TURN RIGHT INTO R22 ROAD PASS MKHONGO FARM CROSS N2 PASS THREE LODGE, PASS MZINENE RIV RIGHT INTO P470 PAS ECHIBINI CHURCH, PASS HLUHLUWE PRIMARY SCHOOL PICK AND DROP, TURN RIGHT INTO D1917 GO STRAIGH ZINTAMBENE SCHOOL, THE ROAD IS LIKE A CIRCLE UNTIL YOU JOINT P470 AGAIN TURN LEFT INTO MAKHOWE PICK AND DROP AND R THE SAME ROUTE TO HLUHLUWE TAXI RANK. 12.11 KZNNRCBC601NS114905 - HLUHLUWE TO NIBELA FROM HLUHLUWE TAXI RANK TURN LEFT INTO MAIN ROAD AND TURN LEFT INTO R22 TURN LEFT ON THE CIRCLE PASS BUILD IT SHOP RIGHT AND PROCEED WITH R22, PASS RAILWAY LINE, PASS UMZINENE RIVER GO STRAIGHT PICK AND DROP PASS KASI FARM, PASS I TURN RIGHT INTO D675 PASS MDUKU CLINIC STRAIGHT PICK AND DROP AND RETURN USING THE SAME ROUTE. 12.12 KZNNRCBC601NS114936 - HLUHLUWE TO GABADELA FROM HLUHLUWE TAXI RANK TURN LEFT INTO MAIN ROAD AND TURN RIGHT INTO R22 PASS MKONGE FARM CROSS N2 ROAD, TREE LO TURN RIGHT ON TOP 470 ROAD PICK UP AND DROP PASSENGERS PASS ECHIBINI CHURCH PROCEED PASS UMZINENE RIVER, HLUHLU SCHOOL, PASS EMAKHOWE CLINIC EMAKHOWE STORE, PICK AND DROP PROCEED TO GABADELA PRIMARY SCHOOL AND RETURN TO ROUTE TO HLUHLUWE TAXI RANK. 				HLUHLUWE TAXI RANK.	2207TM2207TM00146463 - NOMPONDO TO HLUHLI	12.9
 FROM HLUHLUWE TAXI RANK TURN RIGHT INTO R22 ROAD PASS MKHONGO FARM CROSS N2 PASS THREE LODGE, PASS MZINENE RIV RIGHT INTO P470 PAS ECHIBINI CHURCH, PASS HLUHLUWE PRIMARY SCHOOL PICK AND DROP, TURN RIGHT INTO D1917 GO STRAIGH ZINTAMBENE SCHOOL, THE ROAD IS LIKE A CIRCLE UNTIL YOU JOINT P470 AGAIN TURN LEFT INTO MAKHOWE PICK AND DROP AND R THE SAME ROUTE TO HLUHLUWE TAXI RANK. 12.11 KZNNRCBC601NS114905 - HLUHLUWE TO NIBELA FROM HLUHLUWE TAXI RANK TURN LEFT INTO MAIN ROAD AND TURN LEFT INTO R22 TURN LEFT ON THE CIRCLE PASS BUILD IT SHOP RIGHT AND PROCEED WITH R22, PASS RAILWAY LINE, PASS UMZINENE RIVER GO STRAIGHT PICK AND DROP PASS KASI FARM, PASS I TURN RIGHT INTO D675 PASS MDUKU CLINIC STRAIGHT PICK AND DROP AND RETURN USING THE SAME ROUTE. 12.12 KZNNRCBC601NS114936 - HLUHLUWE TO GABADELA FROM HLUHLUWE TAXI RANK TURN LEFT INTO MAIN ROAD AND TURN RIGHT INTO R22 PASS MKONGE FARM CROSS N2 ROAD, TREE LO TURN RIGHT ON TOP 470 ROAD PICK UP AND DROP PASSENGERS PASS ECHIBINI CHURCH PROCEED PASS UMZINENE RIVER, HLUHLU SCHOOL, PASS EMAKHOWE CLINIC EMAKHOWE STORE, PICK AND DROP PROCEED TO GABADELA PRIMARY SCHOOL AND RETURN TO ROUTE TO HLUHLUWE TAXI RANK. 					KWASIMOLO AND CROSS UM ZINENE RIVER PASS	
RIGHT INTO P470 PAS ECHIBINI CHURCH, PASS HLUHLUWE PRIMARY SCHOOL. PICK AND DROP, TURN RIGHT INTO D1917 GO STRAIGH' ZINTAMBENE SCHOOL, THE ROAD IS LIKE A CIRCLE UNTIL YOU JOINT P470 AGAIN TURN LEFT INTO MAKHOWE PICK AND DROP AND R THE SAME ROUTE TO HLUHLUWE TAXI RANK. 12.11 KZNNRCBC601NS114905 - HLUHLUWE TO NIBELA FROM HLUHLUWE TAXI RANK TURN LEFT INTO MAIN ROAD AND TURN LEFT INTO R22 TURN LEFT ON THE CIRCLE PASS BUILD IT SHOP RIGHT AND PROCEED WITH R22, PASS RAILWAY LINE, PASS UMZINENE RIVER GO STRAIGHT PICK AND DROP PASS KASI FARM, PASS I TURN RIGHT INTO D675 PASS MDUKU CLINIC STRAIGHT PICK AND DROP AND RETURN USING THE SAME ROUTE. 12.12 KZNNRCBC601NS114936 - HLUHLUWE TO GABADELA FROM HLUHLUWE TAXI RANK TURN LEFT INTO MAIN ROAD AND TURN RIGHT INTO R22 PASS MKONGE FARM CROSS N2 ROAD, TREE L 12.12 KZNNRCBC601NS114936 - HLUHLUWE TO GABADELA FROM HLUHLUWE TAXI RANK TURN LEFT INTO MAIN ROAD AND TURN RIGHT INTO R22 PASS MKONGE FARM CROSS N2 ROAD, TREE L TURN RIGHT ON TOP 470 ROAD PICK UP AND DROP PASSENGERS PASS ECHIBINI CHURCH PROCEED PASS UMZINENE RIVER, HLUHLU SCHOOL, PASS EMAKHOWE CLINIC C MAKHOWE STORE, PICK AND DROP PROCEED TO GABADELA PRIMARY SCHOOL AND RETURN TO ROUTE TO HLUHLUWE TAXI RANK.				MAKHOWE	KZNNRCBC601NS114874 - HLUHLUWE TO MAKHO	12.10
 12.11 KZNNRCBC601NS114905 - HLUHLUWE TO NIBELA FROM HLUHLUWE TAXI RANK TURN LEFT INTO MAIN ROAD AND TURN LEFT INTO R22 TURN LEFT ON THE CIRCLE PASS BUILD IT SHOP RIGHT AND PROCEED WITH R22, PASS RAILWAY LINE, PASS UMZINENE RIVER GO STRAIGHT PICK AND DROP PASS KASI FARM, PASS I TURN RIGHT INTO D675 PASS MDUKU CLINIC STRAIGHT PICK AND DROP AND RETURN USING THE SAME ROUTE. 12.12 KZNNRCBC601NS114936 - HLUHLUWE TO GABADELA FROM HLUHLUWE TAXI RANK TURN LEFT INTO MAIN ROAD AND TURN RIGHT INTO R22 PASS MKONGE FARM CROSS N2 ROAD, TREE LI TURN RIGHT ON TOP 470 ROAD PICK UP AND DROP PASSENGERS PASS ECHIBINI CHURCH PROCEED PASS UMZINENE RIVER, HLUHLU SCHOOL, PASS EMAKHOWE CLINICE GMAKHOWE STORE, PICK AND DROP PROCEED TO GABADELA PRIMARY SCHOOL AND RETURN TO ROUTE TO HLUHLUWE TAXI RANK. 	RAIGHT PASS	K AND DROP, TURN RIGHT INTO D1917 GO STRAIGHT PA	IOOL PICK	PASS HLUHLUWE PRIMARY SC A CIRCLE UNTIL YOU JOINT P4	RIGHT INTO P470 PAS ECHIBINI CHURCH, PASS H ZINTAMBENE SCHOOL, THE ROAD IS LIKE A CIRC	
RIGHT AND PROCEED WITH R22, PASS RAILWAY LINE, PASS UMZINENE RIVER GO STRAIGHT PICK AND DROP PASS KASI FARM, PASS I TURN RIGHT INTO D675 PASS MDUKU CLINIC STRAIGHT PICK AND DROP AND RETURN USING THE SAME ROUTE. 12.12 KZNNRCBC601NS114936 - HLUHLUWE TO GABADELA FROM HLUHLUWE TAXI RANK TURN LEFT INTO MAIN ROAD AND TURN RIGHT INTO R22 PASS MKONGE FARM CROSS N2 ROAD, TREE LI TURN RIGHT ON TOP 470 ROAD PICK UP AND DROP PASSENGERS PASS ECHIBINI CHURCH PROCEED PASS UMZINENE RIVER, HLUHLU SCHOOL, PASS EMAKHOWE CLINIC EMAKHOWE STORE, PICK AND DROP PROCEED TO GABADELA PRIMARY SCHOOL AND RETURN TO ROUTE TO HLUHLUWE TAXI RANK.						12.11
FROM HLUHLUWE TAXI RANK TURN LEFT INTO MAIN ROAD AND TURN RIGHT INTO R22 PASS MKONGE FARM CROSS N2 ROAD, TREE L TURN RIGHT ON TOP 470 ROAD PICK UP AND DROP PASSENGERS PASS ECHIBINI CHURCH PROCEED PASS UMZINENE RIVER, HLUHLU SCHOOL, PASS EMAKHOWE CLINIC EMAKHOWE STORE, PICK AND DROP PROCEED TO GABADELA PRIMARY SCHOOL AND RETURN TO ROUTE TO HLUHLUWE TAXI RANK.		STRAIGHT PICK AND DROP PASS KASI FARM, PASS BHIC	IVER GO S	ILWAY LINE, PASS UMZINENE	RIGHT AND PROCEED WITH R22, PASS RAILWAY	
TURN RIGHT ON TOP 470 ROAD PICK UP AND DROP PASSENGERS PASS ECHIBINI CHURCH PROCEED PASS UMZINENE RIVER, HLUHLU SCHOOL, PASS EMAKHOWE CLINIC EMAKHOWE STORE, PICK AND DROP PROCEED TO GABADELA PRIMARY SCHOOL AND RETURN TO ROUTE TO HLUHLUWE TAXI RANK.				GABADELA	KZNNRCBC601NS114936 - HLUHLUWE TO GABADI	12.12
12.13 KZNNRCBC601NS114967 - HLUHLUWE TO KWAMTHOLE	HUHLUWE PRIMARY	CHURCH PROCEED PASS UMZINENE RIVER, HLUHLUWE	ECHIBINI (AND DROP PASSENGERS PASS	TURN RIGHT ON TOP 470 ROAD PICK UP AND DR SCHOOL, PASS EMAKHOWE CLINIC EMAKHOWE S	
				KWAMTHOLE	KZNNRCBC601NS114967 - HLUHLUWE TO KWAMT	12.13
FROM HLUHLUWE TAXI RANK PICK UP PASSENGERS TURN RIGHT INTO R22 PASS MKONGE FARM, CROSS N2ROAD PASS TREE LODGE INTO PASS MACABUZELA RIVER, EZIFUNDENI SCHOOL PICK AND DROP PASSENGERS, PROCEED TO NGODINI, EZIBAYENI TRIBAL TURI P451 ROAD PICK AND DROP PASSENGERS PASS KWALANGA STORE, PASS OPHINDISWENI AREA, MANSIYA SCHOOL TO EMPANZAKAZI AND DROP PASSENGERS AND RETURN THE SAME ROUTE.	L TURN LEFT INTO	ERS, PROCEED TO NGODINI, EZIBAYENI TRIBAL TURN LE	ASSENGE	DENI SCHOOL PICK AND DROP I S PASS KWALANGA STORE, PA	INTO PASS MACABUZELA RIVER, EZIFUNDENI SCI P451 ROAD PICK AND DROP PASSENGERS PASS	

-

		transport Department: Transport Province of KwaZulu-Nat	al GAZETTE LGKZNG16-2024-JUL REGION: ALL
12.14	KZNNRCBC601N	S114998 - HLUHLUWE TO EMPANZA	KAZI
	FROM HLUHLUWE TAXI RANK PICK UP PASSENGERS TURN RIGHT INTO R22 ROAD PASS MKONGE FARM, CROSS N2 ROAD, PASS TREE LODGE, TURN RIGHT INTO P745 ROAD PASS MACABUXELA RIVER, EZIFUNDENI SCHOOL, PICK UP AND DROP PASSENGERS, PROCEED TO NGODINI, EZIBAYENI TRIBAL TURN LEFT INTO P451 ROAD PICK UP AND DROP PASSENGERS PASS KWALANGA STORE, PASS OPHINDISWENI AREA, MANSIYA SCHOOL TO EMPANZAKAZI AREA PICK AND DROP PASSENGERS AND RETURN USING THE SAME ROUTE.		
12.15	KZNNRCBC601N	S115029 - HLUHLUWE TO KWAJOBE	
	ROAD, KWAKAA PICK AND DROP	S FARM ISIBHAYI RIVER, PASS MDUI	S TURN LEFT INTO R22 ROAD PASS RAILWAY STATION TURN RIGHT ON TO R22 PASS FALSE BAY KU TRIBAL, MNOOBOKAZI TRIBAL, CROSS LOWER MKHUZE RIVER, TURN LEFT ON TO DG20 ROAD BAL, CEZWANE AREA TO KWAJOBE AREA PICK UP AND DROP PASSENGERS AND RETURN WITH
12.16	KZNNRCBC601N	S115060 - HLUHLUWE TO NKUNDUS	I
	AZULU LODGE C MAKE A U-TURN	ROSS HLUHLUWE RIVER PROCEED ON TO P495 ROAD, TURN LEFT ON	S TURN LEFT INTO R22 ROAD AND TURN RIGHT ONTO P27 PASS BONAMANZI LODGE, PASS DUM TO EQAKWINI SCHOOL ONTO D1922 ROAD PICK AND DROP PASSENGERS TO NKUNDUSI AND O N2 ROAD, TURN LEFT INTO D1 23 ROAD PASS KWAMSHENGU FARM PICK AND DROP ZINENE RIVER USING THE SAME ROUTE TO HLUHLUWE TAXI RANK.

		transport Department: Transport Province of KwaZulu-Natal		GAZETTE LGKZNG16-2024-JUL REGION: ALL
1)	Application Nur	nber: APP0179302	2)	Gazette Number: LGKZNG16-2024-JUL
3)	Applicant: MR M ID NO. 70030455 Association: DU		4)	Applicant Address: P O BOX 3571 MTUBATUBA
1				3935
5)	Existing Licence ID NO. NOT APP	e Holder: NOT APPLICABLE PLICABLE	6)	Existing Licence Holder Address: NOT APPLICABLE
7)	Type of applicat	ion: NEW OPERATING LICENCE	8)	Operating Licence Number: LKNKZN0125256
9)	Vehicle Type: M	INIBUS	10)	1 X 15 (SEATED) + 0 (STANDING)
11)	Region: UMKHA	NYAKUDE		
12.1	DEPART FROM KWAXABA, EDIE OFF AND PICK-U	HENI, KWANKOSI, KWAMBOKAZI, KWASANGWENI	, KWANGCULAZA,	WANTOMBELA, KWAMSIMANGO, KWAHLUMIZINGWE, KWADUBE, KWANTULI, AND KWAMKHWEBEZI. TURN LEFT INTO R618. DROP SITHOLE, EPOWER, THAWULENI TO ST. LUCIA TAXI RANK AND
12.2	22074H22074H00051950 - DUKUDUKU TO MONZI DEPART FROM DUKUDUKU NORTH (KHULA VILLAGE) PICK UP AND DROP OFF AT KWANTOMBELA, KWAMSIMANGO, KWAHLUMIZINGWE, KWADUBE, KWAXABA, EDIBHENI, KWANKOSI, KWAMBOKAZI, KWASANGWENI, KWANGCULAZA, KWANTULI, KWAMKHWEBEZI. TURN LEFT INTO R618 THEN INTO KHAYELISHA, NTOKOZWENI, GAWUZA, B86,22, EZINYAMENI, EMAGWABABENI, E19, CHECKERS, MONZI CLINIC, FROM CLINIC TO DUKUDUKU, RE- SETILEMENT AND BACK TO MONZI ROAD, TURN LEFT AT ESLANGENI AND RETURN THE FORWARD ROUTE IN REVERSE.			
12.3	FROM KWANKU R618, NTOKOZV		ABAGQWABENI, E	NKUNZI SCHOOL KWAGAZU, KWATHEMBA AND TURN LEFT INTO 19, CHECKERS, ECROSINI, NATAL TIMBER, SAFCOL, 121, .ONG THE FORWARD ROUTE IN REVERSE

		transport Department: Transport Province of KwaZulu-Natal		GAZETTE LGKZNG16-2024-JUL REGION: ALL	
1)	Application Nun	nber: APP0179389	2)	Gazette Number: LGKZNG16-2024-JUL	
3)	Applicant: MR M ID NO. 65070154 Association: MT		4)	Applicant Address: PO BOX 3221 MTUBATUBA	
5)	Existing Licence ID NO. 88123056	e Holder: SV MSWELI 68089	6)	3935 Existing Licence Holder Address: PO BOX 3221 MTUBATUBA 3935	
7)	Type of applicat	ion: NORMAL TRANSFER	8)	Operating Licence Number: LGKZN0603000635	
))	Vehicle Type: M		10)	1 X 15 (SEATED) + 0 (STANDING)	
11)	Region: UMKHA				
12.1		146175 - 29. MTUBATUBA TAXI RANK TO MKHUZE TA			
		ED TAXI RANK IN MTUBATUBA TO APPROVED TAXI R T TO N2 ROAD THEN TURN RIGHT ON THE ROAD P2		E TURN INTO JOHN ROSS HIGHWAY JOIN P237 ROAD AND JOIN TRAIGHT TO MKHUZE TAXI RANK AND RETURN	
12.2	22074422074400	146171 - MTUBATUBA TO KWANGWANASE			
	FROM MTUBATUBA TAXI RANK STRAIGHT TO JOHN ROSS HIGHWAY JOIN P237 ROAD AND JOIN P235 - 1 STRAIGHT TO N2 ROAD PROCEED STRAIGH IN N2 ROAD THEN TURN RIGHT ON ROAD P522-1 VIA JOZINI PROCEED STRAIGHT ON N2 ROAD THEN TURN RIGHT ON ROAD P522-1 VIA BHAMBANAN SIKHEMELELE, PHELANDABA DIRECT TO MANGUZI TAXI RANK AND RETURN.				
12.3		146173 - MTUBATUBA TO MBAZWANA.			
	PROCEED STRA	IGHT AND JOIN P453 VIA HLUHLUWE PROCEED TO J	JOIN ROAD P2-8	D AND JOIN P 235-1 STRAIGHT TO N2 ROAD AND TURN RIGHT AND TURN LEFT THEN TURN RIGHT TO JOIN ROAD P466-1 AD PROCEED STRAIGHT TO MBAZWANE TAXI RANK AND RETURN.	
12.4		053397 - MTUBATUBA TO EMPANGENI.	11014002110		
	N2, TURN LEFT		AD R102, PROC	RN LEFT ON RIVERVIEW ROAD, TURN RIGHT ON P237 ROAD, JOIN EED STRAIGHT TO EMPANGENI, TAKE TURNER ROAD, STRAIGHT A-RANK AND RETURN	
12.5		0053396 - MTUBATUBA TO MANDENI			
		GENI, TURN RIGHT, JOIN ROAD R102, PASS EMPANO		LEFT ON RIVERVIEW ROAD, TURN RIGHT ON P237 ROAD, JOIN N2, GINDLOVU, TURN RIGHT ON ROAD P459, STRAIGHT TO MANDENI	
	_	ONLY DROPPING OF PASSENGERS IS ALLOWED.			
12.6	22074420018410	053408 - MTUBATUBATO DURBAN.			
	ROAD, TURN LE PASSENGERS C STREET, TURN I	FT, STRAIGHT EMPANGENI, TURN RIGHT TO ROAD F AN ONLY BE DONE) THAN JOIN M41 ROAD, PASS GA .EFT ON UMNGENI ROAD, PROCEED TO LEOPARD R	R102, PASS EMP TEWAY AND JC OAD, TURN RIG	T ON RIVERVIEW ROAD, TURN RIGHT ON P237 ROAD, JOIN N2 ANGENI, STANGER, TONGAAT, VERULAM (DROPPING OFF IN M4, PROCEED STRAIGHT TO DURBAN, TURN RIGHT ON ARGYLE HT TO ALICE STREET STRAIGHT TO UMNGENI, TURN LEFT, IMEDIATE PASSENGERS BETWEEN THE TWO POINTS.	
	RESTRICTIONS:	NO PICKING UP ALONG THE ROUTE.			
	ALTERNATIVE R	OUTE.			
	PROCEED STRA STRAIGHT TO D	IGHT ON FREEWAY, PASS MTHUNZINI TOLLGATE, M URBAN, JOIN ARGYLE STREET, TURN LEFT UMNGEN	IVOTI PLAZA, TU NI ROAD, PROCE	LEFT ON RIVERVIEW ROAD, TURN RIGHT ON P237 ROAD, JOIN N2, IRN LEFT ON M4 ROAD, PASS BALLITO, MHLANGA, LALUCIA, EED LEOPARD ROAD, TURN RIGHT PROCEED TO WARWICK ROCEED ON UMNGENI ROAD, STRAIGHT TO DURBAN STATION	
	ALTERNATIVE R	OUTE.			
	LEFT, PROCEED	STRAIGHT PASS MTHUNZINI TOLLGATE, UMVOTI P	LAZA, TONGATH	LEFT ON RIVERVIEW, TURN RIGHT ON P237 ROAD, JOIN N2, TURN II TOLLGATE PROCEED STRAIGHT, TURN LEFT ON ROAD R102, ENI ROAD, STRAIGHT TO DURBAN STATION AND RETURN.	
	ONLY DROPPING	G OF PASSENGERS IS ALLOWED.			
12.7	2207442207W310	0053398 - MTUBATUBA TO RICHARDS BAY			
	LEFT, PROCEED			RIVERVIEW ROAD, TURN RIGHT ON P237 ROAD,JOIN N2, TURN AND PROCEED ON ROAD P517,CROSS N2, JOIN P231, STRAIGHT	
12.8		53400 - MTUBATUBA TO NONGOMA.			
	RIGHT ON RIVER		S HLABISA, NO	VA, FROM MTUBATUBA TAXI RANK, JOIN INYATHI ROAD, TURN PICKING UP ANDDROPPING OFF OF PASSENGERS, PROCEED ETURN.	
12.9		053405 - RIVERVIEW TAXI RANK TO MTUBATUBA TA			
	SCHOOL, DIREC	T TO MTUBATUBA TAXI RANK AND RETURN.	NK IN MTUBATU	JBA, PROCEED ON RIVERVIEW ROAD, PASS MTUBATUBA PRIMARY	
12.10	FROM APPROVE	1053401 - 7. MTUBATUBA TO HLUHLUWE. ED TAXI RANK IN MTUBATUBA TO APPROVED TAXI R ROAD P327, TURN LEFT JOINING RIVERVIEW ROAD,	ANK IN HLUHLU	WE, FROM MTUBATUBA TAXI RANK, STRAIGHT TO JOHN ROSS	



LGKZNG16-2024-JUL

REGION: ALL

 12.11
 22074422074400053399 - MTUBATUBA TO HLABISA

 FROM APPROVED TAXI RANK IN MTUBATUBA TO APPROVED TAXI RANK IN HLABISA, FROM MTUBA TAXI RANK GO STRAIGHT, JOIN JOHN ROSS

 HIGHWAY, TURN LEFT JOIN ROAD P237,TURN RIGHT, JOIN ROAD P235-1, PROCEED STRAIGHT TO HLABISA AND RETURN.

 12.12
 2207442074400147455 - NKUNDUSI TAXI RANK TO MTUBATUBA TAXI RANK

 FROM APPROVED TAXI RANK IN NKUNDUSI, JOIN ROAD D1992 TO APPROVED TAXI RANK IN MTUBATUBA, PASS NKUNDUSI, QAKWINI, MFEKAYI, EMPANGENI, JOIN ROAD P380, TURN RIGHT TO JOIN N2 ROAD AND TURN LEFT ON ROAD P237, NQIMULANE, TURN RIGHT ON JOHN ROSS HIGHWAY, STRAIGHT TO MTUBATUBA TAXI RANK AND RETURN.

	transport Department: Transport Province of KwaZulu-Natal		GAZETTE LGKZNG16-2024-JUL REGION: ALL		
1)	Application Number: APP0178731	2)	Gazette Number: LGKZNG16-2024-JUL		
3)	Applicant: EZAMILEZI ID NO. 2017/246815/07 Association: ESIKHAWINI TAXI ASSOCIATION	4)	Applicant Address: PO BOX 1814 EMPANGENI 3887		
5)	Existing Licence Holder: GN NKABINDE ID NO. 5405030584086	6)	Existing Licence Holder Address: PO BOX 2398 ESIKHAWINI 3887		
7)	Type of application: NORMAL TRANSFER	8)	Operating Licence Number: LGKZN0703001433		
9)	Vehicle Type: MINIBUS	10)	1 X 15 (SEATED) + 0 (STANDING)		
11)	Region: KING CETSHWAYO				
12.1	2207YW2207W300050655 - ESIKHAWINI (MPEMBENI) TO RICHARDS BAY DEPART ESIKHAWINI TAXI RANK, TURN RIGHT INTO MTHOMBONI ROAD, CARRY STRAIGHT ACROSS MDLEBE MPUMA ROBOTS ALONG D887 TO MPEMBENI (LEXON TEA ROOM), TURN BACK ALONG D887, STRAIGHT DOWN THE B10 (P106), PAST MADLANKALA, TURN RIGHT INTO R34 (JOHN ROSS PARKWAY), TURN LEFT INTO WEST CENTRAL ARTERIAL, CARRY STRAIGHT TO BULLION BOULEVARD, THEN LEFT INTO TAXI CITY RANK RICHARDSBAY, ALONG THE SAME ROUTE.				
12.2					
	DEPART ESIKHAWINI TAXI RANK, TURN LEFT INTO MTHOMBONI ROAD, RIGHT INTO MDLEBE MPUMA (EAST), INTO MELONI (P106). CARRY STRAIGHT DOWN THE B10 (P106), PAST MADLANKALA, TURN RIGHT INTO R34 (JOHN ROSS PARKWAY), TURN LEFT WEST CENTRAL ARTERIAL CARRY STRAIGHT INTO BULLION BOULEVARD, THEN TURN LEFT INTO TAXI CITY RANK RICHARDSBAY, RETURN ALONG THE SAME ROUTE.				
12.3	2207YW2207XJ00050654 - ESIKHAWINI TO EMPANGENI LOT 63 DEPART ESIKHAWINI RANK, TURN LEFT INTO MTHOMBONI ROAD, STRAIGHT INTO D1567, TURN RIGHT INTO N2, LEFT INTO R34 (JOHN ROSS PARKWAY), STRAIGHT INTO MAIN ROAD, OFF LOADING AT SPEEDY, TURN LEFT INTO PRESIDENT SWART AVENUE, OFF LOADING AT CENTRAL PARK, TOTAL GARAGE, TURN RIGHT INTO MAXWELL STREET, THEN LEFT INTO LOT 63 TAXI RANK EMPANGENI AND RETURN ALONG THE SAME ROUTE.				
12.4	101AL GARAGE, 1URN RIGHT INTO MAXWELL STREET, THEN LEFT INTO LOT 63 TAXI RANK EMPANGENI AND RETURN ALONG THE SAME ROUTE. 2207YW2207W300050648 - ESIKHAWINI TO RICHARDS BAY VIA ALTON 2. DEPART ESIKHAWINI RANK, LEFT INTO MTHOMBONI ROAD, RIGHT INTO MDLEBE MPUMA (EAST), INTO MELONI (P106), CARRY ON STRAIGHT DOWN THE B10 (P106), PAST MADLANKALA, TURN RIGHT INTO R34 (JOHN ROSS PARKWAY), TURN RIGHT INTO ALUMINA ALLEE, 100 METRES AWAY FROM THE ROAD, OFF LOADING AT BUS STOP (MARINGINI), RETURN. STRAIGHT ACROSS ALUMINA ALLEE, OFF LOADING AT AMALGAMATED, ENGINE GARAGE, IKHWEZI DEPORT BELL, SHELL GARAGE, ZCBF, DOLLAR DRIVE, TURN RIGHT AND LEFT INTO BULLION BOULEVARD AND TURN LEFT INTO TAXI RANK RICHARDSBAY, AND RETURN ALONG THE SAME ROUTE.				
12.5	2207YW2207XJ00050650 - ESIKHAWINI TO EMPANGENI RAIL				
	DEPART ESIKHAWINI RANK, TURN LEFT INTO MTHOMBONI ROAD, CARRY STRAIGHT INTO D1567, TURN RIGHT INTO N2 (FREEWAY), TURN LEFT INTO R34 (JOHN ROSS PARKWAY), STRAIGHT INTO TANNER ROAD, OFF LOADING AT KENTUCKY, POST OFFICE, EMRICMOTORS AND TURN LEFT INTO B RANK, OFF LOADING THEN TURN INTO MAIN ROAD, TURN LEFT AND RIGHT GRANTHAM HIGHWAY, BACK INTO R34, TURN RIGHT INTO MAXWELL STREET, THEN LEFT INTO LOT 63 TAXI RANK, TURN RIGHT INTO N2 (NGOYA X ROADS) STRAIGHT TO EMPANGIN CIRCLE, LEFT INTO TANNER ROAD, THEN RIGHT INTO B-RANK, TURN RIGHT INTO TANNER ROAD, TURN RIGHT INTO MAXWELL STREET, LEFT INTO LOT 63, TAXI RANK EMPANGENI AND RETURN ALONG THE SAME ROUTE.				
12.6	2207YW2207XJ00050657 - ESIKHAWINI (PORT DUNFORD) TO EMPAN	IGENI			
	DEPART ESIKHAWINI RANK TO PORT DUNFORD, ALONG D537 TO KWAMOLI TEA ROOM AND TURN BACK ALONG D537, TURN LEFT INTO D1597, STRAIGHT TO MASONGO X ROADS, TURN LEFT INTO MDLEBE MPUMA, RIGHT INTO MELONI (P106), CARRY STRAIGHT DOWNTHE B10 (P106), PAST MADLANKAL, TURN LEFT INTO R34 (JOHN ROSS PARKWAY), TURN LEFT INTO TANNER ROAD, OFFLOADING AT KENTUCKY, POST OFFICE, EMRIC MOTORS, LEFT INTO B-RANK, BACK INTO MAIN ROAD, LEFT AND RIGHT INTO GRANTAM HIGHWAY, TURN RIGHT INTO MAXWELL STREET, THEN LEFT INTO LOT 63 TAXI RANK EMPANGNI, AND RETURN ALONG THE SAME ROUTE.				
12.7	2207YW21004R10050659 - ESIKHAWINI TO DURBAN				
	DEPART ESIKHAWINI RANK, CARRY STRAIGHT INTO D1567, TURN LEFT INTO N2 FREEWAY, CARRY ON STRAIGHT AND TURN RIGHT INTO ARGYLE ROAD, TURN LEFT INTO UMGENI ROAD, TURN RIGHT INTO LEOPOLD STREET, OFF LOADING AT DURBAN STATION, CARRY STRAIGHT TO MARKET STREET, OFF LOADING AT BEREA NEW MARKET DURBAN, RETURN ALONG THE SAME ROUTE.				



transport Department: Transport Province of KwaZulu-Natal GAZETTE LGKZNG16-2024-JUL

REGION: ALL

12.8 2207YW2207YW00050661 - 1. PASSENGERS MAY BE PICKED UP AND/OR SET DOWN ONLY AT DESIGNATED TAXI RANK OR TAXI STOP, WHICH SHALL EXCLUDE BUS STOPS.
2.ENTRY OR RANKING ON PRIVATE PROPERTY IS NOT PERMITTED WITHOUT WRITTEN PERMISSION OF THE LANDLORD, A COPY OF WHICH MUST BE SUPPLIED TO THE BOARD.
3.WITHOUT HAVING ENTERED INTO AN AGREEMENT WITH OTHER OPERATORS ON A COMMON ROUTE, AS CONTEMPLATED BY SECTION 88(2)(B) OF ACT 22 OF 2000, THE PICKING UP OR SETTING DOWN OF PASSENGERS ON SUCH ROUTE IS NOT PERMITTED. A COPY OF SUCH AGREEMENT MUST BE SUPPLIED TO THE BOARD.
4.AT RANKS, WHETHER ON – STREET OR OFF – STREET, ONLY THE TAXIS THAT CAN BE ACCOMODATED IN THE DEMARCATED AREA MAY OCCUPY THE RANK, EXCESS VEHICLES MUST HOLD ELSEWHERE AT DESIGNATED HOLDING AREAS.
5.RANK PERMITS OR LETTERS OF AUTHORITY MUST BE PRODUCED IN RESPECT OF ALL RANKS IN MUNICIPAL AREAS, IN PARTICULAR MAJOR TOWNS AND CITIES AND IN PARTICULAR INTER-PROVINCIAL DESTINATIONS.
6.THE ALLOCATION OF ANY ROUTE OR PORTION OF A ROUTE IS SUBJECT TO THE CONDITION THAT SUCH ROUTE OR PORTION OF A ROUTE IS SUBJECT TO THE CONDITION THAT SUCH ROUTE WILL BE INVALID SHOULD IT TRANSPIRE THAT THE ROUTE OR PORTION OF A ROUTE IS SUBJECT TO THE ACTION TO FORTION THEREOF WILL, OR HAS CAUSED CONFLICT DUE TO IT HAVING BEEN APPROVED BASED ON INCORRECT OR FALSE INFORMATION SUCH INSTANCE THE OPROTION OF A SA RESULT OF AN EROR. IN SUCH INSTANCE THE OPROTION RAS A RESULT OF AN EROR. IN SUCH NOTANCE THE OPROTION.

		transport Department: Transport		GAZETTE LGKZNG16-2024-JUL
	Allowing State	Province of KwaZulu-Natal		REGION: ALL
1) 3)	Applicant: ZB M ID NO. 54010255		2) 4)	Gazette Number: LGKZNG16-2024-JUL Applicant Address: A1247 DARK CITY SUNDUMBULI MANDENI 4490
5)	Existing Licence ID NO. NOT APP	e Holder: NOT APPLICABLE LICABLE	6)	Existing Licence Holder Address: NOT APPLICABLE
7) 9)	Type of applicat Vehicle Type: M	ion: NEW OPERATING LICENCE INIBUS	8) 10)	Operating Licence Number: NOTAVAILABLE 1 X 15 (SEATED) + 0 (STANDING)
11) 12.1	FROM MANDENI LEFT TO P459 A NOTE: TO ALL R UNTIL REACHIN	8 - MANDINI TO OTHINI TAXI RANK TURNS LEFT TO P 459, RIGHT TO UM ND THEN TURN RIGHT AND IMMEDIATE LEFT TO OADS THAT HAVE BEEN MENTIONED ABOVE AR G MANDENI TAXI RANK.	MANDENI TAXI RAN	TIL REACHING KHENANA, AND RETURN ON THE UNNAMED ROAD, NK. NN, THERE IS PICKING AND SETTING DOWN OF PASSENGERS
12.2	196RCN8500T516 - MANDINI TO VUTHA FROM MANDENI TAXI RANK LEFT TO P 459, LEFT TO UNNAMED ROAD AND RETURN ON AN UNNAMED ROAD, TURN RIGHT TO P459 PASS ISITHEBE CLINIC. PASS NYONI UNTIL REACHING VUTHA AND RETURN BACK WITH P459 TO MANDENI TAXI RANK. NOTE: TO ALL ROADS THAT HAVE BEEN MENTIONED ABOVE ARE LOCAL OPERATION, THERE IS PICKING AND SETTING DOWN OF PASSENGERS UNTIL REACHING MANDENI TAXI RANK.			ANDENI TAXI RANK.
12.3	FROM MANDEN UNNAMED ROAL NOTE: TO ALL R	D LEFT TO P458 LEFT TO P569 AND RETURN TO	MANDENI TAXI RAN	NNAMED ROAD AND REACH INDIAN VILLAGE, RETURN TO K ON THE SAME ROUTE. N, THERE IS PICKING AND SETTING DOWN OF PASSENGERS UNTI
12.4	196RCN8500T540 - MANDINI TO PMB/MSUNDUZI FROM MANDENI TAXI RANK LEFT TO P459, LEFT TO BROXWN STREET, RIGHT TO YELLOW STREET RIGHT TO UNNAMED ROAD PASS UMSUNDUZI RIVER AND RETURN TO UNNAMED STREET, TO YELLOW STREET RIGHT TO GREEN STREET, RIGHT TO P459 INTO MANDENI TAXI RANK. NOTE: TO ALL ROADS THAT HAVE BEEN MENTIONED ABOVE ARE LOCAL OPERATION, THERE IS PICKING AND SETTING DOWN OF PASSENGERS UNTIT REACHING MANDENI TAXI RANK.			
12.5	196RCN8500T548 - MANDINI TO MASOMONCO FROM MANDENI TAXI RANK LEFT TO P459, LEFT TO MASOMONCO ROAD, PASS ZITHULELE STORE RIGHT TO P459 AND RIGHT TO MANDENI TAXI RANK. NOTE: TO ALL ROADS THAT HAVE BEEN MENTIONED ABOVE ARE LOCAL OPERATION, THERE IS PICKING AND SETTING DOWN OF PASSENGERS UNTIL REACHING MANDENI TAXI RANK.			
12.6	UNTIL REACHING MANDENT FAX HANK. 196RCN8500T564 - MANDINI TO WHITE CITY FROM MANDENI TAXI RANK LEFT TO P459 LEFT TO LNKONJANE ROAD, RIGHT TO MAFUNDA ROAD, LEFT TO NEMBE ROAD, RIGHT TO PHUMULA ROAD, RIGHT TO MALANDELA ROAD INTO P459 AND TURN RIGHT TO MANDENI TAXI RANK. NOTE: TO ALL ROADS THAT HAVE BEEN MENTIONED ABOVE ARE LOCAL OPERATION, THERE IS PICKING AND SETTING DOWN OF PASSENGERS UNTIL REACHING MANDENITAXI RANK.			
12.7	FROM MANDENI ROAD LEFT TO I LEFT TO ROAD S NOTE: TO ALL R	ROAD R116, LEFT TO, GCUMASHE ROAD, RIGHT 92, RIGHT TO EKUTHULENI ROAD. LEFT TO MAS	TO INTSHE ROAD, I AKHANE ROAD, INT	AFUNDA ROAD, LEFT TO NEMBE ROAD, LEFT TO MASAKHANE RIGHT TO MABHENGWANE ROAD, LEFT TO MASAKHANE ROAD, D P459 AND RIGHT TO MANDENI TAXI RANK N, THERE IS PICKING AND SETTING DOWN OF PASSENGERS UNTI
12.8	FROM MANDENI SALVESH ROAD ROAD 61, LEFT NOTE: TO ALL R	, LEFT TO UMVEMVE, RIGHT TO IMBILA ROAD , L TO PHUMULA ROAD AND RETURN ON THE SAME	EFT TO SIYAKHULA ROUTE TO MANDE	VAFUNDA STREET, LEFT TO BAMBANANI STREET, RIGHT TO ROAD, RIGHT TO ROAD 67, RIGHT TO NDUMO ROAD, LEFT TO NI TAXI RANK. NI, THERE IS PICKING AND SETTING DOWN OF PASSENGERS
12.9	FROM MANDINI BLYTHEDALE BE			TE 1 ABOVE THEN AT AN INTERSECTION OF R102 AND AIN JOINING BALCOMB STREET THEN LEFT INTO STANGER TAXI
12.10	2206WA2100DX1 FROM MANDINI	0047487 - MANDINI TAXI RANK TO MELMOTH TA	ATED IN ROUTE 2 AE	30VE THEN ALONG R66/ R34 MELMOTH BECOMING PIET RETIEF H TAXI RANK.
	BACKWARDS TO	THE STARTING POINT USING THE SAME FORW		PIET RETIEF STREET BECOMING R66 PROCEED ALONG
12.11	FROM MANDINI NO.P459 BECOM BECOMES GRAM	ING WHITE STREET AT ISITHEBE AND PROCEEI	D ALONG AS DETAIL FOURTH AVENUE C	NO.258 TOWARDS R102 NORTHWARDS OR DRIVE ALONG ROAD ED ABOVE IN ROUTE 2 TOWARDS R102,AT EMPANGENI R102 IRCLE THEN LEFT AND DRIVE ALONG TANNER ROAD THEN RIGHT INTO A LONG DISTANCE TAXI RANK.
	REVERSE ROUT FROM EMPANGI THE SAME FOR	ENI TAXI RANK JOIN TANNER ROAD THEN TURN	LEFT AND DRIVE IN	ITO FOURTH AVENUE CIRCLE AND PROCEED ALONG R102, USE

		transport Department:		GAZETTE	
4		Transport Province of KwaZulu-Natal		REGION: ALL	
12.12	FROM MANDINI TURN LEFT INTO BLYTHEDALE BI LEFT INTO M4, ROAD. PROCEE SMITH STREET	EACH DRIVE ALONG R74 AND THEN JOIN INTO	DAD FROM THE RANK THEN TURN RIGHT RAMP TO R102, TURN LEFT SOUTHWARD N2 FREEWAY. PROCEED ALONG N2 FREI ALONG M4 AND TURN RIGHT INTO M17W REET THEN LEFT MARKET ROAD AND TH	IS ALONG R102.AT STANGER TURN LEFT INTO EWAY AND TURN LEFT AT UMHLANGA INTO M41 / ARGYLE ROAD THEN LEFT INTO R102 UMGENI IEN JOIN WILLIAMS ROAD. TURN RIGHT INTO	
	CLOETE JUNCT PROCEED ALON		I JOIN OLD DUTCH ROAD BECOMING ALI ATION THEN PROCEED ALONG WILLIAM		
	PROCEED STRA	R'S CENTRE TAXI RANK EITHER RIGHT INTO UN	RDS USING THE SAME FORWARD ROUTE) STREET AND JOIN CANONGATE ROAD THEN AS STATED ABOVE OR DRIVE ALONG UMGENI	
12.13	FROM MANDINI ALONG N2 FREE	00047516 - MANDINI TAXI RANK TO MTUBATUB, TAXI RANK USE THE OUTWARD ROUTES MENT E WAY, DRIVE ALONG N2 AND AFTER PASSING FT INTO RIVERVIEW ROAD AND THEN RIGHT IN HE TAXI RANK.	IONED IN ROUTE 2 ABOVE THEN ALONG KWAMSANE TOWNSHIP TURN RIGHT INT	O ROAD NO.P237/ R618 PROCEED ALONG	
	RETURN ROUTE FROM MTUBATU THE SAME FOR	JBA TAXI RANK DRIVE ALONG INKOSI MTUBAT	JBA ROAD THE TURN LEFT INTO INYATH	I ROAD AND THEN DRIVE BACKWARDS USING	
12.14	2206WA2206W9	00047517 - MANDINI TAXI RANK TO NONGOMA			
	BECOMING KING	TAXI RANK USE THE OUTWARDS ROUTES AS : G DINIZULU HIGHWAY IN ULUNDI WHICH CHAN DMA STILL ALONG THE SAME ROUTE TURN LEF	GES BACK TO R66 AFTER PASSING ULUN		
	REVERSE ROUT	ſE.			
	FROM NONGOM	IA TAXI RANK TURN RIGHT INTO R66 THEN PRO	DCEED STRAIGHT TO THE STARTING POI	NT USING THE SAME FORWARD ROUTE.	
12.15	2206WA22071T1	0047514 - MANDINI TO ESHOWE			
	ALSO CHANGES	TAXI RANK TURN LEFT INTO ROAD NO.P439 BE 6 INTO ROAD NO.P265, PROCEED ALONG AND VG R66, TURN LEFT INTO ROAD NO.P323 BECO D AND INTO A ROAD WHICH LEADS TO ESHOW	TURN LEFT AND JOIN R102.TURN LEFT AI MING JOHN ROSS HIGHWAY THEN RIGHT	ND	
		ROUTE: TAXI RANK TURN RIGHT INTO ROAD NO.459 TU TURN LEFT INTO R102 THEN DRIVE ALONG AS		TION.	
	ALTERNATIVELY: DRIVE ALONG ROAD NO.258 AND TURN LEFT INTO N2 FREE WAY THEN LEFT INTO R66 ESHOWE DIRECTION AND PROCEED ALONG R66 THEN LEFT TURN INTO KANGELA ROAD AND LEFT TURN IN TO MANGOSUTHU BUTHELEZI DRIVE AND LEFT INTO OSBORNE ROAD THEN RIGHT INTO A ROAD WHICH LEADS TO ESHOWE TAXI RANK.				
	BACKWARDS US	TE: TAXI RANK TURN LEFT INTO MAIN ROAD THEN SING THE SAME FORWARD ROUTE OR FROM J BUTHELEZI DRIVE AND RIGHT INTO KANGELA I	OHN ROSS HIGHWAY PROCEED INTO OS	BORNE ROAD, THEN RIGHT INTO	
12.16	FROM MANDINI	0047527 - MANDINI TAXI RANK TO MKUZE TAXI TAXI RANK MAKE USE OF OUTWARDS ROUTES ITE 14 ABOVE AND ARRIVE AT MKUZE TAXI RAI	S AS DETAILED IN ROUTES 8 & 9 ABOVE,	THEN ALONG R102 PROCEED ALONG AS	
12.17	FROM MANDINI	0047489 - MANDINI TAXI RANK TO ULUNDI TAXI TAXI RANK USE THE OUTWARD ROUTES AS S` ZULU HIGHWAY IN ULUNDI TURN RIGHT INTO P	ATED IN ROUTE 2 ABOVE THEN ALONG	R66/ R34 BECOMING R66 WHICH CHANGES INTO ULUNDI TAXI RANK.	
		TE. FAXI RANK TURN RIGHT INTO PRINCESS MAGO LONG THE SAME FORWARD ROUTE.	GO STREET THEN LEFT INTO KING DINIZ	ULU HIGHWAY BECOMING R66 THEN DRIVE	
12.18	FROM MANDINI	0047520 - MANDINI TAXI RANK TO EMPANGENI TAXI RANK TO EMPANGENI TAXI RANK, TURN I NGENI TAXI RANK DROP OFF AND PICK UP AT	RIGHT FROM MANDINI ROBOT, TURN LEF	T INTO R102 (N2), TURN RIGHT USING TANNER E SAME ROUTE	
12.19	FROM MANDINI	00047515 - UNIVERSITY PARK TO REKENS/ISITH TAXI RANK DRIVE ALONG AS DETAILED IN ROU THEN DRIVE ALONG ALL THE MAIN STREETS	JTE 2 ABOVE THEN AT ISITHEBE TURN LE	EFT INTO BLUE STREET THEN GO ALONG	
	RETURN ROUTE FROM AGREED SAME FORWAR	UPON PICK-UP POINTS IN ISITHEBE INDUSTRIA	AL AREA DRIVE ALONG ALL MAIN STREE	TS BACK TO THE STARTING POINT USING THE	
12.20	KZNNRCBC601N	NS110596 - MANDENI TO REDHILL			
	ROAD, LEFT TO NOTE: TO ALL R	I TAXI RANK LEFT TO P459, RIGHT TO NKONJAI IMVUBU ROAD, RIGHT TO ROAD 55, LEFT TO N OADS THAT HAVE BEEN MENTIONED ABOVE A IG MANDENI TAXI RANK.	EMBE ROAD, INTO P459, RIGHT TO MANI	DENI TAXI RANK.	



GAZETTE

REGION: ALL

2	Image: style="text-align: center;">transport Department: Transport Province of KwaZulu-Natal		GAZETTE LGKZNG16-2024-JUL REGION: ALL		
)	Application Number: APP0178932	2)	Gazette Number: LGKZNG16-2024-JUL		
)	Applicant: TM MAKHANYA ID NO. 7403205881088 Association: MANDINI-SUNDUMBILI AND TUGELA TAXI O.A	4)	Applicant Address: MACHIBINI AREA MATHONSI RESERVE MANDENI 4490		
)	Existing Licence Holder: NOT APPLICABLE ID NO. NOT APPLICABLE	6)	Existing Licence Holder Address: NOT APPLICABLE		
)	Type of application: NEW OPERATING LICENCE	8)	Operating Licence Number: NOTAVAILABLE		
)	Vehicle Type: MINIBUS	10)	1 X 15 (SEATED) + 0 (STANDING)		
1)					
2.1	196RCN8500T508 - MANDINI TO OTHINI FROM MANDENI TAXI RANK TURNS LEFT TO P 459, RIGHT TO UNNAMED ROAD, UNTIL REACHING KHENANA, AND RETURN ON THE UNNAMED ROAD LEFT TO P459 AND THEN TURN RIGHT AND IMMEDIATE LEFT TO MANDENI TAXI RANK. NOTE: TO ALL ROADS THAT HAVE BEEN MENTIONED ABOVE ARE LOCAL OPERATION, THERE IS PICKING AND SETTING DOWN OF PASSENGERS UNTIL REACHING MANDENI TAXI RANK.				
2.2	196RCN8500T516 - MANDINI TO VUTHA FROM MANDENI TAXI RANK LEFT TO P 459, LEFT TO UNNAMED ROA CLINIC .PASS NYONI UNTIL REACHING VUTHA AND RETURN BACK V NOTE: TO ALL ROADS THAT HAVE BEEN MENTIONED ABOVE ARE LO UNTIL REACHING MANDENI TAXI RANK.	WITH P459 TO M	ANDENI TAXI RANK.		
2.3	196RCN8500T532 - MANDENI TO KWATASI FROM MANDENI TAXI RANK RIGHT TO P459, AND RIGHT TO ROAD 2: UNNAMED ROAD LEFT TO P458 LEFT TO P569 AND RETURN TO MAN NOTE: TO ALL ROADS THATHAVE BEEN MENTIONED ABOVE ARE LC REACHING MANDENITAXI RANK.	NDENI TAXI RAN	K ON THE SAME ROUTE.		
2.4	196RCN8500T540 - MANDINI TO PMB/MSUNDUZI FROM MANDENI TAXI RANK LEFT TO P459, LEFT TO BROXWN STRE RIVER AND RETURN TO UNNAMED STREET, TO YELLOW STREET RI NOTE: TO ALL ROADS THAT HAVE BEEN MENTIONED ABOVE ARE LO UNTIT REACHING MANDENI TAXI RANK.	IGHT TO GREEN	STREET, RIGHT TO P459 INTO MANDENI TAXI RANK.		
2.5	196RCN8500T548 - MANDINI TO MASOMONCO FROM MANDENI TAXI RANK LEFT TO P459, LEFT TO MASOMONCO F RANK. NOTE: TO ALL ROADS THAT HAVE BEEN MENTIONED ABOVE ARE LO UNTIL REACHING MANDENI TAXI RANK.				
2.6	UNTIL REACHING MANDENI TAXI RANK. 196RCN8500T564 - MANDINI TO WHITE CITY FROM MANDENI TAXI RANK LEFT TO P459 LEFT TO LNKONJANE ROAD, RIGHT TO MAFUNDA ROAD, LEFT TO NEMBE ROAD, RIGHT TO PHUMULA ROAD, RIGHT TO MALANDELA ROAD INTO P459 AND TURN RIGHT TO MANDENI TAXI RANK. NOTE: TO ALL ROADS THAT HAVE BEEN MENTIONED ABOVE ARE LOCAL OPERATION, THERE IS PICKING AND SETTING DOWN OF PASSENGERS UNTIL REACHING MANDENITAXI RANK.				
2.7	196RCN8500T572 - MANDINI TO CHAPPIES FROM MANDENI TAXI RANK LEFT TO P459, LEFT TO NKONJANE RO/ ROAD LEFT TO ROAD R116, LEFT TO, GCUMASHE ROAD, RIGHT TO LEFT TO ROAD 92, RIGHT TO EKUTHULENI ROAD. LEFT TO MASAKH NOTE: TO ALL ROADS THAT HAVEBEEN MENTIONED ABOVE ARE LC REACHING MANDENITAXI RANK.	INTSHE ROAD, F	RIGHT TO MABHENGWANE ROAD, LEFT TO MASAKHANE ROAD, D P459 AND RIGHT TO MANDENI TAXI RANK		
2.8	196RCN8500T596 - MANDINI TO IRELAND STREET FROM MANDENI TAXI RANK LEFT TO P459 LEFT TO NKONJANE STRI SALVESH ROAD, LEFT TO UMVEWVE, RIGHT TO IMBILA ROAD, LEFT ROAD 61, LEFT TO PHUMULA ROAD AND RETURN ON THE SAME RC NOTE: TO ALL ROADS THAT HAVE BEEN MENTIONED ABOVE ARE LO UNTIL REACHING MANDENI TAXI RANK.	T TO SIYAKHULA	ROAD, RIGHT TO ROAD 67, RIGHT TO NDUMO ROAD, LEFT TO NI TAXI RANK.		
2.9	2206WA1205GJ10047523 - MANDINI TO STANGER				
	FROM MANDINI TAXI RANK MAKE USE OF OUTWARD ROUTES AS DE BLYTHEDALE BEACH IN STANGER TURN RIGHT INTO LINK STREET RANK. RETURN USING THE SAME ROUTE	ETAILED IN ROU AND RIGHT AGA	TE 1 ABOVE THEN AT AN INTERSECTION OF R102 AND IN JOINING BALCOMB STREET THEN LEFT INTO STANGER TAXI		
2.10	2206WA2100DX10047487 - MANDINI TAXI RANK TO MELMOTH TAXI R FROM MANDINI TAXI RANK USE THE OUTWARD ROUTES AS STATED STREET TURN RIGHT INTO VICTORIA STREET AND THEN TURN LEF	D IN ROUTE 2 AE			
	FROM MELMOTH TAXI RANK TURN RIGHT INTO VICTORIA STREET A BACKWARDS TO THE STARTING POINT USING THE SAME FORWARD		PIET RETIEF STREET BECOMING R66 PROCEED ALONG		
2.11	2206WA2202H110047518 - MANDINI TO EMPANGENI				
	FROM MANDINI TAXI RANK EITHER DRIVE ALONG ROAD NO.P459 TH NO.P459 BECOMING WHITE STREET AT ISITHEBE AND PROCEED AL BECOMES GRANTHAM HIGHWAY THEN TURN RIGHT TOWARDS FOU INTO A DRIVE-WAY WHICH LEADS TO EMPANGENI TAXI RANK A AND	LONG AS DETAIL JRTH AVENUE C	ED ABOVE IN ROUTE 2 TOWARDS R102,AT EMPANGENI R102 IRCLE THEN LEFT AND DRIVE ALONG TANNER ROAD THEN RIGH		
	REVERSE ROUTE.				
	FROM EMPANGENI TAXI RANK JOIN TANNER ROAD THEN TURN LEF THE SAME FORWARD ROUTE TO DRIVE BACK TO THE STARTING PO		TO FOURTH AVENUE CIRCLE AND PROCEED ALONG R102, USE		

	transport	GAZETTE
Q	Department:	LGKZNG16-2024-JUL
4	Transport Province of KwaZulu-Natal	REGION: ALL
12.12	TURN LEFT INTO ROAD NO.258 THEN PROCEED ONTO AN BLYTHEDALE BEACH DRIVE ALONG R74 AND THEN JOIN II LEFT INTO M4, THEN PROCEED TOWARDS THE CITY CEN ROAD. PROCEED ALONG AND TURN RIGHT INTO LEOPOLI	N TAXI RANK AD ROAD FROM THE RANK THEN TURN RIGHT INTO ROAD NO.P459, DRIVE ALONG THEN ON RAMP TO RIO2, TURN LEFT SOUTHWARDS ALONG RIO2.AT STANGER TURN LEFT INTO NTO N2 FREEWAY. PROCEED ALONG N2 FREEWAY AND TURN LEFT AT UMHLANGA INTO M41 TRE ALONG MA AND TURN RIGHT INTO M17W ARGYLE ROAD THEN LEFT INTO RIO2 UMGENI D STREET THEN LEFT MARKET ROAD AND THEN JOIN WILLIAMS ROAD. TURN RIGHT INTO SHT INTO ALICE STREET AND THEN LEFT INTO ALBERT STREET AND PARK ON THE RIGHT
	CLOETE JUNCTION TURN LEFT INTO N3 TOWARDS EAST PROCEED ALONG AND DROP OFF PASSENGERS AT BERE AND PROCEED AS STATED ABOVE TO THE FINAL DESTIN/	IN ROUTE 1.ALONG ROAD NO.258 TURN RIGHT INTO N2 FREEWAY DRIVE ALONG AND AT E.B. THEN JOIN OLD DUTCH ROAD BECOMING ALICE STREET THEN RIGHT INTO MARKET ROAD A STATION THEN PROCEED ALONG WILLIAMS ROAD AND TURN RIGHT INTO SMIT STREET ATION.
		O UMGENI ROAD TURN RIGHT INTO LEOPOLD STREET AND JOIN CANONGATE ROAD THEN WARDS USING THE SAME FORWARD ROUTE AS STATED ABOVE OR DRIVE ALONG UMGENI JTE ABOVE.
12.13	ALONG N2 FREE WAY. DRIVE ALONG N2 AND AFTER PASS	TUBA TAXI RANK MENTIONED IN ROUTE 2 ABOVE THEN ALONG ROAD NO. 258 TURN LEFT AND PROCEED SING KWAMSANE TOWNSHIP TURN RIGHT INTO ROAD NO.P237/ R618 PROCEED ALONG IT INTO INYATHI ROAD RIGHT AGAIN INTO INKOSI MTUBATUBA ROAD THEN PROCEED
	RETURN ROUTE FROM MTUBATUBA TAXI RANK DRIVE ALONG INKOSI MTU THE SAME FORWARD ROUTE.	BATUBA ROAD THE TURN LEFT INTO INYATHI ROAD AND THEN DRIVE BACKWARDS USING
12.14	2206WA2206W900047517 - MANDINI TAXI RANK TO NONGO	DMA
	FROM MANDINI TAXI RANK USE THE OUTWARDS ROUTES BECOMING KING DINIZULU HIGHWAY IN ULUNDI WHICH C THEN IN NONGOMA STILL ALONG THE SAME ROUTE TURM	HANGES BACK TO R66 AFTER PASSING ULUNDI,
	REVERSE ROUTE.	
	FROM NONGOMA TAXI RANK TURN RIGHT INTO R66 THEN	PROCEED STRAIGHT TO THE STARTING POINT USING THE SAME FORWARD ROUTE.
12.15	2206WA22071T10047514 - MANDINI TO ESHOWE	
	FROM MANDINI TAXI RANK TURN LEFT INTO ROAD NO.P44 ALSO CHANGES INTO ROAD NO.P265, PROCEED ALONG A PROCEED ALONG R66, TURN LEFT INTO ROAD NO.P323 B OSBORNE ROAD AND INTO A ROAD WHICH LEADS TO ESH	ND TURN LEFT AND JOIN R102.TURN LEFT AND ECOMING JOHN ROSS HIGHWAY THEN RIGHT INTO
	ALTERNATIVE ROUTE: FROM MANDINI TAXI RANK TURN RIGHT INTO ROAD NO.45 STRAIGHT AND TURN LEFT INTO R102 THEN DRIVE ALONG	
	ALTERNATIVELY: DRIVE ALONG ROAD NO.258 AND TURN LEFT INTO N2 FRE AND PROCEED ALONG R66 THEN LEFT TURN INTO KANGG BUTHELEZI DRIVE AND LEFT INTO OSBORNE ROAD THEN TAXI RANK.	ELA ROAD AND LEFT TURN IN TO MANGOSUTHU
	BACKWARDS USING THE SAME FORWARD ROUTE OR FRO	THEN RIGHT INTO JOHN ROSS HIGHWAY BECOMING ROAD NO.P323 AND THEN DRIVE OM JOHN ROSS HIGHWAY PROCEED INTO OSBORNE ROAD, THEN RIGHT INTO ELA ROAD THEN RIGHT INTO R66 AND DRIVE BACKWARDS USING THE SAME FORWARD
12.16	2206WA22074410047527 - MANDINI TAXI RANK TO MKUZE FROM MANDINI TAXI RANK MAKE USE OF OUTWARDS RO STATED IN ROUTE 14 ABOVE AND ARRIVE AT MKUZE TAX	UTES AS DETAILED IN ROUTES 8 & 9 ABOVE, THEN ALONG R102 PROCEED ALONG AS
12.17	INTO KING DINIZULU HIGHWAY IN ULUNDI TURN RIGHT IN	TAXI RANK AS STATED IN ROUTE 2 ABOVE THEN ALONG R66/ R34 BECOMING R66 WHICH CHANGES TO PRINCESS MAGOGO STREET THEN LEFT INTO ULUNDI TAXI RANK.
	BACKWARDS ALONG THE SAME FORWARD ROUTE.	AGOGO STREET THEN LEFT INTO KING DINIZULU HIGHWAY BECOMING R66 THEN DRIVE
12.18	ROAD TO EMPANGENI TAXI RANK DROP OFF AND PICK UP	JRN RIGHT FROM MANDINI ROBOT, TURN LEFT INTO R102 (N2), TURN RIGHT USING TANNER P AT THE RANK, BACK TO MANDINI USING THE SAME ROUTE
12.19	GREEN STREET THEN DRIVE ALONG ALL THE MAIN STREE	ISITHEBE, SUNDUMBILI TO ISITHEBE INDUSTRIAL AREA ROUTE 2 ABOVE THEN AT ISITHEBE TURN LEFT INTO BLUE STREET THEN GO ALONG ETS SUCH AS YELLOW STREET , BROWN STREET, ORANGE STREET AND RED STREET.
	RETURN ROUTE FROM AGREED UPON PICK-UP POINTS IN ISITHEBE INDUS SAME FORWARD ROUTE.	STRIAL AREA DRIVE ALONG ALL MAIN STREETS BACK TO THE STARTING POINT USING THE
12.20	KZNNRCBC601NS110596 - MANDENI TO REDHILL	
	ROAD, LEFT TO IMVUBU ROAD, RIGHT TO ROAD 55, LEFT	NJANE ROAD, RIGHT TO MAFUNDA ROAD, LEFT TO BAMBANANI ROAD, LEFT TO INSIMBA TO NEMBE ROAD, INTO P459, RIGHT TO MANDENI TAXI RANK. VE ARE LOCAL OPERATION, THERE IS PICKING AND SETTING DOWN OF PASSENGERS



LGKZNG16-2024-JUL

REGION: ALL

		transport Department: Transport		GAZETTE LGKZNG16-2024-JUL
4	AUTOMALINE SAUTH	Province of KwaZulu-Natal		REGION: ALL
1)	Application Nun	nber: APP0178933	2)	Gazette Number: LGKZNG16-2024-JUL
3)	Applicant: TM M ID NO. 74032058 Association: MA		4)	Applicant Address: MACHIBINI AREA MATHONSI RESERVE MANDENI 4490
5)	Existing Licence ID NO. NOT APP	e Holder: NOT APPLICABLE PLICABLE	6)	Existing Licence Holder Address: NOT APPLICABLE
7)	Type of applicat	tion: NEW OPERATING LICENCE	8)	Operating Licence Number: NOTAVAILABLE
9)	Vehicle Type: M		10)	1 X 15 (SEATED) + 0 (STANDING)
11)	Region: ILEMBE			
12.1	FROM MANDENI LEFT TO P459 A NOTE: TO ALL R UNTIL REACHIN	ND THEN TURN RIGHT AND IMMEDIATE LEFT TO OADS THAT HAVE BEEN MENTIONED ABOVE AR G MANDENI TAXI RANK.	MANDENI TAXI RAN	IL REACHING KHENANA, AND RETURN ON THE UNNAMED ROAD, IK. IN, THERE IS PICKING AND SETTING DOWN OF PASSENGERS
12.2	FROM MANDENI CLINIC .PASS N NOTE: TO ALL R	YONI UNTIL REACHING VUTHA AND RETURN BAC	CK WITH P459 TO M	ON AN UNNAMED ROAD, TURN RIGHT TO P459 PASS ISITHEBE ANDENI TAXI RANK. IN, THERE IS PICKING AND SETTING DOWN OF PASSENGERS
12.3	FROM MANDEN UNNAMED ROAL NOTE: TO ALL R	D LEFT TO P458 LEFT TO P569 AND RETURN TO I	MANDENI TAXI RANI	INAMED ROAD AND REACH INDIAN VILLAGE, RETURN TO K ON THE SAME ROUTE. N, THERE IS PICKING AND SETTING DOWN OF PASSENGERS UNTIL
12.4	FROM MANDENI RIVER AND RET NOTE: TO ALL R	URN TO UNNAMED STREET, TO YELLOW STREE	T RIGHT TO GREEN	ELLOW STREET RIGHT TO UNNAMED ROAD PASS UMSUNDUZI STREET, RIGHT TO P459 INTO MANDENI TAXI RANK. IN, THERE IS PICKING AND SETTING DOWN OF PASSENGERS
12.5	FROM MANDENI RANK. NOTE: TO ALL R			HULELE STORE RIGHT TO P459 AND RIGHT TO MANDENI TAXI
12.6	FROM MANDENI ROAD, RIGHT TO NOTE: TO ALL R	D MALANDELA ROAD INTO P459 AND TURN RIGH	T TO MANDENI TAX	AFUNDA ROAD, LEFT TO NEMBE ROAD, RIGHT TO PHUMULA I RANK. N, THERE IS PICKING AND SETTING DOWN OF PASSENGERS
12.7	FROM MANDENI ROAD LEFT TO I LEFT TO ROAD S NOTE: TO ALL R	ROAD R116, LEFT TO, GCUMASHE ROAD, RIGHT 92, RIGHT TO EKUTHULENI ROAD. LEFT TO MASA	TO INTSHE ROAD, F AKHANE ROAD, INTO	AFUNDA ROAD, LEFT TO NEMBE ROAD, LEFT TO MASAKHANE RIGHT TO MABHENGWANE ROAD, LEFT TO MASAKHANE ROAD, D P459 AND RIGHT TO MANDENI TAXI RANK N, THERE IS PICKING AND SETTING DOWN OF PASSENGERS UNTIL
12.8	FROM MANDENI SALVESH ROAD ROAD 61, LEFT NOTE: TO ALL R	, LEFT TO UMVEMVE, RIGHT TO IMBILA ROAD , L TO PHUMULA ROAD AND RETURN ON THE SAME	EFT TO SIYAKHULA ROUTE TO MANDE	MAFUNDA STREET, LEFT TO BAMBANANI STREET, RIGHT TO ROAD, RIGHT TO ROAD 67, RIGHT TO NDUMO ROAD, LEFT TO NI TAXI RANK. N, THERE IS PICKING AND SETTING DOWN OF PASSENGERS
12.9		0047523 - MANDINI TO STANGER		
	BLYTHEDALE BE			TE 1 ABOVE THEN AT AN INTERSECTION OF R102 AND IN JOINING BALCOMB STREET THEN LEFT INTO STANGER TAXI
12.10	FROM MANDINI	10047487 - MANDINI TAXI RANK TO MELMOTH TA TAXI RANK USE THE OUTWARD ROUTES AS STA RIGHT INTO VICTORIA STREET AND THEN TURN I	TED IN ROUTE 2 AE	OVE THEN ALONG R66/ R34 MELMOTH BECOMING PIET RETIEF H TAXI RANK.
		H TAXI RANK TURN RIGHT INTO VICTORIA STREE O THE STARTING POINT USING THE SAME FORW		IET RETIEF STREET BECOMING R66 PROCEED ALONG
12.11	2206WA2202H11	0047518 - MANDINI TO EMPANGENI		
	NO.P459 BECOM BECOMES GRAM	ING WHITE STREET AT ISITHEBE AND PROCEED	D ALONG AS DETAIL FOURTH AVENUE C	NO.258 TOWARDS R102 NORTHWARDS OR DRIVE ALONG ROAD ED ABOVE IN ROUTE 2 TOWARDS R102,AT EMPANGENI R102 IRCLE THEN LEFT AND DRIVE ALONG TANNER ROAD THEN RIGHT INTO A LONG DISTANCE TAXI RANK.
	REVERSE ROUT	Έ.		

22		transport Department:		GAZETTE
	ALLER ALLER	Transport Province of KwaZulu-Nata	1	REGION: ALL
12.12	FROM MANDINI TURN LEFT INTO BLYTHEDALE BE LEFT INTO M4, ROAD. PROCEEL SMITH STREET	D ROAD NO.258 THEN PROCEED ONT CACH DRIVE ALONG R74 AND THEN JO THEN PROCEED TOWARDS THE CITY D ALONG AND TURN RIGHT INTO LEO	WARD ROAD FROM THE RANK THEN TURN RIGH O AN ON RAMP TO R102, TURN LEFT SOUTHWAR DIN INTO N2 FREEWAY. PROCEED ALONG N2 FRI	IDS ALONG R102.AT STÄNGER TURN LEFT INTO EEWAY AND TURN LEFT AT UMHLANGA INTO M41 W ARGYLE ROAD THEN LEFT INTO R102 UMGENI HEN JOIN WILLIAMS ROAD. TURN RIGHT INTO
	CLOETE JUNCTI PROCEED ALON	TAXI RANK PROCEED AS STATED ABO ION TURN LEFT INTO N3 TOWARDS EA	AST THEN JOIN OLD DUTCH ROAD BECOMING AL BEREA STATION THEN PROCEED ALONG WILLIAM	HT INTO N2 FREEWAY DRIVE ALONG AND AT E.B. LICE STREET THEN RIGHT INTO MARKET ROAD MS ROAD AND TURN RIGHT INTO SMIT STREET
	PROCEED STRA	R'S CENTRE TAXI RANK EITHER RIGHT		D STREET AND JOIN CANONGATE ROAD THEN TE AS STATED ABOVE OR DRIVE ALONG UMGENI
12.13	FROM MANDINI ALONG N2 FREE	E WAY. DRIVE ALONG N2 AND AFTER F T INTO RIVERVIEW ROAD AND THEN	UBATUBA TAXI RANK ES MENTIONED IN ROUTE 2 ABOVE THEN ALON ASSING KWAMSANE TOWNSHIP TURN RIGHT IN RIGHT INTO INYATHI ROAD RIGHT AGAIN INTO IN	TO ROAD NO.P237/ R618 PROCEED ALONG
	RETURN ROUTE FROM MTUBATU	JBA TAXI RANK DRIVE ALONG INKOSI	MTUBATUBA ROAD THE TURN LEFT INTO INYATI	HI ROAD AND THEN DRIVE BACKWARDS USING
12.14	2206WA2206W90	00047517 - MANDINI TAXI RANK TO NO	NGOMA	
	BECOMING KING	G DINIZULU HIGHWAY IN ULUNDI WHIC	JTES AS STATED IN ROUTE 2 ABOVE THEN ALON CH CHANGES BACK TO R66 AFTER PASSING ULU FURN LEFT INTO NONGOMA TAXI RANK.	
	REVERSE ROUT	ſE.		
12.15		IA TAXI RANK TURN RIGHT INTO R66 T 0047514 - MANDINI TO ESHOWE	THEN PROCEED STRAIGHT TO THE STARTING PC	DINT USING THE SAME FORWARD ROUTE.
	FROM MANDINI ALSO CHANGES PROCEED ALON	TAXI RANK TURN LEFT INTO ROAD NO SINTO ROAD NO.P265, PROCEED ALO	D.P459 BECOMING WHITE STREET AT ISITHEBE V NG AND TURN LEFT AND JOIN R102.TURN LEFT / 23 BECOMING JOHN ROSS HIGHWAY THEN RIGH D ESHOWE TAXI RANK.	AND
		TAXI RANK TURN RIGHT INTO ROAD N	10.459 TURN LEFT INTO ROAD NO. 258 PROCEEL LONG AS STATED ABOVE TO THE FINAL DESTINA	
	AND PROCEED	OAD NO.258 AND TURN LEFT INTO N2 ALONG R66 THEN LEFT TURN INTO KA	FREE WAY THEN LEFT INTO R66 ESHOWE DIRE INGELA ROAD AND LEFT TURN IN TO MANGOSU HEN RIGHT INTO A ROAD WHICH LEADS TO ESH	THU
	BACKWARDS US	TAXI RANK TURN LEFT INTO MAIN RC SING THE SAME FORWARD ROUTE OF	DAD THEN RIGHT INTO JOHN ROSS HIGHWAY BE R FROM JOHN ROSS HIGHWAY PROCEED INTO C ANGELA ROAD THEN RIGHT INTO R66 AND DRIVE	SBORNE ROAD, THEN RIGHT INTO
12.16	FROM MANDINI	0047527 - MANDINI TAXI RANK TO MKI TAXI RANK MAKE USE OF OUTWARDS TE 14 ABOVE AND ARRIVE AT MKUZE	ROUTES AS DETAILED IN ROUTES 8 & 9 ABOVE	, THEN ALONG R102 PROCEED ALONG AS
12.17	FROM MANDINI		NDI TAXI RANK TES AS STATED IN ROUTE 2 ABOVE THEN ALONG IT INTO PRINCESS MAGOGO STREET THEN LEFT	
	BACKWARDS AL	AXI RANK TURN RIGHT INTO PRINCES LONG THE SAME FORWARD ROUTE.	SS MAGOGO STREET THEN LEFT INTO KING DINI	ZULU HIGHWAY BECOMING R66 THEN DRIVE
12.18	FROM MANDINI			EFT INTO R102 (N2), TURN RIGHT USING TANNER HE SAME ROUTE
12.19	FROM MANDINI	TAXI RANK DRIVE ALONG AS DETAILE	ENS/ISITHEBE, SUNDUMBILI TO ISITHEBE INDUS D IN ROUTE 2 ABOVE THEN AT ISITHEBE TURN I TREETS SUCH AS YELLOW STREET , BROWN ST	LEFT INTO BLUE STREET THEN GO ALONG
	RETURN ROUTE FROM AGREED SAME FORWARI	UPON PICK-UP POINTS IN ISITHEBE IN	NDUSTRIAL AREA DRIVE ALONG ALL MAIN STREE	ETS BACK TO THE STARTING POINT USING THE
12.20	KZNNRCBC601N	NS110596 - MANDENI TO REDHILL		
	ROAD, LEFT TO NOTE: TO ALL R	IMVUBU ROAD, RIGHT TO ROAD 55, LI	NKONJANE ROAD, RIGHT TO MAFUNDA ROAD, L EFT TO NEMBE ROAD, INTO P459, RIGHT TO MAN ABOVE ARE LOCAL OPERATION, THERE IS PICKI	NDENI TAXI RANK.



GAZETTE

REGION: ALL

2	Department: Transport Province of KwaZulu-Natal		GAZETTE LGKZNG16-2024-JUL REGION: ALL
)	Application Number: APP0178934	2)	Gazette Number: LGKZNG16-2024-JUL
)	Applicant: TM MAKHANYA ID NO. 7403205881088 Association: MANDINI-SUNDUMBILI AND TUGELA TAXI O.A	4)	Applicant Address: MACHIBINI AREA MATHONSI RESERVE MANDENI 4490
)	Existing Licence Holder: NOT APPLICABLE ID NO. NOT APPLICABLE	6)	Existing Licence Holder Address: NOT APPLICABLE
)	Type of application: NEW OPERATING LICENCE	8)	Operating Licence Number: NOTAVAILABLE
)	Vehicle Type: MINIBUS	10)	1 X 15 (SEATED) + 0 (STANDING)
1)			
2.1	196RCN8500T508 - MANDINI TO OTHINI FROM MANDENI TAXI RANK TURNS LEFT TO P 459, RIGHT TO UNNA LEFT TO P459 AND THEN TURN RIGHT AND IMMEDIATE LEFT TO MA NOTE: TO ALL ROADS THAT HAVE BEEN MENTIONED ABOVE ARE LU UNTIL REACHING MANDENI TAXI RANK.	NDENI TAXI RAN	IK.
2.2	196RCN8500T516 - MANDINI TO VUTHA FROM MANDENI TAXI RANK LEFT TO P 459, LEFT TO UNNAMED ROA CLINIC .PASS NYONI UNTIL REACHING VUTHA AND RETURN BACK V NOTE: TO ALL ROADS THAT HAVE BEEN MENTIONED ABOVE ARE LO UNTIL REACHING MANDENI TAXI RANK.	VITH P459 TO M	ANDENI TAXI RANK.
2.3	196RCN8500T532 - MANDENI TO KWATASI FROM MANDENI TAXI RANK RIGHT TO P459, AND RIGHT TO ROAD 2 UNNAMED ROAD LEFT TO P458 LEFT TO P569 AND RETURN TO MAN NOTE: TO ALL ROADS THATHAVE BEEN MENTIONED ABOVE ARE LC REACHING MANDENITAXI RANK.	NDENI TAXI RAN	K ON THE SAME ROUTE.
2.4	196RCN8500T540 - MANDINI TO PMB/MSUNDUZI FROM MANDENI TAXI RANK LEFT TO P459, LEFT TO BROXWN STRE RIVER AND RETURN TO UNNAMED STREET, TO YELLOW STREET R NOTE: TO ALL ROADS THAT HAVE BEEN MENTIONED ABOVE ARE LI UNTIT REACHING MANDENI TAXI RANK.	IGHT TO GREEN	STREET, RIGHT TO P459 INTO MANDENI TAXI RANK.
2.5	196RCN8500T548 - MANDINI TO MASOMONCO FROM MANDENI TAXI RANK LEFT TO P459, LEFT TO MASOMONCO F RANK. NOTE: TO ALL ROADS THAT HAVE BEEN MENTIONED ABOVE ARE LU UNTIL REACHING MANDENI TAXI RANK.		
2.6	196RCN8500T564 - MANDINI TO WHITE CITY FROM MANDENI TAXI RANK LEFT TO P459 LEFT TO LNKONJANE RO ROAD, RIGHT TO MALANDELA ROAD INTO P459 AND TURN RIGHT TI NOTE: TO ALL ROADS THAT HAVE BEEN MENTIONED ABOVE ARE LU UNTIL REACHING MANDENITAXI RANK.	O MANDENI TAX	I RANK.
2.7	196RCN8500T572 - MANDINI TO CHAPPIES FROM MANDENI TAXI RANK LEFT TO P459, LEFT TO NKONJANE RO/ ROAD LEFT TO ROAD R116, LEFT TO, GCUMASHE ROAD, RIGHT TO LEFT TO ROAD 92, RIGHT TO EKUTHULENI ROAD. LEFT TO MASAKH NOTE: TO ALL ROADS THAT HAVEBEEN MENTIONED ABOVE ARE LC REACHING MANDENITAXI RANK.	INTSHE ROAD, F	RIGHT TO MABHENGWANE ROAD, LEFT TO MASAKHANE ROAD, D P459 AND RIGHT TO MANDENI TAXI RANK
2.8	196RCN8500T596 - MANDINI TO IRELAND STREET FROM MANDENI TAXI RANK LEFT TO P459 LEFT TO NKONJANE STR SALVESH ROAD, LEFT TO UMVEWLE, RIGHT TO IMBILA ROAD, LEFT ROAD 61, LEFT TO PHUMULA ROAD AND RETURN ON THE SAME RC NOTE: TO ALL ROADS THAT HAVE BEEN MENTIONED ABOVE ARE LI UNTIL REACHING MANDENI TAXI RANK.	TO SIYAKHULA	. ROAD, RIGHT TO ROAD 67, RIGHT TO NDUMO ROAD, LEFT TO NI TAXI RANK.
2.9	2206WA1205GJ10047523 - MANDINI TO STANGER		
	FROM MANDINI TAXI RANK MAKE USE OF OUTWARD ROUTES AS DI BLYTHEDALE BEACH IN STANGER TURN RIGHT INTO LINK STREET RANK. RETURN USING THE SAME ROUTE	ETAILED IN ROU AND RIGHT AGA	TE 1 ABOVE THEN AT AN INTERSECTION OF R102 AND IN JOINING BALCOMB STREET THEN LEFT INTO STANGER TAXI
2.10	2206WA2100DX10047487 - MANDINI TAXI RANK TO MELMOTH TAXI F FROM MANDINI TAXI RANK USE THE OUTWARD ROUTES AS STATEI STREET TURN RIGHT INTO VICTORIA STREET AND THEN TURN LEF	D IN ROUTE 2 AE	
	FROM MELMOTH TAXI RANK TURN RIGHT INTO VICTORIA STREET A BACKWARDS TO THE STARTING POINT USING THE SAME FORWARI		PIET RETIEF STREET BECOMING R66 PROCEED ALONG
2.11	2206WA2202H110047518 - MANDINI TO EMPANGENI		
	FROM MANDINI TAXI RANK EITHER DRIVE ALONG ROAD NO.P459 TH NO.P459 BECOMING WHITE STREET AT ISITHEBE AND PROCEED AL BECOMES GRANTHAM HIGHWAY THEN TURN RIGHT TOWARDS FOU INTO A DRIVE-WAY WHICH LEADS TO EMPANGENI TAXI RANK A AND	ONG AS DETAIL	ED ABOVE IN ROUTE 2 TOWARDS R102,AT EMPANGENI R102 IRCLE THEN LEFT AND DRIVE ALONG TANNER ROAD THEN RIGH
	REVERSE ROUTE.		
	FROM EMPANGENI TAXI RANK JOIN TANNER ROAD THEN TURN LEF THE SAME FORWARD ROUTE TO DRIVE BACK TO THE STARTING PO	T AND DRIVE IN	TO FOURTH AVENUE CIRCLE AND PROCEED ALONG R102, USE

		transport	GAZETTE		
Q.		Department:	LGKZNG16-2024-JUL		
4	AUTORIAL SUIT	Transport Province of KwaZulu-Natal	REGION: ALL		
12.12	FROM MANDINI TURN LEFT INT BLYTHEDALE B LEFT INTO M4, ROAD. PROCEE SMITH STREET	O ROAD NO.258 THEN PROCEED ONTO AN ON RAM EACH DRIVE ALONG R74 AND THEN JOIN INTO N2 F THEN PROCEED TOWARDS THE CITY CENTRE ALO D ALONG AND TURN RIGHT INTO LEOPOLD STREE	NNK FROM THE RANK THEN TURN RIGHT INTO ROAD NO.P459, DRIVE ALONG THEN P TO R102, TURN LEFT SOUTHWARDS ALONG R102.AT STANGER TURN LEFT INTO REEWAY. PROCEED ALONG N2 FREEWAY AND TURN LEFT AT UMHLANGA INTO M41 NG M4 AND TURN RIGHT INTO M17W ARGYLE ROAD THEN LEFT INTO R102 UMGENI T THEN LEFT MARKET ROAD AND THEN JOIN WILLIAMS ROAD. TURN RIGHT INTO ALICE STREET AND THEN LEFT INTO ALBERT STREET AND PARK ON THE RIGHT		
	CLOETE JUNCT PROCEED ALON	TAXI RANK PROCEED AS STATED ABOVE IN ROUTI ION TURN LEFT INTO N3 TOWARDS EAST THEN JOI	E 1.ALONG ROAD NO.258 TURN RIGHT INTO N2 FREEWAY DRIVE ALONG AND AT E.B N OLD DUTCH ROAD BECOMING ALICE STREET THEN RIGHT INTO MARKET ROAD N THEN PROCEED ALONG WILLIAMS ROAD AND TURN RIGHT INTO SMIT STREET		
	PROCEED STRA ROAD THEN PR	R'S CENTRE TAXI RANK EITHER RIGHT INTO UMGEN AIGHT INTO N3 FREEWAY AND DRIVE BACKWARDS OCEED AS STATED IN THE FORWARD ROUTE ABOV			
12.13	FROM MANDINI ALONG N2 FREE	E WAY. DRIVE ALONG N2 AND AFTER PASSING KWA T INTO RIVERVIEW ROAD AND THEN RIGHT INTO II	XI RANK ED IN ROUTE 2 ABOVE THEN ALONG ROAD NO. 258 TURN LEFT AND PROCEED MSANE TOWNSHIP TURN RIGHT INTO ROAD NO.P237/ R618 PROCEED ALONG NYATHI ROAD RIGHT AGAIN INTO INKOSI MTUBATUBA ROAD THEN PROCEED		
	RETURN ROUTE FROM MTUBATE THE SAME FOR	JBA TAXI RANK DRIVE ALONG INKOSI MTUBATUBA	ROAD THE TURN LEFT INTO INYATHI ROAD AND THEN DRIVE BACKWARDS USING		
12.14	2206WA2206W9	00047517 - MANDINI TAXI RANK TO NONGOMA			
	BECOMING KIN	TAXI RANK USE THE OUTWARDS ROUTES AS STAT G DINIZULU HIGHWAY IN ULUNDI WHICH CHANGES DMA STILL ALONG THE SAME ROUTE TURN LEFT IN	BACK TO R66 AFTER PASSING ULUNDI,		
	REVERSE ROUTE.				
	FROM NONGON	IA TAXI RANK TURN RIGHT INTO R66 THEN PROCE	ED STRAIGHT TO THE STARTING POINT USING THE SAME FORWARD ROUTE.		
12.15	2206WA22071T1	0047514 - MANDINI TO ESHOWE			
	ALSO CHANGES	TAXI RANK TURN LEFT INTO ROAD NO.P459 BECOI S INTO ROAD NO.P265, PROCEED ALONG AND TURI VG R66, TURN LEFT INTO ROAD NO.P323 BECOMINO D AND INTO A ROAD WHICH LEADS TO ESHOWE TA	N LEFT AND JOIN R102.TURN LEFT AND 3 JOHN ROSS HIGHWAY THEN RIGHT INTO		
		ROUTE: TAXI RANK TURN RIGHT INTO ROAD NO.459 TURN TURN LEFT INTO R102 THEN DRIVE ALONG AS STA			
	AND PROCEED	Y: IOAD NO.258 AND TURN LEFT INTO N2 FREE WAY T ALONG R66 THEN LEFT TURN INTO KANGELA ROAI VE AND LEFT INTO OSBORNE ROAD THEN RIGHT IN) AND LEFT TURN IN TO MANGOSUTHU		
	BACKWARDS U	TAXI RANK TURN LEFT INTO MAIN ROAD THEN RIG SING THE SAME FORWARD ROUTE OR FROM JOHN	AHT INTO JOHN ROSS HIGHWAY BECOMING ROAD NO.P323 AND THEN DRIVE ROSS HIGHWAY PROCEED INTO OSBORNE ROAD, THEN RIGHT INTO D THEN RIGHT INTO R66 AND DRIVE BACKWARDS USING THE SAME FORWARD		
12.16	FROM MANDINI	0047527 - MANDINI TAXI RANK TO MKUZE TAXI RAN TAXI RANK MAKE USE OF OUTWARDS ROUTES AS ITE 14 ABOVE AND ARRIVE AT MKUZE TAXI RANK.	IK DETAILED IN ROUTES 8 & 9 ABOVE, THEN ALONG R102 PROCEED ALONG AS		
12.17	FROM MANDINI		IK ID IN ROUTE 2 ABOVE THEN ALONG R66/ R34 BECOMING R66 WHICH CHANGES DESS MAGOGO STREET THEN LEFT INTO ULUNDI TAXI RANK.		
	BACKWARDS A	TAXI RANK TURN RIGHT INTO PRINCESS MAGOGO S LONG THE SAME FORWARD ROUTE.	STREET THEN LEFT INTO KING DINIZULU HIGHWAY BECOMING R66 THEN DRIVE		
12.18	FROM MANDINI ROAD TO EMPA	NGENI TAXI RANK DROP OFF AND PICK UP AT THE	IT FROM MANDINI ROBOT, TURN LEFT INTO R102 (N2), TURN RIGHT USING TANNER RANK, BACK TO MANDINI USING THE SAME ROUTE		
12.19	FROM MANDINI		E, SUNDUMBILI TO ISITHEBE INDUSTRIAL AREA 2 ABOVE THEN AT ISITHEBE TURN LEFT INTO BLUE STREET THEN GO ALONG H AS YELLOW STREET , BROWN STREET, ORANGE STREET AND RED STREET.		
	RETURN ROUTE FROM AGREED SAME FORWAR	UPON PICK-UP POINTS IN ISITHEBE INDUSTRIAL A	REA DRIVE ALONG ALL MAIN STREETS BACK TO THE STARTING POINT USING THE		
12.20	KZNNRCBC601	NS110596 - MANDENI TO REDHILL			
	ROAD, LEFT TO NOTE: TO ALL F	IMVUBU ROAD, RIGHT TO ROAD 55, LEFT TO NEME	OAD, RIGHT TO MAFUNDA ROAD, LEFT TO BAMBANANI ROAD, LEFT TO INSIMBA IE ROAD, INTO P459, RIGHT TO MANDENI TAXI RANK. .OCAL OPERATION, THERE IS PICKING AND SETTING DOWN OF PASSENGERS		



LGKZNG16-2024-JUL

REGION: ALL

		transport Department: Transport		GAZETTE LGKZNG16-2024-JUL
	AND AND A DESCRIPTION OF A DESCRIPTION O	Province of KwaZulu-Natal		REGION: ALL
1)	Application Nun	nber: APP0178942	2)	Gazette Number: LGKZNG16-2024-JUL
3)	Applicant: NT G ID NO. 66081354 Association: MA		4)	Applicant Address: 37 PATRYS MANDENI
5)	Existing Licence ID NO. NOT APF	e Holder: NOT APPLICABLE PLICABLE	6)	4490 Existing Licence Holder Address: NOT APPLICABLE
7)	Type of applicat	ion: NEW OPERATING LICENCE	8)	Operating Licence Number: NOTAVAILABLE
9)	Vehicle Type: M		10)	1 X 15 (SEATED) + 0 (STANDING)
11)	Region: ILEMBE			
12.1	FROM MANDENI LEFT TO P459 A NOTE: TO ALL R UNTIL REACHIN	ND THEN TURN RIGHT AND IMMEDIATE LEFT TO OADS THAT HAVE BEEN MENTIONED ABOVE ARI G MANDENI TAXI RANK.	MANDENI TAXI RAN	IL REACHING KHENANA, AND RETURN ON THE UNNAMED ROAD, IK. N, THERE IS PICKING AND SETTING DOWN OF PASSENGERS
12.2	FROM MANDENI CLINIC .PASS N NOTE: TO ALL R	YONI UNTIL REACHING VUTHA AND RETURN BAC	K WITH P459 TO M	ON AN UNNAMED ROAD, TURN RIGHT TO P459 PASS ISITHEBE INDENI TAXI RANK. N, THERE IS PICKING AND SETTING DOWN OF PASSENGERS
12.3	FROM MANDENI UNNAMED ROAI NOTE: TO ALL R	D LEFT TO P458 LEFT TO P569 AND RETURN TO M	MANDENI TAXI RANI	INAMED ROAD AND REACH INDIAN VILLAGE, RETURN TO < ON THE SAME ROUTE. N, THERE IS PICKING AND SETTING DOWN OF PASSENGERS UNTIL
12.4	FROM MANDENI RIVER AND RET NOTE: TO ALL R	URN TO UNNAMED STREET, TO YELLOW STREE	T RIGHT TO GREEN	ELLOW STREET RIGHT TO UNNAMED ROAD PASS UMSUNDUZI STREET, RIGHT TO P459 INTO MANDENI TAXI RANK. N, THERE IS PICKING AND SETTING DOWN OF PASSENGERS
12.5	FROM MANDENI RANK. NOTE: TO ALL R		,	IULELE STORE RIGHT TO P459 AND RIGHT TO MANDENI TAXI N, THERE IS PICKING AND SETTING DOWN OF PASSENGERS
12.6	FROM MANDENI ROAD, RIGHT TO NOTE: TO ALL R	D MALANDELA ROAD INTO P459 AND TURN RIGH	T TO MANDENI TAX	AFUNDA ROAD, LEFT TO NEMBE ROAD, RIGHT TO PHUMULA I RANK. N, THERE IS PICKING AND SETTING DOWN OF PASSENGERS
12.7	FROM MANDENI ROAD LEFT TO I LEFT TO ROAD S NOTE: TO ALL R	ROAD R116, LEFT TO, GCUMASHE ROAD, RIGHT 92, RIGHT TO EKUTHULENI ROAD. LEFT TO MASA	TO INTSHE ROAD, F	AFUNDA ROAD, LEFT TO NEMBE ROAD, LEFT TO MASAKHANE RIGHT TO MABHENGWANE ROAD, LEFT TO MASAKHANE ROAD, D P459 AND RIGHT TO MANDENI TAXI RANK N, THERE IS PICKING AND SETTING DOWN OF PASSENGERS UNTIL
12.8	FROM MANDENI SALVESH ROAD ROAD 61, LEFT NOTE: TO ALL R	, LEFT TO UMVEMVE, RIGHT TO IMBILA ROAD , LI TO PHUMULA ROAD AND RETURN ON THE SAME	EFT TO SIYAKHULA ROUTE TO MANDE	AFUNDA STREET, LEFT TO BAMBANANI STREET, RIGHT TO ROAD, RIGHT TO ROAD 67, RIGHT TO NDUMO ROAD, LEFT TO NI TAXI RANK. N, THERE IS PICKING AND SETTING DOWN OF PASSENGERS
12.9		0047523 - MANDINI TO STANGER		
	BLYTHEDALE BE			TE 1 ABOVE THEN AT AN INTERSECTION OF R102 AND IN JOINING BALCOMB STREET THEN LEFT INTO STANGER TAXI
12.10	FROM MANDINI	10047487 - MANDINI TAXI RANK TO MELMOTH TAX TAXI RANK USE THE OUTWARD ROUTES AS STA NGHT INTO VICTORIA STREET AND THEN TURN L	TED IN ROUTE 2 AB	OVE THEN ALONG R66/ R34 MELMOTH BECOMING PIET RETIEF H TAXI RANK.
		H TAXI RANK TURN RIGHT INTO VICTORIA STREE O THE STARTING POINT USING THE SAME FORW.		IET RETIEF STREET BECOMING R66 PROCEED ALONG
12.11	2206WA2202H11	0047518 - MANDINI TO EMPANGENI		
	NO.P459 BECOM BECOMES GRAM	ING WHITE STREET AT ISITHEBE AND PROCEED) ALONG AS DETAIL FOURTH AVENUE C	NO.258 TOWARDS R102 NORTHWARDS OR DRIVE ALONG ROAD ED ABOVE IN ROUTE 2 TOWARDS R102,AT EMPANGENI R102 IRCLE THEN LEFT AND DRIVE ALONG TANNER ROAD THEN RIGHT INTO A LONG DISTANCE TAXI RANK.
	REVERSE ROUT	'E. ENI TAXI RANK JOIN TANNER ROAD THEN TURN		

		transport Department: Transport		GAZETTE LGKZNG16-2024-JUL REGION: ALL
	STATE STATE	Province of KwaZulu-Nata	al	REGION: ALL
12.12	FROM MANDINI TURN LEFT INTO BLYTHEDALE BI LEFT INTO M4, ROAD. PROCEE SMITH STREET	O ROAD NO.258 THEN PROCEED ONT EACH DRIVE ALONG R74 AND THEN J THEN PROCEED TOWARDS THE CITY D ALONG AND TURN RIGHT INTO LEC	TWARD ROAD FROM THE RANK THEN TURN RIG O AN ON RAMP TO R102, TURN LEFT SOUTHWA IOIN INTO N2 FREEWAY. PROCEED ALONG N2 FF	RDS ALONG R102.AT STANGER TURN LEFT INTO REEWAY AND TURN LEFT AT UMHLANGA INTO M41 7W ARGYLE ROAD THEN LEFT INTO R102 UMGENI THEN JOIN WILLIAMS ROAD. TURN RIGHT INTO
	CLOETE JUNCT PROCEED ALON	TAXI RANK PROCEED AS STATED AB ION TURN LEFT INTO N3 TOWARDS E	EAST THEN JOIN OLD DUTCH ROAD BECOMING A BEREA STATION THEN PROCEED ALONG WILLIA	GHT INTO N2 FREEWAY DRIVE ALONG AND AT E.B. ALICE STREET THEN RIGHT INTO MARKET ROAD MMS ROAD AND TURN RIGHT INTO SMIT STREET
	PROCEED STRA	R'S CENTRE TAXI RANK EITHER RIGH	BACKWARDS USING THE SAME FORWARD ROU	OLD STREET AND JOIN CANONGATE ROAD THEN ITE AS STATED ABOVE OR DRIVE ALONG UMGENI
12.13	FROM MANDINI ALONG N2 FREE	E WAY. DRIVE ALONG N2 AND AFTER FT INTO RIVERVIEW ROAD AND THEN	TUBATUBA TAXI RANK TES MENTIONED IN ROUTE 2 ABOVE THEN ALOI PASSING KWAMSANE TOWNSHIP TURN RIGHT I I RIGHT INTO INYATHI ROAD RIGHT AGAIN INTO I	NTO ROAD NO.P237/ R618 PROCEED ALONG
	RETURN ROUTE FROM MTUBATI THE SAME FOR	JBA TAXI RANK DRIVE ALONG INKOS	I MTUBATUBA ROAD THE TURN LEFT INTO INYA	THI ROAD AND THEN DRIVE BACKWARDS USING
12.14	2206WA2206W9	00047517 - MANDINI TAXI RANK TO NO	ONGOMA	
	BECOMING KING	G DINIZULU HIGHWAY IN ULUNDI WHI	UTES AS STATED IN ROUTE 2 ABOVE THEN ALO ICH CHANGES BACK TO R66 AFTER PASSING UL TURN LEFT INTO NONGOMA TAXI RANK.	NG R66 UNDI,
	REVERSE ROUT	ſE.		
			THEN PROCEED STRAIGHT TO THE STARTING P	POINT USING THE SAME FORWARD ROUTE.
12.15	FROM MANDINI ALSO CHANGES PROCEED ALON OSBORNE ROAI	S INTO ROAD NO.P265, PROCEED ALC NG R66, TURN LEFT INTO ROAD NO.P3 D AND INTO A ROAD WHICH LEADS T	IO.P459 BECOMING WHITE STREET AT ISITHEBE NG AND TURN LEFT AND JOIN R102.TURN LEFT 323 BECOMING JOHN ROSS HIGHWAY THEN RIG O ESHOWE TAXI RANK.	AND
	STRAIGHT AND	TAXI RANK TURN RIGHT INTO ROAD TURN LEFT INTO R102 THEN DRIVE A	NO.459 TURN LEFT INTO ROAD NO. 258 PROCEE ALONG AS STATED ABOVE TO THE FINAL DESTIN	
	AND PROCEED	OAD NO.258 AND TURN LEFT INTO N ALONG R66 THEN LEFT TURN INTO K	12 FREE WAY THEN LEFT INTO R66 ESHOWE DIRI (ANGELA ROAD AND LEFT TURN IN TO MANGOS) THEN RIGHT INTO A ROAD WHICH LEADS TO ESI	UTHU
	BACKWARDS U	TAXI RANK TURN LEFT INTO MAIN R	OAD THEN RIGHT INTO JOHN ROSS HIGHWAY BI IR FROM JOHN ROSS HIGHWAY PROCEED INTO ((ANGELA ROAD THEN RIGHT INTO R66 AND DRIV	OSBORNE ROAD, THEN RIGHT INTO
12.16	FROM MANDINI	0047527 - MANDINI TAXI RANK TO MK TAXI RANK MAKE USE OF OUTWARD ITE 14 ABOVE AND ARRIVE AT MKUZE	S ROUTES AS DETAILED IN ROUTES 8 & 9 ABOV	E, THEN ALONG R102 PROCEED ALONG AS
12.17	FROM MANDINI	ZULU HIGHWAY IN ULUNDI TURN RIG	UNDI TAXI RANK ITES AS STATED IN ROUTE 2 ABOVE THEN ALON HT INTO PRINCESS MAGOGO STREET THEN LEF	
	BACKWARDS AI	AXI RANK TURN RIGHT INTO PRINCE LONG THE SAME FORWARD ROUTE.	ESS MAGOGO STREET THEN LEFT INTO KING DIN	NIZULU HIGHWAY BECOMING R66 THEN DRIVE
12.18	FROM MANDINI ROAD TO EMPA	NGENI TAXI RANK DROP OFF AND PI	NK, TURN RIGHT FROM MANDINI ROBOT, TURN L CK UP AT THE RANK, BACK TO MANDINI USING T	
12.19	FROM MANDINI GREEN STREET	TAXI RANK DRIVE ALONG AS DETAIL THEN DRIVE ALONG ALL THE MAIN S	KENS/ISITHEBE, SUNDUMBILI TO ISITHEBE INDUS ED IN ROUTE 2 ABOVE THEN AT ISITHEBE TURN STREETS SUCH AS YELLOW STREET , BROWN S	LEFT INTO BLUE STREET THEN GO ALONG
	RETURN ROUTE FROM AGREED SAME FORWAR	UPON PICK-UP POINTS IN ISITHEBE I	INDUSTRIAL AREA DRIVE ALONG ALL MAIN STRE	EETS BACK TO THE STARTING POINT USING THE
12.20	KZNNRCBC601N	NS110596 - MANDENI TO REDHILL		
	ROAD, LEFT TO NOTE: TO ALL F	IMVUBU ROAD, RIGHT TO ROAD 55, I	NKONJANE ROAD, RIGHT TO MAFUNDA ROAD, LEFT TO NEMBE ROAD, INTO P459, RIGHT TO MA D ABOVE ARE LOCAL OPERATION, THERE IS PICE	NDENI TAXI RANK.



GAZETTE

REGION: ALL

		transport Department: Transport Province of KwaZulu-Natal		GAZETTE LGKZNG16-2024-JUL REGION: ALL
1)	Application Num	ber: APP0178945	2)	Gazette Number: LGKZNG16-2024-JUL
3)	Applicant: NT GI ID NO. 66081354	JMEDE	4)	Applicant Address: 37 PATRYS MANDENI
5)	Existing Licence ID NO. NOT APP	Holder: NOT APPLICABLE LICABLE	6)	4490 Existing Licence Holder Address: NOT APPLICABLE
7)	Type of applicati	on: NEW OPERATING LICENCE	8)	Operating Licence Number: NOTAVAILABLE
, 9)	Vehicle Type: M	NIBUS	10)	1 X 15 (SEATED) + 0 (STANDING)
11)	Region: ILEMBE			
12.1	FROM MANDENI LEFT TO P459 AN NOTE: TO ALL RO UNTIL REACHING	ID THEN TURN RIGHT AND IMMEDIATE LEFT TO M/ DADS THAT HAVE BEEN MENTIONED ABOVE ARE L & MANDENI TAXI RANK.	ANDENI TAXI RAN	IL REACHING KHENANA, AND RETURN ON THE UNNAMED ROAD, IK. IN, THERE IS PICKING AND SETTING DOWN OF PASSENGERS
12.2	FROM MANDENI CLINIC .PASS NY NOTE: TO ALL RO	ONI UNTIL REACHING VUTHA AND RETURN BACK	WITH P459 TO MA	ON AN UNNAMED ROAD, TURN RIGHT TO P459 PASS ISITHEBE ANDENI TAXI RANK. IN, THERE IS PICKING AND SETTING DOWN OF PASSENGERS
12.3	FROM MANDENI UNNAMED ROAD	LEFT TO P458 LEFT TO P569 AND RETURN TO MA DADS THATHAVE BEEN MENTIONED ABOVE ARE LO	NDENI TAXI RANI	INAMED ROAD AND REACH INDIAN VILLAGE, RETURN TO K ON THE SAME ROUTE. N, THERE IS PICKING AND SETTING DOWN OF PASSENGERS UNTIL
12.4	FROM MANDENI RIVER AND RETU NOTE: TO ALL RO	JRN TO UNNAMED STREET, TO YELLOW STREET F	IGHT TO GREEN	ELLOW STREET RIGHT TO UNNAMED ROAD PASS UMSUNDUZI STREET, RIGHT TO P459 INTO MANDENI TAXI RANK. IN, THERE IS PICKING AND SETTING DOWN OF PASSENGERS
12.5	FROM MANDENI RANK. NOTE: TO ALL RO			HULELE STORE RIGHT TO P459 AND RIGHT TO MANDENI TAXI
12.6	FROM MANDENI ROAD, RIGHT TO NOTE: TO ALL RO	MALANDELA ROAD INTO P459 AND TURN RIGHT T	O MANDENI TAX	AFUNDA ROAD, LEFT TO NEMBE ROAD, RIGHT TO PHUMULA I RANK. N, THERE IS PICKING AND SETTING DOWN OF PASSENGERS
12.7	FROM MANDENI ROAD LEFT TO F LEFT TO ROAD 9	IOAD R116, LEFT TO, GCUMASHE ROAD, RIGHT TO 2, RIGHT TO EKUTHULENI ROAD. LEFT TO MASAKH DADS THAT HAVEBEEN MENTIONED ABOVE ARE LU	INTSHE ROAD, F	AFUNDA ROAD, LEFT TO NEMBE ROAD, LEFT TO MASAKHANE RIGHT TO MABHENGWANE ROAD, LEFT TO MASAKHANE ROAD, D P459 AND RIGHT TO MANDENI TAXI RANK N, THERE IS PICKING AND SETTING DOWN OF PASSENGERS UNTIL
12.8	FROM MANDENI SALVESH ROAD, ROAD 61, LEFT T NOTE: TO ALL RO	LEFT TO UMVEMVE, RIGHT TO IMBILA ROAD , LEF O PHUMULA ROAD AND RETURN ON THE SAME RO	T TO SIYAKHULA DUTE TO MANDE	MAFUNDA STREET, LEFT TO BAMBANANI STREET, RIGHT TO ROAD, RIGHT TO ROAD 67, RIGHT TO NDUMO ROAD, LEFT TO NI TAXI RANK. N, THERE IS PICKING AND SETTING DOWN OF PASSENGERS
12.9		0047523 - MANDINI TO STANGER		
	BLYTHEDALE BE			TE 1 ABOVE THEN AT AN INTERSECTION OF R102 AND IN JOINING BALCOMB STREET THEN LEFT INTO STANGER TAXI
12.10	FROM MANDINI 1	0047487 - MANDINI TAXI RANK TO MELMOTH TAXI F AXI RANK USE THE OUTWARD ROUTES AS STATE IGHT INTO VICTORIA STREET AND THEN TURN LEF	D IN ROUTE 2 AE	OVE THEN ALONG R66/ R34 MELMOTH BECOMING PIET RETIEF H TAXI RANK.
		I TAXI RANK TURN RIGHT INTO VICTORIA STREET A		IET RETIEF STREET BECOMING R66 PROCEED ALONG
12.11	2206WA2202H11	0047518 - MANDINI TO EMPANGENI		
	NO.P459 BECOM BECOMES GRAN	ING WHITE STREET AT ISITHEBE AND PROCEED A	LONG AS DETAIL URTH AVENUE C	NO.258 TOWARDS R102 NORTHWARDS OR DRIVE ALONG ROAD ED ABOVE IN ROUTE 2 TOWARDS R102,AT EMPANGENI R102 IRCLE THEN LEFT AND DRIVE ALONG TANNER ROAD THEN RIGHT INTO A LONG DISTANCE TAXI RANK.
	REVERSE ROUT		FT AND DRIVE IN	TO FOURTH AVENUE CIRCLE AND PROCEED ALONG R102, USE

A		transport Department:	GAZETTE	
		Transport	LGKZNG16-2024-JUL REGION: ALL	-
	AND SULL	Province of KwaZulu-Natal		
12.12	FROM MANDIN TURN LEFT INT BLYTHEDALE B LEFT INTO M4, ROAD. PROCEE SMITH STREET	O ROAD NO.258 THEN PROCEED ONTO AN ON BEACH DRIVE ALONG R74 AND THEN JOIN INTO THEN PROCEED TOWARDS THE CITY CENTRE ED ALONG AND TURN RIGHT INTO LEOPOLD ST	XI RANK OAD FROM THE RANK THEN TURN RIGHT INTO ROAD NO.P459, DRIVE AI RAMP TO R102, TURN LEFT SOUTHWARDS ALONG R102.AT STANGER T N2 FREEWAY. PROCEED ALONG N2 FREEWAY AND TURN LEFT AT UMH ALONG M4 AND TURN RIGHT INTO M17W ARGYLE ROAD THEN LEFT INT REET THEN LEFT MARKET ROAD AND THEN JOIN WILLIAMS ROAD. TURN NTO ALICE STREET AND THEN LEFT INTO ALBERT STREET AND PARK C	URN LEFT INTO LANGA INTO M41 TO R102 UMGENI N RIGHT INTO
	CLOETE JUNCT PROCEED ALO	I TAXI RANK PROCEED AS STATED ABOVE IN R FION TURN LEFT INTO N3 TOWARDS EAST THE	OUTE 1.ALONG ROAD NO.258 TURN RIGHT INTO N2 FREEWAY DRIVE ALI N JOIN OLD DUTCH ROAD BECOMING ALICE STREET THEN RIGHT INTO N FATION THEN PROCEED ALONG WILLIAMS ROAD AND TURN RIGHT INTO N.	MARKET ROAD
	PROCEED STR	R'S CENTRE TAXI RANK EITHER RIGHT INTO UN	IGENI ROAD TURN RIGHT INTO LEOPOLD STREET AND JOIN CANONGAT RDS USING THE SAME FORWARD ROUTE AS STATED ABOVE OR DRIVE ABOVE.	
12.13	FROM MANDIN ALONG N2 FRE THEN TURN LE	E WAY. DRIVE ALONG N2 AND AFTER PASSING	A TAXI RANK TIONED IN ROUTE 2 ABOVE THEN ALONG ROAD NO. 258 TURN LEFT AND KWAMSANE TOWNSHIP TURN RIGHT INTO ROAD NO.P237/ R618 PROCE TO INYATHI ROAD RIGHT AGAIN INTO INKOSI MTUBATUBA ROAD THEN	ED ALONG
	RETURN ROUT FROM MTUBAT THE SAME FOR	UBA TAXI RANK DRIVE ALONG INKOSI MTUBAT	UBA ROAD THE TURN LEFT INTO INYATHI ROAD AND THEN DRIVE BACK	WARDS USING
12.14	2206WA2206W9	900047517 - MANDINI TAXI RANK TO NONGOMA		
	BECOMING KIN	I TAXI RANK USE THE OUTWARDS ROUTES AS IG DINIZULU HIGHWAY IN ULUNDI WHICH CHAN OMA STILL ALONG THE SAME ROUTE TURN LEI	GES BACK TO R66 AFTER PASSING ULUNDI,	
	REVERSE ROU	TE.		
	FROM NONGON	MA TAXI RANK TURN RIGHT INTO R66 THEN PRO	DCEED STRAIGHT TO THE STARTING POINT USING THE SAME FORWARI	D ROUTE.
12.15	2206WA22071T	10047514 - MANDINI TO ESHOWE		
	ALSO CHANGE PROCEED ALO	I TAXI RANK TURN LEFT INTO ROAD NO.P459 BI S INTO ROAD NO.P265, PROCEED ALONG AND NG R66, TURN LEFT INTO ROAD NO.P323 BECO D AND INTO A ROAD WHICH LEADS TO ESHOW	TURN LEFT AND JOIN R102.TURN LEFT AND MING JOHN ROSS HIGHWAY THEN RIGHT INTO	
		ROUTE: I TAXI RANK TURN RIGHT INTO ROAD NO.459 TI) TURN LEFT INTO R102 THEN DRIVE ALONG AS		
	AND PROCEED	.Y: ROAD NO.258 AND TURN LEFT INTO N2 FREE W ALONG R66 THEN LEFT TURN INTO KANGELA I IVE AND LEFT INTO OSBORNE ROAD THEN RIG	ROAD AND LEFT TURN IN TO MANGOSUTHU	
	BACKWARDS U	E TAXI RANK TURN LEFT INTO MAIN ROAD THEI JSING THE SAME FORWARD ROUTE OR FROM J	N RIGHT INTO JOHN ROSS HIGHWAY BECOMING ROAD NO.P323 AND TH OHN ROSS HIGHWAY PROCEED INTO OSBORNE ROAD, THEN RIGHT IN ROAD THEN RIGHT INTO R66 AND DRIVE BACKWARDS USING THE SAME	го
12.16	FROM MANDIN	10047527 - MANDINI TAXI RANK TO MKUZE TAXI I TAXI RANK MAKE USE OF OUTWARDS ROUTE: JTE 14 ABOVE AND ARRIVE AT MKUZE TAXI RAI	S AS DETAILED IN ROUTES 8 & 9 ABOVE, THEN ALONG R102 PROCEED A	LONG AS
12.17	FROM MANDIN		RANK TATED IN ROUTE 2 ABOVE THEN ALONG R66/ R34 BECOMING R66 WHICI RINCESS MAGOGO STREET THEN LEFT INTO ULUNDI TAXI RANK.	H CHANGES
	BACKWARDS A	TAXI RANK TURN RIGHT INTO PRINCESS MAGC LONG THE SAME FORWARD ROUTE.	GO STREET THEN LEFT INTO KING DINIZULU HIGHWAY BECOMING R66	THEN DRIVE
12.18	FROM MANDIN ROAD TO EMPA	ANGENI TAXI RANK DROP OFF AND PICK UP AT	RIGHT FROM MANDINI ROBOT, TURN LEFT INTO R102 (N2), TURN RIGHT THE RANK, BACK TO MANDINI USING THE SAME ROUTE	USING TANNER
12.19	FROM MANDIN	I TAXI RANK DRIVE ALONG AS DETAILED IN ROI T THEN DRIVE ALONG ALL THE MAIN STREETS	HEBE, SUNDUMBILI TO ISITHEBE INDUSTRIAL AREA UTE 2 ABOVE THEN AT ISITHEBE TURN LEFT INTO BLUE STREET THEN G SUCH AS YELLOW STREET, BROWN STREET, ORANGE STREET AND RE	
	SAME FORWAF) upon Pick-up points in Isithebe Industri. Rd Route.	AL AREA DRIVE ALONG ALL MAIN STREETS BACK TO THE STARTING PO	INT USING THE
12.20	KZNNRCBC601	NS110596 - MANDENI TO REDHILL		
	ROAD, LEFT TO NOTE: TO ALL F) IMVUBU ROAD, RIGHT TO ROAD 55, LEFT TO N	NE ROAD, RIGHT TO MAFUNDA ROAD, LEFT TO BAMBANANI ROAD, LEFT IEMBE ROAD, INTO P459, RIGHT TO MANDENI TAXI RANK. IRE LOCAL OPERATION, THERE IS PICKING AND SETTING DOWN OF PAS	



LGKZNG16-2024-JUL

REGION: ALL

2		transport Department:		
Z	ALL	Transport Province of KwaZulu-Natal		REGION: ALL
1)	Application Nur	nber: APP0178947	2)	Gazette Number: LGKZNG16-2024-JUL
3)	Applicant: NT G ID NO. 66081354	UMEDE	4)	Applicant Address: 37 PATRYS MANDENI
5)	Existing Licence ID NO. NOT APP	e Holder: NOT APPLICABLE ² LICABLE	6)	4490 Existing Licence Holder Address: NOT APPLICABLE
7)	Type of applicat	tion: NEW OPERATING LICENCE	8)	Operating Licence Number: NOTAVAILABLE
9)	Vehicle Type: M Region: ILEMBE		10)	1 X 15 (SEATED) + 0 (STANDING)
11) 12.1	196RCN8500T50 FROM MANDEN LEFT TO P459 A NOTE: TO ALL R UNTIL REACHIN	8 - MANDINI TO OTHINI I TAXI RANK TURNS LEFT TO P 459, RIGHT TO ND THEN TURN RIGHT AND IMMEDIATE LEFT OADS THAT HAVE BEEN MENTIONED ABOVE G MANDENI TAXI RANK.	TO MANDENI TAXI RAN	IL REACHING KHENANA, AND RETURN ON THE UNNAMED ROAD, IK. N, THERE IS PICKING AND SETTING DOWN OF PASSENGERS
2.2	FROM MANDEN CLINIC .PASS N NOTE: TO ALL R	YONI UNTIL REACHING VUTHA AND RETURN	BACK WITH P459 TO MA	ON AN UNNAMED ROAD, TURN RIGHT TO P459 PASS ISITHEBE INDENI TAXI RANK. N, THERE IS PICKING AND SETTING DOWN OF PASSENGERS
12.3	FROM MANDEN UNNAMED ROAD NOTE: TO ALL R	D LEFT TO P458 LEFT TO P569 AND RETURN	TO MANDENI TAXI RANI	INAMED ROAD AND REACH INDIAN VILLAGE, RETURN TO (ON THE SAME ROUTE. N, THERE IS PICKING AND SETTING DOWN OF PASSENGERS UNTI
12.4	FROM MANDEN RIVER AND RET NOTE: TO ALL R	URN TO UNNAMED STREET, TO YELLOW STR	REET RIGHT TO GREEN	LLOW STREET RIGHT TO UNNAMED ROAD PASS UMSUNDUZI STREET, RIGHT TO P459 INTO MANDENI TAXI RANK. N, THERE IS PICKING AND SETTING DOWN OF PASSENGERS
12.5	FROM MANDEN RANK. NOTE: TO ALL R			IULELE STORE RIGHT TO P459 AND RIGHT TO MANDENI TAXI N, THERE IS PICKING AND SETTING DOWN OF PASSENGERS
12.6	FROM MANDEN ROAD, RIGHT TO NOTE: TO ALL R	D MALANDELA ROAD INTO P459 AND TURN R	IGHT TO MANDENI TAX	AFUNDA ROAD, LEFT TO NEMBE ROAD, RIGHT TO PHUMULA RANK. N, THERE IS PICKING AND SETTING DOWN OF PASSENGERS
12.7	FROM MANDEN ROAD LEFT TO LEFT TO ROAD NOTE: TO ALL R	ROAD R116, LEFT TO, GCUMASHE ROAD, RIG 92, RIGHT TO EKUTHULENI ROAD. LEFT TO M	HT TO INTSHE ROAD, F	NFUNDA ROAD, LEFT TO NEMBE ROAD, LEFT TO MASAKHANE NGHT TO MABHENGWANE ROAD, LEFT TO MASAKHANE ROAD,) P459 AND RIGHT TO MANDENI TAXI RANK N, THERE IS PICKING AND SETTING DOWN OF PASSENGERS UNTI
12.8	FROM MANDEN SALVESH ROAD ROAD 61, LEFT NOTE: TO ALL R	I, LEFT TO UMVEMVE, RIGHT TO IMBILA ROAD TO PHUMULA ROAD AND RETURN ON THE SA) , LEFT TO SIYAKHULA AME ROUTE TO MANDE	MAFUNDA STREET, LEFT TO BAMBANANI STREET, RIGHT TO ROAD, RIGHT TO ROAD 67, RIGHT TO NDUMO ROAD, LEFT TO NI TAXI RANK. N, THERE IS PICKING AND SETTING DOWN OF PASSENGERS
2.9		0047523 - MANDINI TO STANGER		
	BLYTHEDALE B			TE 1 ABOVE THEN AT AN INTERSECTION OF R102 AND IN JOINING BALCOMB STREET THEN LEFT INTO STANGER TAXI
2.10	FROM MANDINI	10047487 - MANDINI TAXI RANK TO MELMOTH TAXI RANK USE THE OUTWARD ROUTES AS 3IGHT INTO VICTORIA STREET AND THEN TUP	STATED IN ROUTE 2 AE	OVE THEN ALONG R66/ R34 MELMOTH BECOMING PIET RETIEF H TAXI RANK.
		H TAXI RANK TURN RIGHT INTO VICTORIA STI O THE STARTING POINT USING THE SAME FO		IET RETIEF STREET BECOMING R66 PROCEED ALONG
2.11	2206WA2202H11	0047518 - MANDINI TO EMPANGENI		
	NO.P459 BECOM BECOMES GRAM	ING WHITE STREET AT ISITHEBE AND PROC	EED ALONG AS DETAIL DS FOURTH AVENUE C	NO.258 TOWARDS R102 NORTHWARDS OR DRIVE ALONG ROAD ED ABOVE IN ROUTE 2 TOWARDS R102,AT EMPANGENI R102 IRCLE THEN LEFT AND DRIVE ALONG TANNER ROAD THEN RIGHT INTO A LONG DISTANCE TAXI RANK.
	REVERSE ROUT	Έ.		

		transport Department: Transport		GAZETTE LGKZNG16-2024-JUL
	State State	Province of KwaZulu-Nata	I	REGION: ALL
12.12	FROM MANDINI TURN LEFT INT BLYTHEDALE B LEFT INTO M4, ROAD. PROCEE SMITH STREET	O ROAD NO.258 THEN PROCEED ONTO EACH DRIVE ALONG R74 AND THEN JO THEN PROCEED TOWARDS THE CITY 10 ALONG AND TURN RIGHT INTO LEOF	WARD ROAD FROM THE RANK THEN TURN RIC) AN ON RAMP TO RIO2, TURN LEFT SOUTHWA)IN INTO N2 FREEWAY. PROCEED ALONG N2 FI CENTRE ALONG M4 AND TURN RIGHT INTO M1 POLD STREET THEN LEFT MARKET ROAD AND	GHT INTO ROAD NO.P459, DRIVE ALONG THEN KRDS ALONG R102.AT STANGER TURN LEFT INTO REEWAY AND TURN LEFT AT UMHLANGA INTO M41 7W ARGYLE ROAD THEN LEFT INTO R102 UMGENI THEN JOIN WILLIAMS ROAD. TURN RIGHT INTO NTO ALBERT STREET AND PARK ON THE RIGHT
	CLOETE JUNCT PROCEED ALON	TAXI RANK PROCEED AS STATED ABC	AST THEN JOIN OLD DUTCH ROAD BECOMING A	GHT INTO N2 FREEWAY DRIVE ALONG AND AT E.B. ALICE STREET THEN RIGHT INTO MARKET ROAD AMS ROAD AND TURN RIGHT INTO SMIT STREET
	PROCEED STRA	R'S CENTRE TAXI RANK EITHER RIGHT	BACKWARDS USING THE SAME FORWARD ROL	OLD STREET AND JOIN CANONGATE ROAD THEN JTE AS STATED ABOVE OR DRIVE ALONG UMGENI
12.13	FROM MANDINI ALONG N2 FREE	E WAY. DRIVE ALONG N2 AND AFTER F FT INTO RIVERVIEW ROAD AND THEN F	UBATUBA TAXI RANK ES MENTIONED IN ROUTE 2 ABOVE THEN ALO YASSING KWAMSANE TOWNSHIP TURN RIGHT RIGHT INTO INYATHI ROAD RIGHT AGAIN INTO	INTO ROAD NO.P237/ R618 PROCEED ALONG
	RETURN ROUTE FROM MTUBATI THE SAME FOR	UBA TAXI RANK DRIVE ALONG INKOSI I	MTUBATUBA ROAD THE TURN LEFT INTO INYA	THI ROAD AND THEN DRIVE BACKWARDS USING
12.14	2206WA2206W9	000047517 - MANDINI TAXI RANK TO NO	NGOMA	
	BECOMING KIN	G DINIZULU HIGHWAY IN ULUNDI WHIC	ITES AS STATED IN ROUTE 2 ABOVE THEN ALC CHANGES BACK TO R66 AFTER PASSING UL URN LEFT INTO NONGOMA TAXI RANK.	DNG R66 LUNDI,
	REVERSE ROUT	TE.		
			HEN PROCEED STRAIGHT TO THE STARTING F	POINT USING THE SAME FORWARD ROUTE.
12.15	FROM MANDINI ALSO CHANGES PROCEED ALON OSBORNE ROA	S INTO ROAD NO.P265, PROCEED ALON NG R66, TURN LEFT INTO ROAD NO.P32 D AND INTO A ROAD WHICH LEADS TO	D.P459 BECOMING WHITE STREET AT ISITHEBE NG AND TURN LEFT AND JOIN R102.TURN LEFT 23 BECOMING JOHN ROSS HIGHWAY THEN RIG ESHOWE TAXI RANK.	Γ AND
		TAXI RANK TURN RIGHT INTO ROAD N	IO.459 TURN LEFT INTO ROAD NO. 258 PROCEE LONG AS STATED ABOVE TO THE FINAL DESTII	
	AND PROCEED	ROAD NO.258 AND TURN LEFT INTO N2 ALONG R66 THEN LEFT TURN INTO KA	FREE WAY THEN LEFT INTO R66 ESHOWE DIR INGELA ROAD AND LEFT TURN IN TO MANGOS HEN RIGHT INTO A ROAD WHICH LEADS TO ES	UTHU
	BACKWARDS U	TAXI RANK TURN LEFT INTO MAIN RO SING THE SAME FORWARD ROUTE OR	IAD THEN RIGHT INTO JOHN ROSS HIGHWAY B I FROM JOHN ROSS HIGHWAY PROCEED INTO INGELA ROAD THEN RIGHT INTO R66 AND DRI	OSBORNE ROAD, THEN RIGHT INTO
12.16	FROM MANDINI	10047527 - MANDINI TAXI RANK TO MKU TAXI RANK MAKE USE OF OUTWARDS JTE 14 ABOVE AND ARRIVE AT MKUZE	ROUTES AS DETAILED IN ROUTES 8 & 9 ABOV	/E, THEN ALONG R102 PROCEED ALONG AS
12.17	FROM MANDINI		NDI TAXI RANK ES AS STATED IN ROUTE 2 ABOVE THEN ALON T INTO PRINCESS MAGOGO STREET THEN LEI	
			SS MAGOGO STREET THEN LEFT INTO KING DI	NIZULU HIGHWAY BECOMING R66 THEN DRIVE
12.18	FROM MANDINI ROAD TO EMPA	NGENI TAXI RANK DROP OFF AND PIC	K, TURN RIGHT FROM MANDINI ROBOT, TURN L K UP AT THE RANK, BACK TO MANDINI USING	
12.19	FROM MANDINI	TAXI RANK DRIVE ALONG AS DETAILE	ENS/ISITHEBE, SUNDUMBILI TO ISITHEBE INDU D IN ROUTE 2 ABOVE THEN AT ISITHEBE TURN TREETS SUCH AS YELLOW STREET , BROWN S	I LEFT INTO BLUE STREET THEN GO ALONG
	RETURN ROUTE FROM AGREED SAME FORWAR	UPON PICK-UP POINTS IN ISITHEBE IN	IDUSTRIAL AREA DRIVE ALONG ALL MAIN STRI	EETS BACK TO THE STARTING POINT USING THE
12.20	KZNNRCBC601	NS110596 - MANDENI TO REDHILL		
	ROAD, LEFT TO NOTE: TO ALL F	IMVUBU ROAD, RIGHT TO ROAD 55, LE	NKONJANE ROAD, RIGHT TO MAFUNDA ROAD, EFT TO NEMBE ROAD, INTO P459, RIGHT TO MA ABOVE ARE LOCAL OPERATION, THERE IS PIC	



GAZETTE

REGION: ALL

		transport Department: Transport Province of KwaZulu-Natal		GAZETTE LGKZNG16-2024-JUL REGION: ALL
)	Application Nun	nber: APP0178950	2)	Gazette Number: LGKZNG16-2024-JUL
3)	Applicant: NT G ID NO. 66081354	UMEDE	4)	Applicant Address: 37 PATRYS MANDENI
)	Existing Licence ID NO. NOT APP	e Holder: NOT APPLICABLE LICABLE	6)	4490 Existing Licence Holder Address: NOT APPLICABLE
)	Type of applicat Vehicle Type: M	ion: NEW OPERATING LICENCE INIBUS	8) 10)	Operating Licence Number: NOTAVAILABLE 1 X 15 (SEATED) + 0 (STANDING)
, 1)	Region: ILEMBE		,	
2.1	FROM MANDENI LEFT TO P459 AI NOTE: TO ALL R	ND THEN TURN RIGHT AND IMMEDIATE LEFT TO	MANDENI TAXI RAN	IL REACHING KHENANA, AND RETURN ON THE UNNAMED ROAD, K. N, THERE IS PICKING AND SETTING DOWN OF PASSENGERS
2.2	FROM MANDENI CLINIC .PASS N NOTE: TO ALL R	ONI UNTIL REACHING VUTHA AND RETURN BAC	CK WITH P459 TO MA	ON AN UNNAMED ROAD, TURN RIGHT TO P459 PASS ISITHEBE INDENI TAXI RANK. N, THERE IS PICKING AND SETTING DOWN OF PASSENGERS
2.3	FROM MANDENI UNNAMED ROAD NOTE: TO ALL R	LEFT TO P458 LEFT TO P569 AND RETURN TO I	MANDENI TAXI RANK	INAMED ROAD AND REACH INDIAN VILLAGE, RETURN TO < ON THE SAME ROUTE. N, THERE IS PICKING AND SETTING DOWN OF PASSENGERS UNT
2.4	FROM MANDENI RIVER AND RET NOTE: TO ALL R	URN TO UNNAMED STREET, TO YELLOW STREE	T RIGHT TO GREEN	LLOW STREET RIGHT TO UNNAMED ROAD PASS UMSUNDUZI STREET, RIGHT TO P459 INTO MANDENI TAXI RANK. N, THERE IS PICKING AND SETTING DOWN OF PASSENGERS
2.5	FROM MANDENI RANK. NOTE: TO ALL R			IULELE STORE RIGHT TO P459 AND RIGHT TO MANDENI TAXI N, THERE IS PICKING AND SETTING DOWN OF PASSENGERS
2.6	FROM MANDENI ROAD, RIGHT TO NOTE: TO ALL R) MALANDELA ROAD INTO P459 AND TURN RIGH	IT TO MANDENI TAXI	AFUNDA ROAD, LEFT TO NEMBE ROAD, RIGHT TO PHUMULA RANK. N, THERE IS PICKING AND SETTING DOWN OF PASSENGERS
2.7	FROM MANDENI ROAD LEFT TO F LEFT TO ROAD S NOTE: TO ALL R	ROAD R116, LEFT TO, GCUMASHE ROAD, RIGHT 22, RIGHT TO EKUTHULENI ROAD. LEFT TO MASA	TO INTSHE ROAD, R AKHANE ROAD, INTC	NFUNDA ROAD, LEFT TO NEMBE ROAD, LEFT TO MASAKHANE NGHT TO MABHENGWANE ROAD, LEFT TO MASAKHANE ROAD,) P459 AND RIGHT TO MANDENI TAXI RANK N, THERE IS PICKING AND SETTING DOWN OF PASSENGERS UN
2.8	FROM MANDENI SALVESH ROAD ROAD 61, LEFT NOTE: TO ALL R	, LEFT TO UMVEMVE, RIGHT TO IMBILA ROAD , L TO PHUMULA ROAD AND RETURN ON THE SAME	EFT TO SIYAKHULA ROUTE TO MANDER	IAFUNDA STREET, LEFT TO BAMBANANI STREET, RIGHT TO ROAD, RIGHT TO ROAD 67, RIGHT TO NDUMO ROAD, LEFT TO NI TAXI RANK. N, THERE IS PICKING AND SETTING DOWN OF PASSENGERS
2.9		0047523 - MANDINI TO STANGER		
	BLYTHEDALE BE			TE 1 ABOVE THEN AT AN INTERSECTION OF R102 AND IN JOINING BALCOMB STREET THEN LEFT INTO STANGER TAXI
2.10	FROM MANDINI	0047487 - MANDINI TAXI RANK TO MELMOTH TA TAXI RANK USE THE OUTWARD ROUTES AS STA IGHT INTO VICTORIA STREET AND THEN TURN I	TED IN ROUTE 2 AB	OVE THEN ALONG R66/ R34 MELMOTH BECOMING PIET RETIEF H TAXI RANK.
		H TAXI RANK TURN RIGHT INTO VICTORIA STREE D THE STARTING POINT USING THE SAME FORW		IET RETIEF STREET BECOMING R66 PROCEED ALONG
2.11	FROM MANDINI NO.P459 BECOM BECOMES GRAM	IING WHITE STREET AT ISITHEBE AND PROCEED	D ALONG AS DETAILI FOURTH AVENUE CI	NO.258 TOWARDS R102 NORTHWARDS OR DRIVE ALONG ROAD ED ABOVE IN ROUTE 2 TOWARDS R102,AT EMPANGENI R102 IRCLE THEN LEFT AND DRIVE ALONG TANNER ROAD THEN RIGH INTO A LONG DISTANCE TAXI RANK.
	REVERSE ROUT			

A		transport Department:	GAZETTE	
		Transport	LGKZNG16-2024-JUL REGION: ALL	-
	AND SULL	Province of KwaZulu-Natal		
12.12	FROM MANDIN TURN LEFT INT BLYTHEDALE B LEFT INTO M4, ROAD. PROCEE SMITH STREET	O ROAD NO.258 THEN PROCEED ONTO AN ON BEACH DRIVE ALONG R74 AND THEN JOIN INTO THEN PROCEED TOWARDS THE CITY CENTRE ED ALONG AND TURN RIGHT INTO LEOPOLD ST	XI RANK OAD FROM THE RANK THEN TURN RIGHT INTO ROAD NO.P459, DRIVE AI RAMP TO R102, TURN LEFT SOUTHWARDS ALONG R102.AT STANGER T N2 FREEWAY. PROCEED ALONG N2 FREEWAY AND TURN LEFT AT UMH ALONG M4 AND TURN RIGHT INTO M17W ARGYLE ROAD THEN LEFT INT REET THEN LEFT MARKET ROAD AND THEN JOIN WILLIAMS ROAD. TURN NTO ALICE STREET AND THEN LEFT INTO ALBERT STREET AND PARK C	URN LEFT INTO LANGA INTO M41 TO R102 UMGENI N RIGHT INTO
	CLOETE JUNCT PROCEED ALO	I TAXI RANK PROCEED AS STATED ABOVE IN R FION TURN LEFT INTO N3 TOWARDS EAST THE	OUTE 1.ALONG ROAD NO.258 TURN RIGHT INTO N2 FREEWAY DRIVE ALI N JOIN OLD DUTCH ROAD BECOMING ALICE STREET THEN RIGHT INTO N FATION THEN PROCEED ALONG WILLIAMS ROAD AND TURN RIGHT INTO N.	MARKET ROAD
	PROCEED STR	R'S CENTRE TAXI RANK EITHER RIGHT INTO UN	IGENI ROAD TURN RIGHT INTO LEOPOLD STREET AND JOIN CANONGAT RDS USING THE SAME FORWARD ROUTE AS STATED ABOVE OR DRIVE ABOVE.	
12.13	FROM MANDIN ALONG N2 FRE THEN TURN LE	E WAY. DRIVE ALONG N2 AND AFTER PASSING	A TAXI RANK TIONED IN ROUTE 2 ABOVE THEN ALONG ROAD NO. 258 TURN LEFT AND KWAMSANE TOWNSHIP TURN RIGHT INTO ROAD NO.P237/ R618 PROCE TO INYATHI ROAD RIGHT AGAIN INTO INKOSI MTUBATUBA ROAD THEN	ED ALONG
	RETURN ROUT FROM MTUBAT THE SAME FOR	UBA TAXI RANK DRIVE ALONG INKOSI MTUBAT	UBA ROAD THE TURN LEFT INTO INYATHI ROAD AND THEN DRIVE BACK	WARDS USING
12.14	2206WA2206W9	900047517 - MANDINI TAXI RANK TO NONGOMA		
	BECOMING KIN	I TAXI RANK USE THE OUTWARDS ROUTES AS IG DINIZULU HIGHWAY IN ULUNDI WHICH CHAN OMA STILL ALONG THE SAME ROUTE TURN LEI	GES BACK TO R66 AFTER PASSING ULUNDI,	
	REVERSE ROU	TE.		
	FROM NONGON	MA TAXI RANK TURN RIGHT INTO R66 THEN PRO	DCEED STRAIGHT TO THE STARTING POINT USING THE SAME FORWARI	D ROUTE.
12.15	2206WA22071T	10047514 - MANDINI TO ESHOWE		
	ALSO CHANGE PROCEED ALO	I TAXI RANK TURN LEFT INTO ROAD NO.P459 BI S INTO ROAD NO.P265, PROCEED ALONG AND NG R66, TURN LEFT INTO ROAD NO.P323 BECO D AND INTO A ROAD WHICH LEADS TO ESHOW	TURN LEFT AND JOIN R102.TURN LEFT AND MING JOHN ROSS HIGHWAY THEN RIGHT INTO	
		ROUTE: I TAXI RANK TURN RIGHT INTO ROAD NO.459 TI) TURN LEFT INTO R102 THEN DRIVE ALONG AS		
	AND PROCEED	.Y: ROAD NO.258 AND TURN LEFT INTO N2 FREE W ALONG R66 THEN LEFT TURN INTO KANGELA I IVE AND LEFT INTO OSBORNE ROAD THEN RIG	ROAD AND LEFT TURN IN TO MANGOSUTHU	
	BACKWARDS U	E TAXI RANK TURN LEFT INTO MAIN ROAD THEI JSING THE SAME FORWARD ROUTE OR FROM J	N RIGHT INTO JOHN ROSS HIGHWAY BECOMING ROAD NO.P323 AND TH OHN ROSS HIGHWAY PROCEED INTO OSBORNE ROAD, THEN RIGHT IN ROAD THEN RIGHT INTO R66 AND DRIVE BACKWARDS USING THE SAME	го
12.16	FROM MANDIN	10047527 - MANDINI TAXI RANK TO MKUZE TAXI I TAXI RANK MAKE USE OF OUTWARDS ROUTE: JTE 14 ABOVE AND ARRIVE AT MKUZE TAXI RAI	S AS DETAILED IN ROUTES 8 & 9 ABOVE, THEN ALONG R102 PROCEED A	LONG AS
12.17	FROM MANDIN		RANK TATED IN ROUTE 2 ABOVE THEN ALONG R66/ R34 BECOMING R66 WHICI RINCESS MAGOGO STREET THEN LEFT INTO ULUNDI TAXI RANK.	H CHANGES
	BACKWARDS A	TAXI RANK TURN RIGHT INTO PRINCESS MAGC LONG THE SAME FORWARD ROUTE.	GO STREET THEN LEFT INTO KING DINIZULU HIGHWAY BECOMING R66	THEN DRIVE
12.18	FROM MANDIN ROAD TO EMPA	ANGENI TAXI RANK DROP OFF AND PICK UP AT	RIGHT FROM MANDINI ROBOT, TURN LEFT INTO R102 (N2), TURN RIGHT THE RANK, BACK TO MANDINI USING THE SAME ROUTE	USING TANNER
12.19	FROM MANDIN	I TAXI RANK DRIVE ALONG AS DETAILED IN ROI T THEN DRIVE ALONG ALL THE MAIN STREETS	HEBE, SUNDUMBILI TO ISITHEBE INDUSTRIAL AREA UTE 2 ABOVE THEN AT ISITHEBE TURN LEFT INTO BLUE STREET THEN G SUCH AS YELLOW STREET, BROWN STREET, ORANGE STREET AND RE	
	SAME FORWAF) upon Pick-up points in Isithebe Industri. Rd Route.	AL AREA DRIVE ALONG ALL MAIN STREETS BACK TO THE STARTING PO	INT USING THE
12.20	KZNNRCBC601	NS110596 - MANDENI TO REDHILL		
	ROAD, LEFT TO NOTE: TO ALL F) IMVUBU ROAD, RIGHT TO ROAD 55, LEFT TO N	NE ROAD, RIGHT TO MAFUNDA ROAD, LEFT TO BAMBANANI ROAD, LEFT IEMBE ROAD, INTO P459, RIGHT TO MANDENI TAXI RANK. IRE LOCAL OPERATION, THERE IS PICKING AND SETTING DOWN OF PAS	



LGKZNG16-2024-JUL

REGION: ALL

		transport Department: Transport		GAZETTE LGKZNG16-2024-JUL	
	ALGERHAUP SAUL	Province of KwaZulu-Natal		REGION: ALL	
1) 3)	Applicant: NT G ID NO. 66081354		2) 4)	Gazette Number: LGKZNG16-2024-JUL Applicant Address: 37 PATRYS MANDENI	
5)	Existing Licence ID NO. NOT APF	e Holder: NOT APPLICABLE PLICABLE	6)	4490 Existing Licence Holder Address: NOT APPLICABLE	
7)	Type of applicat	ion: NEW OPERATING LICENCE	8)	Operating Licence Number: NOTAVAILABLE	
9)	Vehicle Type: M		10)	1 X 15 (SEATED) + 0 (STANDING)	
11)	Region: ILEMBE				
12.1	196RCN8500T508 - MANDINI TO OTHINI FROM MANDENI TAXI RANK TURNS LEFT TO P 459, RIGHT TO UNNAMED ROAD, UNTIL REACHING KHENANA, AND RETURN ON THE UNNAMED ROAD, LEFT TO P459 AND THEN TURN RIGHT AND IMMEDIATE LEFT TO MANDENI TAXI RANK. NOTE: TO ALL ROADS THAT HAVE BEEN MENTIONED ABOVE ARE LOCAL OPERATION, THERE IS PICKING AND SETTING DOWN OF PASSENGERS UNTIL REACHING MANDENI TAXI RANK.				
12.2	196RCN8500T516 - MANDINI TO VUTHA FROM MANDENI TAXI RANK LEFT TO P 459, LEFT TO UNNAMED ROAD AND RETURN ON AN UNNAMED ROAD, TURN RIGHT TO P459 PASS ISITHEBE CLINIC. PASS NYONI UNTIL REACHING VUTHA AND RETURN BACK WITH P459 TO MANDENI TAXI RANK. NOTE: TO ALL ROADS THAT HAVE BEEN MENTIONED ABOVE ARE LOCAL OPERATION, THERE IS PICKING AND SETTING DOWN OF PASSENGERS UNTIL REACHING MANDENI TAXI RANK.				
12.3	196RCN8500T532 - MANDENI TO KWATASI FROM MANDENI TAXI RANK RIGHT TO P459, AND RIGHT TO ROAD 258, RIGHT TO UNNAMED ROAD AND REACH INDIAN VILLAGE, RETURN TO UNNAMED ROAD LEFT TO P458 LEFT TO P569 AND RETURN TO MANDENI TAXI RANK ON THE SAME ROUTE. NOTE: TO ALL ROADS THATHAVE BEEN MENTIONED ABOVE ARE LOCAL OPERATION, THERE IS PICKING AND SETTING DOWN OF PASSENGERS UNTIL REACHING MANDENITAXI RANK.				
12.4	FROM MANDENI RIVER AND RET NOTE: TO ALL R	196RCN8500T540 - MANDINI TO PMB/MSUNDUZI FROM MANDENI TAXI RANK LEFT TO P459, LEFT TO BROXWN STREET, RIGHT TO YELLOW STREET RIGHT TO UNNAMED ROAD PASS UMSUNDUZI RIVER AND RETURN TO UNNAMED STREET, TO YELLOW STREET RIGHT TO GREEN STREET, RIGHT TO P459 INTO MANDENI TAXI RANK. NOTE: TO ALL ROADS THAT HAVE BEEN MENTIONED ABOVE ARE LOCAL OPERATION, THERE IS PICKING AND SETTING DOWN OF PASSENGERS UNTIT REACHING MANDENI TAXI RANK.			
12.5	196RCN8500T548 - MANDINI TO MASOMONCO FROM MANDENI TAXI RANK LEFT TO P459, LEFT TO MASOMONCO ROAD, PASS ZITHULELE STORE RIGHT TO P459 AND RIGHT TO MANDENI TAXI RANK. NOTE: TO ALL ROADS THAT HAVE BEEN MENTIONED ABOVE ARE LOCAL OPERATION, THERE IS PICKING AND SETTING DOWN OF PASSENGERS UNTIL REACHING MANDENI TAXI RANK.				
12.6	196RCN8500T564 - MANDINI TO WHITE CITY FROM MANDENI TAXI RANK LEFT TO P459 LEFT TO LNKONJANE ROAD, RIGHT TO MAFUNDA ROAD, LEFT TO NEMBE ROAD, RIGHT TO PHUMULA ROAD, RIGHT TO MALANDELA ROAD INTO P459 AND TURN RIGHT TO MANDENI TAXI RANK. NOTE: TO ALL ROADS THAT HAVE BEEN MENTIONED ABOVE ARE LOCAL OPERATION, THERE IS PICKING AND SETTING DOWN OF PASSENGERS UNTIL REACHING MANDENITAXI RANK.				
12.7	196RCN8500T572 - MANDINI TO CHAPPIES FROM MANDENI TAXI RANK LEFT TO P459, LEFT TO NKONJANE ROAD, RIGHT TO MAFUNDA ROAD, LEFT TO NEMBE ROAD, LEFT TO MASAKHANE ROAD LEFT TO ROAD R116, LEFT TO, GCUMASHE ROAD, RIGHT TO INTSHE ROAD, RIGHT TO MABHENGWANE ROAD, LEFT TO MASAKHANE ROAD, LEFT TO ROAD 92, RIGHT TO EKUTHULENI ROAD. LEFT TO MASAKHANE ROAD, INTO P459 AND RIGHT TO MANDENI TAXI RANK NOTE: TO ALL ROADS THAT HAVEBEEN MENTIONED ABOVE ARE LOCAL OPERATION, THERE IS PICKING AND SETTING DOWN OF PASSENGERS UNTIL REACHING MANDENITAXI RANK.				
12.8	196RCN8500T596 - MANDINI TO IRELAND STREET FROM MANDENI TAXI RANK LEFT TO P459 LEFT TO NKONJANE STREET, RIGHT TO MAFUNDA STREET, LEFT TO BAMBANANI STREET, RIGHT TO SALVESH ROAD, LEFT TO UMVEMVE, RIGHT TO IMBILA ROAD, LEFT TO SIYAKHULA ROAD, RIGHT TO ROAD 67, RIGHT TO NDUMO ROAD, LEFT TO ROAD 61, LEFT TO PHUMULA ROAD AND RETURN ON THE SAME ROUTE TO MANDENI TAXI RANK. NOTE: TO ALL ROADS THAT HAVE BEEN MENTIONED ABOVE ARE LOCAL OPERATION, THERE IS PICKING AND SETTING DOWN OF PASSENGERS UNTIL REACHING MANDENI TAXI RANK.				
12.9	2206WA1205GJ10047523 - MANDINI TO STANGER				
	BLYTHEDALE BE			TE 1 ABOVE THEN AT AN INTERSECTION OF R102 AND IN JOINING BALCOMB STREET THEN LEFT INTO STANGER TAXI	
12.10	2206WA2100DX10047487 - MANDINI TAXI RANK TO MELMOTH TAXI RANK FROM MANDINI TAXI RANK USE THE OUTWARD ROUTES AS STATED IN ROUTE 2 ABOVE THEN ALONG R66/ R34 MELMOTH BECOMING PIET RETIEF STREET TURN RIGHT INTO VICTORIA STREET AND THEN TURN LEFT INTO MELMOTH TAXI RANK.				
	FROM MELMOTH TAXI RANK TURN RIGHT INTO VICTORIA STREET AND LEFT INTO PIET RETIEF STREET BECOMING R66 PROCEED ALONG BACKWARDS TO THE STARTING POINT USING THE SAME FORWARD ROUTE.				
12.11	2206WA2202H11	2206WA2202H110047518 - MANDINI TO EMPANGENI			
	FROM MANDINI TAXI RANK EITHER DRIVE ALONG ROAD NO.P459 THEN JOIN ROAD NO.258 TOWARDS R102 NORTHWARDS OR DRIVE ALONG ROAD NO.P459 BECOMING WHITE STREET AT ISITHEBE AND PROCEED ALONG AS DETAILED ABOVE IN ROUTE 2 TOWARDS R102,AT EMPANGENI R102 BECOMES GRANTHAM HIGHWAY THEN TURN RIGHT TOWARDS FOURTH AVENUE CIRCLE THEN LEFT AND DRIVE ALONG TANNER ROAD THEN RIGHT INTO A DRIVE-WAY WHICH LEADS TO EMPANGENI TAXI RANK A AND FINALLY LEFT INTO A LONG DISTANCE TAXI RANK.				
	REVERSE ROUTE. FROM EMPANGENI TAXI RANK JOIN TANNER ROAD THEN TURN LEFT AND DRIVE INTO FOURTH AVENUE CIRCLE AND PROCEED ALONG R102, USE THE SAME FORWARD ROUTE TO DRIVE BACK TO THE STARTING POINT.				

		transport		GAZETTE
27		Department:		••••
1		Transport		LGKZNG16-2024-JUL
	THEIRE SALVE	Province of KwaZulu-Natal		REGION: ALL
12.12	FROM MANDINI TURN LEFT INTO BLYTHEDALE BE LEFT INTO M4, ROAD. PROCEE SMITH STREET	D ROAD NO.258 THEN PROCEED ONTO A EACH DRIVE ALONG R74 AND THEN JOIN THEN PROCEED TOWARDS THE CITY CE D ALONG AND TURN RIGHT INTO LEOPC	ARD ROAD FROM THE RANK THEN TURN RIGHT AN ON RAMP TO R102, TURN LEFT SOUTHWARD	S ALONG R102.AT STÄNGER TURN LEFT INTO WAY AND TURN LEFT AT UMHLANGA INTO M41 ARGYLE ROAD THEN LEFT INTO R102 UMGENI EN JOIN WILLIAMS ROAD. TURN RIGHT INTO
	CLOETE JUNCTI PROCEED ALON	TAXI RANK PROCEED AS STATED ABOV ON TURN LEFT INTO N3 TOWARDS EAS	TE IN ROUTE 1. ALONG ROAD NO.258 TURN RIGH T THEN JOIN OLD DUTCH ROAD BECOMING ALIG REA STATION THEN PROCEED ALONG WILLIAMS INATION.	CE STREET THEN RIGHT INTO MARKET ROAD
	PROCEED STRA	S CENTRE TAXI RANK EITHER RIGHT I	NTO UMGENI ROAD TURN RIGHT INTO LEOPOLD CKWARDS USING THE SAME FORWARD ROUTE OUTE ABOVE.	
12.13	FROM MANDINI ALONG N2 FREE THEN TURN LEF STRAIGHT TO TI	EWAY, DRIVE ALONG N2 AND AFTER PA T INTO RIVERVIEW ROAD AND THEN RI HE TAXI RANK.	SATUBA TAXI RANK S MENTIONED IN ROUTE 2 ABOVE THEN ALONG SSING KWAMSANE TOWNSHIP TURN RIGHT INT GHT INTO INYATHI ROAD RIGHT AGAIN INTO INK	O ROAD NO.P237/ R618 PROCEED ALONG
	THE SAME FOR	JBA TAXI RANK DRIVE ALONG INKOSI M WARD ROUTE.	TUBATUBA ROAD THE TURN LEFT INTO INYATHI	ROAD AND THEN DRIVE BACKWARDS USING
12.14	2206WA2206W90	00047517 - MANDINI TAXI RANK TO NON	GOMA	
	BECOMING KING	TAXI RANK USE THE OUTWARDS ROUTI 3 DINIZULU HIGHWAY IN ULUNDI WHICH DMA STILL ALONG THE SAME ROUTE TU	ES AS STATED IN ROUTE 2 ABOVE THEN ALONG CHANGES BACK TO R66 AFTER PASSING ULUN RN LEFT INTO NONGOMA TAXI RANK.	R66 DI,
	REVERSE ROUT	E.		
			EN PROCEED STRAIGHT TO THE STARTING POIL	NT USING THE SAME FORWARD ROUTE.
12.15	FROM MANDINI ALSO CHANGES PROCEED ALON	INTO ROAD NO.P265, PROCEED ALONG	2459 BECOMING WHITE STREET AT ISITHEBE WI 3 AND TURN LEFT AND JOIN R102.TURN LEFT AN 9 BECOMING JOHN ROSS HIGHWAY THEN RIGHT SHOWE TAXI RANK.	ND
		TAXI RANK TURN RIGHT INTO ROAD NO	.459 TURN LEFT INTO ROAD NO. 258 PROCEED ING AS STATED ABOVE TO THE FINAL DESTINAT	TION.
	AND PROCEED	OAD NO.258 AND TURN LEFT INTO N2 F ALONG R66 THEN LEFT TURN INTO KAN	REE WAY THEN LEFT INTO R66 ESHOWE DIREC GELA ROAD AND LEFT TURN IN TO MANGOSUTI EN RIGHT INTO A ROAD WHICH LEADS TO ESHO	HU
	BACKWARDS US	TAXI RANK TURN LEFT INTO MAIN ROAD	D THEN RIGHT INTO JOHN ROSS HIGHWAY BEC ROM JOHN ROSS HIGHWAY PROCEED INTO OS IGELA ROAD THEN RIGHT INTO R66 AND DRIVE I	BORNE ROAD, THEN RIGHT INTO
12.16	FROM MANDINI	0047527 - MANDINI TAXI RANK TO MKUZ TAXI RANK MAKE USE OF OUTWARDS F TE 14 ABOVE AND ARRIVE AT MKUZE TA	ROUTES AS DETAILED IN ROUTES 8 & 9 ABOVE, "	THEN ALONG R102 PROCEED ALONG AS
12.17	FROM MANDINI		DI TAXI RANK S AS STATED IN ROUTE 2 ABOVE THEN ALONG F INTO PRINCESS MAGOGO STREET THEN LEFT I	
			MAGOGO STREET THEN LEFT INTO KING DINIZ	ULU HIGHWAY BECOMING R66 THEN DRIVE
12.18	FROM MANDINI ROAD TO EMPA	NGENI TAXI RANK DROP OFF AND PICK	TURN RIGHT FROM MANDINI ROBOT, TURN LEF UP AT THE RANK, BACK TO MANDINI USING THE	SAME ROUTE
12.19	FROM MANDINI	TAXI RANK DRIVE ALONG AS DETAILED	IS/ISITHEBE, SUNDUMBILI TO ISITHEBE INDUSTF IN ROUTE 2 ABOVE THEN AT ISITHEBE TURN LE REETS SUCH AS YELLOW STREET , BROWN STR	FT INTO BLUE STREET THEN GO ALONG
	RETURN ROUTE FROM AGREED SAME FORWARI	UPON PICK-UP POINTS IN ISITHEBE IND	USTRIAL AREA DRIVE ALONG ALL MAIN STREET	S BACK TO THE STARTING POINT USING THE
12.20	KZNNRCBC601N	IS110596 - MANDENI TO REDHILL		
	ROAD, LEFT TO NOTE: TO ALL R	IMVUBU ROAD, RIGHT TO ROAD 55, LEF	KONJANE ROAD, RIGHT TO MAFUNDA ROAD, LEI T TO NEMBE ROAD, INTO P459, RIGHT TO MANE BOVE ARE LOCAL OPERATION, THERE IS PICKIN	DENI TAXI RANK.



GAZETTE

LGKZNG16-2024-JUL

REGION: ALL

-

		transport		GAZETTE
2		Department:		LGKZNG16-2024-JUL
4		Transport Province of KwaZulu-Natal		REGION: ALL
1)	Application Nun	ber: APP0178962	2)	Gazette Number: LGKZNG16-2024-JUL
3)	Applicant: S NT ID NO. 84090860 Association: MA		4)	Applicant Address: 37 PATRYS MANDENI 4490
5)	Existing Licence ID NO. NOT APP	Holder: NOT APPLICABLE LICABLE	6)	Existing Licence Holder Address: NOT APPLICABLE
7)	Type of applicat	ion: NEW OPERATING LICENCE	8)	Operating Licence Number: NOTAVAILABLE
9)	Vehicle Type: M		10)	1 X 15 (SEATED) + 0 (STANDING)
11)	Region: ILEMBE			
12.1	FROM MANDENI LEFT TO P459 AI NOTE: TO ALL R	ND THEN TURN RIGHT AND IMMEDIATE LEFT TO I	MANDENI TAXI RAN	IL REACHING KHENANA, AND RETURN ON THE UNNAMED ROAD, K. N, THERE IS PICKING AND SETTING DOWN OF PASSENGERS
12.2	FROM MANDENI CLINIC .PASS NY NOTE: TO ALL R	ONI UNTIL REACHING VUTHA AND RETURN BAC	K WITH P459 TO MA	ON AN UNNAMED ROAD, TURN RIGHT TO P459 PASS ISITHEBE NDENI TAXI RANK. N, THERE IS PICKING AND SETTING DOWN OF PASSENGERS
12.3	FROM MANDENI UNNAMED ROAD) LEFT TO P458 LEFT TO P569 AND RETURN TO M OADS THATHAVE BEEN MENTIONED ABOVE ARE	/IANDENI TAXI RANK	NAMED ROAD AND REACH INDIAN VILLAGE, RETURN TO (ON THE SAME ROUTE. I, THERE IS PICKING AND SETTING DOWN OF PASSENGERS UNTIL
12.4	FROM MANDENI RIVER AND RET NOTE: TO ALL R	JRN TO UNNAMED STREET, TO YELLOW STREET	RIGHT TO GREEN	LLOW STREET RIGHT TO UNNAMED ROAD PASS UMSUNDUZI STREET, RIGHT TO P459 INTO MANDENI TAXI RANK. N, THERE IS PICKING AND SETTING DOWN OF PASSENGERS
12.5	FROM MANDENI RANK. NOTE: TO ALL R			ULELE STORE RIGHT TO P459 AND RIGHT TO MANDENI TAXI N, THERE IS PICKING AND SETTING DOWN OF PASSENGERS
12.6	196RCN8500T56 FROM MANDENI ROAD, RIGHT TO NOTE: TO ALL R	4 - MANDINI TO WHITE CITY TAXI RANK LEFT TO P459 LEFT TO LNKONJANE F 9 MALANDELA ROAD INTO P459 AND TURN RIGHT	T TO MANDENI TAXI	AFUNDA ROAD, LEFT TO NEMBE ROAD, RIGHT TO PHUMULA RANK. N, THERE IS PICKING AND SETTING DOWN OF PASSENGERS
12.7	FROM MANDENI ROAD LEFT TO F LEFT TO ROAD S	ROAD R116, LEFT TO, GCUMASHE ROAD, RIGHT 1 12, RIGHT TO EKUTHULENI ROAD. LEFT TO MASA DADS THAT HAVEBEEN MENTIONED ABOVE ARE	TO INTSHE ROAD, R KHANE ROAD, INTO	FUNDA ROAD, LEFT TO NEMBE ROAD, LEFT TO MASAKHANE IGHT TO MABHENGWANE ROAD, LEFT TO MASAKHANE ROAD, 9 P459 AND RIGHT TO MANDENI TAXI RANK N, THERE IS PICKING AND SETTING DOWN OF PASSENGERS UNTIL
12.8	FROM MANDENI SALVESH ROAD ROAD 61, LEFT T NOTE: TO ALL R	LEFT TO UMVEMVE, RIGHT TO IMBILA ROAD , LE TO PHUMULA ROAD AND RETURN ON THE SAME	EFT TO SIYAKHULA ROUTE TO MANDEN	IAFUNDA STREET, LEFT TO BAMBANANI STREET, RIGHT TO ROAD, RIGHT TO ROAD 67, RIGHT TO NDUMO ROAD, LEFT TO NI TAXI RANK. N, THERE IS PICKING AND SETTING DOWN OF PASSENGERS
12.9	-	0047523 - MANDINI TO STANGER		
	BLYTHEDALE BE			TE 1 ABOVE THEN AT AN INTERSECTION OF R102 AND IN JOINING BALCOMB STREET THEN LEFT INTO STANGER TAXI
12.10	FROM MANDINI	0047487 - MANDINI TAXI RANK TO MELMOTH TAX FAXI RANK USE THE OUTWARD ROUTES AS STAT IGHT INTO VICTORIA STREET AND THEN TURN L	TED IN ROUTE 2 AB	OVE THEN ALONG R66/ R34 MELMOTH BECOMING PIET RETIEF H TAXI RANK.
		TAXI RANK TURN RIGHT INTO VICTORIA STREE THE STARTING POINT USING THE SAME FORWA		IET RETIEF STREET BECOMING R66 PROCEED ALONG
12.11	2206WA2202H11	0047518 - MANDINI TO EMPANGENI		
	NO.P459 BECOM BECOMES GRAM	ING WHITE STREET AT ISITHEBE AND PROCEED	ALONG AS DETAILE	IO.258 TOWARDS R102 NORTHWARDS OR DRIVE ALONG ROAD ED ABOVE IN ROUTE 2 TOWARDS R102,AT EMPANGENI R102 RCLE THEN LEFT AND DRIVE ALONG TANNER ROAD THEN RIGHT NTO A LONG DISTANCE TAXI RANK.
	REVERSE ROUT	Ε.		
		ENI TAXI RANK JOIN TANNER ROAD THEN TURN L VARD ROUTE TO DRIVE BACK TO THE STARTING		TO FOURTH AVENUE CIRCLE AND PROCEED ALONG R102, USE

×	1		
1		transport	GAZETTE
- Sh		Department:	LGKZNG16-2024-JUL
4	And a sume of the second	Transport Province of KwaZulu-Natal	REGION: ALL
12.12			
12.12	FROM MANDINI TURN LEFT INT BLYTHEDALE B LEFT INTO M4, ROAD. PROCEE SMITH STREET	O ROAD NO.258 THEN PROCEED ONTO AN ON EACH DRIVE ALONG R74 AND THEN JOIN INTO THEN PROCEED TOWARDS THE CITY CENTRE D ALONG AND TURN RIGHT INTO LEOPOLD ST	XI HANN OAD FROM THE RANK THEN TURN RIGHT INTO ROAD NO.P459, DRIVE ALONG THEN RAMP TO R102, TURN LEFT SOUTHWARDS ALONG R102.AT STANGER TURN LEFT INTO N2 FREEWAY, PROCEED ALONG N2 FREEWAY AND TURN LEFT AT UMHLANGA INTO M41 ALONG M4 AND TURN RIGHT INTO M17W ARGYLE ROAD THEN LEFT INTO R102 UMGENI REET THEN LEFT MARKET ROAD AND THEN JOIN WILLIAMS ROAD. TURN RIGHT INTO NTO ALICE STREET AND THEN LEFT INTO ALBERT STREET AND PARK ON THE RIGHT
	CLOETE JUNCT PROCEED ALO	TAXI RANK PROCEED AS STATED ABOVE IN R ION TURN LEFT INTO N3 TOWARDS EAST THE	OUTE 1.ALONG ROAD NO.258 TURN RIGHT INTO N2 FREEWAY DRIVE ALONG AND AT E.B. N JOIN OLD DUTCH ROAD BECOMING ALICE STREET THEN RIGHT INTO MARKET ROAD FATION THEN PROCEED ALONG WILLIAMS ROAD AND TURN RIGHT INTO SMIT STREET N.
	PROCEED STR/ ROAD THEN PR	R'S CENTRE TAXI RANK EITHER RIGHT INTO UI AIGHT INTO N3 FREEWAY AND DRIVE BACKWA IOCEED AS STATED IN THE FORWARD ROUTE	
12.13	FROM MANDINI ALONG N2 FRE	E WAY. DRIVE ALONG N2 AND AFTER PASSING FT INTO RIVERVIEW ROAD AND THEN RIGHT IN	A TAXI RANK TIONED IN ROUTE 2 ABOVE THEN ALONG ROAD NO. 258 TURN LEFT AND PROCEED KWAMSANE TOWNSHIP TURN RIGHT INTO ROAD NO.P237/ R618 PROCEED ALONG TO INYATHI ROAD RIGHT AGAIN INTO INKOSI MTUBATUBA ROAD THEN PROCEED
	RETURN ROUTH FROM MTUBAT THE SAME FOR	UBA TAXI RANK DRIVE ALONG INKOSI MTUBAT	UBA ROAD THE TURN LEFT INTO INYATHI ROAD AND THEN DRIVE BACKWARDS USING
12.14	2206WA2206W9	00047517 - MANDINI TAXI RANK TO NONGOMA	
	BECOMING KIN	TAXI RANK USE THE OUTWARDS ROUTES AS G DINIZULU HIGHWAY IN ULUNDI WHICH CHAN OMA STILL ALONG THE SAME ROUTE TURN LE	GES BACK TO R66 AFTER PASSING ULUNDI,
	REVERSE ROUT	TE.	
	FROM NONGON	A TAXI RANK TURN RIGHT INTO R66 THEN PR	DCEED STRAIGHT TO THE STARTING POINT USING THE SAME FORWARD ROUTE.
12.15	2206WA22071T1	10047514 - MANDINI TO ESHOWE	
	ALSO CHANGES	TAXI RANK TURN LEFT INTO ROAD NO.P459 B S INTO ROAD NO.P265, PROCEED ALONG AND NG R66, TURN LEFT INTO ROAD NO.P323 BECC D AND INTO A ROAD WHICH LEADS TO ESHOW	TURN LEFT AND JOIN R102.TURN LEFT AND MING JOHN ROSS HIGHWAY THEN RIGHT INTO
		ROUTE: TAXI RANK TURN RIGHT INTO ROAD NO.459 TI TURN LEFT INTO R102 THEN DRIVE ALONG AS	
	AND PROCEED	Y: ROAD NO.258 AND TURN LEFT INTO N2 FREE W ALONG R66 THEN LEFT TURN INTO KANGELA VE AND LEFT INTO OSBORNE ROAD THEN RIG	ROAD AND LEFT TURN IN TO MANGOSUTHU
	BACKWARDS U	E TAXI RANK TURN LEFT INTO MAIN ROAD THEI SING THE SAME FORWARD ROUTE OR FROM .	N RIGHT INTO JOHN ROSS HIGHWAY BECOMING ROAD NO.P323 AND THEN DRIVE IOHN ROSS HIGHWAY PROCEED INTO OSBORNE ROAD, THEN RIGHT INTO ROAD THEN RIGHT INTO R66 AND DRIVE BACKWARDS USING THE SAME FORWARD
12.16	FROM MANDINI	10047527 - MANDINI TAXI RANK TO MKUZE TAX TAXI RANK MAKE USE OF OUTWARDS ROUTE JTE 14 ABOVE AND ARRIVE AT MKUZE TAXI RA	S AS DETAILED IN ROUTES 8 & 9 ABOVE, THEN ALONG R102 PROCEED ALONG AS
12.17	FROM MANDINI		RANK TATED IN ROUTE 2 ABOVE THEN ALONG R66/ R34 BECOMING R66 WHICH CHANGES PRINCESS MAGOGO STREET THEN LEFT INTO ULUNDI TAXI RANK.
	BACKWARDS A	TAXI RANK TURN RIGHT INTO PRINCESS MAGC LONG THE SAME FORWARD ROUTE.	OGO STREET THEN LEFT INTO KING DINIZULU HIGHWAY BECOMING R66 THEN DRIVE
12.18	FROM MANDINI ROAD TO EMPA	NGENI TAXI RANK DROP OFF AND PICK UP AT	RIGHT FROM MANDINI ROBOT, TURN LEFT INTO R102 (N2), TURN RIGHT USING TANNER THE RANK, BACK TO MANDINI USING THE SAME ROUTE
12.19	FROM MANDINI	TAXI RANK DRIVE ALONG AS DETAILED IN RO	HEBE, SUNDUMBILI TO ISITHEBE INDUSTRIAL AREA UTE 2 ABOVE THEN AT ISITHEBE TURN LEFT INTO BLUE STREET THEN GO ALONG SUCH AS YELLOW STREET , BROWN STREET, ORANGE STREET AND RED STREET.
	SAME FORWAR	UPON PICK-UP POINTS IN ISITHEBE INDUSTRI ID ROUTE.	AL AREA DRIVE ALONG ALL MAIN STREETS BACK TO THE STARTING POINT USING THE
12.20		NS110596 - MANDENI TO REDHILL	
	ROAD, LEFT TO NOTE: TO ALL F	IMVUBU ROAD, RIGHT TO ROAD 55, LEFT TO N	NE ROAD, RIGHT TO MAFUNDA ROAD, LEFT TO BAMBANANI ROAD, LEFT TO INSIMBA IEMBE ROAD, INTO P459, RIGHT TO MANDENI TAXI RANK. RRE LOCAL OPERATION, THERE IS PICKING AND SETTING DOWN OF PASSENGERS



LGKZNG16-2024-JUL

REGION: ALL

ð		transport Department:		GAZETTE LGKZNG16-2024-JUL
4		Transport Province of KwaZulu-Natal		REGION: ALL
1)	Application Nun	iber: APP0178965	2)	Gazette Number: LGKZNG16-2024-JUL
3)	Applicant: S NT ID NO. 84090860 Association: MA		4)	Applicant Address: 37 PATRYS MANDENI 4490
5)	Existing Licence ID NO. NOT APP	• Holder: NOT APPLICABLE LICABLE	6)	Existing Licence Holder Address: NOT APPLICABLE
7) 9)	Type of applicat Vehicle Type: M	ion: NEW OPERATING LICENCE	8) 10)	Operating Licence Number: NOTAVAILABLE 1 X 15 (SEATED) + 0 (STANDING)
11)	Region: ILEMBE		10)	
12.1	FROM MANDENI LEFT TO P459 A NOTE: TO ALL R	ND THEN TURN RIGHT AND IMMEDIATE LEFT TO N	MANDENI TAXI RAN	IL REACHING KHENANA, AND RETURN ON THE UNNAMED ROAD, K. N, THERE IS PICKING AND SETTING DOWN OF PASSENGERS
12.2	FROM MANDENI CLINIC .PASS N NOTE: TO ALL R	ONI UNTIL REACHING VUTHA AND RETURN BACK	WITH P459 TO MA	ON AN UNNAMED ROAD, TURN RIGHT TO P459 PASS ISITHEBE INDENI TAXI RANK. N, THERE IS PICKING AND SETTING DOWN OF PASSENGERS
12.3	FROM MANDENI) LEFT TO P458 LEFT TO P569 AND RETURN TO M OADS THATHAVE BEEN MENTIONED ABOVE ARE	ANDENI TAXI RANK	NAMED ROAD AND REACH INDIAN VILLAGE, RETURN TO (ON THE SAME ROUTE. N, THERE IS PICKING AND SETTING DOWN OF PASSENGERS UNTIL
12.4	FROM MANDENI RIVER AND RET NOTE: TO ALL R	JRN TO UNNAMED STREET, TO YELLOW STREET	RIGHT TO GREEN	LLOW STREET RIGHT TO UNNAMED ROAD PASS UMSUNDUZI STREET, RIGHT TO P459 INTO MANDENI TAXI RANK. N, THERE IS PICKING AND SETTING DOWN OF PASSENGERS
12.5	FROM MANDENI RANK. NOTE: TO ALL R			ULELE STORE RIGHT TO P459 AND RIGHT TO MANDENI TAXI N, THERE IS PICKING AND SETTING DOWN OF PASSENGERS
12.6	FROM MANDENI ROAD, RIGHT TO NOTE: TO ALL R	MALANDELA ROAD INTO P459 AND TURN RIGHT	TO MANDENI TAXI	AFUNDA ROAD, LEFT TO NEMBE ROAD, RIGHT TO PHUMULA RANK. N, THERE IS PICKING AND SETTING DOWN OF PASSENGERS
12.7	FROM MANDENI ROAD LEFT TO F	ROAD R116, LEFT TO, GCUMASHE ROAD, RIGHT T 12, RIGHT TO EKUTHULENI ROAD. LEFT TO MASAF DADS THAT HAVEBEEN MENTIONED ABOVE ARE	O INTSHE ROAD, R KHANE ROAD, INTC	FUNDA ROAD, LEFT TO NEMBE ROAD, LEFT TO MASAKHANE IGHT TO MABHENGWANE ROAD, LEFT TO MASAKHANE ROAD, I P459 AND RIGHT TO MANDENI TAXI RANK N, THERE IS PICKING AND SETTING DOWN OF PASSENGERS UNTIL
12.8	FROM MANDENI SALVESH ROAD ROAD 61, LEFT NOTE: TO ALL R	LEFT TO UMVEMVE, RIGHT TO IMBILA ROAD , LE O PHUMULA ROAD AND RETURN ON THE SAME F	FT TO SIYAKHULA	MAFUNDA STREET, LEFT TO BAMBANANI STREET, RIGHT TO ROAD, RIGHT TO ROAD 67, RIGHT TO NDUMO ROAD, LEFT TO NI TAXI RANK. N, THERE IS PICKING AND SETTING DOWN OF PASSENGERS
12.9	-	0047523 - MANDINI TO STANGER		
	BLYTHEDALE BE			TE 1 ABOVE THEN AT AN INTERSECTION OF R102 AND IN JOINING BALCOMB STREET THEN LEFT INTO STANGER TAXI
12.10	FROM MANDINI	0047487 - MANDINI TAXI RANK TO MELMOTH TAXI FAXI RANK USE THE OUTWARD ROUTES AS STAT IGHT INTO VICTORIA STREET AND THEN TURN LE	ED IN ROUTE 2 AB	OVE THEN ALONG R66/ R34 MELMOTH BECOMING PIET RETIEF H TAXI RANK.
		TAXI RANK TURN RIGHT INTO VICTORIA STREET THE STARTING POINT USING THE SAME FORWA		IET RETIEF STREET BECOMING R66 PROCEED ALONG
12.11	2206WA2202H11	0047518 - MANDINI TO EMPANGENI		
	NO.P459 BECOM BECOMES GRAM	ING WHITE STREET AT ISITHEBE AND PROCEED.	ALONG AS DETAIL	NO.258 TOWARDS R102 NORTHWARDS OR DRIVE ALONG ROAD ED ABOVE IN ROUTE 2 TOWARDS R102,AT EMPANGENI R102 IRCLE THEN LEFT AND DRIVE ALONG TANNER ROAD THEN RIGHT NTO A LONG DISTANCE TAXI RANK.
	REVERSE ROUT	Ε.		
		ENI TAXI RANK JOIN TANNER ROAD THEN TURN L VARD ROUTE TO DRIVE BACK TO THE STARTING		TO FOURTH AVENUE CIRCLE AND PROCEED ALONG R102, USE

		transport		GAZETTE
- Sh		Department:		LGKZNG16-2024-JUL
Q	and a sum	Transport Province of KwaZulu-Natal		REGION: ALL
12.12	FROM MANDINI TURN LEFT INTO BLYTHEDALE BE LEFT INTO M4, ROAD. PROCEE SMITH STREET		DAD FROM THE RANK THEN TURN RIGHT RAMP TO R102, TURN LEFT SOUTHWARD N2 FREEWAY. PROCEED ALONG N2 FREI ALONG MA AND TURN RIGHT INTO M17W REET THEN LEFT MARKET ROAD AND TH	S ALONG R102.AT STANGER TURN LEFT INTO EWAY AND TURN LEFT AT UMHLANGA INTO M41 ARGYLE ROAD THEN LEFT INTO R102 UMGENI EN JOIN WILLIAMS ROAD. TURN RIGHT INTO
	CLOETE JUNCTI PROCEED ALON		I JOIN OLD DUTCH ROAD BECOMING ALIO TATION THEN PROCEED ALONG WILLIAMS	
	PROCEED STRA	R'S CENTRE TAXI RANK EITHER RIGHT INTO UN	RDS USING THE SAME FORWARD ROUTE	STREET AND JOIN CANONGATE ROAD THEN AS STATED ABOVE OR DRIVE ALONG UMGENI
12.13	FROM MANDINI ALONG N2 FREE	00047516 - MANDINI TAXI RANK TO MTUBATUB/ TAXI RANK USE THE OUTWARD ROUTES MENI E WAY. DRIVE ALONG N2 AND AFTER PASSING FT INTO RIVERVIEW ROAD AND THEN RIGHT IN HE TAXI RANK.	IONED IN ROUTE 2 ABOVE THEN ALONG KWAMSANE TOWNSHIP TURN RIGHT INT	O ROAD NO.P237/ R618 PROCEED ALONG
	RETURN ROUTE FROM MTUBATU THE SAME FOR	JBA TAXI RANK DRIVE ALONG INKOSI MTUBATI	JBA ROAD THE TURN LEFT INTO INYATHI	ROAD AND THEN DRIVE BACKWARDS USING
12.14	2206WA2206W9	00047517 - MANDINI TAXI RANK TO NONGOMA		
	BECOMING KING	TAXI RANK USE THE OUTWARDS ROUTES AS 5 G DINIZULU HIGHWAY IN ULUNDI WHICH CHAN DMA STILL ALONG THE SAME ROUTE TURN LEF	GES BACK TO R66 AFTER PASSING ULUN	
	REVERSE ROUT	ſE.		
	FROM NONGOM	IA TAXI RANK TURN RIGHT INTO R66 THEN PRO	DCEED STRAIGHT TO THE STARTING POI	NT USING THE SAME FORWARD ROUTE.
12.15	2206WA22071T1	0047514 - MANDINI TO ESHOWE		
	ALSO CHANGES PROCEED ALON	TAXI RANK TURN LEFT INTO ROAD NO. P459 BB 5 INTO ROAD NO. P265, PROCEED ALONG AND 10G R66, TURN LEFT INTO ROAD NO. P323 BECO D AND INTO A ROAD WHICH LEADS TO ESHOW	TURN LEFT AND JOIN R102.TURN LEFT AN MING JOHN ROSS HIGHWAY THEN RIGHT	ND
		ROUTE: TAXI RANK TURN RIGHT INTO ROAD NO.459 TU TURN LEFT INTO R102 THEN DRIVE ALONG AS		FION.
	AND PROCEED	Y: KOAD NO.258 AND TURN LEFT INTO N2 FREE W. ALONG R66 THEN LEFT TURN INTO KANGELA F VE AND LEFT INTO OSBORNE ROAD THEN RIGI	ROAD AND LEFT TURN IN TO MANGOSUTI	HU
	BACKWARDS US	TE: TAXI RANK TURN LEFT INTO MAIN ROAD THEN SING THE SAME FORWARD ROUTE OR FROM J BUTHELEZI DRIVE AND RIGHT INTO KANGELA F	OHN ROSS HIGHWAY PROCEED INTO OS	BORNE ROAD, THEN RIGHT INTO
12.16	FROM MANDINI	0047527 - MANDINI TAXI RANK TO MKUZE TAXI TAXI RANK MAKE USE OF OUTWARDS ROUTES ITE 14 ABOVE AND ARRIVE AT MKUZE TAXI RAM	S AS DETAILED IN ROUTES 8 & 9 ABOVE, "	THEN ALONG R102 PROCEED ALONG AS
12.17	FROM MANDINI	0047489 - MANDINI TAXI RANK TO ULUNDI TAXI TAXI RANK USE THE OUTWARD ROUTES AS ST ZULU HIGHWAY IN ULUNDI TURN RIGHT INTO P	ATED IN ROUTE 2 ABOVE THEN ALONG I	R66/ R34 BECOMING R66 WHICH CHANGES NTO ULUNDI TAXI RANK.
		TE. FAXI RANK TURN RIGHT INTO PRINCESS MAGO LONG THE SAME FORWARD ROUTE.	GO STREET THEN LEFT INTO KING DINIZ	ULU HIGHWAY BECOMING R66 THEN DRIVE
12.18	FROM MANDINI	0047520 - MANDINI TAXI RANK TO EMPANGENI TAXI RANK TO EMPANGENI TAXI RANK, TURN I NGENI TAXI RANK DROP OFF AND PICK UP AT	RIGHT FROM MANDINI ROBOT, TURN LEF	T INTO R102 (N2), TURN RIGHT USING TANNER E SAME ROUTE
12.19	FROM MANDINI	00047515 - UNIVERSITY PARK TO REKENS/ISITH TAXI RANK DRIVE ALONG AS DETAILED IN ROU THEN DRIVE ALONG ALL THE MAIN STREETS	JTE 2 ABOVE THEN AT ISITHEBE TURN LE	FT INTO BLUE STREET THEN GO ALONG
	RETURN ROUTE FROM AGREED SAME FORWARI	UPON PICK-UP POINTS IN ISITHEBE INDUSTRIA	AL AREA DRIVE ALONG ALL MAIN STREET	IS BACK TO THE STARTING POINT USING THE
12.20	KZNNRCBC601N	NS110596 - MANDENI TO REDHILL		
	ROAD, LEFT TO NOTE: TO ALL R	I TAXI RANK LEFT TO P459, RIGHT TO NKONJA IMVUBU ROAD, RIGHT TO ROAD 55, LEFT TO N OADS THAT HAVE BEEN MENTIONED ABOVE A IG MANDENI TAXI RANK.	EMBE ROAD, INTO P459, RIGHT TO MANE	DENI TAXI RANK.
12.20	FROM MANDEN ROAD, LEFT TO NOTE: TO ALL R	I TAXI RANK LEFT TO P459, RIGHT TO NKONJAI IMVUBU ROAD, RIGHT TO ROAD 55, LEFT TO N IOADS THAT HAVE BEEN MENTIONED ABOVE A	EMBE ROAD, INTO P459, RIGHT TO MANE	DENI TAXI RANK.



LGKZNG16-2024-JUL

REGION: ALL

		transport			GAZETTE
9		Department:			LGKZNG16-2024-JUL
4	Allowing And	Transport Province of KwaZulu-Nata	al		REGION: ALL
1)	Application Num	ber: APP0178966	2)	Gazette Number:	LGKZNG16-2024-JUL
3)	Applicant: S NT ID NO. 84090860 Association: MA		4)	Applicant Addres 37 PATRYS MANDENI 4490	s:
5)	Existing Licence ID NO. NOT APP	Holder: NOT APPLICABLE LICABLE	6)	Existing Licence NOT APPLICABLE	
7) 9) 11)	Type of applicat Vehicle Type: M Region: ILEMBE	ion: NEW OPERATING LICENCE NIBUS	8) 10)	Operating Licenc	e Number: NOTAVAILABLE + 0 (STANDING)
, 12.1	FROM MANDENI LEFT TO P459 AI NOTE: TO ALL R	ND THEN TURN RIGHT AND IMMEDIAT	TE LEFT TO MANDENI TAXI RA	NK.	NA, AND RETURN ON THE UNNAMED ROAD, AND SETTING DOWN OF PASSENGERS
12.2	196RCN8500T51 FROM MANDENI CLINIC .PASS NY NOTE: TO ALL R	6 - MANDINI TO VUTHA TAXI RANK LEFT TO P 459, LEFT TO I 'ONI UNTIL REACHING VUTHA AND R	ETURN BACK WITH P459 TO M	ANDENI TAXI RANK.	DAD, TURN RIGHT TO P459 PASS ISITHEBE
12.3	FROM MANDENI UNNAMED ROAD		ETURN TO MANDENI TAXI RAN	IK ON THE SAME ROU"	
12.4	FROM MANDENI RIVER AND RET NOTE: TO ALL R	JRN TO UNNAMED STREET, TO YELL	OW STREET RIGHT TO GREEN	N STREET, RIGHT TO P	T TO UNNAMED ROAD PASS UMSUNDUZI 2459 INTO MANDENI TAXI RANK. AND SETTING DOWN OF PASSENGERS
12.5	FROM MANDENI RANK.				T TO P459 AND RIGHT TO MANDENI TAXI AND SETTING DOWN OF PASSENGERS
12.6	196RCN8500T56 FROM MANDENI ROAD, RIGHT TO NOTE: TO ALL R	MALANDELA ROAD INTO P459 AND	TURN RIGHT TO MANDENI TAX	(I RANK.	TO NEMBE ROAD, RIGHT TO PHUMULA AND SETTING DOWN OF PASSENGERS
12.7	196RCN8500T57 FROM MANDENI ROAD LEFT TO P LEFT TO ROAD S	2 - MANDINI TO CHAPPIES TAXI RANK LEFT TO P459, LEFT TO N ROAD R116, LEFT TO, GCUMASHE RC 2, RIGHT TO EKUTHULENI ROAD, LEI JADS THAT HAVEBEEN MENTIONED	AD, RIGHT TO INTSHE ROAD, FT TO MASAKHANE ROAD, INT	RIGHT TO MABHENGW O P459 AND RIGHT TO	TO NEMBE ROAD, LEFT TO MASAKHANE VANE ROAD, LEFT TO MASAKHANE ROAD, MANDENI TAXI RANK AND SETTING DOWN OF PASSENGERS UNTIL
12.8	FROM MANDENI SALVESH ROAD ROAD 61, LEFT 1 NOTE: TO ALL R	LEFT TO UMVEMVE, RIGHT TO IMBIL O PHUMULA ROAD AND RETURN ON	A ROAD , LEFT TO SIYAKHUL	A ROAD, RIGHT TO RO. ENI TAXI RANK.	EFT TO BAMBANANI STREET, RIGHT TO AD 67, RIGHT TO NDUMO ROAD, LEFT TO & AND SETTING DOWN OF PASSENGERS
12.9	FROM MANDINI	0047523 - MANDINI TO STANGER FAXI RANK MAKE USE OF OUTWARD ACH IN STANGER TURN RIGHT INTO JSING THE SAME ROUTE			AN INTERSECTION OF R102 AND 3 STREET THEN LEFT INTO STANGER TAXI
12.10	2206WA2100DX1 FROM MANDINI	0047487 - MANDINI TAXI RANK TO ME	TES AS STATED IN ROUTE 2 A		36/ R34 MELMOTH BECOMING PIET RETIEF
		TAXI RANK TURN RIGHT INTO VICTO THE STARTING POINT USING THE S		PIET RETIEF STREET E	BECOMING R66 PROCEED ALONG
12.11	2206WA2202H11	0047518 - MANDINI TO EMPANGENI			
	NO.P459 BECON BECOMES GRAM	ING WHITE STREET AT ISITHEBE AN	D PROCEED ALONG AS DETAI TOWARDS FOURTH AVENUE (LED ABOVE IN ROUTE CIRCLE THEN LEFT AN	02 NORTHWARDS OR DRIVE ALONG ROAD 2 TOWARDS R102,AT EMPANGENI R102 ID DRIVE ALONG TANNER ROAD THEN RIGHT ICE TAXI RANK.
	REVERSE ROUT	Ε.			
		NI TAXI RANK JOIN TANNER ROAD T		NTO FOURTH AVENUE	CIRCLE AND PROCEED ALONG R102, USE

	transport transport	GAZETTE
QZ	Department:	LGKZNG16-2024-JUL
R	Transport Province of KwaZulu-Natal	REGION: ALL
12.12	TURN LEFT INTO ROAD NO.258 THEN PROCEED ONTO AN ON RAM BLYTHEDALE BEACH DRIVE ALONG R74 AND THEN JOIN INTO N2 LEFT INTO M4, THEN PROCEED TOWARDS THE CITY CENTRE ALC ROAD. PROCEED ALONG AND TURN RIGHT INTO LEOPOLD STREE	IANK D FROM THE RANK THEN TURN RIGHT INTO ROAD NO.P459, DRIVE ALONG THEN MP TO R102, TURN LEFT SOUTHWARDS ALONG R102.AT STANGER TURN LEFT INTO FREEWAY. PROCEED ALONG N2 FREEWAY AND TURN LEFT AT UMHLANGA INTO M41 ONG M4 AND TURN RIGHT INTO M17W ARGYLE ROAD THEN LEFT INTO R102 UMGENI ET THEN LEFT MARKET ROAD AND THEN JOIN WILLIAMS ROAD. TURN RIGHT INTO D ALICE STREET AND THEN LEFT INTO ALBERT STREET AND PARK ON THE RIGHT
	CLOETE JUNCTION TURN LEFT INTO N3 TOWARDS EAST THEN JC	TE 1.ALONG ROAD NO.258 TURN RIGHT INTO N2 FREEWAY DRIVE ALONG AND AT E.B. IN OLD DUTCH ROAD BECOMING ALICE STREET THEN RIGHT INTO MARKET ROAD ION THEN PROCEED ALONG WILLIAMS ROAD AND TURN RIGHT INTO SMIT STREET
		ENI ROAD TURN RIGHT INTO LEOPOLD STREET AND JOIN CANONGATE ROAD THEN S USING THE SAME FORWARD ROUTE AS STATED ABOVE OR DRIVE ALONG UMGENI IVE.
12.13	ALONG N2 FREE WAY. DRIVE ALONG N2 AND AFTER PASSING KW	AXI RANK VED IN ROUTE 2 ABOVE THEN ALONG ROAD NO. 258 TURN LEFT AND PROCEED VAMSANE TOWNSHIP TURN RIGHT INTO ROAD NO.P237/ R618 PROCEED ALONG INYATHI ROAD RIGHT AGAIN INTO INKOSI MTUBATUBA ROAD THEN PROCEED
	RETURN ROUTE FROM MTUBATUBA TAXI RANK DRIVE ALONG INKOSI MTUBATUBA THE SAME FORWARD ROUTE.	A ROAD THE TURN LEFT INTO INYATHI ROAD AND THEN DRIVE BACKWARDS USING
12.14	2206WA2206W900047517 - MANDINI TAXI RANK TO NONGOMA	
	FROM MANDINI TAXI RANK USE THE OUTWARDS ROUTES AS STA BECOMING KING DINIZULU HIGHWAY IN ULUNDI WHICH CHANGES THEN IN NONGOMA STILL ALONG THE SAME ROUTE TURN LEFT II	S BACK TO R66 AFTER PASSING ULUNDI,
	REVERSE ROUTE.	
	FROM NONGOMA TAXI RANK TURN RIGHT INTO R66 THEN PROCE	ED STRAIGHT TO THE STARTING POINT USING THE SAME FORWARD ROUTE.
12.15	2206WA22071T10047514 - MANDINI TO ESHOWE	
	FROM MANDINI TAXI RANK TURN LEFT INTO ROAD NO.P459 BECC ALSO CHANGES INTO ROAD NO.P265, PROCEED ALONG AND TUR PROCEED ALONG R66, TURN LEFT INTO ROAD NO.P323 BECOMIN OSBORNE ROAD AND INTO A ROAD WHICH LEADS TO ESHOWE T.	IN LEFT AND JOIN R102.TURN LEFT AND IG JOHN ROSS HIGHWAY THEN RIGHT INTO
	ALTERNATIVE ROUTE: FROM MANDINI TAXI RANK TURN RIGHT INTO ROAD NO.459 TURN STRAIGHT AND TURN LEFT INTO R102 THEN DRIVE ALONG AS ST	
	ALTERNATIVELY: DRIVE ALONG ROAD NO.258 AND TURN LEFT INTO N2 FREE WAY AND PROCEED ALONG R66 THEN LEFT TURN INTO KANGELA ROA BUTHELEZI DRIVE AND LEFT INTO OSBORNE ROAD THEN RIGHT I TAXI RANK.	ND AND LEFT TURN IN TO MANGOSUTHU
	BACKWARDS USING THE SAME FORWARD ROUTE OR FROM JOH	GHT INTO JOHN ROSS HIGHWAY BECOMING ROAD NO.P323 AND THEN DRIVE N ROSS HIGHWAY PROCEED INTO OSBORNE ROAD, THEN RIGHT INTO ND THEN RIGHT INTO R66 AND DRIVE BACKWARDS USING THE SAME FORWARD
12.16	2206WA22074410047527 - MANDINI TAXI RANK TO MKUZE TAXI RA FROM MANDINI TAXI RANK MAKE USE OF OUTWARDS ROUTES AS STATED IN ROUTE 14 ABOVE AND ARRIVE AT MKUZE TAXI RANK.	NK 8 DETAILED IN ROUTES 8 & 9 ABOVE, THEN ALONG R102 PROCEED ALONG AS
12.17	INTO KING DINIZULU HIGHWAY IN ULUNDI TURN RIGHT INTO PRIN	ED IN ROUTE 2 ABOVE THEN ALONG R66/ R34 BECOMING R66 WHICH CHANGES
	BACKWARDS ALONG THE SAME FORWARD ROUTE.	STREET THEN LEFT INTO KING DINIZULU HIGHWAY BECOMING R66 THEN DRIVE
12.18	ROAD TO EMPANGENI TAXI RANK DROP OFF AND PICK UP AT THE	HT FROM MANDINI ROBOT, TURN LEFT INTO R102 (N2), TURN RIGHT USING TANNER E RANK, BACK TO MANDINI USING THE SAME ROUTE
12.19	GREEN STREET THEN DRIVE ALONG ALL THE MAIN STREETS SUC	IE, SUNDUMBILI TO ISITHEBE INDUSTRIAL AREA 2 ABOVE THEN AT ISITHEBE TURN LEFT INTO BLUE STREET THEN GO ALONG 2H AS YELLOW STREET , BROWN STREET, ORANGE STREET AND RED STREET.
	RETURN ROUTE FROM AGREED UPON PICK-UP POINTS IN ISITHEBE INDUSTRIAL A SAME FORWARD ROUTE.	AREA DRIVE ALONG ALL MAIN STREETS BACK TO THE STARTING POINT USING THE
12.20	KZNNRCBC601NS110596 - MANDENI TO REDHILL	
	ROAD, LEFT TO IMVUBU ROAD, RIGHT TO ROAD 55, LEFT TO NEM	ROAD, RIGHT TO MAFUNDA ROAD, LEFT TO BAMBANANI ROAD, LEFT TO INSIMBA BE ROAD, INTO P459, RIGHT TO MANDENI TAXI RANK. LOCAL OPERATION, THERE IS PICKING AND SETTING DOWN OF PASSENGERS



LGKZNG16-2024-JUL

REGION: ALL

		transport Department: Transport Province of KwaZulu-Natal		GAZETTE LGKZNG16-2024-JUL REGION: ALL		
1)	Application Nun	nber: APP0179127	2)	Gazette Number: LGKZNG16-2024-JUL		
3)		138083 QALOKUHLE TAXI ASSOCIATION	4)	Applicant Address: 2705 CLAIMCASTLE NEWLANDS DURBAN 4037		
5)	Existing Licence ID NO. 70031257	e Holder: AT GUMEDE '47086	6)	Existing Licence Holder Address: 2705 CLAIMCASTLE NEWLANDS DURBAN 4037		
7)	Type of applicat	ion: DECEASED TRANSFER AND NEW OPERATING	8)	Operating Licence Number: LKNKZN0145186		
9)	Vehicle Type: M	INIBUS TAXI	10)	1 X 9-16 (SEATED) + 0 (STANDING)		
11)	Region: ILEMBE					
12.1	FROM TAXI RAN	0047528 - BHAMSHELA TO TONGAAT K TO R614,PASS NSUZE POLICE STATION PICKING UP AND IGHT INTO R102 PROCEED TO TONGAAT WITH MAIN ROAD,				
12.2	FROM TONGAAT	TREET AND PROCEED TO STANGER TAXI RANK NEAR CHEC		TURN LEFT INTO CHIEF ALBERT LUTHULI STREET, TURN RIGHT SHOPPING CENTRE AND FROM STANGER TO TONGAAT TAXI RANK		
12.3	FROM TONGAAT	NTO IRELAND STREET AND PROCEED TO THE TAXI RANK OF		TURN LEFT INTO VINCENT DICKSON STREET, TURN LEFT INTO WICK IND STREET AND FROM VERULAM TO TONGAAT TAXI RANK ALONG		
12.4	FROM TONGAAT			JRN LEFT AT NOORDSBURG ROAD,R614,PASS NEWTOWN, SBHUDU, RETURN TO TONGAAT TAXI RANK ALONG THE SAME ROUTE.		
12.5	FROM TONGAAT BOYD HIGHWAY DRIEFONTEIN T	2202H12202H100047539 - TONGAAT TO BALLITO FROM TONGAAT TAXI RANK ON MARKET LANE TURN LEFT TO THE MAIN ROAD R102 TURN LEFT ONTO WATSON HIGHWAY (M43) TURN LEFT ON LEO BOYD HIGHWAY (M4) TURN RIGHT INTO BALLITO DRIVE (M4),LEFT INTO COMPENSATION BEACH ROAD TO DRIEFONTEIN TAXI RANK .FROM DRIEFONTEIN TAXI RANK ALONG COMPENSATION BEACH ROAD RIGHT INTO HAWKINS ROAD BALLITO DRIVE (M4) ACROSS N2 LEFT INTO R102 TO MAIN ROAD TONGGAT, RIGHT INTO MARKET ROAD TO TONGAAT TAXI RANK.				
12.6	FROM TONGAAT	0047541 - TONGAAT TO LA MERCY I TAXI RANK ON MARKET LANE TURN LEFT AT MAIN ROAD (I IN AVENUE, LEFT AT SOUTH BEACH ROAD TO RANK AT LA N		IGHT AT WATSON HIGHWAY (M43)RIGHT AT GENAZZANO ROAD, RETURN ALONG THE SAME ROUTE.		
12.7	FROM TONGAAT	047542 - TONGAAT CBD TO BELVERDERE I TAXI RANK TO BELVEDERE NE TURN RIGHT INTO MAIN ROAD R102 TURN RIGHT INTO D.	ahlja f	ROAD TO STATION AND PROCEED TO RANK.		
12.8	FROM TONGAAT	0047543 - TONGAAT CBD TO BHAMSHELA TO BHAMSHELA NE TURN LEFT AT ROBOT TO R102 MAIN ROAD TURN LEFT F	8614 TA	KE NOORDSBURG ROAD AND PROCEED TO BHAMSHELA TAXI		
12.9	FROM TONGAAT	0047544 - TONGAAT TO CHIBINI I TAXI RANK ON MARKET LANE TURN LEFT INTO R102 MAIN IHT PASS DEDA SCHOOL AND PROCEED TO THE CHIBINI TA		TURN LEFT INTO NOODSBURG ROAD (R614),PASS BHAMSHELA TAXI K AND RETURN ALONG THE SAME ROUTE.		
12.10	FROM TONGAAT	SCHOOL PROCEED INTO CROSS THE BRIDGE PASS UMVOTI		NOODSBURG ROAD R614,TURN RIGHT INTO KWAMAZIBUKO, PASS ROCEED TO KWA-MAPHUMULO TAXI RANK AND RETURN ALONG		
12.11	FROM TONGAAT		TREET	02)INTO M41 TURN SOUTH ON THE N2 TURN WEST ON N3 TAKE RIGHT INTO EAST STREET, LEFT INTO PIETERMARITZ STREET IETURN ALONG THE SAME ROUTE.		
12.12	FROM TONGAAT M13 JS MRWICK	2202H12202LC00047547 - TONGAAT TO PINETOWN FROM TONGAAT TAXI RANK ON MARKET LANE TURN INTO R102 MAIN ROAD INTO MAIN ROAD (R102) INTOM41 SOUTH ONTO N2 WEST INTO N3 ONTO M13 JS MRWICK HIGHWAY TAKE OLD MAIN ROAD OFF-RAMP RIGHT INTO OLD MAIN ROAD INTO ANDERSON STREET TO PINETOWN TAXI RANK AND RETURN ALONG THE SAME ROUTE.				
12.13	TONGAAT TAXI I TONGAAT TAXI I	2202H121005B10047549 - TONGAAT AT EMPANGENI TONGAAT TAXI RANK TO EMPANGENI TONGAAT TAXI RANK ON MARKET LANE TURN LEFT INTO R102 MAIN ROAD PASS GINGINDLOVU PASS FELIXTON TO R34 TURN LEFT AND PROCEED TO THE EMPANGENI TAXI RANK NEAR BOXER SUPERMARKET AND RETURN ALONG THE SAME ROUTE.				
12.14	2202H12202H100047551 - CHIBINI TO TONGAAT FROM CHIBINI TAXI RANK PASS QALAKAHLE HIGH SCHOOL VIA NAMBITHANE PASS BHAMSHELA PASS NSUZE POLICE STATION PASS KWAMAZIBUKO PROCEEDING WITH R614 TO FAIRBREEZE TURN RIGHT TO R102 MAIN ROAD TO TONGAAT TAXI RANK AND RETURN ALONG THE SAME ROUTE.					
12.15	FROM BHAMSHE	0047554 - BHAMSHELA TO KWA-MAPHUMULO ELA TAXI RANK ROAD R614 PASS NSUZE POLICE STATION L URN TOWARDS KWA-MAPHUMULO TAXI.	EFT TU	RN TO QINISANI SCHOOL CROSS THE BRIDGE TO UMVOTI T		
12.16			RANK	AND RETURN ALONG THE SAME ROUTE. RANK RETURN ALONG		



transport Department: Transport Province of KwaZulu-Natal GAZETTE

LGKZNG16-2024-JUL REGION: ALL

12.17	2202H12202H100047559 - CONDITIONS 1 PASSENGERS MAY BE PICKED UP AND/ OR SET DOWN ONLY AT DESIGNATED TAXI RANKS OR TAXI STOPS, WHICH SHALL EXCLUDE BUS STOPS. 2. ENTRY OR RANKING ON PRIVATE PROPERTY IS NOT PERMITTED WITHOUT THE WRITTEN PERMISSION OF THE LANDLORD, A COPY OF WHICH MUST BE SUPPLIED TO THE BOARD. 3. WITHOUT HAVING ENTERED INTO AN AGREEMENT WITH OTHER OPERATORS ON A COMMON ROUTE AS CONTEMPLATED BY SECTION 88(2)(B) OF ACT22 OF 2000 THE FICKING UP OR SETTING DOWN OF PASSENGERS ON SUCH ROUTE IS NOT PERMITTED. A COPY OF SUCH AGREEMENT MUST BE SUPPLIED TO THE BOARD. 4. AT RANKS WHETHER ON-STREET OR OFF-STREET ONLY THE TAXIS THAT CAN BE ACCOMMODATED IN THE DEMARCATED AREA MAY OCCUPY THE RANK. EXCESS VEHICLES MUST HOLD ELSEWHERE.
12.18	2202H12202H100047562 - TONGAAT TO UMVOTI FROM TONGAAT TAXI RANK ON MARKET LANE TURN LEFT INTO R102 MAIN ROAD TURN LEFT NOODSBURG ROAD R614 TURN RIGHT KWAMAZIBUKO PASS QINISANI HIGH SCHOOL STRAIGHT AND CROSS THE BRIDGE PROCEED TO UMVOTI TAXI RANK RETURN ALONG THE SAME ROUTE.

		transport Department: Transport Province of KwaZulu-Natal		GAZETTE LGKZNG16-2024-JUL REGION: ALL	
1)	Application Nur	nber: APP0179301	2)	Gazette Number: LGKZNG16-2024-JUL	
3)	Applicant: WN F ID NO. 53091354 Association: SIG		4)	Applicant Address: P.O BOX 1167 OZWATINI 3242	
5)	Existing Licence ID NO. NOT APP	e Holder: NOT APPLICABLE PLICABLE	6)	Existing Licence Holder Address: NOT APPLICABLE	
7)	Type of applicat	tion: INCREASE CARRYING CAPACITY	8)	Operating Licence Number: LGKZN0903001015	
9)	Vehicle Type: M	INIBUS TAXI	10)	1 X 9-16 (SEATED) + 0 (STANDING)	
11)	Region: ILEMBE				
12.1	FROM TONGAA	047542 - TONGAAT CBD TO BELVERDERE I TAXI RANK TO BELVEDERE NE TURN RIGHT INTO MAIN ROAD R102 TURN RIGI	HT INTO DAHLJA F	ROAD TO STATION AND PROCEED TO RANK.	
12.2	FROM TONGAA	0047543 - TONGAAT CBD TO BHAMSHELA F TO BHAMSHELA NE TURN LEFT AT ROBOT TO R102 MAIN ROAD TU	IRN LEFT R614 TA	KE NOORDSBURG ROAD AND PROCEED TO BHAMSHELA TAXI	
12.3	FROM TONGAA	0047544 - TONGAAT TO CHIBINI I TAXI RANK ON MARKET LANE TURN LEFT INTO F GHT PASS DEDA SCHOOL AND PROCEED TO THE (R102 MAIN ROAD T	URN LEFT INTO NOODSBURG ROAD (R614), PASS BHAMSHELA TAXI (AND RETURN ALONG THE SAME ROUTE.	
12.4	2202H12202LC0 FROM TONGAA M13 JS MRWICK	0047547 - TONGAAT TO PINETOWN F TAXI RANK ON MARKET LANE TURN INTO R102 N	AIN ROAD INTO N	IAIN ROAD (R102) INTOM41 SOUTH ONTO N2 WEST INTO N3 ONTO I ROAD INTO ANDERSON STREET TO PINETOWN TAXI RANK AND	
12.5	TONGAAT TAXI TONGAAT TAXI	0047549 - TONGAAT AT EMPANGENI RANK TO EMPANGENI RANK ON MARKET LANE TURN LEFT INTO R102 M. GENI TAXI RANK NEAR BOXER SUPERMARKET AN		INGINDLOVU PASS FELIXTON TO R34 TURN LEFT AND PROCEED 3 THE SAME ROUTE.	
12.6	FROM CHIBINI T			BHAMSHELA PASS NSUZE POLICE STATION PASS KWAMAZIBUKO NGAAT TAXI RANK AND RETURN ALONG THE SAME ROUTE.	
12.7	FROM BHAMSH	0047554 - BHAMSHELA TO KWA-MAPHUMULO ELA TAXI RANK ROAD R614 PASS NSUZE POLICE S URN TOWARDS KWA-MAPHUMULO TAXI.	STATION LEFT TUP	RN TO QINISANI SCHOOL CROSS THE BRIDGE TO UMVOTI T	
12.8	2202H12202H10	0047555 - CHARTER SERVICE :			
	FROM SIQALOK EN ROUTE.	UHLE TAXI RANK TO POINTS WITHIN THE PROVIN	CE OF KWAZULU-I	NATAL ONLY. NO PICKING UP OR SETTING DOWN OF PASSENGERS	
12.9		0047556 - BHAMSHELA TO DALTON AD PASS GLENSIDE FAWN LEAS STRAIGHT TO DA TE.	LTON TAXI RANK	AND RETURN ALONG THE SAME ROUTE. RANK RETURN ALONG	
12.10	FROM TAXI RAN			NG OFF, PASS QINISANI SCHOOL UP TO FAIRBREEZE IGHT INTO MARKET LANE TO TONGAAT TAXI RANK.	
12.11	FROM TONGAA	TREET AND PROCEED TO STANGER TAXI RANK N	R102 MAIN ROAD,T NEAR CHECKERS S	'URN LEFT INTO CHIEF ALBERT LUTHULI STREET, TURN RIGHT SHOPPING CENTRE AND FROM STANGER TO TONGAAT TAXI RANK	
12.12	FROM TONGAA	NTO IRELAND STREET AND PROCEED TO THE TAX		URN LEFT INTO VINCENT DICKSON STREET, TURN LEFT INTO WICK ND STREET AND FROM VERULAM TO TONGAAT TAXI RANK ALONG	
12.13	FROM TONGAA			IRN LEFT AT NOORDSBURG ROAD,R614,PASS NEWTOWN, SBHUDU, RETURN TO TONGAAT TAXI RANK ALONG THE SAME ROUTE.	
12.14	2202H12202H100047539 - TONGAAT TO BALLITO FROM TONGAAT TAXI RANK ON MARKET LANE TURN LEFT TO THE MAIN ROAD R102 TURN LEFT ONTO WATSON HIGHWAY (M43) TURN LEFT ON LEO BOYD HIGHWAY (M4) TURN RIGHT INTO BALLITO DRIVE (M4), LEFT INTO COMPENSATION BEACH ROAD TO DRIEFONTEIN TAXI RANK .FROM DRIEFONTEIN TAXI RANK ALONG COMPENSATION BEACH ROAD RIGHT INTO HAWKINS ROAD BALLITO DRIVE (M4) ACROSS N2 LEFT INTO R102 TO MAIN ROAD TONGGAT, RIGHT INTO MARKET ROAD TO TONGAAT TAXI RANK				
12.15	FROM TONGAA	0047541 - TONGAAT TO LA MERCY I TAXI RANK ON MARKET LANE TURN LEFT AT MA IN AVENUE, LEFT AT SOUTH BEACH ROAD TO RAI		IGHT AT WATSON HIGHWAY (M43)RIGHT AT GENAZZANO ROAD, RETURN ALONG THE SAME ROUTE.	
12.16	2202H12100CV10047545 - TONGAAT TO MAPHUMULO FROM TONGAAT TAXI RANK ON MARKET LANE TO R102 MAIN ROAD TURN LEFT TO NOODSBURG ROAD R614,TURN RIGHT INTO KWAMAZIBUKO, PASS QINISANI HIGH SCHOOL PROCEED INTO CROSS THE BRIDGE PASS UMVOTI AND PROCEED TO KWA-MAPHUMULO TAXI RANK AND RETURN ALONG THE SAME ROUTE.				
12.17	FROM TONGAA CHURCH STREE		CHURCH STREET	02)INTO M41 TURN SOUTH ON THE N2 TURN WEST ON N3 TAKE RIGHT INTO EAST STREET, LEFT INTO PIETERMARITZ STREET ETURN ALONG THE SAME ROUTE.	



transport Department: Transport Province of KwaZulu-Natal GAZETTE

LGKZNG16-2024-JUL REGION: ALL

12.	2202H12202H100047559 - CONDITIONS 1.PASSENGERS MAY BE PICKED UP AND/ OR SET DOWN ONLY AT DESIGNATED TAXI RANKS OR TAXI STOPS, WHICH SHALL EXCLUDE BUS STOPS. 2. ENTRY OR RANKING ON PRIVATE PROPERTY IS NOT PERMITTED WITHOUT THE WRITTEN PERMISSION OF THE LANDLORD, A COPY OF WHICH MUST BE SUPPLIED TO THE BOARD. 3. WITHOUT HAVING ENTERED INTO AN AGREEMENT WITH OTHER OPERATORS ON A COMMON ROUTE AS CONTEMPLATED BY SECTION 88(2)(B) OF ACT22 OF 2000 THE FICKING UP OR SETTING DOWN OF PASSENGERS ON SUCH ROUTE IS NOT PERMITTED. A COPY OF SUCH AGREEMENT MUST BE SUPPLIED TO THE BOARD. 4. AT RANKS WHETHER ON-STREET OR OFF-STREET ONLY THE TAXIS THAT CAN BE ACCOMMODATED IN THE DEMARCATED AREA MAY OCCUPY THE RANK. EXCESS VEHICLES MUST HOLD ELSEWHERE.
12.	2202H12202H100047562 - TONGAAT TO UMVOTI FROM TONGAAT TAXI RANK ON MARKET LANE TURN LEFT INTO R102 MAIN ROAD TURN LEFT NOODSBURG ROAD R614 TURN RIGHT KWAMAZIBUKO PASS QINISANI HIGH SCHOOL STRAIGHT AND CROSS THE BRIDGE PROCEED TO UMVOTI TAXI RANK RETURN ALONG THE SAME ROUTE.

		transport Department: Transport Province of KwaZulu-Natal		GAZETTE LGKZNG16-2024-JUL REGION: ALL
1)	Application Nur	nber: APP0179429	2)	Gazette Number: LGKZNG16-2024-JUL
3)	Applicant: ZB M ID NO. 5401025 Association: M/		4)	Applicant Address: A1247 DARK CITY MANDINI 4490
5)	Existing Licenc ID NO. NOT APP	e Holder: NOT APPLICABLE PLICABLE	6)	Existing Licence Holder Address: NOT APPLICABLE
7)	Type of applica	tion: NEW OPERATING LICENCE	8)	Operating Licence Number: LGKZN0903000051
9)	Vehicle Type: N	IINIBUS	10)	1 X 15 (SEATED) + 0 (STANDING)
11)	Region: ILEMBE	E		
12.1	2206WA2206W9	00047517 - MANDINI TAXI RANK TO NONGOMA		
	BECOMING KIN	TAXI RANK USE THE OUTWARDS ROUTES AS STATED G DINIZULU HIGHWAY IN ULUNDI WHICH CHANGES BAC DMA STILL ALONG THE SAME ROUTE TURN LEFT INTO I	K TO R66 AF	TER PASSING ULUNDI,
	REVERSE ROUT	ΓE.		
12.2		IA TAXI RANK TURN RIGHT INTO R66 THEN PROCEED S	TRAIGHT TO	THE STARTING POINT USING THE SAME FORWARD ROUTE.
10.0	NO.P459 BECOM BECOMES GRA INTO A DRIVE-V REVERSE ROUT FROM EMPANG THE SAME FOR	MING WHITE STREET AT ISITHEBE AND PROCEED ALON NTHAM HIGHWAY THEN TURN RIGHT TOWARDS FOURT VAY WHICH LEADS TO EMPANGENI TAXI RANK A AND FI TE. ENI TAXI RANK JOIN TANNER ROAD THEN TURN LEFT A WARD ROUTE TO DRIVE BACK TO THE STARTING POIN	IG AS DETAIL TH AVENUE C INALLY LEFT	NO.258 TOWARDS R102 NORTHWARDS OR DRIVE ALONG ROAD ED ABOVE IN ROUTE 2 TOWARDS R102,AT EMPANGENI R102 IRCLE THEN LEFT AND DRIVE ALONG TANNER ROAD THEN RIGHT INTO A LONG DISTANCE TAXI RANK. TO FOURTH AVENUE CIRCLE AND PROCEED ALONG R102, USE
12.3	FROM MANDINI BLYTHEDALE B	10047523 - MANDINI TO STANGER TAXI RANK MAKE USE OF OUTWARD ROUTES AS DETA EACH IN STANGER TURN RIGHT INTO LINK STREET AN USING THE SAME ROUTE	ILED IN ROU D RIGHT AGA	TE 1 ABOVE THEN AT AN INTERSECTION OF R102 AND IN JOINING BALCOMB STREET THEN LEFT INTO STANGER TAXI
12.4	FROM MANDINI TURN LEFT INT BLYTHEDALE B LEFT INTO M4, ROAD. PROCEE SMITH STREET	O ROAD NO.258 THEN PROCEED ONTO AN ON RAMP TO EACH DRIVE ALONG R74 AND THEN JOIN INTO N2 FREE THEN PROCEED TOWARDS THE CITY CENTRE ALONG ID ALONG AND TURN RIGHT INTO LEOPOLD STREET TH) R102, TURN WAY. PROCH M4 AND TURI IEN LEFT MA	THEN TURN RIGHT INTO ROAD NO.P459, DRIVE ALONG THEN LEFT SOUTHWARDS ALONG R102.AT STANGER TURN LEFT INTO SED ALONG N2 FREEWAY AND TURN LEFT AT UMHLANGA INTO M41 N RIGHT INTO M17W ARGYLE ROAD THEN LEFT INTO R102 UMGENI RXET ROAD AND THEN JOIN WILLIAMS ROAD. TURN RIGHT INTO ND THEN LEFT INTO ALBERT STREET AND PARK ON THE RIGHT
	CLOETE JUNCT PROCEED ALON	TAXI RANK PROCEED AS STATED ABOVE IN ROUTE 1.4 ION TURN LEFT INTO N3 TOWARDS EAST THEN JOIN OI	LD DUTCH RO	NO.258 TURN RIGHT INTO N2 FREEWAY DRIVE ALONG AND AT E.B. DAD BECOMING ALICE STREET THEN RIGHT INTO MARKET ROAD ED ALONG WILLIAMS ROAD AND TURN RIGHT INTO SMIT STREET
	PROCEED STRA	R'S CENTRE TAXI RANK EITHER RIGHT INTO UMGENI RO		GHT INTO LEOPOLD STREET AND JOIN CANONGATE ROAD THEN FORWARD ROUTE AS STATED ABOVE OR DRIVE ALONG UMGENI
12.5	FROM MANDINI	10047487 - MANDINI TAXI RANK TO MELMOTH TAXI RAN TAXI RANK USE THE OUTWARD ROUTES AS STATED IN RIGHT INTO VICTORIA STREET AND THEN TURN LEFT IN	I ROUTE 2 AE	OVE THEN ALONG R66/ R34 MELMOTH BECOMING PIET RETIEF H TAXI RANK.
		H TAXI RANK TURN RIGHT INTO VICTORIA STREET AND O THE STARTING POINT USING THE SAME FORWARD R		IET RETIEF STREET BECOMING R66 PROCEED ALONG
12.6	FROM MANDINI	ZULU HIGHWAY IN ULUNDI TURN RIGHT INTO PRINCES		OVE THEN ALONG R66/ R34 BECOMING R66 WHICH CHANGES TREET THEN LEFT INTO ULUNDI TAXI RANK.
			EET THEN LE	FT INTO KING DINIZULU HIGHWAY BECOMING R66 THEN DRIVE

		ransport epartment: ransport rovince of KwaZulu-Natal		GAZETTE LGKZNG16-2024-JUL REGION: ALL
12.7	2206WA22071T1004	7514 - MANDINI TO ESHOWE		
	FROM MANDINI TAX ALSO CHANGES INT PROCEED ALONG R	(I RANK TURN LEFT INTO ROAD NO. FO ROAD NO.P265, PROCEED ALON	P459 BECOMING WHITE STREET AT ISITI G AND TURN LEFT AND JOIN R102.TURN 8 BECOMING JOHN ROSS HIGHWAY THEI 2SHOWE TAXI RANK.	LEFT AND
		I RANK TURN RIGHT INTO ROAD NO	0.459 TURN LEFT INTO ROAD NO. 258 PR ONG AS STATED ABOVE TO THE FINAL D	
	AND PROCEED ALO	NG R66 THEN LEFT TURN INTO KAN	REE WAY THEN LEFT INTO R66 ESHOWI IGELA ROAD AND LEFT TURN IN TO MAN EN RIGHT INTO A ROAD WHICH LEADS T	IGOSUTHU
	BACKWARDS USING	G THE SAME FORWARD ROUTE OR	FROM JOHN ROSS HIGHWAY PROCEED I	IAY BECOMING ROAD NO.P323 AND THEN DRIVE INTO OSBORNE ROAD, THEN RIGHT INTO DRIVE BACKWARDS USING THE SAME FORWARD
12.8	FROM MANDINI TAX ALONG N2 FREE WA	AY. DRIVE ALONG N2 AND AFTER PANTO RIVERVIEW ROAD AND THEN R	S MENTIONED IN ROUTE 2 ABOVE THEN ASSING KWAMSANE TOWNSHIP TURN RI	ALONG ROAD NO. 258 TURN LEFT AND PROCEED GHT INTO ROAD NO. 2237 R618 PROCEED ALONG INTO INKOSI MTUBATUBA ROAD THEN PROCEED
	THE SAME FORWAR	RD ROUTE.		INYATHI ROAD AND THEN DRIVE BACKWARDS USING
12.9	FROM MANDINI TAX	I RANK DRIVE ALONG AS DETAILED	NS/ISITHEBE, SUNDUMBILI TO ISITHEBE IN ROUTE 2 ABOVE THEN AT ISITHEBE REETS SUCH AS YELLOW STREET , BRO	INDUSTRIAL AREA TURN LEFT INTO BLUE STREET THEN GO ALONG WN STREET, ORANGE STREET AND RED STREET.
	SAME FORWARD RO	OUTE.		STREETS BACK TO THE STARTING POINT USING THE
12.10	FROM MANDINI TAX ROAD TO EMPANGE	ENI TAXI RANK DROP OFF AND PICK	TURN RIGHT FROM MANDINI ROBOT, TU UP AT THE RANK, BACK TO MANDINI US	JRN LEFT INTO R102 (N2), TURN RIGHT USING TANNER SING THE SAME ROUTE
12.11	FROM MANDINI TAX STATED IN ROUTE 1	7527 - MANDINI TAXI RANK TO MKUZ KI RANK MAKE USE OF OUTWARDS I 14 ABOVE AND ARRIVE AT MKUZE T 10596 - MANDENI TO REDHILL	ROUTES AS DETAILED IN ROUTES 8 & 9 A	ABOVE, THEN ALONG R102 PROCEED ALONG AS
12.12	FROM MANDENI TAX ROAD, LEFT TO IMV NOTE: TO ALL ROAD	XI RANK LEFT TO P459, RIGHT TO N 'UBU ROAD, RIGHT TO ROAD 55, LEI	T TO NEMBE ROAD, INTO P459, RIGHT T	OAD, LEFT TO BAMBANANI ROAD, LEFT TO INSIMBA TO MANDENI TAXI RANK. S PICKING AND SETTING DOWN OF PASSENGERS
12.13	CLINIC .PASS NYON	XI RANK LEFT TO P 459, LEFT TO UN II UNTIL REACHING VUTHA AND RET OS THAT HAVE BEEN MENTIONED A	URN BACK WITH P459 TO MANDENI TAX	IAMED ROAD, TURN RIGHT TO P459 PASS ISITHEBE I RANK. S PICKING AND SETTING DOWN OF PASSENGERS
12.14	FROM MANDENI TAX UNNAMED ROAD LE	EFT TO P458 LEFT TO P569 AND RET OS THATHAVE BEEN MENTIONED A	URN TO MANDENI TAXI RANK ON THE SA	AD AND REACH INDIAN VILLAGE, RETURN TO AME ROUTE. PICKING AND SETTING DOWN OF PASSENGERS UNTIL
12.15	FROM MANDENI TAX RIVER AND RETURN NOTE: TO ALL ROAD	N TO UNNAMED STREET, TO YELLO	W STREET RIGHT TO GREEN STREET, RI	EET RIGHT TO UNNAMED ROAD PASS UMSUNDUZI IGHT TO P459 INTO MANDENI TAXI RANK. S PICKING AND SETTING DOWN OF PASSENGERS
12.16	LEFT TO P459 AND NOTE: TO ALL ROAD	XI RANK TURNS LEFT TO P 459, RIG THEN TURN RIGHT AND IMMEDIATE	LEFT TO MANDENI TAXI RANK.	IG KHENANA, AND RETURN ON THE UNNAMED ROAD, S PICKING AND SETTING DOWN OF PASSENGERS
12.17	FROM MANDENI TAX SALVESH ROAD, LE ROAD 61, LEFT TO F NOTE: TO ALL ROAD	FT TO UMVEMVE, RIGHT TO IMBILA PHUMULA ROAD AND RETURN ON T	ROAD , LEFT TO SIYAKHULA ROAD, RIGI HE SAME ROUTE TO MANDENI TAXI RAN	TREET, LEFT TO BAMBANANI STREET, RIGHT TO HT TO ROAD 67, RIGHT TO NDUMO ROAD, LEFT TO IK. S PICKING AND SETTING DOWN OF PASSENGERS
12.18		MANDINI TO MASOMONCO XI RANK LEFT TO P459, LEFT TO MA	SOMONCO ROAD, PASS ZITHULELE STO	DRE RIGHT TO P459 AND RIGHT TO MANDENI TAXI
	NOTE: TO ALL ROAD	DS THAT HAVE BEEN MENTIONED A ANDENI TAXI RANK.	BOVE ARE LOCAL OPERATION, THERE IS	S PICKING AND SETTING DOWN OF PASSENGERS



LGKZNG16-2024-JUL

REGION: ALL

12.19	196RCN8500T564 - MANDINI TO WHITE CITY FROM MANDENI TAXI RANK LEFT TO P459 LEFT TO LNKONJANE ROAD, RIGHT TO MAFUNDA ROAD, LEFT TO NEMBE ROAD, RIGHT TO PHUMULA ROAD, RIGHT TO MALANDELA ROAD INTO P459 AND TURN RIGHT TO MANDENI TAXI RANK. NOTE: TO ALL ROADS THAT HAVE BEEN MENTIONED ABOVE ARE LOCAL OPERATION, THERE IS PICKING AND SETTING DOWN OF PASSENGERS UNTIL REACHING MANDENITAXI RANK.
12.20	196RCN8500T572 - MANDINI TO CHAPPIES FROM MANDENI TAXI RANK LEFT TO P459, LEFT TO NKONJANE ROAD, RIGHT TO MAFUNDA ROAD, LEFT TO NEMBE ROAD, LEFT TO MASAKHANE ROAD LEFT TO ROAD 82, RIGHT TO, GCUMASHE ROAD, RIGHT TO INTSHE ROAD, RIGHT TO MABHENGWANE ROAD, LEFT TO MASAKHANE ROAD, LEFT TO ROAD 92, RIGHT TO EKUTHULENI ROAD. LEFT TO MASAKHANE ROAD, INTO P459 AND RIGHT TO MANDENI TAXI RANK NOTE: TO ALL ROADS THAT HAVEBEEN MENTIONED ABOVE ARE LOCAL OPERATION, THERE IS PICKING AND SETTING DOWN OF PASSENGERS UNTIL REACHING MANDENITAXI RANK.

and the second

		transport Department: Transport		GAZETTE LGKZNG16-2024-JUL
	Allowing State	Province of KwaZulu-Natal		REGION: ALL
1) 3)	Applicant: WM N ID NO. 94090752		2) 4)	Gazette Number: LGKZNG16-2024-JUL Applicant Address: A797 THOKOZA MANDENI 4490
5)	Existing Licence ID NO. NOT APF	Bit Holder: NOT APPLICABLE	6)	Existing Licence Holder Address: NOT APPLICABLE
7)	Type of applicat	ion: NEW OPERATING LICENCE	8)	Operating Licence Number: NOTAVAILABLE
9)	Vehicle Type: M		10)	1 X 15 (SEATED) + 0 (STANDING)
11)	Region: ILEMBE			
12.1	FROM MANDEN LEFT TO P459 A NOTE: TO ALL R	ND THEN TURN RIGHT AND IMMEDIATE LEFT TO N	/IANDENI TAXI RANI	L REACHING KHENANA, AND RETURN ON THE UNNAMED ROAD, K. I, THERE IS PICKING AND SETTING DOWN OF PASSENGERS
12.2	FROM MANDENI CLINIC .PASS N' NOTE: TO ALL R	ONI UNTIL REACHING VUTHA AND RETURN BACK	WITH P459 TO MAI	DN AN UNNAMED ROAD, TURN RIGHT TO P459 PASS ISITHEBE NDENI TAXI RANK. N, THERE IS PICKING AND SETTING DOWN OF PASSENGERS
12.3	FROM MANDEN UNNAMED ROAL NOTE: TO ALL R	D LEFT TO P458 LEFT TO P569 AND RETURN TO M	ANDENI TAXI RANK	NAMED ROAD AND REACH INDIAN VILLAGE, RETURN TO ON THE SAME ROUTE. , THERE IS PICKING AND SETTING DOWN OF PASSENGERS UNTIL
12.4	FROM MANDENI RIVER AND RET NOTE: TO ALL R	URN TO UNNAMED STREET, TO YELLOW STREET	RIGHT TO GREEN S	LOW STREET RIGHT TO UNNAMED ROAD PASS UMSUNDUZI STREET, RIGHT TO P459 INTO MANDENI TAXI RANK. I, THERE IS PICKING AND SETTING DOWN OF PASSENGERS
12.5	FROM MANDENI RANK. NOTE: TO ALL R			JLELE STORE RIGHT TO P459 AND RIGHT TO MANDENI TAXI N, THERE IS PICKING AND SETTING DOWN OF PASSENGERS
12.6	FROM MANDENI ROAD, RIGHT TO NOTE: TO ALL R	MALANDELA ROAD INTO P459 AND TURN RIGHT	TO MANDENI TAXI	FUNDA ROAD, LEFT TO NEMBE ROAD, RIGHT TO PHUMULA RANK. I, THERE IS PICKING AND SETTING DOWN OF PASSENGERS
12.7	FROM MANDENI ROAD LEFT TO I LEFT TO ROAD S NOTE: TO ALL R	ROAD R116, LEFT TO, GCUMASHE ROAD, RIGHT TO 2, RIGHT TO EKUTHULENI ROAD. LEFT TO MASAM	O INTSHE ROAD, RI KHANE ROAD, INTO	FUNDA ROAD, LEFT TO NEMBE ROAD, LEFT TO MASAKHANE GHT TO MABHENGWANE ROAD, LEFT TO MASAKHANE ROAD, P459 AND RIGHT TO MANDENI TAXI RANK , THERE IS PICKING AND SETTING DOWN OF PASSENGERS UNTIL
12.8	FROM MANDENI SALVESH ROAD ROAD 61, LEFT NOTE: TO ALL R	, LEFT TO UMVEMVE, RIGHT TO IMBILA ROAD , LE TO PHUMULA ROAD AND RETURN ON THE SAME F	FT TO SIYAKHULA F ROUTE TO MANDEN	AFUNDA STREET, LEFT TO BAMBANANI STREET, RIGHT TO GOAD, RIGHT TO ROAD 67, RIGHT TO NDUMO ROAD, LEFT TO II TAXI RANK. I, THERE IS PICKING AND SETTING DOWN OF PASSENGERS
12.9		0047523 - MANDINI TO STANGER		
	BLYTHEDALE BE			E 1 ABOVE THEN AT AN INTERSECTION OF R102 AND N JOINING BALCOMB STREET THEN LEFT INTO STANGER TAXI
12.10	FROM MANDINI	0047487 - MANDINI TAXI RANK TO MELMOTH TAXI TAXI RANK USE THE OUTWARD ROUTES AS STAT IGHT INTO VICTORIA STREET AND THEN TURN LE	ED IN ROUTE 2 ABC	OVE THEN ALONG R66/ R34 MELMOTH BECOMING PIET RETIEF I TAXI RANK.
	FROM MELMOTH BACKWARDS TO	H TAXI RANK TURN RIGHT INTO VICTORIA STREET THE STARTING POINT USING THE SAME FORWA	AND LEFT INTO PI RD ROUTE.	ET RETIEF STREET BECOMING R66 PROCEED ALONG
12.11	2206WA2202H11	0047518 - MANDINI TO EMPANGENI		
	NO.P459 BECOM BECOMES GRAM	IING WHITE STREET AT ISITHEBE AND PROCEED	ALONG AS DETAILE OURTH AVENUE CIF	O.258 TOWARDS R102 NORTHWARDS OR DRIVE ALONG ROAD 2D ABOVE IN ROUTE 2 TOWARDS R102,AT EMPANGENI R102 RCLE THEN LEFT AND DRIVE ALONG TANNER ROAD THEN RIGHT NTO A LONG DISTANCE TAXI RANK.
	REVERSE ROUT	E.		
		ENI TAXI RANK JOIN TANNER ROAD THEN TURN LI VARD ROUTE TO DRIVE BACK TO THE STARTING		O FOURTH AVENUE CIRCLE AND PROCEED ALONG R102, USE

A		transport Department:	GAZETTE
2		Transport	LGKZNG16-2024-JUL REGION: ALL
	SAME SAME	Province of KwaZulu-Natal	HEGION, ALL
12.12	FROM MANDIN TURN LEFT INT BLYTHEDALE B LEFT INTO M4, ROAD. PROCEE SMITH STREET	O ROAD NO.258 THEN PROCEED ONTO AN ON BEACH DRIVE ALONG R74 AND THEN JOIN INTO THEN PROCEED TOWARDS THE CITY CENTRE ED ALONG AND TURN RIGHT INTO LEOPOLD SI	XI RANK OAD FROM THE RANK THEN TURN RIGHT INTO ROAD NO.P459, DRIVE ALONG THEN RAMP TO R102, TURN LEFT SOUTHWARDS ALONG R102 AT STANGER TURN LEFT INTO N2 FREEWAY. PROCEED ALONG N2 FREEWAY AND TURN LEFT AT UMHLANGA INTO M41 ALONG M4 AND TURN RIGHT INTO M17W ARGYLE ROAD THEN LEFT INTO R102 UMGENI TREET THEN LEFT MARKET ROAD AND THEN JOIN WILLIAMS ROAD. TURN RIGHT INTO INTO ALICE STREET AND THEN LEFT INTO ALBERT STREET AND PARK ON THE RIGHT
	CLOETE JUNCT PROCEED ALO	I TAXI RANK PROCEED AS STATED ABOVE IN R FION TURN LEFT INTO N3 TOWARDS EAST THE	OUTE 1.ALONG ROAD NO.258 TURN RIGHT INTO N2 FREEWAY DRIVE ALONG AND AT E.B. N JOIN OLD DUTCH ROAD BECOMING ALICE STREET THEN RIGHT INTO MARKET ROAD TATION THEN PROCEED ALONG WILLIAMS ROAD AND TURN RIGHT INTO SMIT STREET N.
	PROCEED STR	R'S CENTRE TAXI RANK EITHER RIGHT INTO U	MGENI ROAD TURN RIGHT INTO LEOPOLD STREET AND JOIN CANONGATE ROAD THEN RDS USING THE SAME FORWARD ROUTE AS STATED ABOVE OR DRIVE ALONG UMGENI ABOVE.
12.13	FROM MANDIN ALONG N2 FRE THEN TURN LE	E WAY. DRIVE ALONG N2 AND AFTER PASSING	IA TAXI RANK TIONED IN ROUTE 2 ABOVE THEN ALONG ROAD NO. 258 TURN LEFT AND PROCEED I KWAMSANE TOWNSHIP TURN RIGHT INTO ROAD NO.P237/ R618 PROCEED ALONG ITO INYATHI ROAD RIGHT AGAIN INTO INKOSI MTUBATUBA ROAD THEN PROCEED
	RETURN ROUT FROM MTUBAT THE SAME FOR	UBA TAXI RANK DRIVE ALONG INKOSI MTUBAT	UBA ROAD THE TURN LEFT INTO INYATHI ROAD AND THEN DRIVE BACKWARDS USING
12.14	2206WA2206W9	900047517 - MANDINI TAXI RANK TO NONGOMA	
	BECOMING KIN	I TAXI RANK USE THE OUTWARDS ROUTES AS IG DINIZULU HIGHWAY IN ULUNDI WHICH CHAN OMA STILL ALONG THE SAME ROUTE TURN LE	IGES BACK TO R66 AFTER PASSING ULUNDI,
	REVERSE ROU	TE.	
	FROM NONGON	MA TAXI RANK TURN RIGHT INTO R66 THEN PR	OCEED STRAIGHT TO THE STARTING POINT USING THE SAME FORWARD ROUTE.
12.15	2206WA22071T	10047514 - MANDINI TO ESHOWE	
	ALSO CHANGE PROCEED ALO	I TAXI RANK TURN LEFT INTO ROAD NO.P459 B S INTO ROAD NO.P265, PROCEED ALONG AND NG R66, TURN LEFT INTO ROAD NO.P323 BECC D AND INTO A ROAD WHICH LEADS TO ESHOW	TURN LEFT AND JOIN R102.TURN LEFT AND MING JOHN ROSS HIGHWAY THEN RIGHT INTO
		ROUTE: I TAXI RANK TURN RIGHT INTO ROAD NO.459 T) TURN LEFT INTO R102 THEN DRIVE ALONG AS	
	AND PROCEED		
	BACKWARDS U	E TAXI RANK TURN LEFT INTO MAIN ROAD THE JSING THE SAME FORWARD ROUTE OR FROM .	N RIGHT INTO JOHN ROSS HIGHWAY BECOMING ROAD NO.P323 AND THEN DRIVE JOHN ROSS HIGHWAY PROCEED INTO OSBORNE ROAD, THEN RIGHT INTO ROAD THEN RIGHT INTO R66 AND DRIVE BACKWARDS USING THE SAME FORWARD
12.16	FROM MANDIN	10047527 - MANDINI TAXI RANK TO MKUZE TAX I TAXI RANK MAKE USE OF OUTWARDS ROUTE JTE 14 ABOVE AND ARRIVE AT MKUZE TAXI RA	S AS DETAILED IN ROUTES 8 & 9 ABOVE, THEN ALONG R102 PROCEED ALONG AS
12.17	FROM MANDIN		I RANK TATED IN ROUTE 2 ABOVE THEN ALONG R66/ R34 BECOMING R66 WHICH CHANGES PRINCESS MAGOGO STREET THEN LEFT INTO ULUNDI TAXI RANK.
	BACKWARDS A	TAXI RANK TURN RIGHT INTO PRINCESS MAGO LONG THE SAME FORWARD ROUTE.	DGO STREET THEN LEFT INTO KING DINIZULU HIGHWAY BECOMING R66 THEN DRIVE
12.18	FROM MANDIN ROAD TO EMPA	ANGENI TAXI RANK DROP OFF AND PICK UP AT	RIGHT FROM MANDINI ROBOT, TURN LEFT INTO R102 (N2), TURN RIGHT USING TANNER THE RANK, BACK TO MANDINI USING THE SAME ROUTE
12.19	FROM MANDIN GREEN STREE	I TAXI RANK DRIVE ALONG AS DETAILED IN RO T THEN DRIVE ALONG ALL THE MAIN STREETS	HEBE, SUNDUMBILI TO ISITHEBE INDUSTRIAL AREA UTE 2 ABOVE THEN AT ISITHEBE TURN LEFT INTO BLUE STREET THEN GO ALONG SUCH AS YELLOW STREET , BROWN STREET, ORANGE STREET AND RED STREET.
	RETURN ROUT FROM AGREED SAME FORWAR	UPON PICK-UP POINTS IN ISITHEBE INDUSTRI	AL AREA DRIVE ALONG ALL MAIN STREETS BACK TO THE STARTING POINT USING THE
12.20	KZNNRCBC601	NS110596 - MANDENI TO REDHILL	
	ROAD, LEFT TO NOTE: TO ALL F	MVUBU ROAD, RIGHT TO ROAD 55, LEFT TO I	NE ROAD, RIGHT TO MAFUNDA ROAD, LEFT TO BAMBANANI ROAD, LEFT TO INSIMBA VEMBE ROAD, INTO P459, RIGHT TO MANDENI TAXI RANK. ARE LOCAL OPERATION, THERE IS PICKING AND SETTING DOWN OF PASSENGERS



LGKZNG16-2024-JUL

REGION: ALL

5	transport		GAZETTE
2	Transport		LGKZNG16-2024-JUL
-	Province of KwaZulu-Natal		REGION: ALL
1)	Application Number: APP0179230	2)	Gazette Number: LGKZNG16-2024-JUL
3)	Applicant: NG MNGUNI ID NO. 6912230772089 Association: FOLWENI TAXI ASSOCIATION	4)	Applicant Address: 687 ROAD 6 MALUKAZI ISIPINGO 4133
5)	Existing Licence Holder: NOT APPLICABLE ID NO. NOT APPLICABLE	6)	Existing Licence Holder Address: NOT APPLICABLE
7)	Type of application: NEW OPERATING LICENCE	8)	Operating Licence Number: LGKZN1103000915
9)	Vehicle Type: MINIBUS	10)	1 X 14 (SEATED) + 0 (STANDING)
11)	Region: NINGIZMU 1		
12.1	2206PT2209WC00051018 - FOLWENI TO ISIPINGO FROM ISIPINGO RANK ON JADWAT STREET, RIGHT OLD MAIN ROAD PASSING MBHOKODWENI BRIDGE, DROPPING AND PICKING OF PAS POLICE STATION, NKONKA RESERVE, DODOZA RESERVE, FOLWEN FOLWENI TAXI RANK AND RETURN BACK ON THE SAME ROUTE.	SENGERS GOI	NG TO FOLWENI, PASSING EMATSHENI AMHLOPHE, NSIMBINI,
12.2	2206PT2202JB00051019 - 2. FOLWENI TO JACOBS.		
	FROM FOLWENI TAXI RANK ON NDABEZITHA ROAD, PROCEED ALO JEFFELS ROAD, INTO WILCOX ROAD, PASS TRADE CENTRE, TURN I INTERNATIONAL AIRPORT, LEFT INTO INKOSI ALBERT LUTHULI HIG ROAD, RIGHT LERWICK ROAD, LEFT CHAMBERLAIN ROAD, LEFT BL INTO TEAKWOOD ROAD, INTO JACOBS ROAD, TURN AROUND AT TH STREET, LEFT M4 / INKOSI ALBERT LUTHULI HIGHWAY, LEFT N2, RIG ISIPINGO TAXI RANK.	RIGHT TO PROS HWAY, TURN OF UFF ROAD, TUR IE M4 INTERCH	PECTON ROAD, TURN LEFT INTO N2, PASS DURBAN FF MEREWENT, RIGHT DURANTA ROAD, TURN LEFT LANSDOWNE N RIGHT BLAFOUR ROAD, PROCEED STRAIGHT THEN TURN LEFT NAGE, BACK ALONG BALFOUR ROAD, RIGHT INTO QUALITY
12.3	2206PT2206MF00051020 - 3. FOLWENI TO PROSPECTON.		
	FROM AN APPROVED TAXI RANK IN FOLWENI, PROCEED ALONG NE ROAD, TURN RIGHT JEFFELS ROAD, INTO JOYNER ROAD, PASS TO' ROAD, LEFT OLD MAIN ROAD, RIGHT JADWAT STREET, TO AN APPF	YOTA COMPANY	, TURN LEFT TO THE AVENUE EAST, TURN RIGHT PROSPECTON
12.4	2206PT2209WC00051021 - 4. FOLWENI TO WINKELSPRUIT.		
	FROM FOLWENI TAXI RANK, PROCEED ALONG NDABEZITHA ROAD, ROAD, TURN RIGHT INTO KINGSWAY, OVER MBHOKODWENI BRIDG AMANZIMTOTI, WARNER BEACH, DOONSIDE, TURN AROUND AT THI PROSPECTON ROAD, LEFT OLD MAIN ROAD, RIGHT JADWAT STREE	E, PASS ATHLO E WINKELSPRUI	NE PARK, KINGSWAY HOSPITAL, PROCEED ALONG R102, PASS
12.5	2206PT2209WC00051022 - 5. GOLOKODO RESERVE TO ISIPINGO		
	FROM ISIPINGO TAXI RANK ON JADWAT STREET, TURN RIGHT OLD M35, PASSING AMATSHE AMHLOPHE RESERVE, NKONKA RESERVE SCHOOL, TURN LEFT INTO ENHLE HIGH SCHOOL, TURN AROUND A	, NSIMBINI POLI	CE STATION, TURN LEFT GOLOKODO HIGHWAY, PASS GOLOKODO
12.6	2206PT21004R00051023 - FOLWENI TO DURBAN		
	STARTING POINT ON D994, PASSING DEPARTMENT OF AGRICULTU NATHANIEN HP SCHOOL, TURN RIGHT R603, LEFT M35, LEFT OLD M RIGHT R102/PROSPECTO ROAD, LEFT N2, LEFT INTO M4, LEFT MOC TO THE UNIVERSITY CAR PARK RANK.	IAIN ROAD, INTO) JEFFELS ROAD, INTO WILCOX ROAD, PASS TRADE CENTRE,
	RETURN TRIP.		
	FROM UNIVERSITY AVENUE, TURN RIGHT LANCERS ROAD, LEFT W PARK STREET, INTO M4 / INKOSI ALBERT LUTHULI HIGHWAY, LEFT LEFT WILCOX ROAD, INTO JEFFELS ROAD, RIGHT M35, PASSING M/ PASSENGERS, LEFT NDABEZITHA ROAD AND RANK AT FOLWENI TA	N2, PASS DURB ALUKAZI TOWNS	AN INTERNATIONAL AIRPORT, TURN RIGHT PROSPECTON ROAD,

		transport Department: Transport Province of KwaZulu-Natal		GAZETTE LGKZNG16-2024-JUL REGION: ALL	
1)	Application Nur	nber: APP0179123	2)	Gazette Number: LGKZNG16-2024-JUL	
3)	Applicant: PN S ID NO. 5402055 Association: KV		4)	Applicant Address: 90131 INKANGALA RESERVE ADAMS MISSION	
5)	Existing Licence ID NO. NOT APF	e Holder: NOT APPLICABLE PLICABLE	6)	4126 Existing Licence Holder Address: NOT APPLICABLE	
7)	Type of applicat	ion: NEW OPERATING LICENCE	8)	Operating Licence Number: LGKZN1103000120	
9) 11)	Vehicle Type: M Region: NINGIZ		10)	1 X 15 (SEATED) + 0 (STANDING)	
12.1	1 2206QO2209WC00050300 - KWAMAKHUTHA TO ISIPINGO FROM KWAMAKHUTHA TAXI RANK MTHAMBO ROAD PASSING KWAMAKHUTHA WASTE WATER TURN RIGHT TO SECTION 9,10,11 TURN LEFT TO KWAMAKHUTHA COMPREHENSIVE HIGH SCHOOL PASSING SIFISO SUPERMARKET TO KWAMAKHUTHA COMPREHENSIVE HIGH SCHOOL PASSING KWAMAKHUTHA SPORTS GROUND PROCEED TO SECTION 19,02,12,23 PASSING GOSPEL CHURCH TURN RIGHT USING SOMPUKANE ROAD TO TIOXIDE, EZIMBOKODWENI PASSING KUSAKUSA PRIMARY SCHOOL, ZUZUMQHUELE HIGH SCHOOL, PASSING EKUHLENGI HOSPITAL, ORIENT PRIMARY SCHOOL LEFT INTO OLD MAIN ROAD, LEFT INTO PARDY ROAD AND PROCEED TO THE TAXI RANK IN PARDY ROAD, ISIPINGO, AND RETURN ALONG THE SAME ROUTE IN REVERSE.				
12.2	2206QO2209WC00050301 - MAKHUTHA TO ISIPINGO FROM WADE ROAD EZIMANGWENI TURN RIGHT TO ADAMS ROAD STRAIGHT TO WOODHOUSE SUPERMARKET THEN TURN RIGHT M35, PASSING KWAMAKHUTHA CEMETERY, KWAMBONWA, TIOXIDE, EKHLENGENI HOSPITAL, ORIENT PRIMARY SCHOOL IN LOTUS PARK STRAIGHT TO ISIPINGO PARDY ROAD TAXI RANK DIRECT AND RETURN.				
12.3	FROM KWAMAK	TO MOSS KOLNICK ROAD TURN LEFT TO LAVENDER GAT		D MAIN ROAD (M35), TURN TO AMANZIMTOTI ROAD TURN LEFT TO D INDUSTRIAL PARK AUNDE FACTORY AND RETURN ALONG THE	

		transport Department: Transport Province of KwaZulu-Natal		GAZETTE LGKZNG16-2024-JUL REGION: ALL	
1)	Application Nun	nber: APP0178722	2)	Gazette Number: LGKZNG16-2024-JUL	
3)	Applicant: V PIL ID NO. 74090952 Association: ISI		4)	Applicant Address: 17 SAUNDERS AVENUE ISIPINGO HILLS DURBAN 4091	
5)	Existing Licence ID NO. NOT APP	e Holder: NOT APPLICABLE LICABLE	6)	Existing Licence Holder Address: NOT APPLICABLE	
7)	Type of applicat	ion: NEW OPERATING LICENCE	8)	Operating Licence Number: LGKZN1103000987	
9)	Vehicle Type: M	INIBUS	10)	1 X 13 (SEATED) + 0 (STANDING)	
11)	Region: NINGIZI	MU 1			
12.1	2206LS2206LS00053499 - ISIPINGO TO MOBENI ISIPINGO TO MOBENI RANK 32 FROM APPROVED MUNICIPALI RANK A IN ISIPINGO NORTH ONTO OLD MAIN ROAD ISIPINGO, RIGHT ONTO OLD SOUTH COAST ROAD, RIGHT ONTO SOUTH COAST ROAD DIRECT TO APPROVED MUNICIPAL RANK 732? IN MOBENI DROPPING AND PICKING PASSENGERS AND RETURN. ALTERNATIVE ROUTE: 1.2. FROM APPROVED MUNICIPAL RANK 74? IN ISIPINGO NORTH ONTO OLD MAIN ROAD ISIPINGO RIGHT ONTO POROSPECTON ROAD, LEFT ONTO SOUTH COAST ROAD, DIRECT TO APPROVED MUNICIPAL RANK 732? IN MOBENI DROPPING AND PICKING PASSENGERS AND RETURN.				
12.2	FROM APPROVE COAST ROAD, L			SIPINGO, RIGHT ONTO PROSPECTON ROAD, LEFT ONTO SOUTH TO CROWE ROAD TO CLAIRWOOD HOSPITAL DROPPING AND	

		transport Department: Transport Province of KwaZulu-Natal		GAZETTE LGKZNG16-2024-JUL REGION: ALL	
1)	Application Nun	ber: APP0178727	2)	Gazette Number: LGKZNG16-2024-JUL	
3)	Applicant: V PIL ID NO. 74090952 Association: ISI		4)	Applicant Address: 17 SAUNDERS AVENUE ISIPINGO HILLS DURBAN 4133	
5)	Existing Licence ID NO. NOT APF	e Holder: NOT APPLICABLE 'LICABLE	6)	Existing Licence Holder Address: NOT APPLICABLE	
7)	Type of applicat	ion: NEW OPERATING LICENCE	8)	Operating Licence Number: LGKZN1103000412	
9)	Vehicle Type: M	INIBUS	10)	1 X 15 (SEATED) + 0 (STANDING)	
11)	Region: NINGIZ	MU 1			
12.1	2206LS2206LS00053499 - ISIPINGO TO MOBENI ISIPINGO TO MOBENI RANK 32 FROM APPROVED MUNICIPALI RANK A IN ISIPINGO NORTH ONTO OLD MAIN ROAD ISIPINGO, RIGHT ONTO OLD SOUTH COAST ROAD, RIGHT ONTO SOUTH COAST ROAD DIRECT TO APPROVED MUNICIPAL RANK 732? IN MOBENI DROPPING AND PICKING PASSENGERS AND RETURN. ALTERNATIVE ROUTE:1.2. FROM APPROVED MUNICIPAL RANK 7A? IN ISIPINGO NORTH ONTO OLD MAIN ROAD ISIPINGO RIGHT ONTO POROSPECTON ROAD, LEFT ONTO SOUTH COAST ROAD, DIRECT TO APPROVED MUNICIPAL RANK 732? IN MOBENI DROPPING AND PICKING PASSENGERS AND RETURN.				
12.2	FROM APPROVE COAST ROAD, L			SIPINGO, RIGHT ONTO PROSPECTON ROAD, LEFT ONTO SOUTH TO CROWE ROAD TO CLAIRWOOD HOSPITAL DROPPING AND	

×.	24			
ð		transport Department:		
4		Transport Province of KwaZulu-Natal		REGION: ALL
1)	Application Nur	nber: APP0179290	2)	Gazette Number: LGKZNG16-2024-JUL
3)	ID NO. 2009/049	HUDLENI TRADING CC 1691/23 MLAZI NORTH TAXI OWNERS ASSOCIATION	4)	Applicant Address: 2 BARBET ROAD YELLOWOOD PARK 4004
5)	Existing Licenc ID NO. NOT APP	e Holder: NOT APPLICABLE PLICABLE	6)	Existing Licence Holder Address: NOT APPLICABLE
7)	Type of applica	tion: NEW OPERATING LICENCE	8)	Operating Licence Number: LGKZN1203000921
9) 11)	Vehicle Type: M Region: NINGIZ		10)	1 X 15 (SEATED) + 0 (STANDING)
12.1	FROM APPROVI MDAKANE ROAL LEFT TO APPRO	D BECOMING ROAD R1902, PICK AND 'DROP, TURN LEF	T INTO PRINO URCH LANE, 1	ROAD, TURN LEFT INTO KING DINGANE LEFT INTO SIBUSISO DE MCWAYIZENI AND TURN LEFT INTO ISIPINGO OLD MAIN ROAD URN RIGHT INTO NWABI ROAD BACK TO ISIPINGO OLD MAIN 5.
12.2	SUCH PURPOSI ASSOCIATION S IS NOT PERMIT HAVING ENTER THE PICKING UI THE BOARD.5. A OCCUPY THE R	532. NO PICK UP OF PASSENGERS WILL BE EFFECTED SAVE PASSENGERS WHO ARE BEING CONVEYED DIRE TED WITHOUT THE WRITTEN PERMISSION OF THE LAN ED INTO AN AGREEMENT WITH OTHER OPERATORS O P OR SETTING DOWN OF PASSENGERS ON SUCH ROU AT RANKS, WHETHER ON STREET OR OFF STREET, ON	IN AREAS WI CTLY TO THE DLORD, A CC N A COMMON TE IS NOT PE LY THE TAXIS IO PICKING U	DROPPED OFF IN AREAS DESIGNATED BY THE MUNICIPALITY FOR IICH DO NOT FALL UNDER THE JURISDICTION OF THE STARTING POINT3, ENTRY OR RANKING ON PRIVATE PROPERTY PY OF WHICH MUST BE SUPPLIED TO THE BOARD.4. WITHOUT ROUTE AS CONTEMPLATED SECTION 88(2)(B) OF ACT 22 OF 2000, RMITTED. A COPY OF SUCH AGREEMENT MUST BE SUPPLIED TO THAT CAN BE ACCOMMODATED IN THE DEMARCATED AREA MAY P OR SETTING DOWN DOWN OF PASSENGERS PERMITTED ON
12.3	FROM APPROVI KING DINGANE, MSHIYENI MEM WARWICK AVEN STREET, RIGHT	LEFT INTO SIBUSISO MDAKANE ROAD R1902 PICK N' I ORIAL HOSPITAL, BACK TO MANGOSUTHU HIGHWAY, L NUE, TURN RIGHT TO WEST STREET DROP PASSENGE	DROP LEFT IN EFT INTO R10 RS ALONG W	OAD LEFT INTO KING DINGANE BORABORA TURN AROUND TO ITO MANGOSUTHU HIGH WAY PICK 'N DROP LEFT INTO PRINCE 22, RIGHT INTO MA, LEFT INTO MOORE ROAD RIGHT INTO EST STREET RIGHT INTO POINT ROAD RIGHT INTO FISHER IELD STREET, LEFT INTO QUEEN STREET TAXI RANK AND
	OR FROM QUEEN S THE ENGLISH M	STREET, RIGHT INTO RUSSELL STREET, LEFT INTO LEC JARKET, AND PROCEED TO THE TAXI RANK.	POLD STREE	T, LEFT INTO MARKET ROAD, INTO THE SERVICE ROAD BEHIND
	RETURN	STREET TAXI RANK, RIGHT INTO RUSSELL STREET, LEF		OLD STREET, LEFT INTO MARKET ROAD, INTO WILLIAMS ROAD,
	LEFT INTO MOC	RE ROAD, INTO INKOSI ALBERT LUTHULI FREEWAY (№ K AVENUE TAXI RANK, LEFT INTO WEST STREET, RIGH	4), AND PROO T INTO WILLI	EED TO UMLAZI ALONG THE FORWARD ROUTE IN REVERSE.
		DURNEY AND NO DROPPING OFF ON THE OUTWARD JO		IN REVENSE IND. NO FICKING OF OF FASSENGERS IN THE COD ON
12.4	FROM APPROVI INTO SIBUSISO SARNIA ROAD F STOP IN DALTO RETURN.	MDAKANE ROAD BECOMING ROAD R1902, PICK 'N DRC 'ASS ROSSBURGH, RIGHT TURN UMBILO ROAD RIGHT N ROAD.	DP, JOINING S TURN GALE S	LEFT INTO KING DINGANE, BORABORA TURN TO KING DINGANE OUTH COAST ROAD, EDWIN SWALES VC DRIVE, M7 RIGHT INTO TREET TURN RIGHT INTO DALTON ROAD TO APPROVED TAXI
	RIGHT INTO SO), RIGHT INT	O SARNIA, UMBILO ROAD, INTO EDWIN SWALES VC DRIVE (M7), D ROAD 1902 INTO SIBUSISO MDAKANE AND PROCEED AS PER SIDE.
12.5	FROM APPROVI BACK INTO KING TURN LEFT INT	G DINGANE LEFT INTO SIBUSISO MDAKANE ROAD BEC	BONE ROAD OMING ROAD ROAD, TURN	TURN LEFT KING DINGANE, BORABORA ROAD TURN AROUND R1902 PICK 'N DROP, TURN LEFT INTO PRINCE MCWAHYENZI AND RIGHT INTO R102 TURN LEFT INTO PROSPECTION INDUSTRIAL
12.6	2202IR2395FB00	0048882 - UMLAZI - SWANFIELD ROAD (ASHLEY).		
	DINGANE LEFT MSHIYENI MEM TURN LEFT INT	SIBUSISO MDAKANE ROAD BECOMING ROAD R1902 PI ORIAL HOSPITAL TURN LEFT TO R102 UMBILO ROAD, E 0 M13 AND TURN LEFT INTO RICHMOND ROAD, TURN F 7A ROAD TO APPROVED TAXI STOP IN SWANFIELD RO	CK 'N DROP T BEREA ROAD RIGHT INTO A	LEFT KING DINGANE BORABORA TURN AROUND BACK TO KING URN LEFT MANGOSUTHU HIGHWAY PICK 'N DROP PRINCE AND PROCEED INTO AND ALONG THE WESTERN FREEWAY (N3) LEXANDRA ROAD, CLARK ROAD RIGHT INTO MOSS ROAD RIGHT D, AND RETURN ALONG THE SAME ROUTE TO UMLAZI NORTH TAXI

		transport Department: Transport Province of KwaZulu-Natal		GAZETTE LGKZNG16-2024-JUL REGION: ALL
1)	Application Nun	nber: APP0179381	2)	Gazette Number: LGKZNG16-2024-JUL
3)	Applicant: SE S ID NO. 87042758 Association: MN		4)	Applicant Address: 40620 MPUSHENI RESERVE ISIPINGO 4133
5)	Existing Licence ID NO. 84092054	e Holder: JS MTHEMBU 451086	6)	Existing Licence Holder Address: B 1122 FOLWENI T/SHIP UMBUMBULU
				4105
7)	Type of applicat	tion: NORMAL TRANSFER	8)	Operating Licence Number: LGKZN1203001786
9)	Vehicle Type: M	INIBUS	10)	1 X 15 (SEATED) + 0 (STANDING)
11)	Region: NINGIZI	MU 2		
12.1	FROM KWA MWY LEFT. TURN LEF PASS MASITHOI UMDLEBE JOINS RIGHT INTO RO. ON THE RIGHT. ON THE RIGHT. UNTO ROAD 1722 DURBAN. PASS KWA MDLADLA GARAGE ON THI RIGHT TO OLD M ON THE RIGH. T CENTER, TURN	T TO MANGO CLOSE. PASS SOLO WEST TO THE RIGHT. P. LE CLOSE ON THE RIGHT, PASS 2ND BANANA ROAD ON TH S WITH BANANA ROAD, DRIVE BACK ON UMDLEBE ROAD T AD 1703, PASS THE STATION LOADING ALL STOPS, PASS P PASS ROAD 1715 ON THE LEFT, PASS ROAD 1741 ON THE ASS ROAD 1715 ON THE LEFT. PASS ROAD 1743 ON THE RI O, PASS ROAD 1702, PASS ROAD 1708 ON THE LEFT, PASS MANGOSUTHU TECHNIKON ON THE RIGHT, PASS 1ST ANI TURN RIGHT INTO PRINCE MCWAYIZENI DRIVE TO ISIPING E LEFT. TAKE LAST LOADING POINT AT MALANDENI TURN MAIN ROAD, PASS PILGRIM RAILWAY STATION (MAY OFFLC URN RIGHT INTO ALEXANDER AVENUE NEXT TO PICK N W LEFT AFTER REDBRO CENTER. ENTER THE RANK NEXT TO	ASS FERM E RIGHT O THE ST OAD 1720 RIGHT (O GHT (GA ROAD 17 0 2ND RO O 2ND RO O NEXT T ?OFF AFT DAD), PAS IN AND O	NG, LEFT INTO ROAD TOWARDS Q SECTION PASS 1722 ON THE I CRESCENT ON THE LEFT, PASS BANANA ROAD ON THE RIGHT, WHERE IT JOINS UMDLEBE ROAD AGAIN, TURN RIGHT WHERE ATION (KWA MNYANDU), TURN RIGHT TO MANGO CLOSE, TURN O ON THE LEFT. PASS ROAD 1729 ON THE RIGHT. PASS ROAD 1731 FFICE STOP) PASS ROAD 1745 ON THE RIGHT. PASS ROAD 1711 SA STOP) LOADING PASS ROAD 1706 ON THE LEFT, TURN LEFT 04 ON THE LEFT. RIGHT INTO MANGOSUTHU HIGHWAY TOWARDS BOTS AND LOADING ZONE AT LEFT, AFTER THIRD ROBOTS AT 0 UMLAZI COURT, PASS SAPS ON THE LEFT, TURN SERO TER PASSING JEENA SHOPPING CENTRE ON THE RIGHT, TURN IS ROBOTS ACROSS PROSPECTON ROAD, PASS METRO POLICE FFLOAD, TURN RIGHT TO THOMAS AVENUE BEFORE REDBRO IICITY POLE GPK CO4.
12.2	2209WC2209WC	00052220 - ISIPINGO TO KWA MNYANDU		
	2209WC2209WC00052220 - ISIPINGO TO KWA MNYANDU RETURN ROUTE LEFT INTO THOMAS AVENUE TOWARDS INWADI ROAD. TURN RIGHT ON INWADI ROAD. TURN LEFT INTO OLD MAIN ROAD. PASS METRO POLICE ON THE LEFT. CROSS THE ROBOTS STRAIGHT LEAVING PROSPECTON ROAD ON THE RIGHT. TURN LEFT INTO PRINCE MCWAYIZENI DRIVE AT THE END OF OLD MAIN ROAD OPPOSITE GLEBE STADIUM. PASS JEENA SHOPPING CENTER ON THE LEFT ACROSS ROBOTS. START OFFLOADING AT MALANDENI TURN OFF PASS ENGEN GARAGE PROCEDING TOWARDS SAPS PASS UMLAZI TECHNICAL ON THE LEFT. PASS UMLAZI COURT ON THE RIGHT OFFLOADING AT ALL THESE POINTS. LEFT TO. MANGOSUTHU HIGHWAY, TURN LEFT TO COM. TECH ON THE LEFT. PASS MANGOSUTHU TECHNIKON ON THE LEFT AND TURN LEFT INTO ROAD 1702, PASS TOW LEFT GATES ON THE MANGOSUTH UECHNIKON AND TURN RIGHT TO THE ROAD 1703, PASS GASA RANK OFFICE AND LONDOLO. STOPS, OFFLOADING. OFFLOAD AT KWA MNYANDU STATION. PROCEED ON ROAD AND TURN LEFT TO MANGO CLOSE. TURN LEFT TO UMDLEBE (OFFLOADING) TILL IT JOINS BANANA ROAD AFTER OFFLOADING COME BACK TO RANK AT KWA MNYANDU STATION.			

2		transport Department: Transport		GAZETTE LGKZNG16-2024-JUL
	Stationer Station	Province of KwaZulu-N	atal	REGION: ALL
)	Application Nur	nber: APP0179383	2)	Gazette Number: LGKZNG16-2024-JUL
)	Applicant: SR N ID NO. 86081355 Association: BE		4)	Applicant Address: P.O BOX 947 MOOI RIVER 3300
)	Existing Licenc ID NO. 64053154	e Holder: NB NGWENYA 430087	6)	Existing Licence Holder Address: P.O BOX 947 MOOI RIVER 3300
)		tion: DECEASED TRANSFER	8)	Operating Licence Number: LGKZN1303000868
) 1)	Vehicle Type: M Region: DURBA		10)	1 X 15 (SEATED) + 0 (STANDING)
2.1	21004R320AEU1 FROM APPROVI SMITH STREET, FRERE, QUMBU	0053299 - DURBAN TO EAST LONE ED TAXI RANK IN BROOK STREET, LEFT INTO M4 / SOUTHERN FREE	LEFT INTO THEATRE LANE, RIGHT WAY, LEFT INTO N2, JOIN R56, TUI DUTYWA, BUTTERWORTH, EAST L	" INTO WEST STREET, RIGHT INTO BROAD STREET, RIGHT INTO RN RIGHT TO WIMPY AND JOIN N2, PASSING MT. AYLIFF, MT. ONDON.
	N2 TOWARDS W DIRECT AND RE	VIMPY, JOIN R56 AND INTO N2 JOIN TURN		H, IDUTYWA INTO MTATA, INTO MT. FRERE, INTO AYLIFF AND JOI ND PROCEED TO APPROVED TAXI RANK IN THEATRE LANE,
2.2	INBOUND: FROM APPROVI			ST STREET, RIGHT INTO BROAD STREET, RIGHT INTO SMITH TO HOPE STREET, TURN RIGHT INTO DOWER STREET, KOKSTAE
	NO PICKING OF OUTBOUND:	PASSENGERS ALONG THE WAY		
	FROM APPROV		DOWER STREET, INTO HOPE STRE HEATRE LANE), DIRECT AND RETU	EET (R56), JOIN N2, INTO SOUTHERN FREEWAY (M4) AND PROCE RN.
2.3	INBOUND: FROM APPROVI VICTORIA EMBA MATATIELE TAX	NKMENT, LEFT M4, LEFT INTO N2	LEFT INTO THEATRE LANE, RIGHT	INTO WEST STREET, RIGHT INTO BROAD STREET, RIGHT INTO MPY, PROCEED TO KOKSTAD (HOPE STREET), LEFT INTO
	OUTBOUND: FROM APPROVI	ED TAXI RANK IN MATATIELE, PRO	CEED TO KOKSTAD (HOPE STREE PROVED TAXI RANK AT THEATRE	T), PROCEED TOWARDS WIMPY, JOIN R56 AND INTO N2 JOINING
2.4		0053291 - DURBAN TO MOUNT FRE		LANE, BILLET AND HE FORM.
				ST STREET, RIGHT INTO BROAD STREET, RIGHT INTO SMITH HT TO WIMPY AND JOIN N2, PROCEED TO MOUNT FRERE.
			JOIN N2 TOWARDS WIMPY, JOIN R TREET (THEATRE LANE), DIRECT A	56 AND INTO N2, JOINING SOUTHERN FREEWAY (M4) AND AND RETURN.
		0053296 - DURBAN TO BUTTERWO)RTH	
2.5	STREET, LEFT I			ST STREET, RIGHT INTO BROAD STREET, RIGHT INTO SMITH
2.5		NTO M4 / SOUTHERN FREEWAY, L DN INTO MTATA, IDUTYWA, BUTTE	RWORTH.	HT TO WIMPY, JOIN N2, PASSING MT. AYLIFF, MR. FRERE, QUMBI
2.5	NO PICKING OF	NTO M4 / SOUTHERN FREEWAY, L DN INTO MTATA, IDUTYWA, BUTTE PASSENGERS ALONG THE WAY	RWORTH.	HT TO WIMPY, JOIN N2, PASSING MT. AYLIFF, MR. FRERE, QUMBI
	OUTBOUND: FROM APPROVI N2 JOINING SOU	DN INTO MTATA, IDUTYWA, BUTTE PASSENGERS ALONG THE WAY ED TAXI RANK IN BUTTERWORTH, JTHERN FREEWAY (M4) AND PRO	RWORTH. INTO INDUTYWA, INTO MT. FRERE CEED TO APPROVED TAXI RANK II	HT TO WIMPY, JOIN N2, PASSING MT. AYLIFF, MR. FRERE, QUMBI ;, INTO MT. AYLIFF, JOIN N2, TOWARDS WIMPY, JOIN R56 AND INT ; BROOK STREET (THEATRE LANE), DIRECT AND RETURN.
	OUTBOUND: FROM APPROVI N2 JOINING SOL 2206LS2206LS0	DN INTO MTATA, IDUTYWA, BUTTE PASSENGERS ALONG THE WAY ED TAXI RANK IN BUTTERWORTH,	RWORTH. INTO INDUTYWA, INTO MT. FRERE CEED TO APPROVED TAXI RANK II	, INTO MT. AYLIFF, JOIN N2, TOWARDS WIMPY, JOIN R56 AND INT
	OUTBOUND: FROM APPROVI N2 JOINING SOI 2206LS2206LS00 INBOUND: FROM APPROVI SMITH STREET,	DN INTO MTATA, IDUTYWA, BUTTE PASSENGERS ALONG THE WAY ED TAXI RANK IN BUTTERWORTH, JTHERN FREEWAY (M4) AND PRO 0053297 - DURBAN TO KING WILLI/ ED TAXI RANK IN BROOK STREET, LEFT INTO M4 / SOUTHERN FREE	RWORTH. INTO INDUTYWA, INTO MT. FRERE CEED TO APPROVED TAXI RANK IN AMSTOWN LEFT INTO THEATRE LANE, RIGHT	;, INTO MT. AYLIFF, JOIN N2, TOWARDS WIMPY, JOIN R56 AND IN I BROOK STREET (THEATRE LANE), DIRECT AND RETURN. I INTO WEST STREET, RIGHT INTO BROAD STREET, RIGHT INTO TO WIMPY, INTO N2, PROCEED TO MT. AYLIFF, MT. FRERE, QUMI
2.5	OUTBOUND: FROM APPROVI N2 JOINING SOU 2206LS2206LS00 INBOUND: FROM APPROVI SMITH STREET, TSOLO JUNCTIO	DN INTO MTATA, IDUTYWA, BUTTE PASSENGERS ALONG THE WAY ED TAXI RANK IN BUTTERWORTH, JTHERN FREEWAY (M4) AND PRO 0053297 - DURBAN TO KING WILLI/ ED TAXI RANK IN BROOK STREET, LEFT INTO M4 / SOUTHERN FREE	RWORTH. INTO INDUTYWA, INTO MT. FRERE CEED TO APPROVED TAXI RANK IN AMSTOWN LEFT INTO THEATRE LANE, RIGHT WAY, LEFT INTO N2, TURN RIGHT	;, INTO MT. AYLIFF, JOIN N2, TOWARDS WIMPY, JOIN R56 AND IN I BROOK STREET (THEATRE LANE), DIRECT AND RETURN. I INTO WEST STREET, RIGHT INTO BROAD STREET, RIGHT INTO TO WIMPY, INTO N2, PROCEED TO MT. AYLIFF, MT. FRERE, QUMI

		transport Department: Transport Province of KwaZulu-Nata	I	GAZETTE LGKZNG16-2024-JUL REGION: ALL
12.7	2206LS32030P10	0053305 - DURBAN TO QUMBU		
			ROAD STREET, SMITH STREET, TURN RIGHT JOI LEFT MOUNT AYLIFF, MOUNT FRERE AND ENTE	
12.8	2206LS3202US1	0053283 - DURBAN TO UMTATA		
	INBOUND: FROM APPROVED TAXI RANK IN BROOK STREET (THEATRE LANE), RIGHT INTO WEST STREET, RIGHT INTO BROAD STREET, RIGHT INTO SMITH STREET, LEFT INTO M4, JOINING SOUTHERN FREEWAY, LEFT INTO N2, JOIN R56, TURN RIGHT TO WIMPY AND JOIN N2, PASSING MOUNT AYLIFF, MOUNT FRERE, QUMBU, TSOLO JUNCTION INTO BRIDGE ROAD UMTATA.			
	NO PICKING OF	PASSENGERS ALONG THE WAY		
			O PORT SHEPSTONE AND JOIN N2 INTO DURBA ET (THEATRE LANE), DIRECT AND RETURN.	N JOINING SOUTHERN FREEWAY (M4) AND
12.9	2206LS2206LS00	0053294 - DURBAN TO MOUNT FLETCH	IER.	
	INBOUND: FROM APPROVED TAXI RANK IN BROOK STREET (THEATRE LANE), RIGHT INTO WEST STREET, LEFT INTO RUSSELL STREET, LEFT JOIN N3 (PIETERMARITZBURG FREEWAY), JOIN R56, RICHMOND PASS IXOPO, UMZIMKULU, RIGHT TO WIMPY INTO KOKSTAD, CEDARVILLE MATATIELE INTO FLETCHER			
	NO PICKING UP OF PASSENGERS ALONG THE WAY			
			FLETCHER, INTO MATATIELE, INTO CEDARVILLE REET AND PROCEED TOWARDS APPROVED TA	
12.10	2206LS2206LS00	0053313 - DURBAN TO TSOLO.		
			NOAD STREET, SMITH STREET TURN RIGHT, JO LEFT PASS MOUNT ALYIFF, MOUNT FRERE, QU	

2	Department: Transport Province of KwaZulu-Natal		LGKZNG16-2024-JUL REGION: ALL
)	Application Number: APP0178851	2)	Gazette Number: LGKZNG16-2024-JUL
)	Applicant: D PATHER ID NO. 6107295191081 Association: SOUTH & NORTH BEACH ADDINGTON TAXI ASSOCIATION	4)	Applicant Address: 24 GLENEAGLES DRIVE DURBAN NORTH 4051
)	Existing Licence Holder: NOT APPLICABLE ID NO. NOT APPLICABLE	6)	Existing Licence Holder Address: NOT APPLICABLE
)	Type of application: NEW OPERATING LICENCE	8)	Operating Licence Number: LGKZN1303000523
)	Vehicle Type: MINIBUS TAXI	10)	1 X 9-16 (SEATED) + 0 (STANDING)
1)	Region: DURBAN CENTRAL		
2.1	21004R239JGS00142027 - ADDINGTON HOSPITAL (RANK 112) TO BERE FROM RANK (112A) ON ERSKINE TERRACE ADDINGTON HOSPITAL, LE STREET PICK UP OROP, LEFT INTO BOSCOMBE PLACE AND ONTO MO SIMELANE PICK UP AND DROP OFF, ONTO DAVID WEBSTER, INTO STE PICK UP AND DROP OFF, LEFT INTO KING DINIZULU ROAD PICK UP AND TRIP FROM BEREA ROAD TO RANK 112 A ADDINGTON HOSPITAL FROI PIXLEY KASEME STREET, RIGHT INTO MAHATMA GHANDI ROAD, LEFT AVENUE, LEFT INTO ERSKINE TERRACE INTO RANK 112A AT ADDINGTON	EFT INTO RUT NTY NAICKER EVE BIKO ROA ID DROP OFF M BEREA ROA INTO BELL S TON HOSPITA	R, PICK UP AND DROP ALONG THE WAY, RIGHT INTO STALWART AD, PICK UP AND DROP OFF. LEFT INTO BOTANIC GARDENS ROA OPPOSITE BEREA CENTRE ON KING DINIZULU ROAD. RETURN AD (KING DINIZULU ROAD) OPPOSITE BEREA CENTRE, ONTO STREET, LEFT INTO PRINCE STREET RIGHT INTO SOUTH BEACH AL. PICKING UP AND DROPPING OFF ALONG THE WAY.
2.2	2206LS2206LS00142039 - BLUE LAGOON 112C TO BEREA ROAD THROU	UGH ST ANDF	REWS.
	FROM RANK 112C ON SNELL PARADE, INTO SUNCOAST CASINO THE INTO ARGYLE, LEFT INTO PLAYFAIR ROAD, RIGHT INTO SANDOWN RC SOMTSEU ROAD, RIGHT INTO PLAYFAIR ROAD, RIGHT INTO SUNCOAST CASINGA ROA PLAYFAIR, RIGHT INTO DR. PRIXLEY KASEME ROAD, LEFT INTO MAHA INTO ST ANDREW?S STREET, STOP AT THE DESIGNATED STOP AREA RANK 112B. PICKING UP AND DROPPING OFF ALONG THE WAY ON DE	DAD, PICK UP J D, RIGHT INTO TMA GHANDI, , THEN LEFT I	AND DROP OFF, LEFT INTO SOL HARRIS CRESCENT, LEFT INTO TO BOSCOMBE, LEFT INTO GILLESPIE STREET, RIGHT INTO I, RIGHT INTO ANTON LEMBEDE, LEFT INTO BROAD STREET, RIGH INTO JOSEPH NDULI, LEFT INTO ANTO LEMBEDE STREET, ONTO
	RETURN: FROM RANK 112B IN BEREA ROAD (KING DINIZULU ROAD), P RIGHT INTO PARK STREET PICK UP AND DROP OFF, RIGHT INTO ALEX STOP FOR PICK UP?S AND DROP OFF?S, LEFT INTO JOSEPH NDULI S' WAY, LEFT INTO GILLESPIE STREET, RIGHT INTO BOSCOMBE PLACE, SOMTSEU ROAD, RIGHT INTO SOL HARRIS CRESCENT, RIGHT INTO S/ INTO SNELL PARADE, RIGHT INTO DESIGNATED STOP AT SUNCOAST (AND DROPPING OFF ALONG THE WAY.	(ANDER STRE TREET, RIGHT LEFT INTO K.E ANDOWN ROA	EET, LEFT INTO ST ANDREWS STREET, STOP AT THE DESIGNATE T INTO DR PIXLEY KASEME DROP OFF AND PICK UP ALONG THE E MASINGA ROAD, RIGHT INTO PLAYFAIR ROAD, LEFT INTO AD, LEFT INTO PLAYFAIR ROAD, RIGHT INTO ARGYLE ROAD, LEF
	ALTERNATIVE ROUTE FROM 112C BLUE LAGOON THROUGH PINE STREET TO BEREA ROAD CASINO THE DESIGNATED STOP, PICK UP AND DROP OFF, LEFT INTO SANDOWN ROAD, PICK UP AND DROP OFF, LEFT INTO SOL HARRIS CF MASINGA ROAD, RIGHT INTO BOSCOMBE, ONTO MONTY NAICKER STF RIGHT INTO JULIUS NYERERE AVENUE, ONTO CENTENARY ROAD, LEF KING DINIZULU, DROPPING OFF ALONG THE WAY.	SNELL PARAI RESCENT, LEF REET, RIGHT I	NDE, RIGHT INTO ARGYLE, LEFT INTO PLAYFAIR ROAD, RIGHT INT IFT INTO SOMTSEU ROAD, RIGHT INTO PLAYFAIR, LEFT INTO K.E INTO JOSEPH NDULI STREET, LEFT INTO DAVID WEBSTER STREI
	RETURN: FROM KING DINIZULU ROAD, OPPOSITE BEREA CENTRE ON PLACE, PICKING UP AND DROPPING OFF ALONG THE WAY. LEFT INTO ROAD.		
2.3	2206LS2206LS00142041 - RANK 112B BEREA ROAD TO 112A ADDINGTO	ON HOSPITAL	<u>L</u> .
	FROM RANK 112B IN BEREA ROAD (KING DINIZULU), PICK UP AND DR ALEXANDER STREET, LEFT INTO ST ANDREWS STREET, STOP AT THE STREET, RIGHT INTO DR. PIXLEY KASEME DROP OFF AND PICK UP AL LEFT INTO PRINCE STREET, RIGHT INTO SOUTH BEACH AVENUE, LEF AND DROP OFF ALONG THE WAY	DESIGNATED	D STOP FOR PICK UPS AND DROP OFFS, LEFT INTO JOSEPH NDU AY, RIGHT INTO MAHATMA GHANDI ROAD, THEN LEFT BELL STRE
	RETURN: FROM RANK 112A ON ERSKINE TERRACE ADDINGTON HOSP STREET PICK AND DROP, LEFT INTO DR. PIXLEY KASEME, LEFT INTO AVENUE, PICK UP AND DROP OFF, LEFT INTO M.L SULTAN, LEFT INTO LEFT INTO KING DINIZULU ROAD PICK UP AND DROP OFF OPPOSITE E	MAHATMA GH STEVE BIKO,	HANDI, RIGHT INTO ANTON LEMBEDE, RIGHT INTO JULIUS NYERE , LEFT INTO BOTANIC GARDENS ROAD PICK UP AND DROP OFF,
2.4	2206LS2206LS00142044 - RANK 112B BEREA ROAD TO RANK 112 BLUE FROM RANK 112B IN BEREA ROAD (KING DINIZULU ROAD), DICK UP AN ALEXANDER STREET, LEFT INTO ST ANDREWS STOP AT THE DESIGN. RIGHT INTO DR PIXLEY KASEME DROP OFF AND PICK UP ALONG THE K.E. MASINGA ROAD, RIGHT INTO PLAYFAIR ROAD, LEFT INTO SOMTSE LEFT INTO PLAYFAIR ROAD, RIGHT INTO ARGYLE ROAD, LEFT INTO SN RIGHT INTO SNELL PARADE, LEFT INTO RANK 112C.	ND DROP OFF ATED STOP FO WAY, LEFT IN EU ROAD, RIG	COR PICK UPS AND DROP OFFS, LEFT INTO JOSEPH NDULI STREE NTO GILLESPIE STREET, RIGHT INTO BOSCOMBE PLACE, LEFT IN ANT INTO SOL HARRIS CRESCENT, RIGHT INTO SANDOWN ROAD,
	RETURN FROM RANK 112C ON SNELL PARADE, INTO SUNCOAST CASINO THE D INTO ARGYLE, LEFT INTO PLAYFAIR ROAD, RIGHT INTO SANDOWN RC SOMTSEU ROAD, RIGHT INTO PLAYFAIR, LEFT INTO K.E MASINGA RO/ PLAYFAIR RIGHT INTO DR. PIXLEY KASEME ROAD, LEFT INTO MAHATM INTO ST ANDREWS STREET, STOP AT DESIGNATED STOP AREA, THE JULIUS NYERERE AVENUE, RIGHT INTO DR. PIXLEY KASEME STREET, JULIUS NYERERE AVENUE, RIGHT INTO DR. PIXLEY KASEME STREET.	DAD, PICK UP A AD, RIGHT INT MA GHANDI, R N LEFT INTO J	AND DROP OFF, LEFT INTO SOL HARRIS CRESCENT LEFT INTO TO BOSCOMBE, LEFT INTO GILLESPIE STREET, RIGHT INTO RIGHT INTO ANTON LEMBEDE, LEFT INTO BROAD STREET, RIGHT INT JOSEPH NDULI, LEFT INTO ANTON LEMBEDE STREET, RIGHT INT

2	De 📢 💦	ransport epartment: ansport		GAZETTE LGKZNG16-2024-JUL		
-		ovince of KwaZulu-Natal		REGION: ALL		
1)	Application Number	: APP0179054	2)	Gazette Number: LGKZNG16-2024-JUL		
3)	Applicant: SNS XUL		4)	Applicant Address: A2627		
		OWN ABC TRANS MINIBUS OWNERS ASS.		INANDA NEWTOWN 16 NKONYANE ROAD		
5)	Existing Licence Hol ID NO. NOT APPLICA	Ider: NOT APPLICABLE ABLE	6)	4309 Existing Licence Holder Address: NOT APPLICABLE		
7)	Type of application:	NEW OPERATING LICENCE	8)	Operating Licence Number: LGKZN1403001716		
9)	Vehicle Type: MINIB		10)	1 X 15 (SEATED) + 0 (STANDING)		
11)	Region: GREATER N	IORTH				
12.1	2206UG2206S9000492	225 - BESTER TO KWA-MASHU				
	FROM ANY OF THE A	BOVE ROUTES TO THE FOLLWING DESTINATIONS BE	STER'S T	AXI RANK.		
		ACCESS ROAD, RIGHT INTO THE ON-RAMP TO THE		ALONG KING BHEKUZULU ROAD, LEFT INTO ITHENDELE DRIVE, HT INTO BESTER'S TAXI RANK AND RETURN ALONG THE SAME		
	2.2. KWAMASHU CRC	DSS ROADS				
		TO MALANDELA ROAD, AND PROCEED TURNING RIGH		ALONG M25 ON-RAMP, INTO M25, LEFT INTO MALANDELA ROAD WAMASHU CROSSROADS TAXI RANK AND RETURN ALONG THE		
	2.3.KWAMASHU STAT	TION				
	FROM ANY OF THE IN	NNER CIRCLE ROUTES ABOVE INTO ITHENDELE ROAD	D INTO:			
		2.3.1NYALA ROAD, PROCEED ALONG NYALA ROAD, RIGHT INTO BHEJANE ROAD AND PROCEED TO KWAMASHU TAXI RANK AND RETURN ALONG THE SAME ROUTE IN REVERSE.				
	2.3.2. NYALA ROAD, LEFT INTO SIBISI ROAD, RIGHT INTO BHEJANE ROAD AND PROCEED TO KWAMASHU TAXI RANK AND RETURN ALONG THE SAM ROUTE IN REVERSE.					
12.2	21004R2206OA00049229 - DURBAN METRO TO INANDA					
	5.1.SOLDIER'S WAY T					
	ROAD; ONTO THE M2	SOLDIER'S WAY TAXI RANK, INTO FIELD STREET, INTO ALBERT STREET, INTO UMGENI ROAD, ACROSS CONNAUGHT BRIDGE, INTO NORTH COAST ROAD; ONTO THE M25, INTO NTUZUMA ACCESS ROAD OFF-RAMP, LEFT INTO NTUZUMA ACCESS ROAD AND PROCEED ALONG ANY OF THE INNER CIRCLE ROUTES IN REVERSE.				
	5.2. SOLDIER'S WAY	TAXI RANK				
	ONTO THE N2, ALON	FROM SOLDIERS WAY TAXI RANK, INTO FIELD STREET, LEFT INTO LEOPOLD STREET, INTO CANONGATE ROAD, INTO THE WESTERN FREEWAY (N3), ONTO THE N2, ALONG THE KWAMASHU HIGHWAY (M25), INTO NTUZUMA ACCESS ROAD OFF-RAMP, LEFT INTO NTUZUMA ACCESS ROAD AND PROCEED ALONG ANY OF THE INNER CIRCLE ROUTES IN REVERSE.				
	5.3. CENTENARY ROA	AD TAXI RANK				
	FROM CENTENARY ROAD TAXI RANK, INTO MARKET ROAD, LEFT INTO ALICE STREET, LEFT INTO ALBERT STREET, INTO UMGENI ROAD, INTO NOF COAST ROAD, INTO THE M25, INTO NTUZUMA ACCESS ROAD OFF-RAMP, LEFT INTO NTUZUMA ACCESS ROAD, AND PROCEED ALONG ANY OF THE INNER CIRCLE ROUTES IN REVERSE.					
	5.4. CENTENARY ROAD TAXI RANK					
	INTO THE N2, ALONG			T, INTO CANONGATE ROAD, INTO THE WESTERN FREEWAY (N3), CCESS ROAD OFF-RAMP, LEFT INTO NTUZUMA ACCESS ROAD AND		
12.3		224 - INANDA NU TO INANDA-GLEBE				
	APPROVED ROUTES 1, 2, 3, 4,5 NEWTOWN ABC TRANS MINIBUS OWNERS ASSOCIATION ROUTE 1 1. INNER CIRCLE ROUTES WITHIN NEWTOWN A, B, C, SOWETO & INANDA GLEBE A.FROM A TAXI RANK CORNER OF KING BHEKUZULU ROAD AND AN ACCESS ROAD TO NEWTOWN 'A'', LEFT INTO KING BHEKUZULU ROAD, TURN RIGHT PROCEEDING ALONG KING BHEKUZULU ROAD, TURN LEFT ME MARKET, PROCEED ALONG THIS ROAD PARALLEL TO SOWETO, PROCEED UNTIL INTERSECTION WITH KING BHEKUZULU ROAD, PROCEED TO THE RANK CORNER OF KING BHEKUZULU ROAD, PROCEED TO THE RANK CORNER OF KING BHEKUZULU ROAD, DROCEED TO THE RANK CORNER OF KING BHEKUZULU ROAD, ADD THE ROAD TO INANDA NEWTOWN 'A''. 'B. FROM THE RANK IN'I JABOVE, LEFT INTO KING BHEKUZULU ROAD, PROCEED TURN LEFT AND PROCEED ALONG THIS ROAD UNNAMED ROAD TO INANDA DAD, RIGH TINTO KING BHEKUZULU ROAD, RIGHT INTO KING BHEKUZULU DROAD, RIGHT INTO KING BHEKUZULU DROAD, LEFT INTO DINANDA DROCEED ALONG AND UNNAMED ROAD UNTIL INTERSECTION WITH SOWETO GROVE, LEFT INTO SOWETO GROVE, TURN RIGHT INTO KING BHEKUZULU DRIVE, ALONG SANDLWANA DRIVE INTO SIYAYA ROAD, LEFT INTO KING BHEKUZULU ROAD, RIGHT INTO KING BHEKUZULU DRIVE, ALONG SANDLWANA DRIVE INTO SIYAYA ROAD, LEFT INTO KING BHEKUZULU ROAD, RIGHT INTO KING BHEKUZULU DRIVE, LEFT INTO FHAPHAMA AVENUE, TURN RIGHT INTO MASS					
	•					

		transport Department: Transport Province of KwaZulu-Natal	GAZETTE LGKZNG16-2024-JUL REGION: ALL		
12.4	2206OA21004R0	0049226 - NEWTOWN TO DURBAN METRO			
	3. FROM ANY OF 3.1. OLD NORTH	THE INNER CIRCLE ROUTE ABOVE TO DURBAN (# COAST ROAD"	IND RETURN AS PER ROUTES IN 5).		
		ROAD PASS CONNAUGHT BRIDGE INTO UMGENI R LEOPOLD STREET, WARWICK AVENUE INTO CENTI	OAD, ALONG UMGENI ROAD INTO SOLDIERS WAY, SOLDIERS WAY TAXI RANK INTO ENARY ROAD TAXI RANK.		
	3.2. VIA SPAGHETTI JUNCTION.				
	N2 ON RAMP TO SPAGHETTI JUNCTION ALONG N3, INTO OLD DUTCH ROAD, LEFT INTO CENTENARY ROAD AND PROCEED TO CENTENARY ROAD TAXI RANK.				
	3.3. VIA POINT.				
		ROAD, ARGYLE ROAD, BRICKHILL ROAD, POINT R O QUEENS STREET, RIGHT INTO FIELD STREET, R	OAD, BAY TERRACE, STANGER STREET, ORDNANCE ROAD, LEFT INTO SOLDIERS IGHT INTO SOLDIER'S WAY TAXI RANK.		
		ROM PICKING UP OR SETTING DOWN INTERMEDIA ANCE ROAD ON FORWARD AND RETURN JOURNE			
12.5	2206OA21004R0	0049228 - INANDA NEWTOWN TO DURBAN METRO			
	M19, INTO SHEP	STONE ROAD, OLD MAIN ROAD, ESCOM ROAD, SH	ONG THE M25, RIGHT INTO THE N2, INTO THE M19/ M21 OFF-RAMP, RIGHT INTO THE EPSTONE ROAD, RIGHT INTO CROMPTON STREET, RIGHT INTO OLD MAIN ROAD, I RANK AND RETURN ALONG THE SAME ROUTE IN REVERSE.		
	OR				
	ROAD, ALEXAND		HILLCLIMB ROAD, KHAYALAMI ROAD, CIRCUIT ROAD, MALCOLM ROAD, ALBERT EXANDER ROAD, LEFT INTO RICHMOND ROAD, INTO OLD MAIN ROAD, RIGHT INTO D RETURN ALONG THE SAME ROUTE IN REVERSE.		

1)		transport Department: Transport Province of KwaZulu-Natal ber: APP0179374	2)	GAZETTE LGKZNG16-2024-JUL REGION: ALL Gazette Number: LGKZNG16-2024-JUL
3)	Applicant: DR CF ID NO. 731223515 Association: NEV		4)	Applicant Address: 6 POMPAND PLACE NEW DAWN PARK DURBAN
5)	Existing Licence ID NO. NOT APPL	Holder: NOT APPLICABLE ICABLE	6)	4037 Existing Licence Holder Address: NOT APPLICABLE
7)	Type of application	on: NEW OPERATING LICENCE	8)	Operating Licence Number: LGKZN1403000262
9)	Vehicle Type: MI	NIBUS TAXI	10)	1 X 9-16 (SEATED) + 0 (STANDING)
11)	Region: GREATE	RNORTH		
12.1	I 2206LM2206TP00051846 - NEWLANDS EAST TO LA LUCIA FROM STARTING POINT IN NEWLANDS EAST, ALONG ROADS IN NEWLANDS EAST AS PER FILE NO. "18/1/10/2/3, EXITING NEWLANDS EAST DRIVE, LEFT INTO INANDA ROAD, INTO INANDA HIGHWAY, INTO INANDA ROAD, INTO SEA COW LAKE ROAD, RIGHT INTO NORTH COAST ROAD, LEFT INTO RIVERSIDE ROAD, RIGHT ONTO THE M4, LEFT INTO LA LUCIA MALL OFF-RAMP, RIGHT INTO ARMSTRONG AVENUE, INTO LA LUCIA MALL AND RETURN. FROM STARTING POINT IN NEWLANDS EAST, ALONG ROADS IN NEWLANDS EAST AS PER FILE NO. "18/1/10/2/3. FROM JOHN DORY DRIVE, RIGHT INTO NEWLANDS EAST DRIVE, RIGHT INTO NANDI DRIVE, RIGHT ONTO N2 NORTH, LEFT ONTO MOUNT EDGECOMBE OFF-RAMP, RIGHT ONTO M41,LEFT			
12.2	INTO UMHLANGA ROCKS DRIVE BUSINESS AREA AND RETURN 2206LM2206R400051843 - NEWLANDS EAST TO WESTMEAD FROM STARTING POINT IN NEWLANDS EAST, ALONG ROADS IN NEWLANDS EAST AS PER FILE NO. 18/1/10/23, EXITING NEWLANDS EAST DRIVE, LEFT INTO INANDA ROAD, INTO INANDA HIGHWAY, RIGHT INTO N2, THEN RIGHT INTO UMGENI ROAD (M19), PROCEEDING TOWARDS ST JOHNS AVENUE, RIGHT INTO OLD MAIN ROAD (PINETOWN), INTO RICHMOND ROAD, RIGHT INTO WESTMEAD INDUSTRIAL AREA - AND RETURN.			
12.3	2206LM2206LS00051844 - NEWLANDS EAST TO PICK N' PAY HYPERMARKET DURBAN NORTH FROM STARTING POINT IN NEWLANDS EAST, ALONG ROADS IN NEWLANDS EAST AS PER FILE NO. 18/1/110/2/3, EXITING NEWLANDS EAST DRIVE, LEFT INTO INANDA ROAD, INTO INANDA HIGHWAY, INTO INANDA ROAD, INTO SEA COW LAKE ROAD, RIGHT INTO NORTH COAST ROAD, LEFT INTO RIVERSIDE ROAD, INTO PROSPECT HALL ROAD, RIGHT INTO UITSIG ROAD, RIGHT INTO HYPERMARKET AND RETURN.			
12.4	2206LM2206LS00051845 - NEWLANDS EAST TO ADDINGTON HOSPITAL FROM STARTING POINT IN NEWLANDS EAST, ALONG ROADS IN NEWLANDS EAST AS PER FILE NO.18/1/10//2/3. EXITING NEWLANDS EAST DRIVE, LEFT INTO INANDA ROAD, INTO INANDA HIGHWAY, INTO INANDA ROAD, INTO SEA COW LAKE ROAD, RIGHT INTO NORTH COAST ROAD, INTO UMGENI ROAD (R102), LEFT INTO GOBLE ROAD, RIGHT INTO NMR AVENUE, INTO WALNUT ROAD, INTO UNION STREET, LEFT INTO WEST STREET, RIGHT INTO POINT ROAD, PROCEEDING ALONG POINT ROAD, LEFT INTO BELL STREET, RIGHT INTO ESCOMBE TERRACE, TO ADDINGTON HOSPITAL AND RETURN.			
12.5	2206LM2206TP00051847 - NEWLANDS EAST TO DURBAN. 5.FROM STARTING POINT AT JOHN DORY DRIVE IN NEWLANDS EAST, ALONG ROADS IN NEWLANDS EAST AS PER FILE NO. 18/1/10/2/3 TO RANK 53C, SOLDIERS WAY, DURBAN, AND RETURN. ALTERNATIVELY: FROM STARTING POINT IN JOHN DORY DRIVE, NEWLANDS EAST, LEFT INTO INANDA ROAD, INTO INANDA HIGHWAY, RIGHT INTO N2, LEFT INTO UMGENI ROAD (M19), LEFT INTO GOBLE ROAD, RIGHT INTO NMR AVENUE, INTO WALNUT ROAD, RIGHT INTO ORDINANCE ROAD, LEFT INTO UMGENI ROAD (M19), LEFT INTO GOBLE ROAD, RIGHT INTO RUSSEL STREET, LEFT INTO LEOPOLD STREET, RIGHT INTO WARWICK AVENUE RIGHT INTO SOLDIERS WAY, RIGHT INTO PINE STREET, RIGHT INTO RUSSEL STREET, LEFT INTO LEOPOLD STREET, RIGHT INTO WARWICK AVENUE RIGHT INTO ALICE STREET AND INTO RAND 53C - PASSENGERS TO BE DROPPED OFF EN-ROUTE AT THE MUNICIPALITY'S APPROVED DROP OFF POINTS, AND PICKING UP ONLY AT THE ORIGINS IN ALL THE ABOVE ROUTES. ALTERNATIVELY: FROM STARTING POINT IN JOHN DORY DRIVE, NEWLANDS EAST, EXITING NEWLANDS EAST, LEFT INTO INANDA ROAD, INTO INANDA HIGHWAY, INTO SEA COW LAKE ROAD, RIGHT INTO NORTH COAST ROAD, INTO UMGENI ROAD, INTO SOLDIERS WAY, RIGHT INTO PINE STREET, RIGHT INTO NORSELL STREET, LEFT INTO LEOPOLD STREET, RIGHT INTO WARWICK AVENUE, RIGHT INTO ALICE STREET AND RANK 53C DROPPING OFF AND PICKING UP EN-ROUTE AT MUNICIPALITY APPROVED DROP-OFF AND PICK-UP POINTS. ALTERNATIVELY: FROM STARTING POINT IN JOHN DORY DRIVE, NEWLANDS EAST, EXITING NEWLANDS EAST, LEFT INTO INANDA ROAD, INTO INANDA HIGHWAY, RIGHT INTO N2, LEFT INTO UMGENI ROAD, (INTO, MARWICK AVENUE, RIGHT INTO ALICE STREET AND RANK 53C DROPPING OFF AND PICKING UP EN-ROUTE AT MUNICIPALITY APPROVED DROP-OFF AND PICK-UP POINTS. ALTERNATIVELY: FROM STARTING POINT IN JOHN DORY DRIVE, NEWLANDS EAST, EXITING NEWLANDS EAST, LEFT INTO INANDA ROAD, RIGHT INTO ALICE STREET, RIGHT INTO ALICE STREET, RIGHT INTO RADADES ROAD, ONTO N3, ALONG OLD DUTCH ROAD, INTO ALICE STREET, RIGHT INTO SUDJEERS WAY, RIGHT INTO ON PARA DJOURNAY, RIGHT INTO RUBAN, NOTO INANDA GOAD, OND			
12.6	2206LM2206LM00 RETURN FROM R ROAD (R102): INT	O NORTH COAST ROAD, LEFT INTO SEA COW LAKE ROAD,) LEFT ONTO	NTO NMR AVENUE, LEFT INTO GOBLE ROAD, RIGHT INTO UMGENI NANDA HIGHWAY, INTO INANDA ROAD, RIGHT INTO NEWLANDS A HIGHWAY, ONTO INANDA ROAD, RIGHT INTO NEWLANDS EAST.

		transport Department: Transport Province of KwaZulu-Natal		GAZETTE LGKZNG16-2024-JUL REGION: ALL	
1)	Application Nur	nber: APP0179356	2)	Gazette Number: LGKZNG16-2024-JUL	
3)	Applicant: K MA ID NO. 95121252	GWAZA	4)	Applicant Address: 63 PARUKS DRIVE EFFINGHAM HEIGHTS	
5)	Existing Licence ID NO. NOT APP	e Holder: NOT APPLICABLE LICABLE	6)	4051 Existing Licence Holder Address: NOT APPLICABLE	
7)	Type of applicat	ion: NEW OPERATING LICENCE	8)	Operating Licence Number: LGKZN1403001279	
9)	Vehicle Type: M	INIBUS	10)	1 X 15 (SEATED) + 0 (STANDING)	
11)	Region: GREAT	ERNORTH			
12.1	22060A2206LS00049212 - 1.5 EMTSHEBHENI TO DURBAN VIA CONGO INANDA: CONGO TO DURBAN FROM THE STARTING POINT AT EMSTHEBHENI TAXI RANK ON M25/MR93, ALONG MR93 AROUND THE CIRCLE, TURNING RIGHT INTO M27, ALONG M27, TURNING RIGHT INTO UN-NAMED ROAD AND PROCEED TO CONGO AND RETURN ALONG THE SAME ROUTE TURNING LEFT INTO M27, ALONG M27, TURNING RIGHT INTO UN-NAMED ROAD AND PROCEED TO CONGO AND RETURN ALONG THE SAME ROUTE TURNING LEFT INTO M27, ALONG M27, TURNING RIGHT INTO UN-NAMED ROAD AND PROCEED TO CONGO AND RETURN ALONG THE SAME ROUTE TURNING LEFT INTO M27, ALONG M27, TURNI LEFT INTO MP39, ALONG MR93, INTO KWAMASHU HIGHWAY (M25), INTO NORTH COAST ROAD (R12), INTO UMGENI ROAD,-(INTO SOLDIER'S WAY AND PROCEED TO SOLDIER'S WAY TAXI RANK), OR (RIGHT INTO LEOPOLD STREET, RIGHT INTO WARWICK AVENUE, INTO CENTENARY ROAD, AND PROCEED TO CENTENARY ROAD TAXI RANK). ALTERNATIVELY UMGENI ROAD,-(LEFT INTO ARGYLE ROAD, LIGHT INTO BRICKHILL ROAD, INTO POINT ROAD, RIGHT INTO BAY TERRACE, RIGHT INTO STANGER STREET, LEFT INTO ORDNANCE ROAD, LEFT INTO SOLDIER'S WAY, RIGHT INTO QUEEN STREET, RIGHT INTO FILD STREET AND PROCEED TO SOLDIER'S WAY TAXI RANK), SOLDIER'S WAY, RIGHT INTO QUEEN STREET, INTO RUSSEL STREET, LEFT INTO LEOPOLD STREET, RIGHT INTO WARWICK AVENUE, INTO CENTENARY ROAD AND PROCEED TO CENTENARY ROAD TAXI RANK. SOLDIER'S WAY, RIGHT INTO WARWICK AVENUE, INTO CENTENARY ROAD AND PROCEED TO CENTENARY ROAD AND ROCEED TO CENTENARY ROAD AND PROCEED TO CENTENARY ROAD TAXI RANK. RIGHT INTO LEOPOLD STREET, RIGHT INTO WARWICK AVENUE, INTO ALICE STREET, RIGHT INTO SOLDIER'S WAY AND PROCEED TO SOL DIER'S WAY TAXI RANK.				
12.2	NAMIBIA TO DU FROM THE STAI POLICE STATIO ROAD TO NAMIE NEWLANDS EXF M21 OFF-RAMP,	RTING POINT AT EMTSHEBHENI TAXI RANK ON M25/M V, ALONG NEWLANDS EXPRESS WAY, TURNING INTO SIA, CONTINUE ALONG AN UN-NAMED ROAD, TURN RI RESS WAY, INTO MR93, ALONG MR93, INTO KWAMAS	R93, ALONG M F16 TREE ROA GHT INTO F16 HU HIGHWAY (R93 AROUND THE CIRCLE, PROCEED STRAIGHT PASSING INANDA ID, ALONG F16 TREE ROAD, TURNING LEFT INTO AN UN-NAMED TREE ROAD, RIGHT INTO NEWLANDS EXPRESS WAY, ALONG M25), ALONG M25, TURN RIGHT INTO N2, ALONG N2, LEFT INTO 9 (UMGENI ROAD), LEFT INTO M19, INTO UMGENI ROAD (R102),	
12.3	22060A21004R00049216 - INANDA TO DURBAN INANDA GLEBE/ NAMIBIA/ MASTEBHINI/ NONHLANHLA'S PLACE FROM EMTSHEBHENI TAXI RANK ON M25/MR93, ALONG THE M25, PASSING THE TRAFFIC CIRCLE, INTO NEWLANDS EXPRESS WAY (P138), PASSING INANDA POLICE STATION-(INTO EMASTEBHISINI OR TURN LEFT INTO BHEKUZULU DRIVE, ALONG BHEKUZULU DRIVE, TURN LEFT INTO A ROAD LEADING TO NAMIBIA AND RETURN TURNING TO BHEKUZULU DRIVE OR TURNING LEFT INTO ITHENDE DRIVE PASSING THE FIRST LEFT, TURNING LEFT JUST BEFORE ETHEMBENI BUTCHERY, ALONG THIS ROAD UNTIL THE T-JUNCTION WITH BHEKUZULU DRIVE, TURN LEFT INTO BHEKUZULU DRIVE, RIGHT INTO P138 AND PROCEED TO TAXI RANK IN EMTSHEBHENI ON M25/MR93.				
12.4	22060A21004R00049217 - EMTSHEBHENI TO UMHLANGA ROCKS : FROM EMTSHEBHENI TAXI RANK ON M25/MR93, ALONG MR93, INTO KWAMASHU HIGHWAY (M25), ALONG THE M25, LEFT INTO THE N2, ALONG THE N2, LEFT INTO AN OFF-RAMP TO THE M41, RIGHT INTO THE M41, ALONG THE M41, LEFT INTO AN OFF-RAMP TO UMHLANGA ROCKS DRIVE, LEFT INTO UMHLANGA ROCKS DRIVE, INTO LIGHTHOUSE ROAD, LEFT INTO TANAGER WAY TO AN APPROVED TAXI RANK ON TANAGER WAY.				
12.5	FROM ANY OF T INTO MR93, ALC ALONG THE N3, RIGHT INTO SOI RETURN ROUTE 4.1. FROM CENT REVERSE. 4.2. FROM SOLD IN 4.1 5. FROM ANY OI	INTO OLD DUTCH ROAD ? (LEFT INTO CENTÉNARY R. DIERS WAY AND PROCEED TO SOLDIERS WAY TAXI S: ENARY ROAD TAXI RANK RETURN TO WESTERN FRE IERS WAY TAXI RANK INTO PINE STREET AND PROCE THE ABOVE STARTING POINTS TO DURBAN : VIA NO NG THE MR93, INTO KWAMASHU HIGHWAY (M25), ALC	M25 TURN RIG OAD AND PRO RANK AND RET EWAY, M3 ANE EED TO THE WI WITH COAST RO	RETURN TO STARTING POINT ALONG THE SAME ROUTE IN ESTERN FREEWAY (N3) AND RETURN TO THE STARTING POINT AS	
12.6	22060A21004R0 FROM EMTSHEE LEFT INTO AN C UMHLANGA ROU RETURN ROUTE UMHLANGA ROU FROM AN APPR UMHLANGA ROU ALTERNATE 1 RIGHT INTO THE (M25), RIGHT IN ALTERNATE 2 UMHLANGA ROU INTO MR93 AND RESTRICTION	0049219 - EMTSHEBHENI TO DURBAN. HENI TAXI RANK ON M25/MP33, ALONG MR93, INTO K FF-RAMP TO THE M41, RIGHT INTO THE M41, ALONG XS DRIVE, INTO LIGHTHOUSE ROAD, LEFT INTO TAN XS TO EMTSHEBHENI DVED TAXI RANK IN TANAGER WAY, ALONG TANAGEF XS DRIVE, E ON-RAMP TO THE M41, ALONG THE M41, LEFT INTO TO KWAMASHU HIGHWAY, ALONG M25, INTO MR93, AI CKS DRIVE, RIGHT INTO BLACKBURN ROAD, RIGHT IN PROCEED TO EMTSHEBHENI TAXI RANK ON M25/MR3 WN OF PASSENGERS ON UMHLANGA ROCKS DRIVE /	THE M41, LEFT AGER WAY TO R WAY, RIGHT THE N2, ALONI ND PROCEED TO NORTH CO 93.	NTO LAGOON DRIVE, RIGHT INTO LIGHTHOUSE ROAD, INTO G THE N2, LEFT INTO THE OFF-RAMP TO KWAMASHU HIGHWAY	
12.7	FROM EMTSHEE		IGHT INTO KW	AMSHAYAZAFE (OLD CASSIM STORE), PROCEED ALONG THAT ND RETURN TURNING RIGHT INTO M25 AND PROCEED AS IN (1.4)	

		transport		GAZETTE
		Department:		LGKZNG16-2024-JUL
		Transport		
	IRIALINE SALIE	Province of KwaZulu-Nata	I	REGION: ALL
12.8	PUTCO DEPORT MEMEORIAL/KW JUST AFTER TH WHICH BECOME	/AMAWULA, TURN LEFT INTO A ROAD (E SPORTS GROUND, CONTINEU PASS ES WESTHAM DRIVE, TURN RIGHT PAS	TSHEBHENI TAXI RANK ON M25/MR93, ALONG M2 OPPOSITE THE ROAD LEADING TO THE OLD PUTO ING KWASAWOTI, AT THE T-JUNCTION TURN RIG ISING THE SPORTS GROUND, TURN LEFT INTO M2	CO DEPORT, ALONG THIS ROAD TURNING LEFT TT PROCEEDING UNTIL THE T-JUNCTION
12.9	FROM EMTSHEE AMATIKWE(SS), ALONG N2, LEF NORTH COAST	AND RETURN ALONG M27, TURN LEFT F INTO INANDA ROAD (M21) OFF-RAMP ROAD, INTO UMGENI ROAD.	NG MR93, AROUND THE CIRCLE, PROCEED TURN I INTO MR93, ALONG MR93, INTO KWAMASHU HIG P, LEFT INT INTO INANDA ROAD, ALONG INANDA R	HWAY(M25), ALONG M25, RIGHT INTO N2,
12.10	2206OA21004R0	0049210 - NYONI THWELENYE TO DUR	BAN	
	PROCEED ALON KWAMASHU HIG ROAD, INTO SE	IG ALONG ROAD TO NYONI THWELEN SHWAY(M25), ALONG M25, RIGHT INTO A COW LAKE ROAD, RIGHT INTO NORT	UND THE CIRCLE, TURNING RIGHT INTO M27, AL YE, AND RETURN TO M27, ALONG M27, LEFT INTO THE N2, LEFT INTO INANDA ROAD(M21) OFF-RAM H COAST ROAD, INTO UMGENI ROAD AND CONTI	MR93, ALONG MR93, INTO MR936, INTO P, LEFT INTO INANDA ROAD, ALONG INANDA
12.11			VIA EMACHOBENI (INANDA) / GWALA'S HOUSE	
	POLICE STATIO	RTING POINT AT EMSTHABHENI TAXI F N, ALONG NEWLANDS EXPRESS WAY(MBENI) STORE TO EMEPHENI.	ANK ON M25/MR93, ALONG MR93,AROUND THE C D138), ALONG NEWLANDS EXPRESS WAY, TURNII	IRCLE, PROCEED STRAIGHT PASSING INANDA NG LEFT INTO DALMENY ROAD, CONTINUE
	RETURN.			
	RETURN ALONG N2,LEFT INTO M INTO NORTH CO	NEWLANDS EXPRESS WAY, INTO MR 25 OFF-RAMP, (LEFT INTO M21 (INAND	ANDS EXPRESS WAY, PROCEED ALONG NEWLAN 93, ALONG MR93, INTO KWAMASHU HIGHWAY (M2 VA ROAD), ALONG M21, INTO SEA COW LAKE ROAT OFF-RAMP, TURN LEFT INTO M19 (UMGENI ROAD	25), ALONG M25, RIGHT INTO N2, ALONG D, RIGHT INTO NORTH COAST ROAD, RIGHT
12.12	2206OA21004R0	0049214 - NGONGWENI TO DURBAN		
	P138, TURING R CONTINUE ALOI OFFICE BUILDIN	IGHT AFTER PASSING EMASTEBHENI, NG THE ROAD TURNING RIGHT INTO C IG AND CONTINUE PASSING ZIMELENI	3, ALONG MR93 PASSING THE TRAFFIC CIRCLE IN CONTINUE ALONG THE ROADP138, TURNING RIG ILD MACHOBENI ROAD, ALONG OLD MACHOBENI STORE CONTINUE PASSING VUSUKUKHANYA PR D PROCEED TO EMTSHEBHENI TAXI RANK ON M2	HT AFTER PASSING EMASTEBHISINI, ROAD, TURN LEFT NEAR THE OLD POST IMARY SCHOOL. AT THE T-JUNCTION WITH M27
12.13	2206LS2206OA0	0049231 - RETURN ROUTES: DURBAN	TO INANDA (EMTSHEBHENI TAXI RANK)	
		IU HIGHWAY (M25), INTO MR93 AND PF	ELD STREET, INTO ALBERT STREET, INTO UMGEN ROCEED TO EMTSHEBHENI TAXI RANK AND TO AI	
	OR			
12.14	ALONG THE N2,		STREET, INTO CANNONGATE ROAD INTO THE N3, 5), ALONG THE M25AND PROCEED AS IN (1.4.) AB	
12.14				
	HIGHT INTO MAI HIGHWAY (M25) IN REVERSE.	INTO M93, PROCEED TO EMTSHEBHE	F, LEFT INTO ALBERT STREET INTO UMGENI ROAL NI TAXI RANK AND TO ANY OF THE STARTING PO), INTO NORTH COAST ROAD, INTO KWAMASHO INTS MENTIONED ON THE FORWARD JOURNEY
	OR			
	BOUND), INTO T STARTING.	HE N2 ALONG THE N2, LEFT INTO KWA	RIGHT INTO LEOPOLD STREET, INTO CANONGATE AMASHU HIGHWAY (M25), ALONG THE M25 AND PI	EROAD, INTO THE N3 ALONG THE N3 (WEST ROCEED A IN (1.5) ABOVE IN REVERSE TO THE
12.15	FROM ANY OF T		VAY IBAN:VIA NORTH COAST ROAD:INTO MR93,ALONG I ROAD AND CONTINUE AS PER (1.4)OR(1.5).	THE MR93, INTO KWAMASUH HIGHWAY (M25)
12.16	2206OA21004R0	0049208 - 1. MTSEBHENI TO DURBAN \	/IA EKUKHANYENI.	
	ALONG M27 AND ALONG M25, RIC	BHENI TAXI RANK(DESPATCHING POIN D PROCEED INTO EKUKHANYENI, RETI BHT INTO N2, ALONG THE N2, TURNING	T)ONM25/MR93, ALONG MR93, AROUND THA CIRC URN ALONG M27, TURNING LEFT INTO MR93, ALO 3 LEFT AT THE OFF-RAMP TO M21(INANDA ROAD) UMGENI ROAD AND CONTINUE AS PER(1.4) OR (1.	NG MR93, INTO KWAMASHU HIGHWAY(M25), , LEFT INTO INANDA ROAD, INTO SEA COW
12.17	2206OA2206LS0	0049211 - 1.4 MTSHEBHENI TO DURBA	N VIA NGOQOKAZI.	
	M27, LEFT INTO ROAD)OFF-RAM	RTING POINT AT EMTSHEBHENI TAXI F MR93/M25, ALONG M25, INTO KWA-MA IP, LEFT INTO M21, INTO SEA COW LAK	NANK ON MR25/MR93, ALONG MR93 AROUND THE (SHU HIGHWAY(M25), TURN RIGHT INTO N2, ALON E ROAD, RIGHT INTO NORTH COAST ROAD, INTO RIGHT INTO WARWICK AVENUE, INTO CENTENARY	IG THE N2, TURN LEFT INTO THE M21 (INANDA SOLDIER'S WAY AND PROCEED TO SOLDIER'S

		transport Department:		GAZETTE LGKZNG16-2024-JUL			
4	All and a second	Transport Province of KwaZulu-Natal		REGION: ALL			
1)	Application Nun	iber: APP0179129	2)	Gazette Number: LGKZNG16-2024-JUL			
3)	Applicant: SNS ID NO. 76091555 Association: NE		4)	Applicant Address: A2627 INANDA NEWTOWN 16 NKONYANE ROAD			
5)	Existing Licence ID NO. NOT APP	Holder: NOT APPLICABLE LICABLE	6)	4309 Existing Licence Holder Address: NOT APPLICABLE			
7) 9) 11)	Type of applicat Vehicle Type: M Region: GREAT		8) 10)	Operating Licence Number: LGKZN1403000531 1 X 14 (SEATED) + 0 (STANDING)			
, 12.1	2206UG2206S90	0049225 - BESTER TO KWA-MASHU					
	FROM ANY OF T	HE ABOVE ROUTES TO THE FOLLWING DESTINATIONS	BESTER'S T	AXI RANK.			
		UMA ACCESS ROAD, RIGHT INTO THE ON-RAMP TO TH		ALONG KING BHEKUZULU ROAD, LEFT INTO ITHENDELE DRIVE, IT INTO BESTER'S TAXI RANK AND RETURN ALONG THE SAME			
	2.2. KWAMASHU	CROSS ROADS					
	OFF-RAMP, RIGI	FROM ANY OF THE INNER CIRCLE ROUTES ABOVE INTO M25, RIGHT PROCEEDING ALONG M25 ON-RAMP, INTO M25, LEFT INTO MALANDELA ROAD OFF-RAMP, RIGHT INTO MALANDELA ROAD, AND PROCEED TURNING RIGHT INTO KWAMASHU CROSSROADS TAXI RANK AND RETURN ALONG THE SAME ROUTE IN REVERSE.					
	2.3.KWAMASHU STATION						
	FROM ANY OF THE INNER CIRCLE ROUTES ABOVE INTO ITHENDELE ROAD INTO:						
		2.3.1NYALA ROAD, PROCEED ALONG NYALA ROAD, RIGHT INTO BHEJANE ROAD AND					
	2.3.2. NYALA RO	PROCEED TO KWAMASHU TAXI RANK AND RETURN ALONG THE SAME ROUTE IN REVERSE. 2.3.2. NYALA ROAD, LEFT INTO SIBISI ROAD, RIGHT INTO BHEJANE ROAD AND PROCEED TO KWAMASHU TAXI RANK AND RETURN ALONG THE SAME					
12.2	21004R2206OA0	HSE. 0049229 - DURBAN METRO TO INANDA					
	5.1.SOLDIER'S W	/AY TAXI RANK					
		E M25, INTO NTUZUMA ACCESS ROAD OFF-RAMP, LEFT		ENI ROAD, ACROSS CONNAUGHT BRIDGE, INTO NORTH COAST UMA ACCESS ROAD AND PROCEED ALONG ANY OF THE INNER			
	5.2. SOLDIER'S V	OLDIER'S WAY TAXI RANK					
	FROM SOLDIERS WAY TAXI RANK, INTO FIELD STREET, LEFT INTO LEOPOLD STREET, INTO CANONGATE ROAD, INTO THE WESTERN FREEWAY (N3), ONTO THE N2, ALONG THE KWAMASHU HIGHWAY (M25), INTO NTUZUMA ACCESS ROAD OFF-RAMP, LEFT INTO NTUZUMA ACCESS ROAD AND PROCEED ALONG ANY OF THE INNER CIRCLE ROUTES IN REVERSE.						
	5.3. CENTENARY ROAD TAXI RANK						
	FROM CENTENARY ROAD TAXI RANK, INTO MARKET ROAD, LEFT INTO ALICE STREET, LEFT INTO ALBERT STREET, INTO UMGENI ROAD, INTO NORTH COAST ROAD, INTO THE M25, INTO NTUZUMA ACCESS ROAD OFF-RAMP, LEFT INTO NTUZUMA ACCESS ROAD, AND PROCEED ALONG ANY OF THE INNER CIRCLE ROUTES IN REVERSE.						
	5.4. CENTENARY ROAD TAXI RANK						
	INTO THE N2, AL	RY TAXI RANK, INTO MARKET ROAD, RIGHT INTO LEOP ONG THE N2, INTO KWAMASHU HIGHWAY (M25), INTO N G ANY OF THE INNER ROUTES IN REVERSE.	OLD STREE ITUZUMA AC	r, INTO CANONGATE ROAD, INTO THE WESTERN FREEWAY (N3), CESS ROAD OFF-RAMP, LEFT INTO NTUZUMA ACCESS ROAD AND			
12.3	2202HT2206OB0	0049224 - INANDA NU TO INANDA-GLEBE					
	C, SOWETO & IN BHEKUZULU RO PARALLEL TO SI ROAD AND THE KING BHEKUZUL UNNAMED ROAD SANDLWANA DF PROCEED TURN ACCESS ROAD LEFT INTO SANL RIGHT INTO SOM M257D, FRO	ANDA GLEBE A.FROM A TAXI RANK CORNER OF KING B AD, TURN RIGHT PROCEEDING ALONG KING BHEKUZUL OWETO, PROCEED UNTIL INTERSECTION WITH KING BH ROAD TO INANDA NEWTOWN "A". "B.FROM THE RANK II U ROAD, RIGHT INTO KING BHEKUZULU ROAD, LEFT IN O UNTIL INTERSECTION WITH SOWETO GROVE, LEFT IN IVE INTO SIYAYA ROAD, LEFT INTO KING BHEKUZULU F ING LEFT INTO PHAPHAMA AVENUE, TURN RIGHT INTO TO "NEWTOWN "A", TURN RIGHT INTO KING BHEKUZULU JUWANA DRIVE, ALONG SANDLWANA DRIVE, INTO SIYA' ALANDELA DRIVE, RIGHT INTO AN UNNAMED ROAD, LEF A TAXI RANK CORNER OF KING BHEKUZULU ROAD AN	HEKUZULU UROAD, TU IEKUZULU R N (1) ABOVE TO UNNAME TO SOWETC ROAD, RIGHT A ROAD, RIG (A ROAD, RI T INTO ITHE ID ACCESS I WALK, RIGH	TION ROUTE 1 1. INNER CIRCLE ROUTES WITHIN NEWTOWN A, B, & ROAD AND AN ACCESS ROAD TO NEWTOWN "A", LEFT INTO KING IRN LEFT BEFORE THE MARKET, PROCEED ALONG THIS ROAD OAD, PROCEED TO THE RANK CORNER OF KING BHEKUZULU LEFT INTO KING BHEKUZULU ROAD, PROCEED TURN LEFT " INTO D ROAD TO INANDA GLEBE. TURN LEFT AND PROCEED ALONG AN 0 GROVE, TURN RIGHT INTO KING BHEKUZULU DRIVE, ALONG NOVE, TURN RIGHT INTO KING BHEKUZULU DRIVE, ALONG INTO KHUPHUKA GROVE, LEFT INTO PHAPHAMA AVENUE, FROM THE RANK CORNER OF KING BHEKUZULU ROAD AND THE 4T INTO AN ACCESS ROAD, LEFT INTO KING BHEKUZULU ROAD, GHT INTO KING BHEKUZULU LUR ON, LEFT INTO SINAMUVA DRIVE, NDELE DRIVE, LEFT INTO NING LEFT INTO SINAMUVA DRIVE, ROAD TO "NEWTOWN "A", RIGHT INTO KING BHEKUZULU ROAD, IT INTO KHUPTOWN "A", RIGHT INTO KING BHEKUZULU ROAD, IT INTO MASICEBE WAY AND PROCEED TURNING LEFT INTO NA DRIVE AND PROCEED AS PER ROUTE (B) ABOVE.			

		transport Department: Transport Province of KwaZulu-Natal	GAZETTE LGKZNG16-2024-JUL REGION: ALL	
12.4	2206OA21004R0	00049226 - NEWTOWN TO DURBAN METRO		
		F THE INNER CIRCLE ROUTE ABOVE TO DURBAN (ANI I COAST ROAD") RETURN AS PER ROUTES IN 5).	
		ROAD PASS CONNAUGHT BRIDGE INTO UMGENI ROA LEOPOLD STREET, WARWICK AVENUE INTO CENTEN	D, ALONG UMGENI ROAD INTO SOLDIERS WAY, SOLDIERS WAY TAXI RANK INTO ARY ROAD TAXI RANK.	
	3.2. VIA SPAGH	ETTI JUNCTION.		
	N2 ON RAMP TO RANK.	D SPAGHETTI JUNCTION ALONG N3, INTO OLD DUTCH	ROAD, LEFT INTO CENTENARY ROAD AND PROCEED TO CENTENARY ROAD TAXI	
	3.3. VIA POINT.			
	ALONG UMGENI ROAD, ARGYLE ROAD, BRICKHILL ROAD, POINT ROAD, BAY TERRACE, STANGER STREET, ORDNANCE ROAD, LEFT INTO SOLDIERS WAY, RIGHT INTO QUEENS STREET, RIGHT INTO FIELD STREET, RIGHT INTO SOLDIER'S WAY TAXI RANK.			
		ROM PICKING UP OR SETTING DOWN INTERMEDIATE IANCE ROAD ON FORWARD AND RETURN JOURNEYS		
12.5	2206OA21004R0	00049228 - INANDA NEWTOWN TO DURBAN METRO		
	M19, INTO SHEE	PSTONE ROAD, OLD MAIN ROAD, ESCOM ROAD, SHEF	G THE M25, RIGHT INTO THE N2, INTO THE M19/ M21 OFF-RAMP, RIGHT INTO THE STONE ROAD, RIGHT INTO CROMPTON STREET, RIGHT INTO OLD MAIN ROAD, ANK AND RETURN ALONG THE SAME ROUTE IN REVERSE.	
	OR			
	ROAD, ALEXAN		LCLIMB ROAD, KHAYALAMI ROAD, CIRCUIT ROAD, MALCOLM ROAD, ALBERT NDER ROAD, LEFT INTO RICHMOND ROAD, INTO OLD MAIN ROAD, RIGHT INTO ETURN ALONG THE SAME ROUTE IN REVERSE.	

	transport Department: Transport Province of KwaZulu-Natal		GAZETTE LGKZNG16-2024-JUL REGION: ALL	
1)	Application Number: APP0179168	2)	Gazette Number: LGKZNG16-2024-JUL	
3)	Applicant: XJ BHENGU ID NO. 7001275479088 Association: LINDELANI TAXI ASSOCIATION	4)	Applicant Address: 19 HORTOR DRIVE CRESTHOLME 3610	
5)	Existing Licence Holder: TP BHENGU ID NO. 7911230558083	6)	Existing Licence Holder Address: 33 EARLSFIELD DRIVE NEWLANDS WEST 4037	
7)	Type of application: NORMAL TRANSFER	8)	Operating Licence Number: LGKZN1403002493	
9)	Vehicle Type: MINIBUS	10)	1 X 15 (SEATED) + 0 (STANDING)	
11)	Region: GREATER NORTH			
12.1		LBHE DRIVE, RIGHT IN	TO ITHENDELE DRIVE, LEFT INTO NTUZUMA ACCESS ROAD, INTO STREET, LEFT AND PROCEED TO PHOENIX TAXI RANK DIRECT	
12.2	UMGENI ROAD, INTÓ SOLDIERS WAY, RIGHT INTO FIELD STR	NDA ROAD (M21) INTC	S. A, B OR C.) SEA COW LAKE ROAD, RIGHT INTO NORTH COAST ROAD, INTO) SOLDIERS WAY TAXI RANK, OR ALONG FIELD STREET, LEFT INTO EDING TO WARWICK AVENUE/CANONGATE ROAD TAXI RANK.	
12.3	21004R21004R00049190 - DURBAN METRO TO DURBAN METRO ALTERNATIVELY FROM SOLDIERS WAY TAXI RANK, RIGHT INTO FIELD STREET, LEFT INTO LEOPOLD STREET, ALONG LEOPOLD STREET, INTO CANNONGATE ROAD, INTO THE N3, WESTBOUND, ALONG THE N3, INTO THE ON- RAMP TO THE N2, ALONG THE N2, LEFT INTO INANDA ROAD OFF RAMP, LEFT INTO INANDA ROAD (M21), INTO INANDA HIGHWAY AND CONTINUE AS PER ANY OF THE ABOVE ROUTES.			
12.4	UMGENI ROAD (R102), LEFT INTO ARGYLE ROAD, RIGHT INTO INTO STANGER STREET, LEFT INTO ORDNANCE ROAD, LEFT	BRICKHILL ROAD, INT INTO SOLDIERS WAY,	D SEA COW LAKE ROAD, RIGHT INTO NORTH COAST ROAD, INTO O POINT, INTO POINT ROAD, RIGHT INTO BAY TERRACE, RIGHT RIGHT INTO QUEEN STREET, RIGHT INTO FIELD STREET, AND INTO WARWICK AVENUE, LEFT INTO ETNA LANE AND PROCEED TO	

		transport Department: Transport		GAZETTE LGKZNG16-2024-JUL
	Statistics State	Province of KwaZulu-Natal		REGION: ALL
12.5	FORWARD ROU FROM AN INFOR INTO STREET NO NO.106583, RIGH	RMAL RANK (KWANDLANZI) ON NEW ROA 0.106604), RIGHT INTO STREET NO.10648 HT INTO INGCEBO DRIVE, LEFT INTO NEV	7, ALONG STREET NO.106487, TURN RIGHT IN	LA STREET, ALONG KHANGELA STREET, RIGHT
	INTO AN UNNAM RETURN ALONG TURN RIGHT INT	IED ROAD TO THE QUARRY, ALONG THIS THE SAME ROUTE TO NEWLANDS EXPR TO NEWLANDS EXPRESS WAY, LEFT INTO	ESS WAY, TURN RIGHT INTO NEWLANDS EXF	METERY, CONTINUE UNTIL THE QUARRY AND PRESS WAY, TURN RIGHT INTO DUKUZA ROAD, REET, RIGHT INTO NEWLANDS EXPRESS WAY,
	STREET, INTO V 106583, RIGHT II INTO NEWLAND ROAD (21).	XAMU AVENUE, RIGHT INTO STREET NO NTO INGCEBO DRIVE, LEFT INTO NEWLA S EXPRESS WAY, LEFT INTO CASTLEHILI	106487, ALONG STREET NO 106487, TURN RIG NDS EXPRESS WAY, RIGHT INTO KHANGELA \$. DRIVE, LEFT INTO HILLDALE DRIVE, RIGHT IN	
		JTES BELOW ORIGINATE FROM THE ABC	VE STARTING POINTS.	
	UMGENI ROAD (ROUTE M21), INTO INANDA HIGHWAY, BACK INTO	OR FIELD STREET, LEFT INTO LEOPOLD STRE	ROAD, RIGHT INTO NORTH COAST ROAD, INTO ET, RIGHT INTO WARWICK AVENUE, LEFT INTO
	(M19), ALONG M EASTBOUND, AL	M21), INTO INANDA HIGHWAY, BACK INTO 19, RIGHT INTO ALPINE ROAD (M10), INTO LONG THE N3, INTO COMMERCIAL RAO, L	D BRICKFIELD ROAD, RIGHT INTO RANDLES RO EFT INTO FIELD STREET, AND PROCEED TO S	
	OFF-RAMP, ALÒ INTO LEOPOLD RANK.	21), INTO INANDA HIGHWAY, BACK INTO I NG THE N3, INTO COMMERCIAL ROAD, LI	, LEFT INTO ETNA LANE AND PROCEED TO WA	DLDIERS WAY, OR ALONG FIELD STREET, LEFT
	FORWARD ROU INANDA ROAD (I UMGENI ROAD, LEOPOLD STREI OR C.	TE 1A W21), INTO INANDA HIGHWAY, BACK INTO INTO SOLDIERS WAY, RIGHT INTO FIELD ET, RIGHT INTO WARWICK AVENUE, LEF) INANDA ROAD (M21) INTO SEA COW LAKE RC STREET AND PROCEED TO SOLDIERS WAY T	DAD, RIGHT INTO NORTH COAST ROAD, INTO AXI RANK, OR ALONG FIELD STREET, LEFT INTO < AVENUE/CANONGATE ROAD TAXI RANK. A, B
	(M19), ALONG M EASTBOUND, AL	W21) INTO INANDA HIGHWAY, BACK INTO 19, RIGHT INTO ALPINE ROAD (M10), INT LONG THE N5, INTO COMMERCIAL ROAD, NTO LEOPOLD STREET, RIGHT INTO WAI K.	INANDA ROAD (M21), RIGHT INTO AN ON-RAM O BRICKFIELAD ROAD, RIGHT INTO RANDLES LEFT INTO FIELD STREET AND PROCEED TO WICK AVENUE, LEFT INTO ETNA LANE PROCI	ROAD, LEFT INTO AN ON-RAMPT O THE N3, SOLDIERS WAY TAXI RANK, OR ALONG FIELD
	INANDA ROAD (I N3 OFF-RAMP, A	M21) INTO INANDA HIGHWAY, BACK INTO ALONG THE N3, INTO COMMERCIAL ROAD	INANDA ROAD (M21), RIGHT INTO AN ON-RAM), LEFT INTO FIELD STREET AND PROCEED TO ENUE, LEFT INTO ETNA LANE AND PROCEED 1	
12.6	2206MK2206U80	0049193 - LINDELANI TO UMHLANGA ROO	KS	
	MPANGELE ROA INTO R102, LEFT INTO TANAGER ALTERNATE	AD, LEFT INTÓ MALANDELA ROAD, ALONO I INTO RINALDO ROAD, LEFT INTO UMHLI WAY AND PROCEED TO AN APPROVED T	ANGA ROCKS DRIVE, ALONG UMHLANGA ROC AXI RANK ON TANAGER WAY DIRECT AND RE	MP TO KWAMASHU HIGHWAY (M25), ALONG M25 KS DRIVE (M12), INTO LIGHTHOUSE ROAD, LEFT TURN ALONG THE SAME ROUTE IN REVERSE
	KWAMASHU HIG INTO M41, ALON DRIVE, TURN RIG AND RETURN AL	IG M41, LEFT INTO UMHLANGA ROCKS DI GHT INTO LIGHTHOUSE ROAD, LEFT INTO LONG THE SAME ROUTE IN REVERSE.		, LEFT INTO THE OFF-RAMP TO M41, RIGHT ROCKS DRIVE, ALONG UMHLANGA ROCKS ROVED TAXI RANK ON TANAGER WAY DIRECT
12.7	2206MK2206MK0	00049172 - LINDELANI TO KWAMASHU ST	ATION – TOWN CENTRE.	
	MPANGELE ROA			EWLANDS EXPRESS WAY, LEFT INTO ASHU MAIN / MALANDELA ROAD TAXI RANK AT
12.8		10049180 - LINDELANI TO PINETOWN.		
	ROAD (M19), ALC ESCOM ROAD, F	ONG M19,, TURN RIGHT INTO BLAIR ATHO		E ON-RAMP TO THE N2, RIGHT INTO UMGENI 2), OR LEFT INTO CHELSEA AVENUE. LEFT INTO ROAD, RIGHT INTO HILL STREET AND PROCEED
	INTO MALCOLM		KYALAMI ROAD, RIGHT INTO HILLCLIMB ROAD	ER ROAD, LEFT INTO ALBERT STREET, RIGHT D, LEFT INTO TRAFFORD ROAD, RIGHT INTO
12.9		00049195 - DURBAN CBD TO LINDELANI		
		LAKE ROAD, INTO INANDA ROAD (21), AL	REET, INTO ALBERT STREET, INTO UMGENI RO DNG INANDA ROAD, INTO INANDA HIGHWAY A	DAD (R102), INTO NORTH COAST ROAD, LEFT ND CONTINUE AS PER THE RETURN ROUTES IN

1	1		
M		transport	GAZETTE
- Sh		Department: Transport	LGKZNG16-2024-JUL
\leq	Manager State	Province of KwaZulu-Nata	I REGION: ALL
12.10	2206MK21004B0	0049178 - LINDELANI TO DURBAN.	
	1.1 FROM AN INI	FORMAL RANK (KWANDLANZI), LINDE	LANI ON NEW ROAD, ALONG NEW ROAD, LEFT INTO VXAMU AVENUE, OR, (RIGHT INTO DUKUZA
	STREET NO.106	583, RIGHT INTO INGCEBO DRIVE, LE INTO NEWLANDS EXPRESS WAY, LEI	STREET NO.106487, ALONG STREET NO.106487, TURN RIGHT INTO STREET NO.106585, INTO FT INTO NEWLANDS EXPRESS WAY, RIGHT INTO KHANGELA STREET, ALONG KHANGELA FT INTO CASTLEHILL DRIVE, LEFT INTO HILLDALE DRIVE, RIGHT INTO BRIARDALE DRIVE, RIGHT
	INTO AN UNNAM RETURN ALONG TURN RIGHT INT	IED ROAD TO THE QUARRY, ALONG T THE SAME ROUTE TO NEWLANDS E TO NEWLANDS EXPRESS WAY, LEFT	LANI ON NEW ROAD, ALONG NEW ROAD, LEFT INTO NEWLANDS EXPRESS WAY, TURN RIGHT HIS ROAD PASSING THE ROAD TO EMOLWENI CEMETRY, CONTINUE UNTIL THE QUARRY AND KPRESS WAY, TURN RIGHT INTO NEWLANDS EXPRESS WAY, TURN RIGHT INTO DUKUZA ROAD, NTO KHANGELA STREET, ALONG KHANGELA STREET, RIGHT INTO NEWLANDS EXPRESS WAY, DRIVE, RIGHT INTO BRIARDALE DRIVE, RIGHT INTO INANDA ROAD (M21).
	VXAMU AVENUE INTO INGCEBO I	E, RIGHT INTO STREET NO.106487. AL DRIVE, LEFT INTO NEWLANDS EXPRE	EET LINDELANI NEAR NEWLANDS EXPRESS WAY (DIRT ROAD), ALONG DUKUZA STREET, INTO NG STREET NO. 106487, TURN RIGHT INTO STREET NO. 106585, INTO STREET NO. 106583, RIGHT SS WAY, RIGHT INTO KHANGELA STREET, ALONG KHANGELA STREET, RIGHT INTO NEWLANDS INTO HILLDALE DRIVE, RIGHT INTO BRIARDALE DRIVE, RIGHT INTO INANDA ROAD (M21).
	N.B. ALL THE R	OUTES BELOW ORIGINATE FROM THE	ABOVE STARTING POINTS.
	RIGHT INTO NOI TO SOLDIERS W	RTH COAST ROAD, INTO UMGENI ROA	OAD (M21), INTO INANDA HIGHWAY, BACK INTO INANDA ROAD (M21), INTO SEA COW LAKE ROAD, D (R102), INTO SOLDIERS WAY, RIGHT INTO PINE STREET INTO FIELD STREET AND PROCEED FT INTO LEOPOLD STREET, RIGHT INTO WARWICK AVENUE, LEFT INTO ETNA LANE DAD TAXI RANK.
			Y, BACK INTO INANDA ROAD (M21), RIGHT INTO AN ON-RAMP TO THE N2, LEFT INTO NEW E ROAD (M10), INTO BRICKFIELD ROAD, RIGHT INTO RANDLES ROAD, LEFT INTO AN ON-RAMP.
12.11	2206MK2206M10	00049179 - LINDELANI TO POINT	
	INTO UMGENI R STREET, LEFT II SOLDIERS WAY	OAD, LEFT INTO ARGYLE ROAD, RIGH NTO ORDINANCE ROAD, LEFT INTO S	3ACK INTO INANDA ROAD (M21), INTO SEA COW LAKE ROAD, RIGHT ITNO NORTH COAST ROAD, IT INTO BRICKHILL ROAD, INTO POINT ROAD, RIGHT INTO BAY TERRACE, RIGHT INTO STANGER OLDIERS WAY, RIGHT INTO QUEEN STREET, RIGHT INTO FIELD STREET, AND PROCEED TO STREET, RIGHT INTO WARWICK AVENUE, LEFT INTO ETNA LANE AND PROCEED TO WARWICK
12.12	2206MK2206S90	0049181 - LINDELANI TO KWAMASHU	STATION -TOWN CENTRE.
	INTO MALANDEI		ELANI AREA (A, B OR C), INTO NEWLANDS EXPRESS WAY, LEFT INTO MPANGELE ROAD, LEFT INDELA ROAD TO KWAMASHU MAIN / MALANDELA ROAD TAXI RANK AT THE TOWN CENTRE EVERSE.
12.13	2206MK2206U80	0049183 - LINDELANI TO UMHLANGA	ROCKS
	LEFT INTO MAL	ANDELA ROAD, ALONG MALANDELA F	/E, INTO NEWLANDE EXPRESS WAY, LEFT INTO MPANGELE ROAD, ALONG MPANGELE ROAD, OAD, RIGHT INTO THE ON-RAMP TO KWAMASHU HIGHWAY (M25), ALONG M25 INTO R102, LEFT DRIVE (M12), INTO LIGHTHOUSE ROAD TO AN APPROVED TAXI RANK ON TANAGER WAY.
	ALTERNATIVE R	OUTE.	
	RIGHT ITNO M41 ROCKS DRIVE, 1	I, ALONG M41, LEFT INTO UMHLANGA	N-RAMP TO THE NATIONAL ROUTE (N2), ALONG THE N2, LEFT INTO THE OFF-RAMP TO M41, ROCKS DRIVE OFF-RAMP, TURN LEFT INTO UMHLANGA ROCKS DRIVE, ALONG UMHLANGA), LEFT INTO TANAGER WAY AND PROCEED TO THE END POINT ON TANAGER WAY DIRECT AND
12.14	3. LINDELANI TO FROM LINDELAN ITHENDELE DRI	VE, LEFT INTO NTUZUMA ACCESS RC	ONG DUKUZA STREET, INTO VXAMU DRIVE, RIGHT INTO IHOLBHE DRIVE, RIGHT INTO AD, INTO INDUSTRIAL PARK ROAD, LEFT ONTO PHOENIX HIGHWAY, RIGHT INTO PARTHENON K DIRECT AND RETURN ALONG THE SAME ROUTE IN REVERSE.
12.15	21004R2206MK0	0049186 - DURBAN METRO TO LINDEI	ANI
	7.1. DURBAN TO	LINDELANI FROM CANONGATE ROAI) / WARWICK AVENUE TAXI RANK.
	UMGENI ROAD, NEWLANDS WE	INTO NORTH COAST ROAD, LEFT INT	JE, RIGHT INTO ALICE STREET, LEFT INTO ALBERT STREET, INTO UMGENI ROAD, ALONG D SEA COW LAKE ROAD, INTO INANDA ROAD (M21), INTO INANDA HIGHWAY, LEFT INTO RVIVE, RIGHT INTO CASTLEHILL DRIVE, LEFT INTO NEWLANDS EXPRESS WAY AND PROCEED TO YE IN REVERSE DIRECTION.
	7.2 ALTERNATIV	/ELY.	
	INANDA ROAD (WAY AND PROV	(M21), LEFT INTO BRIADALE DRIVE, LE ED TO LINDELANI USING ANY OF ROU	FT INTO HILLDALE DRIVE, RIGHT INTO CASTLEHILL DRIVE, RIGHT INTO NEWLANDS EXPRESS JTES 1.1, 1.2 OR 1.3 IN REVERSE.
12.16	239J992206MK0	0049187 - WARWICK AVENUE TO LIND	ELANI
	7.3 FROM CANO	NGATE ROAD / WARWICK AVENUE TA	XI RANK.
	INTO LEOPOLD THE OFF-RAMP	STREET, INTO CANONGATE ROAD, IN	JE, RIGHT INTO ALICE STREET, RIGHT INTO ALICE STREET, RIGHT INTO MARKET ROAD, RIGHT TO THE WESTERN FREEWAY (N3), INTO THE ON- RAMP TO THE N2, ALONG THE N2, LEFT INTO ROAD (M21, INTO INANDA HIGHWAY, AND PROCEED AS PER THE RETURN ROUTE 7.1 AND

		transport Department: Transport Province of KwaZulu-Natal	GAZETTE LGKZNG16-2024-JUL REGION: ALL	
12.17	239J2Q2206MK0	00049188 - SOLDIERS WAY (DURBAN CBD) TO LINE	ELANI	
	FROM SOLDIERS WAY TAXI RANK, RIGHT INTO FIELD STREET, INTO ALBERT STREET, INTO UMGENI ROAD (R102), INTO NORTH COAST ROAD, LEFT INTO SEA COW LAKE ROAD, INTO INANDA ROAD (M21), ALONG INANDA ROAD, INTO INANDA HIGHWAY AND CONTINUE AS PER THE RETURN ROUTES IN 1A OR 1C ABOVE.			
	ALTERNATIVELY.			
	FROM SOLDIERS WAY TAXI RANK, RIGHT INTO FIELD STREET, LEFT INTO LEOPOLD STREET, ALONG LEOPOLD STREET, INTO CANONGATE ROAD, INTO THE N3, WESTBOUND, ALONG THE N3, INTO THE ON-RAMP TO THE N2, ALONG THE N2, LEFT INTO INANDA ROAD OFF-RAMP, LEFT INTO INANDA ROAD (M21), INTO INANDA HIGHWAY AND CONTINUE AS PER ANY OF THE ABOVE ROUTES.			
12.18	2206MK2209WC00049194 - LINDELANI TO ISIPINGO			
	HIGHWAY, INTO RAMP, TURN RIG	INANDA ROAD, TURN RIGHT INTO THE N2 ON-RA GHT INTO PROSPECTON ROAD (R102), ALONG PR	LANI AS PER 3,4 AND 5 DESCRIBED ABOVE, INTO INANDA ROAD (M21), INTO INANDA MP, INTO THE N2, ALONG THE N2, TURN LEFT INTO PROSPECTON/ISIPINGO OFF- OSPECTON ROAD, TURN LEFT INTO OLD SOUTH COAST ROAD AND PROCEED TO TRICT DIRECT AND RETURN ALONG THE SAME ROUTE IN REVERSE.	

2	Depar			GAZETTE LGKZNG16-2024-JUL
4	Transp Provin	ice of KwaZulu-Natal		REGION: ALL
)	Application Number: APF	P0179176	2)	Gazette Number: LGKZNG16-2024-JUL
3)	Applicant: XJ BHENGU ID NO. 7001275479088 Association: LINDELANI	TAXI ASSOCIATION	4)	Applicant Address: 19 HORTOR DRIVE CRESTHOLME 3610
)	Existing Licence Holder: ID NO. 7911230558083	TP BHENGU	6)	Existing Licence Holder Address: 33 EARLSFIELD DRIVE NEWLANDS WEST 4037
')	Type of application: NOR	MAL TRANSFER	8)	Operating Licence Number: LGKZN1403000647
))	Vehicle Type: MINIBUS		10)	1 X 15 (SEATED) + 0 (STANDING)
1)	Region: GREATER NORT			
2.1	2206MK21004R00049185 -	LINDELANI TO DURBAN METRO		
	FORWARD ROUTE 1A INANDA ROAD (M21), INTO UMGENI ROAD, INTO SOLI LEOPOLD STREET, RIGHT	DIERS WAY, RIGHT INTO FIELD STRE INTO WARWICK AVENUE, LEFT INTO	NDA ROAD (M21) INTO EET AND PROCEED TO	SEA COW LAKE ROAD, RIGHT INTO NORTH COAST ROAD, INTO SOLDIERS WAY TAXI RANK, OR ALONG FIELD STREET, LEFT I DING TO WARWICK AVENUE/CANONGATE ROAD TAXI RANK.
2.2	UMGENI ROAD(R102), LEF INTO STANGER STREET, L) INANDA HIGHWAY, BACK INTO INAI T INTO ARGYLE ROAD, RIGHT INTO LEFT INTO ORDNANCE ROAD, LEFT I VAY TAXI RANK, OR LEFT INTO LEOF	BRICKHILL ROAD, INTO	D SEA COW LAKE ROAD, RIGHT INTO NORTH COAST ROAD, INT D POINT, INTO POINT ROAD, RIGHT INTO BAY TERRACE, RIGHT RIGHT INTO QUEEN STREET, RIGHT INTO FIELD STREET, AND INTO WARWICK AVENUE, LEFT INTO ETNA LANE AND PROCEE
2.3	INTO STREET NO.106604), NO.106583, RIGHT INTO IN	K (KWANDLANZI) ON NEW ROAD, AL RIGHT INTO STREET NO.106487, AL IGCEBO DRIVE, LEFT INTO NEWLANI	ONG STREET NO.1064 DS EXPRESS WAY, RIG	TINTO VXAMU AVENUE, OR, (RIGHT INTO DUKUZA STREET, LE 87, TURN RIGHT INTO STREET NO.106585, INTO STREET 3HT INTO KHANGELA STREET, ALONG KHANGELA STREET, RI- LE DRIVE, RIGHT INTO BRIARDALE DRIVE, RIGHT INTO INAND/
	INTO AN UNNAMED ROAD RETURN ALONG THE SAM TURN RIGHT INTO NEWLA	TO THE QUARRY, ALONG THIS ROA E ROUTE TO NEWLANDS EXPRESS NDS EXPRESS WAY, LEFT INTO KHA	D PASSING THE ROAL WAY, TURN RIGHT INT ANGELA STREET, ALO	EW ROAD, LEFT INTO NEWLANDS EXPRESS WAY, TURN RIGH) TO EMOLWENI CEMETERY, CONTINUE UNTIL THE QUARRY A O NEWLANDS EXPRESS WAY, TURN RIGHT INTO DUKUZA RO NG KHANGELA STREET, RIGHT INTO NEWLANDS EXPRESS WA DRIVE, RIGHT INTO INANDA ROAD (M21).
	STREET, INTO VXAMU AVE 106583, RIGHT INTO INGCI INTO NEWLANDS EXPRES ROAD (21).	ENUE, RIGHT INTO STREET NO 1064 EBO DRIVE, LEFT INTO NEWLANDS E	87, ALONG STREET NO EXPRESS WAY, RIGHT VE, LEFT INTO HILLDA	NEAR NEWLANDS EXPRESS WAY (DIRT ROAD), ALONG DUKU;) 106487, TURN RIGHT INTO STREET NO 106585, INTO STREET INTO KHANGELA STREET, ALONG KHANGELA STREET, RIGHT ILE DRIVE, RIGHT INTO BRIADALE DRIVE, RIGHT INTO INANDA
	ALTERNATE ROUTE:			
	1.4. FORWARD ROUTE INANDA ROAD (M21), INTO UMGENI ROAD (R102), INT		ELD STREET, LEFT INT	SEA COWALAKE ROAD, RIGHT INTO NORTH COAST ROAD, IN O LEOPOLD STREET, RIGHT INTO WARWICK AVENUE, LEFT IN
	(M19), ALONG M19, RIGHT EASTBOUND, ALONG THE	INTO ALPINE ROAD (M10), INTO BRI N3, INTO COMMERCIAL RAO, LEFT I	CKFIELD RÒAD, RIGH INTO FIELD STREET, A	IT INTO AN ON RAMP TO THE N2, LEFT INTO NEW UMGENI RO. I INTO RANDLES ROAD, LEFT INTO AN ON RAMP TO THE N3, ND PROCEED TO SOLDIERS WAY TAXI RANK, OR ALONG FIEL ETNA AND PROCEED TO WARWICK AVENUE/CANONGATE RO.
	OFF-RAMP, ALONG THE N	3, INTO COMMERCIAL ROAD, LEFT II	NTO FIELD STREET AN	INTO THE ON RAMP TO THE N2, ALONG THE N2, LEFT INTO N3 ID PROCEED TO SOLDIERS WAY, OR ALONG FIELD STREET, LE D PROCEED TO WARWICK AVENUE/CANONGATE ROAD TAXI
		LOW (ROUTES 1-7) ORIGINATE FROM	I THE ABOVE ROUTES	A, B OR C.
	INANDA ROAD (M21), INTO UMGENI ROAD, INTO SOLI LEOPOLD STREET, RIGHT OR C.	DIERS WAY, RIGHT INTO FIELD STRE	EET AND PROCEED TO	SEA COW LAKE ROAD, RIGHT INTO NORTH COAST ROAD, INTO SOLDIERS WAY TAXI RANK, OR ALONG FIELD STREET, LEFT I DING TO WARWICK AVENUE/CANONGATE ROAD TAXI RANK. /
	(M19), ALONG M19, RIGHT EASTBOUND, ALONG THE STREET, LEFT INTO LEOP ROAD TAXI RANK. FORWARD ROUTE 1C	INTO ALPINE ROAD (M10), INTO BR N5, INTO COMMERCIAL ROAD, LEFT OLD STREET, RIGHT INTO WARWIC	ICKFIELAD ROÁD, RIG I INTO FIELD STREET K AVENUE, LEFT INTO	T INTO AN ON-RAMP TO THE N2, LEFT INTO NEW UMGENI ROA HT INTO RANDLES ROAD, LEFT INTO AN ON-RAMPT O THE N3, AND PROCEED TO SOLDIERS WAY TAXI RANK, OR ALONG FIE ETNA LANE PROCEEDING TO WARWICK AVENUE/CANONGATE
		INANDA HIGHWAY, BACK INTO INAN		T INTO AN ON-RAMP TO THE N2, ALONG THE N2, LEFT INTO TH

		transport	GAZETTE
02		Department:	LGKZNG16-2024-JUL
		Transport	
1	State State	Province of KwaZulu-Nata	I REGION: ALL
12.4		00049193 - LINDELANI TO UMHLANGA	
	MPANGELE ROA INTO R102, LEFT INTO TANAGER ALTERNATE KWAMASHU HIG INTO M41, ALON DRIVE, TURN RI	AD, LEFT INTO MALANDELA ROAD, AL T INTO RINALDO ROAD, LEFT INTO UM WAY AND PROCEED TO AN APPROVI BHWAY (M25), LEFT INTO THE ON-RAM G M41, LEFT INTO UMHLANGA ROCK	ESCRIBED IN ABOVE, INTO NEWLANDS EXPRESS WAY, LEFT INTO MPANGELE ROAD, ALONG ONG MALANDELA ROAD, RIGHT INTO THE ON-RAMP TO KWAMASHU HIGHWAY (M25), ALONG M25 IHLANGA ROCKS DRIVE, ALONG UMHLANGA ROCKS DRIVE (M12), INTO LIGHTHOUSE ROAD, LEFT ED TAXI RANK ON TANAGER WAY DIRECT AND RETURN ALONG THE SAME ROUTE IN REVERSE IP TO THE NATIONAL ROUTE (N2), ALONG THE N2, LEFT INTO THE OFF-RAMP TO M41, RIGHT S DRIVE OFF-RAMP, TURN LEFT INTO UMHLANGA ROCKS DRIVE, ALONG UMHLANGA ROCKS INTO TANAGER WAY AND PROCEED TO THE APPROVED TAXI RANK ON TANAGER WAY DIRECT
12.5		00049172 - LINDELANI TO KWAMASHU	
	MPANGELE ROA		ETAILED ABOVE WITHIN LINDELANI AREA, INTO NEWLANDS EXPRESS WAY, LEFT INTO O PROCEED ALONG MALANDELA ROAD TO KWAMASHU MAIN / MALANDELA ROAD TAXI RANK AT IE SAME ROUTE IN REVERSE.
12.6	2206MK2206RK0	00049180 - LINDELANI TO PINETOWN.	
	ROAD (M19), ALC ESCOM ROAD, F	ONG M19,, TURN RIGHT INTO BLAIR A	BACK INTO INANDA ROAD (M21), RIGHT INTO THE ON-RAMP TO THE N2, RIGHT INTO UMGENI THOLL ROAD (M32), INTO SHEPSTONE ROAD (M32), OR LEFT INTO CHELSEA AVENUE. LEFT INTO IT INTO OLD MAIN ROAD, LEFT INTO CROMPTON ROAD, RIGHT INTO HILL STREET AND PROCEED
	INTO MALCOLM		AD, INTO RICHMOND ROAD, RIGHT INTO ALEXANDER ROAD, LEFT INTO ALBERT STREET, RIGHT ITO KYALAMI ROAD, RIGHT INTO HILLCLIMB ROAD, LEFT INTO TRAFFORD ROAD, RIGHT INTO ER ROAD DIRECT AND RETURN.
12.7	2206MK2206MK0	00049195 - DURBAN CBD TO LINDELA	VI
		LAKE ROAD, INTO INANDA ROAD (21)	STREET, INTO ALBERT STREET, INTO UMGENI ROAD (R102), INTO NORTH COAST ROAD, LEFT ALONG INANDA ROAD, INTO INANDA HIGHWAY AND CONTINUE AS PER THE RETURN ROUTES IN
12.8	2206MK21004R0	0049178 - LINDELANI TO DURBAN.	
	STREET, LEFT II STREET NO.106	NTO STREET NÒ.106604), RIGHT INTO 583, RIGHT INTO INGCEBO DRIVE, LE INTO NEWLANDS EXPRESS WAY, LE	LANI ON NEW ROAD, ALONG NEW ROAD, LEFT INTO VXAMU AVENUE, OR, (RIGHT INTO DUKUZA STREET NO.106487, ALONG STREET NO.106487, TURN RIGHT INTO STREET NO.106585, INTO FT INTO NEWLANDS EXPRESS WAY, RIGHT INTO KHANGELA STREET, ALONG KHANGELA T INTO CASTLEHILL DRIVE, LEFT INTO HILLDALE DRIVE, RIGHT INTO BRIARDALE DRIVE, RIGHT
	INTO AN UNNAM RETURN ALONG TURN RIGHT IN	MED ROAD TO THE QUARRY, ALONG THE SAME ROUTE TO NEWLANDS E TO NEWLANDS EXPRESS WAY, LEFT	ELANI ON NEW ROAD, ALONG NEW ROAD, LEFT INTO NEWLANDS EXPRESS WAY, TURN RIGHT HIS ROAD PASSING THE ROAD TO EMOLWENI CEMETRY, CONTINUE UNTIL THE QUARRY AND XPRESS WAY, TURN RIGHT INTO NEWLANDS EXPRESS WAY, TURN RIGHT INTO DUKUZA ROAD, NTO KHANGELA STREET, ALONG KHANGELA STREET, RIGHT INTO NEWLANDS EXPRESS WAY, DRIVE, RIGHT INTO BRIARDALE DRIVE, RIGHT INTO INANDA ROAD (M21).
	VXAMU AVENUE INTO INGCEBO I	E, RIGHT INTO STREET NO.106487. AL DRIVE, LEFT INTO NEWLANDS EXPRE	EET LINDELANI NEAR NEWLANDS EXPRESS WAY (DIRT ROAD), ALONG DUKUZA STREET, INTO DNG STREET NO.106487, TURN RIGHT INTO STREET NO.106588, INTO STREET NO.106588, RIGHT SS WAY, RIGHT INTO KHANGELA STREET, ALONG KHANGELA STREET, RIGHT INTO NEWLANDS INTO HILLDALE DRIVE, RIGHT INTO BRIARDALE DRIVE, RIGHT INTO INANDA ROAD (M21).
	N.B. ALL THE R	OUTES BELOW ORIGINATE FROM TH	ABOVE STARTING POINTS.
	RIGHT INTO NOI TO SOLDIERS W	RTH COAST ROAD, INTO UMGENI RO.	OAD (M21), INTO INANDA HIGHWAY, BACK INTO INANDA ROAD (M21), INTO SEA COW LAKE ROAD, AD (R102), INTO SOLDIERS WAY, RIGHT INTO PINE STREET INTO FIELD STREET AND PROCEED FIT INTO LEOPOLD STREET, RIGHT INTO WARWICK AVENUE, LEFT INTO ETNA LANE DAD TAXI RANK.
			NY, BACK INTO INANDA ROAD (M21), RIGHT INTO AN ON-RAMP TO THE N2, LEFT INTO NEW E ROAD (M10), INTO BRICKFIELD ROAD, RIGHT INTO RANDLES ROAD, LEFT INTO AN ON-RAMP.
12.9	2206MK2206M10	00049179 - LINDELANI TO POINT	
	INTO UMGENI R STREET, LEFT II SOLDIERS WAY AVENUE/CANON	OAD, LEFT INTO ARGYLE ROAD, RIGI NTO ORDINANCE ROAD, LEFT INTO S TAXI RANK, OR, LEFT INTO LEOPOLE IGATE TAXI RANK.	BACK INTO INANDA ROAD (M21), INTO SEA COW LAKE ROAD, RIGHT ITNO NORTH COAST ROAD, IT INTO BRICKHILL ROAD, INTO POINT ROAD, RIGHT INTO BAY TERRACE, RIGHT INTO STANGER OLDIERS WAY, RIGHT INTO QUEEN STREET, RIGHT INTO FIELD STREET, AND PROCEED TO STREET, RIGHT INTO WARWICK AVENUE, LEFT INTO ETNA LANE AND PROCEED TO WARWICK
12.10	2206MK2206S90	0049181 - LINDELANI TO KWAMASHU	STATION -TOWN CENTRE.
	INTO MALANDEL		ELANI AREA (A, B OR C), INTO NEWLANDS EXPRESS WAY, LEFT INTO MPANGELE ROAD, LEFT ANDELA ROAD TO KWAMASHU MAIN / MALANDELA ROAD TAXI RANK AT THE TOWN CENTRE EVERSE.
12.11		0049183 - LINDELANI TO UMHLANGA	
	LEFT INTO MALA	ANDELA ROAD, ALONG MALANDELA F	VE, INTO NEWLANDE EXPRESS WAY, LEFT INTO MPANGELE ROAD, ALONG MPANGELE ROAD, IOAD, RIGHT INTO THE ON-RAMP TO KWAMASHU HIGHWAY (M25), ALONG M25 INTO R102, LEFT DRIVE (M12), INTO LIGHTHOUSE ROAD TO AN APPROVED TAXI RANK ON TANAGER WAY.
	ALTERNATIVE R	IOUTE.	
	RIGHT ITNO M41 ROCKS DRIVE, 1	1, ALONG M41, LEFT INTO UMHLANGA	N-RAMP TO THE NATIONAL ROUTE (N2), ALONG THE N2, LEFT INTO THE OFF-RAMP TO M41, ROCKS DRIVE OFF-RAMP, TURN LEFT INTO UMHLANGA ROCKS DRIVE, ALONG UMHLANGA D, LEFT INTO TANAGER WAY AND PROCEED TO THE END POINT ON TANAGER WAY DIRECT AND

	transport Department: Transport Province of KwaZulu-Natal	GAZETTE LGKZNG16-2024-JUL REGION: ALL	
12.12	2206MK2206SA00049192 - FORWARD ROUTE 3. LINDELANI TO PHOENIX TAXI RANK FROM LINDELANI TAXI RANK ON DUKUZA STREET, ALONG DUKUZA STREET, INTO VXAM ITHENDELA DRIVE, LEFT INTO NTUZUMA ACCESS ROAD, INTO INDUSTRIAL PARK ROAD, STREET, LEFT AND PROCEED TO PHOENIX TAXI RANK DIRECT AND RETURN ALONG TH	LEFT ONTO PHOENIX HIGHWAY, RIGHT INTO PARTHENON	
12.13	21004R2206MK00049186 - DURBAN METRO TO LINDELANI 7.1. DURBAN TO LINDELANI FROM CANONGATE ROAD / WARWICK AVENUE TAXI RANK. RIGHT INTO ETNA LANE, LEFT INTO WARWICK AVENUE, RIGHT INTO ALICE STREET, LEFT INTO ALBERT STREET, INTO UMGENI ROAD, ALONG UMGENI ROAD, INTO NORTH COAST ROAD, LEFT INTO SEA COW LAKE ROAD, INTO INANDA ROAD (M21), INTO INANDA HIGHWAY, LEFT INTO NEWLANDS WEST DRIVE, ALONG NEWLANDS WEST DRIVE, RIGHT INTO CASTLEFILL DRIVE, LEFT INTO NEWLANDS EXPRESS WAY AND PROCEED TO LINDELANI USING EITHER ROUTE 1.1,1.2,OR 1.3 ABOVE IN REVERSE DIRECTION.		
	7.2 ALTERNATIVELY. INANDA ROAD (M21), LEFT INTO BRIADALE DRIVE, LEFT INTO HILLDALE DRIVE, RIGHT IN WAY AND PROVED TO LINDELANI USING ANY OF ROUTES 1.1, 1.2 OR 1.3 IN REVERSE.	NTO CASTLEHILL DRIVE, RIGHT INTO NEWLANDS EXPRESS	
12.14	239J992206MK00049187 - WARWICK AVENUE TO LINDELANI 7.3 FROM CANONGATE ROAD / WARWICK AVENUE TAXI RANK. RIGHT INTO ETNA LANE, LEFT INTO WARWICK AVENUE, RIGHT INTO ALICE STREET, RIG INTO LEOPOLD STREET, INTO CANONGATE ROAD, INTO THE WESTERN FREEWAY (N3), THE OFF-RAMP TO INANDA ROAD, LEFT INTO INANDA ROAD (M21, INTO INANDA HIGHW/ ALTERNATIVE ROUTE 7.2 ABOVE.	INTO THE ON- RAMP TO THE N2, ALONG THE N2, LEFT INTO	
12.15	239J2Q2206MK00049188 - SOLDIERS WAY (DURBAN CBD) TO LINDELANI FROM SOLDIERS WAY TAXI RANK, RIGHT INTO FIELD STREET, INTO ALBERT STREET, IN INTO SEA COW LAKE ROAD, INTO INANDA ROAD (M21), ALONG INANDA ROAD, INTO INAN IN 1A OR 1C ABOVE. ALTERNATIVELY. FROM SOLDIERS WAY TAXI RANK, RIGHT INTO FIELD STREET, LEFT INTO LEOPOLD STR INTO THE N3, WESTBOUND, ALONG THE N3, INTO THE ON-RAMP TO THE N2, ALONG THE ROAD (M21), INTO INANDA HIGHWAY AND CONTINUE AS PER ANY OF THE ABOVE ROUT	NDA HIGHWAY AND CONTÍNUE AS PER THE RETURN ROUTES IEET, ALONG LEOPOLD STREET, INTO CANONGATE ROAD, E N2, LEFT INTO INANDA ROAD OFF-RAMP, LEFT INTO INANDA	

		transport Department: Transport Province of KwaZulu-Natal		GAZETTE LGKZNG16-2024-JUL REGION: ALL
1)	Application Num	ber: APP0179180	2)	Gazette Number: LGKZNG16-2024-JUL
3)	Applicant: XJ BH ID NO. 70012754 Association: LIN		4)	Applicant Address: 19 HORTOR DRIVE CRESTHOLME 3610
5)	Existing Licence ID NO. 79112305	e Holder: TP BHENGU 58083	6)	Existing Licence Holder Address: 33 EARLSFIELD DRIVE NEWLANDS WEST 4037
7)	Type of applicat	ion: NORMAL TRANSFER	8)	Operating Licence Number: LGKZN1403000646
9)	Vehicle Type: M	INIBUS	10)	1 X 15 (SEATED) + 0 (STANDING)
11)	Region: GREAT	ER NORTH		
12.1	N.B. ALL THE RC FORWARD ROU INANDA ROAD (N UMGENI ROAD, 1	121), INTO INANDA HIGHWAY, BACK INTO INANDA F NTO SOLDIERS WAY, RIGHT INTO FIELD STREET A	ROAD (M21) INTO	S. A, B OR C. SEA COW LAKE ROAD, RIGHT INTO NORTH COAST ROAD, INTO SOLDIERS WAY TAXI RANK, OR ALONG FIELD STREET, LEFT INTO EDING TO WARWICK AVENUE/CANONGATE ROAD TAXI RANK.
12.2	21004R21004R00049190 - DURBAN METRO TO DURBAN METRO ALTERNATIVELY FROM SOLDIERS WAY TAXI RANK, RIGHT INTO FIELD STREET, LEFT INTO LEOPOLD STREET, ALONG LEOPOLD STREET, INTO CANNONGATE ROAD, INTO THE N3, WESTBOUND, ALONG THE N3, INTO THE ON- RAMP TO THE N2, ALONG THE N2, LEFT INTO INANDA ROAD OFF RAMP, LEFT INTO INANDA ROAD (M21), INTO INANDA HIGHWAY AND CONTINUE AS PER ANY OF THE ABOVE ROUTES.			
12.3	INANDA ROAD (M UMGENI ROAD(F INTO STANGER PROCEED TO SO	R102), LEFT INTO ARGYLE ROAD, RIGHT INTO BRICI STREET, LEFT INTO ORDNANCE ROAD, LEFT INTO	KHILL ROAD, INT SOLDIERS WAY,	D SEA COW LAKE ROAD, RIGHT INTO NORTH COAST ROAD, INTO D POINT, INTO POINT ROAD, RIGHT INTO BAY TERRACE, RIGHT RIGHT INTO QUEEN STREET, RIGHT INTO FIELD STREET, AND INTO WARWICK AVENUE, LEFT INTO ETNA LANE AND PROCEED TO

		transport Department: Transport Province of KwaZulu-Natal	GAZETTE LGKZNG16-2024-JUL REGION: ALL
2.4	FORWARD ROU FROM AN INFOI INTO STREET N NO.106583, RIG	RMAL RANK (KWANDLANZI) ON NEW ROAD, ALONO IO.106604), RIGHT INTO STREET NO.106487, ALONO HT INTO INGCEBO DRIVE, LEFT INTO NEWLANDS F	3 NEW ROAD, LEFT INTO VXAMU AVENUE, OR, (RIGHT INTO DUKUZA STREET, LEFT 3 STREET NO.106487, TURN RIGHT INTO STREET NO.106585, INTO STREET EXPRESS WAY, RIGHT INTO KHANGELA STREET, ALONG KHANGELA STREET, RIGHT LEFT INTO HILLDALE DRIVE, RIGHT INTO BRIARDALE DRIVE, RIGHT INTO INANDA
	INTO AN UNNAM RETURN ALONO TURN RIGHT IN	MED ROAD TO THE QUARRY, ALONG THIS ROAD P G THE SAME ROUTE TO NEWLANDS EXPRESS WAY TO NEWLANDS EXPRESS WAY, LEFT INTO KHANG	V ROAD, ALONG NEW ROAD, LEFT INTO NEWLANDS EXPRESS WAY, TURN RIGHT ASSING THE ROAD TO EMOLWENI CEMETERY, CONTINUE UNTIL THE QUARRY AND Y, TURN RIGHT INTO NEWLANDS EXPRESS WAY, TURN RIGHT INTO DUKUZA ROAD, ELA STREET, ALONG KHANGELA STREET, RIGHT INTO NEWLANDS EXPRESS WAY, T INTO BRIADALE DRIVE, RIGHT INTO INANDA ROAD (M21).
	STREET, INTO N 106583, RIGHT I INTO NEWLAND ROAD (21).	VXAMU AVENUE, RIGHT INTO STREET NO 106487, / INTO INGCEBO DRIVE, LEFT INTO NEWLANDS EXP IS EXPRESS WAY, LEFT INTO CASTLEHILL DRIVE,	TREET LINDELANI NEAR NEWLANDS EXPRESS WAY (DIRT ROAD), ALONG DUKUZA ALONG STREET NO 106487, TURN RIGHT INTO STREET NO 106585, INTO STREET NO RESS WAY, RIGHT INTO KHANGELA STREET, ALONG KHANGELA STREET, RIGHT LEFT INTO HILLDALE DRIVE, RIGHT INTO BRIADALE DRIVE, RIGHT INTO INANDA
	ALTERNATE RC 1.4. FORWARD INANDA ROAD (UMGENI ROAD	ROUTE (M21), INTO INANDA HIGHWAY, BACK INTO INANDA (R102), INTO SOLDIERS WAY TAXIRANK, OR FIELD	ROAD (M21), INTO SEA COWALAKE ROAD, RIGHT INTO NORTH COAST ROAD, INTO STREET, LEFT INTO LEOPOLD STREET, RIGHT INTO WARWICK AVENUE, LEFT INTO
	1.5 FORWARD F INANDA ROAD ((M19), ALONG M EASTBOUND, A	(M21), INTO INANDA HIGHWAY, BACK INTO INANDA M9, RIGHT INTO ALPINE ROAD (M10), INTO BRICKF LONG THE N3, INTO COMMERCIAL RAO, LEFT INTO	DAD TAXI RANK. ROAD (M21), RIGHT INTO AN ON RAMP TO THE N2, LEFT INTO NEW UMGENI ROAD TIELD ROAD, RIGHT INTO RANDLES ROAD, LEFT INTO AN ON RAMP TO THE N3, D FIELD STREET, AND PROCEED TO SOLDIERS WAY TAXI RANK, OR ALONG FIELD TENUE, LEFT INTO ETNA AND PROCEED TO WARWICK AVENUE/CANONGATE ROAD
	OFF-RAMP, ALC INTO LEOPOLD RANK.	(21), INTO INANDA HIGHWAY, BACK INTO INANDA F ONG THE N3, INTO COMMERCIAL ROAD, LEFT INTO	ROAD (M21), RIGHT INTO THE ON RAMP TO THE N2, ALONG THE N2, LEFT INTO N3 FIELD STREET AND PROCEED TO SOLDIERS WAY, OR ALONG FIELD STREET, LEFT TO ETNA LANE AND PROCEED TO WARWICK AVENUE/CANONGATE ROAD TAXI IE ABOVE ROUTES. A, B OR C.
	UMGENI ROAD,	(M21), INTO INANDA HIGHWAY, BACK INTO INANDA INTO SOLDIERS WAY, RIGHT INTO FIELD STREET	ROAD (M21) INTO SEA COW LAKE ROAD, RIGHT INTO NORTH COAST ROAD, INTO AND PROCEED TO SOLDIERS WAY TAXI RANK, OR ALONG FIELD STREET, LEFT INTO INA LANE PROCEEDING TO WARWICK AVENUE/CANONGATE ROAD TAXI RANK. A, B
	(M19), ALONG M EASTBOUND, A STREET, LEFT I ROAD TAXI RAN FORWARD ROU	(M21) INTO INANDA HIGHWAY, BACK INTO INANDA (19, RIGHT INTO ALPINE ROAD (M10), INTO BRICKI LONG THE NS, INTO COMMERCIAL ROAD, LEFT INT NTO LEOPOLD STREET, RIGHT INTO WARWICK A' IK. JTE 1C	ROAD (M21), RIGHT INTO AN ON-RAMP TO THE N2, LEFT INTO NEW UMGENI ROAD FIELAD ROAD, RIGHT INTO RANDLES ROAD, LEFT INTO AN ON-RAMPT O THE N3, TO FIELD STREET AND PROCEED TO SOLDIERS WAY TAXI RANK, OR ALONG FIELD VENUE, LEFT INTO ETNA LANE PROCEEDING TO WARWICK AVENUE/CANONGATE
	N3 OFF-RAMP,	ALONG THE N3, INTO COMMERCIAL ROAD, LEFT IN	ROAD (M21), RIGHT INTO AN ON-RAMP TO THE N2, ALONG THE N2, LEFT INTO THE ITO FIELD STREET AND PROCEED TO SOLDIERS WAY, OR. ALONG FIELD STREET, :FT INTO ETNA LANE AND PROCEED TO WARWICK AVENUE/ CANONGATE ROAD TAX
2.5		00049193 - LINDELANI TO UMHLANGA ROCKS NI TAXI RANK, ALONG THE ROUTES DESCRIBED IN	ABOVE, INTO NEWLANDS EXPRESS WAY, LEFT INTO MPANGELE ROAD, ALONG
	MPANGELE RO. INTO R102, LEF INTO TANAGER ALTERNATE KWAMASHU HIO	AD, LEFT INTO MALANDELA ROAD, ALONG MALAN T INTO RINALDO ROAD, LEFT INTO UMHLANGA RC WAY AND PROCEED TO AN APPROVED TAXI RAN GHWAY (M25), LEFT INTO THE ON-RAMP TO THE N.	DELA ROAD, RIGHT INTO THE ON-RAMP TO KWAMASHU HIGHWAY (M25), ALONG M25 ICKS DRIVE, ALONG UMHLANGA ROCKS DRIVE (M12), INTO LIGHTHOUSE ROAD, LEFT K ON TANAGER WAY DIRECT AND RETURN ALONG THE SAME ROUTE IN REVERSE ATIONAL ROUTE (N2), ALONG THE N2, LEFT INTO THE OFF-RAMP TO M41, RIGHT
	DRIVE, TURN R	NG M41, LEFT INTO UMHLANGA ROCKS DRIVE OFF IGHT INTO LIGHTHOUSE ROAD, LEFT INTO TANAG LONG THE SAME ROUTE IN REVERSE.	-RAMP, TURN LEFT INTO UMHLANGA ROCKS DRIVE, ALONG UMHLANGA ROCKS ER WAY AND PROCEED TO THE APPROVED TAXI RANK ON TANAGER WAY DIRECT
2.6	FROM LINDELA		TOWN CENTRE. IVE WITHIN LINDELANI AREA, INTO NEWLANDS EXPRESS WAY, LEFT INTO ALONG MALANDELA ROAD TO KWAMASHU MAIN / MALANDELA ROAD TAXI RANK AT
2.7		NTRE DIRECT AND RETURN ALONG THE SAME ROU 00049180 - LINDELANI TO PINETOWN.	JTE IN REVERSE.
	ROAD (M19), AL ESCOM ROAD,	ONG M19,, TURN RIGHT INTO BLAIR ATHOLL ROAD	INANDA ROAD (M21), RIGHT INTO THE ON-RAMP TO THE N2, RIGHT INTO UMGENI) (M32), INTO SHEPSTONE ROAD (M32), OR LEFT INTO CHELSEA AVENUE. LEFT INTO MAIN ROAD, LEFT INTO CROMPTON ROAD, RIGHT INTO HILL STREET AND PROCEED
	INTO MALCOLM		HMOND ROAD, RIGHT INTO ALEXANDER ROAD, LEFT INTO ALBERT STREET, RIGHT I ROAD, RIGHT INTO HILLCLIMB ROAD, LEFT INTO TRAFFORD ROAD, RIGHT INTO RECT AND RETURN.
2.8		00049195 - DURBAN CBD TO LINDELANI IS WAY TAXI RANK, RIGHT INTO FIELD STREET, IN	TO ALBERT STREET, INTO UMGENI ROAD (R102), INTO NORTH COAST ROAD, LEFT

	1			
		transport		GAZETTE
- Ga		Department:		LGKZNG16-2024-JUL
		Transport Province of KwaZulu-Natal		REGION: ALL
المعا				
12.9		00049178 - LINDELANI TO DURBAN.	NI ON NEW ROAD, ALONG NEW ROAD, LEFT INT	
	STREET, LEFT I STREET NO.106	NTO STREET NO.106604), RIGHT INTO ST 583, RIGHT INTO INGCEBO DRIVE, LEFT INTO NEWLANDS EXPRESS WAY, LEFT I	REET NO. 106487, ALONG STREET NO. 106487, 1 REET NO. 106487, ALONG STREET NO. 106487, 1 NTO NEWLANDS EXPRESS WAY, RIGHT INTO K NTO CASTLEHILL DRIVE, LEFT INTO HILLDALE	URN RIGHT INTO STREET NO.106585, INTO KHANGELA STREET, ALONG KHANGELA
	INTO AN UNNAM RETURN ALONG TURN RIGHT IN	MED ROAD TO THE QUARRY, ALONG THIS THE SAME ROUTE TO NEWLANDS EXPI TO NEWLANDS EXPRESS WAY, LEFT INT	NI ON NEW ROAD, ALONG NEW ROAD, LEFT IN 5 ROAD PASSING THE ROAD TO EMOLWENI CE RESS WAY, TURN RIGHT INTO NEWLANDS EXPI O KHANGELA STREET, ALONG KHANGELA STR VE, RIGHT INTO BRIARDALE DRIVE, RIGHT INTO	METRY, CONTINUE UNTIL THE QUARRY AND RESS WAY, TURN RIGHT INTO DUKUZA ROAD, EET, RIGHT INTO NEWLANDS EXPRESS WAY,
	VXAMU AVENUE INTO INGCEBO	E, RIGHT INTO STREET NO.106487. ALON DRIVE, LEFT INTO NEWLANDS EXPRESS	T LINDELANI NEAR NEWLANDS EXPRESS WAY 3 STREET NO.106487, TURN RIGHT INTO STREI WAY, RIGHT INTO KHANGELA STREET, ALONG O HILLDALE DRIVE, RIGHT INTO BRIARDALE DI	ÈT NO.106585, INTO STREET NO.106583, RIGHT KHANGELA STREET, RIGHT INTO NEWLANDS
	N.B. ALL THE R	OUTES BELOW ORIGINATE FROM THE AI	BOVE STARTING POINTS.	
	RIGHT INTO NO TO SOLDIERS W	RTH COAST ROAD, INTO UMGENI ROAD	R102), INTO SOLDIERS WAY, RIGHT INTO PINE INTO LEOPOLD STREET, RIGHT INTO WARWIC	IANDA ROAD (M21), INTO SEA COW LAKE ROAD, STREET INTO FIELD STREET AND PROCEED K AVENUE, LEFT INTO ETNA LANE
			BACK INTO INANDA ROAD (M21), RIGHT INTO A IOAD (M10), INTO BRICKFIELD ROAD, RIGHT INT	
12.10	2206MK2206M10	00049179 - LINDELANI TO POINT		
	INTO UMGENI R STREET, LEFT I SOLDIERS WAY	OAD, LEFT INTO ARGYLE ROAD, RIGHT I NTO ORDINANCE ROAD, LEFT INTO SOLI	CK INTO INANDA ROAD (M21), INTO SEA COW L NTO BRICKHILL ROAD, INTO POINT ROAD, RIGH DIERS WAY, RIGHT INTO QUEEN STREET, RIGH REET, RIGHT INTO WARWICK AVENUE, LEFT IN	IT INTO BAY TERRACE, RIGHT INTO STANGER T INTO FIELD STREET, AND PROCEED TO
12.11	2206MK2206S90	00049181 - LINDELANI TO KWAMASHU STA	ATION -TOWN CENTRE.	
	INTO MALANDE		ANI AREA (A, B OR C), INTO NEWLANDS EXPRES DELA ROAD TO KWAMASHU MAIN / MALANDELA ERSE.	
12.12	2206MK2206U80	00049183 - LINDELANI TO UMHLANGA RO	CKS	
	LEFT INTO MAL	ANDELA ROAD, ALONG MALANDELA ROA	INTO NEWLANDE EXPRESS WAY, LEFT INTO M D, RIGHT INTO THE ON-RAMP TO KWAMASHU I IVE (M12), INTO LIGHTHOUSE ROAD TO AN APP	HIGHWAY (M25), ALONG M25 INTO R102, LEFT
	ALTERNATIVE F	ROUTE.		
	RIGHT ITNO M4 ROCKS DRIVE,	1, ALONG M41, LEFT INTO UMHLANGA RC	RAMP TO THE NATIONAL ROUTE (N2), ALONG T ICKS DRIVE OFF-RAMP, TURN LEFT INTO UMHI EFT INTO TANAGER WAY AND PROCEED TO T	
12.13	3. LINDELANI TO FROM LINDELAI ITHENDELE DRI	VE, LEFT INTO NTUZUMA ACCESS ROAD	IG DUKUZA STREET, INTO VXAMU DRIVE, RIGH , INTO INDUSTRIAL PARK ROAD, LEFT ONTO PH IRECT AND RETURN ALONG THE SAME ROUTE	IOENIX HIGHWAY, RIGHT INTO PARTHENON
12.14	21004R2206MK0	00049186 - DURBAN METRO TO LINDELAN	1	
		LINDELANI FROM CANONGATE ROAD /		
	UMGENI ROAD, NEWLANDS WE	INTO NORTH COAST ROAD, LEFT INTO S	RIGHT INTO ALICE STREET, LEFT INTO ALBER EA COW LAKE ROAD, INTO INANDA ROAD (M21 VE, RIGHT INTO CASTLEHILL DRIVE, LEFT INTO N REVERSE DIRECTION.	
	7.2 ALTERNATI	VELY.		
		(M21), LEFT INTO BRIADALE DRIVE, LEFT (ED TO LINDELANI USING ANY OF ROUTE	INTO HILLDALE DRIVE, RIGHT INTO CASTLEHIL S 1.1, 1.2 OR 1.3 IN REVERSE.	L DRIVE, RIGHT INTO NEWLANDS EXPRESS
12.15		0049187 - WARWICK AVENUE TO LINDEL		
		NGATE ROAD / WARWICK AVENUE TAXI		
	INTO LEOPOLD THE OFF-RAMP	STREET, INTO CANONGATE ROAD, INTO	RIGHT INTO ALICE STREET, RIGHT INTO ALICE THE WESTERN FREEWAY (N3), INTO THE ON- I DAD (M21, INTO INANDA HIGHWAY, AND PROCE	RAMP TO THE N2, ALONG THE N2, LEFT INTO

		transport Department: Transport Province of KwaZulu-Natal	GAZETTE LGKZNG16-2024-JUL REGION: ALL
12.16	239J2Q2206MK0	0049188 - SOLDIERS WAY (DURBAN CBD) TO L	NDELANI
	FROM SOLDIERS WAY TAXI RANK, RIGHT INTO FIELD STREET, INTO ALBERT STREET, INTO UMGENI ROAD (R102), INTO NORTH COAST ROAD, LEFT INTO SEA COW LAKE ROAD, INTO INANDA ROAD (M21), ALONG INANDA ROAD, INTO INANDA HIGHWAY AND CONTINUE AS PER THE RETURN ROUTES IN 1A OR 1C ABOVE.		
	ALTERNATIVEL	Υ.	
	INTO THE N3, W		LEFT INTO LEOPOLD STREET, ALONG LEOPOLD STREET, INTO CANONGATE ROAD, IP TO THE N2, ALONG THE N2, LEFT INTO INANDA ROAD OFF-RAMP, LEFT INTO INANDA NY OF THE ABOVE ROUTES.
12.17	2206MK2209WC0	00049194 - LINDELANI TO ISIPINGO	
	HIGHWAY, INTO RAMP, TURN RIC	INANDA ROAD, TURN RIGHT INTO THE N2 ON- GHT INTO PROSPECTON ROAD (R102), ALONG	DELANI AS PER 3,4 AND 5 DESCRIBED ABOVE, INTO INANDA ROAD (M21), INTO INANDA RAMP, INTO THE N2, ALONG THE N2, TURN LEFT INTO PROSPECTON/ISIPINGO OFF- PROSPECTON ROAD, TURN LEFT INTO OLD SOUTH COAST ROAD AND PROCEED TO ISTRICT DIRECT AND RETURN ALONG THE SAME ROUTE IN REVERSE.

		transport Department: Transport Province of KwaZulu-Natal		GAZETTE LGKZNG16-2024-JUL REGION: ALL
1)	Application Nun	iber: APP0179185	2)	Gazette Number: LGKZNG16-2024-JUL
3)	Applicant: XJ BI ID NO. 70012754 Association: LIN		4)	Applicant Address: 19 HORTOR DRIVE CRESTHOLME 3610
5)	Existing Licence ID NO. 79112305	e Holder: TP BHENGU 58083	6)	Existing Licence Holder Address: 33 EARLSFIELD DRIVE NEWLANDS WEST 4037
7)	Type of applicat	ion: NORMAL TRANSFER	8)	Operating Licence Number: LGKZN1403000649
9)	Vehicle Type: M	INIBUS	10)	1 X 15 (SEATED) + 0 (STANDING)
11)	Region: GREAT	ER NORTH		
12.1	N.B. ALL THE RC FORWARD ROU INANDA ROAD (I UMGENI ROAD,	M21), INTO INANDA HIGHWAY, BACK INTO INANDA INTO SOLDIERS WAY, RIGHT INTO FIELD STREET	ROAD (M21) INTO AND PROCEED TO	SEA COW LAKE ROAD, RIGHT INTO NORTH COAST ROAD, INTO SOLDIERS WAY TAXI RANK, OR ALONG FIELD STREET, LEFT INTO
12.2		ET, RIGHT INTO WARWICK AVENUE, LEFT INTO ET 0049190 - DUBBAN METRO TO DUBBAN METRO	NA LANE PROCEE	DING TO WARWICK AVENUE/CANONGATE ROAD TAXI RANK.
12.2	ALTERNATIVELY FROM SOLDIERS INTO THE N3, W	, S WAY TAXI RANK, RIGHT INTO FIELD STREET, LE	TO THE N2, ALON	STREET, ALONG LEOPOLD STREET, INTO CANNONGATE ROAD, 3 THE N2, LEFT INTO INANDA ROAD OFF RAMP, LEFT INTO INANDA OUTES.
12.3	INANDA ROAD (I UMGENI ROAD(F INTO STANGER PROCEED TO SO	R102), LEFT INTO ARGYLE ROAD, RIGHT INTO BRIG STREET, LEFT INTO ORDNANCE ROAD, LEFT INTO	CKHILL ROAD, INT SOLDIERS WAY,	D SEA COW LAKE ROAD, RIGHT INTO NORTH COAST ROAD, INTO D POINT, INTO POINT ROAD, RIGHT INTO BAY TERRACE, RIGHT RIGHT INTO QUEEN STREET, RIGHT INTO FIELD STREET, AND INTO WARWICK AVENUE, LEFT INTO ETNA LANE AND PROCEED TO

		transport Department: Transport Province of KwaZulu-Natal	GAZETTE LGKZNG16-2024-JUL REGION: ALL
12.4	FORWARD ROU FROM AN INFOI INTO STREET N NO.106583, RIG	RMAL RANK (KWANDLANZI) ON NEW ROAD, ALC IO.106604), RIGHT INTO STREET NO.106487, ALC HT INTO INGCEBO DRIVE, LEFT INTO NEWLAND	NG NEW ROAD, LEFT INTO VXAMU AVENUE, OR, (RIGHT INTO DUKUZA STREET, LEFT NG STREET NO.106487, TURN RIGHT INTO STREET NO.106585, INTO STREET S EXPRESS WAY, RIGHT INTO KHANGELA STREET, ALONG KHANGELA STREET, RIGHT E, LEFT INTO HILLDALE DRIVE, RIGHT INTO BRIARDALE DRIVE, RIGHT INTO INANDA
	INTO AN UNNAM RETURN ALONO TURN RIGHT IN	MED ROAD TO THE QUARRY, ALONG THIS ROAD G THE SAME ROUTE TO NEWLANDS EXPRESS W TO NEWLANDS EXPRESS WAY, LEFT INTO KHAI	EW ROAD, ALONG NEW ROAD, LEFT INTO NEWLANDS EXPRESS WAY, TURN RIGHT PASSING THE ROAD TO EMOLWENI CEMETERY, CONTINUE UNTIL THE QUARRY AND /AY, TURN RIGHT INTO NEWLANDS EXPRESS WAY, TURN RIGHT INTO DUKUZA ROAD, IGELA STREET, ALONG KHANGELA STREET, RIGHT INTO NEWLANDS EXPRESS WAY, BHT INTO BRIADALE DRIVE, RIGHT INTO INANDA ROAD (M21).
	STREET, INTO N 106583, RIGHT I INTO NEWLAND ROAD (21).	VXAMU AVENUE, RIGHT INTO STREET NO 10648 INTO INGCEBO DRIVE, LEFT INTO NEWLANDS E	A STREET LINDELANI NEAR NEWLANDS EXPRESS WAY (DIRT ROAD), ALONG DUKUZA 7, ALONG STREET NO 106487, TURN RIGHT INTO STREET NO 106585, INTO STREET NO KPRESS WAY, RIGHT INTO KHANGELA STREET, ALONG KHANGELA STREET, RIGHT E, LEFT INTO HILLDALE DRIVE, RIGHT INTO BRIADALE DRIVE, RIGHT INTO INANDA ARTING POINTS
			An TING FOINTS.
	UMGENI ROAD	ROUTE (M21), INTO INANDA HIGHWAY, BACK INTO INAN	DA ROAD (M21), INTO SEA COWALAKE ROAD, RIGHT INTO NORTH COAST ROAD, INTO LD STREET, LEFT INTO LEOPOLD STREET, RIGHT INTO WARWICK AVENUE, LEFT INTO ROAD TAXI RANK.
	(M19), ALONG M EASTBOUND, A	(M21), INTO INANDA HIGHWAY, BACK INTO INAN M19, RIGHT INTO ALPINE ROAD (M10), INTO BRIC LONG THE N3, INTO COMMERCIAL RAO, LEFT IN	DA ROAD (M21), RIGHT INTO AN ON RAMP TO THE N2, LEFT INTO NEW UMGENI ROAD KFIELD ROAD, RIGHT INTO RANDLES ROAD, LEFT INTO AN ON RAMP TO THE N3, ITO FIELD STREET, AND PROCEED TO SOLDIERS WAY TAXI RANK, OR ALONG FIELD AVENUE, LEFT INTO ETNA AND PROCEED TO WARWICK AVENUE/CANONGATE ROAD
	OFF-RAMP, ALC INTO LEOPOLD RANK.	(21), INTO INANDA HIGHWAY, BACK INTO INAND/ ONG THE N3, INTO COMMERCIAL ROAD, LEFT IN	A ROAD (M21), RIGHT INTO THE ON RAMP TO THE N2, ALONG THE N2, LEFT INTO N3 TO FIELD STREET AND PROCEED TO SOLDIERS WAY, OR ALONG FIELD STREET, LEFT INTO ETNA LANE AND PROCEED TO WARWICK AVENUE/CANONGATE ROAD TAXI THE ABOVE ROUTES. A, B OR C.
	UMGENI ROAD, LEOPOLD STRE OR C.	(M21), INTO INANDA HIGHWAY, BACK INTO INAN INTO SOLDIERS WAY, RIGHT INTO FIELD STREI EET, RIGHT INTO WARWICK AVENUE, LEFT INTO	DA ROAD (M21) INTO SEA COW LAKE ROAD, RIGHT INTO NORTH COAST ROAD, INTO ET AND PROCEED TO SOLDIERS WAY TAXI RANK, OR ALONG FIELD STREET, LEFT INTO ETNA LANE PROCEEDING TO WARWICK AVENUE/CANONGATE ROAD TAXI RANK. A, B
	(M19), ALONG M EASTBOUND, A	(M21) INTO INANDA HIGHWAY, BACK INTO INAND (119, RIGHT INTO ALPINE ROAD (M10), INTO BRIG LONG THE N5, INTO COMMERCIAL ROAD, LEFT NTO LEOPOLD STREET, RIGHT INTO WARWICK K.	DA ROAD (M21), RIGHT INTO AN ON-RAMP TO THE N2, LEFT INTO NEW UMGENI ROAD CKFIELAD ROAD, RIGHT INTO RANDLES ROAD, LEFT INTO AN ON-RAMPT O THE N3, INTO FIELD STREET AND PROCEED TO SOLDIERS WAY TAXI RANK, OR ALONG FIELD AVENUE, LEFT INTO ETNA LANE PROCEEDING TO WARWICK AVENUE/CANONGATE
	INANDA ROAD (N3 OFF-RAMP,	(M21) INTO INANDA HIGHWAY, BACK INTO INANE ALONG THE N3, INTO COMMERCIAL ROAD, LEFT	DA ROAD (M21), RIGHT INTO AN ON-RAMP TO THE N2, ALONG THE N2, LEFT INTO THE INTO FIELD STREET AND PROCEED TO SOLDIERS WAY, OR. ALONG FIELD STREET, LEFT INTO ETNA LANE AND PROCEED TO WARWICK AVENUE/ CANONGATE ROAD TAXI
12.5	2206MK2206U80	00049193 - LINDELANI TO UMHLANGA ROCKS	
	MPANGELE RO INTO R102, LEF INTO TANAGER ALTERNATE	AD, LEFT INTÓ MALANDELA ROAD, ALONG MALA T INTO RINALDO ROAD, LEFT INTO UMHLANGA WAY AND PROCEED TO AN APPROVED TAXI R/	N ABOVE, INTO NEWLANDS EXPRESS WAY, LEFT INTO MPANGELE ROAD, ALONG INDELA ROAD, RIGHT INTO THE ON-RAMP TO KWAMASHU HIGHWAY (M25), ALONG M25 ROCKS DRIVE, ALONG UMHLANGA ROCKS DRIVE (M12), INTO LIGHTHOUSE ROAD, LEFT INK ON TANAGER WAY DIRECT AND RETURN ALONG THE SAME ROUTE IN REVERSE
	INTO M41, ALON DRIVE, TURN R AND RETURN A	NG M41, LEFT INTO UMHLANGA ROCKS DRIVE O IGHT INTO LIGHTHOUSE ROAD, LEFT INTO TAN/ LONG THE SAME ROUTE IN REVERSE.	NATIONAL ROUTE (N2), ALONG THE N2, LEFT INTO THE OFF-RAMP TO M41, RIGHT FF-RAMP, TURN LEFT INTO UMHLANGA ROCKS DRIVE, ALONG UMHLANGA ROCKS GER WAY AND PROCEED TO THE APPROVED TAXI RANK ON TANAGER WAY DIRECT
12.6	FROM LINDELA		– TOWN CENTRE. BOVE WITHIN LINDELANI AREA, INTO NEWLANDS EXPRESS WAY, LEFT INTO D ALONG MALANDELA ROAD TO KWAMASHU MAIN / MALANDELA ROAD TAXI RANK AT
	THE TOWN CEN	TRE DIRECT AND RETURN ALONG THE SAME R	
12.7	FROM INANDA ROAD (M19), AL ESCOM ROAD,	ONG M19,, TURN RIGHT INTO BLAIR ATHOLL RC	O INANDA ROAD (M21), RIGHT INTO THE ON-RAMP TO THE N2, RIGHT INTO UMGENI IAD (M32), INTO SHEPSTONE ROAD (M32), OR LEFT INTO CHELSEA AVENUE. LEFT INTO LD MAIN ROAD, LEFT INTO CROMPTON ROAD, RIGHT INTO HILL STREET AND PROCEED
	INTO MALCOLM		ICHMOND ROAD, RIGHT INTO ALEXANDER ROAD, LEFT INTO ALBERT STREET, RIGHT AMI ROAD, RIGHT INTO HILLCLIMB ROAD, LEFT INTO TRAFFORD ROAD, RIGHT INTO DIRECT AND RETURN.
12.8	FROM SOLDIER		INTO ALBERT STREET, INTO UMGENI ROAD (R102), INTO NORTH COAST ROAD, LEFT JANDA ROAD, INTO INANDA HIGHWAY AND CONTINUE AS PER THE RETURN ROUTES IN

16	1 De 14			
		transport		GAZETTE
- Gr		Department:		LGKZNG16-2024-JUL
		Transport Province of KwaZulu-Natal		REGION: ALL
المعا				
12.9		00049178 - LINDELANI TO DURBAN.	NI ON NEW ROAD, ALONG NEW ROAD, LEFT INT	
	STREET, LEFT I STREET NO.106	NTO STREET NO.106604), RIGHT INTO ST 583, RIGHT INTO INGCEBO DRIVE, LEFT INTO NEWLANDS EXPRESS WAY, LEFT	INTERET NO. 106487, ALONG STREET NO. 106487, T INTO NEWLANDS EXPRESS WAY, RIGHT INTO K INTO CASTLEHILL DRIVE, LEFT INTO HILLDALE I	URN RIGHT INTO STREET NO.106585, INTO HANGELA STREET, ALONG KHANGELA
	INTO AN UNNAM RETURN ALONG TURN RIGHT IN	MED ROAD TO THE QUARRY, ALONG THI G THE SAME ROUTE TO NEWLANDS EXP TO NEWLANDS EXPRESS WAY, LEFT INT	NI ON NEW ROAD, ALONG NEW ROAD, LEFT IN S ROAD PASSING THE ROAD TO EMOLWENI CEI RESS WAY, TURN RIGHT INTO NEWLANDS EXP O KHANGELA STREET, ALONG KHANGELA STRI IVE, RIGHT INTO BRIARDALE DRIVE, RIGHT INTO	METRY, CONTINUE UNTIL THE QUARRY AND RESS WAY, TURN RIGHT INTO DUKUZA ROAD, EET, RIGHT INTO NEWLANDS EXPRESS WAY,
	VXAMU AVENUE INTO INGCEBO	E, RIGHT INTO STREET NO.106487. ALON DRIVE, LEFT INTO NEWLANDS EXPRESS	T LINDELANI NEAR NEWLANDS EXPRESS WAY (G STREET NO.106487, TURN RIGHT INTO STREE WAY, RIGHT INTO KHANGELA STREET, ALONG FO HILLDALE DRIVE, RIGHT INTO BRIARDALE DF	ET NO.106585, INTO STREET NO.106583, RIGHT KHANGELA STREET, RIGHT INTO NEWLANDS
	N.B. ALL THE R	OUTES BELOW ORIGINATE FROM THE A	BOVE STARTING POINTS.	
	RIGHT INTO NO TO SOLDIERS W	RTH COAST ROAD, INTO UMGENI ROAD	(R102), INTO SOLDIERS WAY, RIGHT INTO PINE INTO LEOPOLD STREET, RIGHT INTO WARWICI	
			BACK INTO INANDA ROAD (M21), RIGHT INTO A ROAD (M10), INTO BRICKFIELD ROAD, RIGHT INT	
12.10	2206MK2206M10	00049179 - LINDELANI TO POINT		
	INTO UMGENI R STREET, LEFT I SOLDIERS WAY	OAD, LEFT INTO ARGYLE ROAD, RIGHT I NTO ORDINANCE ROAD, LEFT INTO SOLI	CK INTO INANDA ROAD (M21), INTO SEA COW L/ NTO BRICKHILL ROAD, INTO POINT ROAD, RIGH DIERS WAY, RIGHT INTO QUEEN STREET, RIGH TREET, RIGHT INTO WARWICK AVENUE, LEFT IN	IT INTO BAY TERRACE, RIGHT INTO STANGER T INTO FIELD STREET, AND PROCEED TO
12.11	2206MK2206S90	00049181 - LINDELANI TO KWAMASHU ST.	ATION -TOWN CENTRE.	
	INTO MALANDE		ANI AREA (A, B OR C), INTO NEWLANDS EXPRES DELA ROAD TO KWAMASHU MAIN / MALANDELA ERSE.	
12.12	2206MK2206U80	00049183 - LINDELANI TO UMHLANGA RO	CKS	
	LEFT INTO MAL	ANDELA ROAD, ALONG MALANDELA ROA	INTO NEWLANDE EXPRESS WAY, LEFT INTO M ND, RIGHT INTO THE ON-RAMP TO KWAMASHU H RIVE (M12), INTO LIGHTHOUSE ROAD TO AN APP	HIGHWAY (M25), ALONG M25 INTO R102, LEFT
	ALTERNATIVE F	ROUTE.		
	RIGHT ITNO M4 ROCKS DRIVE,	1, ALONG M41, LEFT INTO UMHLANGA RO	RAMP TO THE NATIONAL ROUTE (N2), ALONG T DCKS DRIVE OFF-RAMP, TURN LEFT INTO UMHL LEFT INTO TANAGER WAY AND PROCEED TO TH	ANGA ROCKS DRIVE, ALONG UMHLANGA
12.13	3. LINDELANI TO	00049192 - FORWARD ROUTE D PHOENIX TAXI RANK		
	ITHENDELE DRI	VE, LEFT INTO NTUZUMA ACCESS ROAD	NG DUKUZA STREET, INTO VXAMU DRIVE, RIGH), INTO INDUSTRIAL PARK ROAD, LEFT ONTO PH DIRECT AND RETURN ALONG THE SAME ROUTE	IOENIX HIGHWAY, RIGHT INTO PARTHENON
12.14	21004R2206MK0	00049186 - DURBAN METRO TO LINDELAN	11	
) LINDELANI FROM CANONGATE ROAD /		
	UMGENI ROAD, NEWLANDS WE	INTO NORTH COAST ROAD, LEFT INTO S	, RIGHT INTO ALICE STREET, LEFT INTO ALBER SEA COW LAKE ROAD, INTO INANDA ROAD (M21 IVE, RIGHT INTO CASTLEHILL DRIVE, LEFT INTO IN REVERSE DIRECTION.), INTO INANDA HIGHWAY, LEFT INTO
	7.2 ALTERNATI			
		(M21), LEFT INTO BRIADALE DRIVE, LEFT /ED TO LINDELANI USING ANY OF ROUTE	INTO HILLDALE DRIVE, RIGHT INTO CASTLEHIL ES 1.1, 1.2 OR 1.3 IN REVERSE.	L DRIVE, RIGHT INTO NEWLANDS EXPRESS
12.15		0049187 - WARWICK AVENUE TO LINDEL		
		NGATE ROAD / WARWICK AVENUE TAXI		
	INTO LEOPOLD THE OFF-RAMP	STREET, INTO CANONGATE ROAD, INTO	RIGHT INTO ALICE STREET, RIGHT INTO ALICE THE WESTERN FREEWAY (N3), INTO THE ON-F OAD (M21, INTO INANDA HIGHWAY, AND PROCE	RAMP TO THE N2, ALONG THE N2, LEFT INTO

		transport Department: Transport Province of KwaZulu-Natal	GAZETTE LGKZNG16-2024-JUL REGION: ALL	
12.16	239J2Q2206MK0	0049188 - SOLDIERS WAY (DURBAN CBD) TO L	NDELANI	
	FROM SOLDIERS WAY TAXI RANK, RIGHT INTO FIELD STREET, INTO ALBERT STREET, INTO UMGENI ROAD (R102), INTO NORTH COAST ROAD, LEFT INTO SEA COW LAKE ROAD, INTO INANDA ROAD (M21), ALONG INANDA ROAD, INTO INANDA HIGHWAY AND CONTINUE AS PER THE RETURN ROUTES IN 1A OR 1C ABOVE.			
	ALTERNATIVELY.			
	INTO THE N3, W		LEFT INTO LEOPOLD STREET, ALONG LEOPOLD STREET, INTO CANONGATE ROAD, IP TO THE N2, ALONG THE N2, LEFT INTO INANDA ROAD OFF-RAMP, LEFT INTO INANDA NY OF THE ABOVE ROUTES.	
12.17	2206MK2209WC0	00049194 - LINDELANI TO ISIPINGO		
	HIGHWAY, INTO RAMP, TURN RIC	INANDA ROAD, TURN RIGHT INTO THE N2 ON- GHT INTO PROSPECTON ROAD (R102), ALONG	DELANI AS PER 3,4 AND 5 DESCRIBED ABOVE, INTO INANDA ROAD (M21), INTO INANDA RAMP, INTO THE N2, ALONG THE N2, TURN LEFT INTO PROSPECTON/ISIPINGO OFF- PROSPECTON ROAD, TURN LEFT INTO OLD SOUTH COAST ROAD AND PROCEED TO ISTRICT DIRECT AND RETURN ALONG THE SAME ROUTE IN REVERSE.	

	tr	ansport		GAZETTE
0		partment:		LGKZNG16-2024-JUL
4		nsport vince of KwaZulu-Natal		REGION: ALL
1)	Application Number:	APP0179227	2)	Gazette Number: LGKZNG16-2024-JUL
3)	Applicant: TH PHEWA ID NO. 651016039108 Association: CLERMO		4)	Applicant Address: 638 NELLY DLOMO CLOSE KLAARWATER 3609
5)	Existing Licence Hold ID NO. NOT APPLICA	ler: NOT APPLICABLE BLE	6)	Existing Licence Holder Address: NOT APPLICABLE
7)	Type of application: N	IEW OPERATING LICENCE	8)	Operating Licence Number: LGKZN1503001935
9)	Vehicle Type: MINIBU	S TAXI	10)	1 X 9-16 (SEATED) + 0 (STANDING)
11)	Region: DURBAN WE	ST		
12.1	2206PC2206RK000481	13 - KWADABEKA KK HOSTEL TO PINETOWN		
	RIGHT INTO CROMPTO STREET INTO HILL STI LAUTH STREET TURN 1ST AVENUE TURN LE	DN STREET TURN RIGHT INTO UNION LANE TURN LE REET TAXI RANK AND RETURN WITH HILL STREET TU LEFT INTO CROMPTON STREET TURN LEFT INTO SH FT INTO NORTH ROAD TURN RIGHT INTO AND INTO	FT INTO (JRN LEFT IEPSTONI	IN DINKELMAN ROAD TURN RIGHT INTO SHEPSTONE ROAD TURN SLENUGIE ROAD JOIN MOODIE STREET TURN LEFT INTO HILL INTO MOODIE STREET JOIN GLENUGIE ROAD TURN RIGHT INTO E ROAD TURN RIGHT INTO DUNKELMAN ROAD TURN RIGHT INTO IANK.
12.2	2206PC2206R40004811	4 - KWADABEKA KK TO WESTMEAD		
	FROM KK TAXI RANK TURN LEFT INTO NORTH ROAD, TURN RIGHT INTO 12TH STREET, JOIN DINKELMAN ROAD TURN RIGHT INTO SHEPSTONE ROAD TURN LEFT INTO CROMPTON STREET TURN RIGHT INTO LAUTH STREET TURN LEFT INTO GLENUGIE ROAD TURN RIGHT INTO OLD MAIN ROAD, RICHMOND ROAD TURN RIGHT INTO TRAFFORD STREET JOIN GOODWOOD ROAD TURN LEFT INTO MAHOGANY ROAD TO A DESIGNATED TAXI STOP AND RETURN ALONG THE SAME ROUTE TO KK TAXI RANK. (11) KK TO WESTMEAD / METROFILE FROM KK TAXI RANK TURN LEFT INTO NORTH ROAD TURN RIGHT INTO 12TH STREET JOIN DINKELMAN ROAD TURN RIGHT INTO SHEPSTONE ROAD TURN RIGHT INTO CROMPTON STREET TURN NEAD TURN RIGHT INTO 12TH STREET JOIN DINKELMAN ROAD TURN RIGHT INTO OLD MAIN ROAD RICHMOND ROAD TURN RIGHT INTO TRAFFORD STREET INTO LAUGHT STREET TURN LEFT INTO GLENUGIE ROAD TURN RIGHT INTO OLD MAIN ROAD RICHMOND ROAD TURN RIGHT INTO TRAFFORD STREE JOIN HILLCLIMB ROAD TO MONZA ROAD TO A DESIGNATED TAXI STOP AND RETURN ALONG THE SAME ROUTE TO KK TAXI RANK. (111) KK TO WESTMEAD / BAKERYFROM KK TAXI RANK TURN LEFT INTO NORTH ROAD, TURN RIGHT INTO 3RD AVENUE JOIN DINKELMAN ROAD TURN RIGHT INTO COMPTON STREET TURN LEFT INTO ROMPTON STREET TURN RIGHT INTO LAUGHT ROAD, TURN LEFT INTO GLENUGIE ROAD TURN RIGHT INTO OLD MAIN ROAD TURN RIGHT INTO CROMPTON STREET TURN RIGHT INTO LAUGHT ROAD, TURN RIGHT INTO GLENUGIE ROAD TURN RIGHT INTO OLD MAIN ROAD RICHMOND ROAD TURN RIGHT INTO ALEXANDE ROAD, TURN LEFT INTO MALCOM ROAD TURN RIGHT INTO CIRCUIT ROAD TURN RIGHT INTO OLD MAIN ROAD RICHMOND ROAD TURN RIGHT INTO ALEXANDE ROAD, TURN LEFT INTO MALCOM ROAD TURN RIGHT INTO CIRCUIT ROAD TURN RIGHT INTO CLARK ROAD TURN LEFT INTO ALEXANDER ROAD TO A DESIGNATED TAXI STOP AND RETURN ALONG THE SAME ROUTE TO KK TAXI RANK.			
12.3	2206PB2206RK000481	16 - CLERMONT TO PINETOWN		
	STREET, TURN RIGHT RANK AND RETURN W	INTO UNION LANE, TURN LEFT INTO GLENUGIE ROA ITH HILL STREET TURN LEFT INTO MOODIE STREET EET, TURN LEFT INTO SHEPSTONE ROAD JOIN POLS	D JOIN M	ROAD JOIN SHEPSTONE ROAD, TURN RIGHT INTO CROMPTON OODIE, TURN RIGHT INTO HILL STREET INTO HILL STREET TAXI NUGIE ROAD TURN RIGHT INTO LAUGHT STREET, TURN LEFT AD CLERMONT ROAD JOIN CLERMONT ROAD TURN RIGHT INTO
12.4	2206PB2206R40004811	7 - CLERMONT TO WESTMEAD		
	TURN RIGHT INTO LAL TRAFFORD ROAD JOIL ROUTE TO CLERMONT CLERMONT ROAD JOIL LEFT INTO GLENUGIE MONZA ROAD TO A DB WESTMEAD/BAKERY / TURN RIGHT INTO CR ¹ JOIN RICHMOND ROAI	JGHT STREET TURN LEFT INTO GLENUGIE ROAD, TU N GOODWOOD ROAD, TURN LEFT INTO MAHOGANY I TAXI RANK. (II)CLERMONT TO WESTMEAD/ METRO N POSSELT ROAD JOIN SHEPSTONE ROAD TURN RIG ROAD TURN RIGHT INTO OLD MAIN ROAD JOIN RICH- SIGNATED TAXI STOP AND RETURN TO CLERMONT IND RETURN FROM CLERMONT TAXI RANK TURN RIG DMPTON STREET TURN RIGHT INTO LAUGHT STREE D TURN RIGHT INTO ALEXANDER ROAD TURN LEFT T	IRN LEFT ROAD A T FILE AND GHT INTO IMOND RO TAXI RAN GHT INTO T TURN L FO MALCO	INTO OLD MAIN ROAD, TURN RIGHT INTO CROMPTON STREET INTO OLD MAIN ROAD, JOIN RICHMOND ROAD, TURN RIGHT INTO O A DESIGNATED TAXI STOP AND RETURN ALONG THE SAME RETURN FROM CLERMONT TAXI RANK TURN RIGHT INTO CROMPTON STREET TURN RIGHT INTO LAUGHT STREET TURN DAD TURN RIGHT INTO TRAFFORD ROAD JOIN HILLCLIMB ROAD TO IK ALONG THE SAME ROUTE. (III) CLERMONT TO CLERMONT ROAD JOIN POSSELT ROAD JOIN SHEPSTONE ROAD EFT INTO GLENUGIE ROAD TURN RIGHT INTO OLD MAIN ROAD DUM ROAD TURN RIGHT INTO CIRCUIT ROAD TURN RIGHT INTO ID RETURN ALONG THE SAME ROUTE TO CLERMONT TAXI RANK.
12.5	21004R2206RK0004811	8 - CLERMONT TO DURBAN		
	ROAD, TURN RIGHT IN ALIWAL STREET, TURI UNIVERSITY AVENUE	ITO M13 JOIN N3, WESTERN FREE WAY, TURN RIGHT N LEFT INTO PINE STREET, TURN RIGHT INTO RUSSE	INTO GF ELL STRE AND RET	ROAD, TURN LEFT INTO OTTO VOLEK ROAD JOIN STAPLETON IEY STREET, TURN LEFT INTO WEST STREET, TURN LEFT INTO ET, TURN LEFT INTO LEOPOLD STREET, JOIN MARKET STREET, JRN WITH WARWICK AVENUE, TURN LEFT INTO CANNONGATE
12.6	2206PC2206RK0004810	07 - KWADABEKA TO PINETOWN		
	TURN RIGHT INTO SHI JOINING MOODIE STR STREET JOIN STREET	EPSTONE ROAD, TURN RIGHT INTO CROMPTON STR EET, TURN LEFT INTO HILL STREET, INTO HILL STRE	EET, TUR ET TAXI F REET, TU	DAD, TURN LEFT INTO 3RD AVENUE, JOINING DINKELMAN ROAD, N RIGHT INTO UNION LANE, TURN LEFT INTO GLENUGIE ROAD IANK AND RETURN WITH HILL STREET, TURN LEFT INTO MOODIE RN LEFT INTO CROMPTON STREET, TURN LEFT INTO SHEPSTONE ROCEED TO KWA-DABEKA "A" TAXI RANK.
12.7	2206PC21004R0004810	8 - KWADABEKA TO DURBAN		
	JOINING OTTO VOLEK TURN LEFT INTO WES INTO LEOPOLD STREE	ROAD, JOIN STAPLETON ROAD, JOIN M13, JOIN N3 T STREET, TURN LEFT INTO ALIWAL STREET, TURN I T, TO CITY MARKET, UNIVERSITY AVENUE TURN RIG VTO CANNONGATE ROAD ALONG N3 OFF RAMP AND	furn Rig Left into Ght into	DAD, TURN RIGHT INTO 3RD AVENUE JOIN DINKELMAN ROAD, HT INTO WESTERN FREEWAY, TURN RIGHT INTO GREY STREET D PINE STREET, TURN RIGHT INTO RUSSEL STREET, TURN LEFT RANK NO. 231 WARWICK AVENUE AND RETURN WITH WARWICK HE SAME ROUTE IN THE OPPOSITE DIRECTION AND PROCEED TO
12.8	2206PC2206RK000481	10 - KWADABEKA TO PINETOWN		
	ROAD, TURN RIGHT IN JOIN MOODIE STREET JOIN GLENUGIE ROAD	TO SHEPSTONE ROAD, TURN RIGHT CROMPTON ST , TURN RIGHT INTO HILL STREET, INTO HILL TAXI RA	REET, TU NK AND F O CROMP	NORTH ROAD, TURN RIGHT INTO 3RD AVENUE JOIN DINKELMAN IRN RIGHT INTO UNION LANE, TURN LEFT INTO GLENUGIE ROAD RETURN WITH HILL STREET, TURN LEFT INTO MOODIE STREET TON STREET, TURN LEFT INTO SHEPTONE ROAD, TURN RIGHT ID PROCEED TO KWA-DABEKA "D" TAXI RANK.

1	1000			
		transport		GAZETTE
- Sh		Department: Transport		LGKZNG16-2024-JUL
	SHARE SHARE	Province of KwaZulu-Natal		REGION: ALL
12.9	2206PC21004R0	0048111 - KWADABEKA D TO DURBAN		
	ROAD, JOIN OT INTO WEST STR STREET TURN F	TO VOLEK ROAD JOIN STAPLETON ROA BEET TURN LEFT INTO ALIWAL STREET RIGHT INTO CITY MARKET UNIVERSITY LEFT INTO CANNONGATE ROAD ALONG	EKA CLINIC TURN RIGHT INTO NORTH ROAD TUR ND, TURN LEFT TO M13 JOIN WESTERN FREE WA' TURN LEFT INTO PINE STREET, TURN RIGHT INT AVENUE TURN RIGHT INTO RANK NO.231 WARWI & N3 OFF RAMP AND USING THE SAME ROUTE IN	Y, TURN RIGHT INTO GREY STREET TURN LEFT O RUSSEL STREET TURN LEFT INTO LEOPOLD ICK AVENUE AND RETURN WITH WARWICK
12.10		0048112 - KWADABEKA KK HOSTEL TO		
	ROAD TURN RIG TURN LEFT INTO MARKET, UNIVE	GHT INTO M13 JOIN N3 TURN RIGHT INT D ALIWAY STREET TURN LEFT INTO PIN RSITY AVENUE TURN RIGHT INTO RAN	URN RIGHT INTO 12TH STREET JOIN DINKELMAN O WESTERN FREEWAY, TURN RIGHT INTO GREY IE STREET, TURN RIGHT INTO RUSSEL STREET, K NO.231/ WARWICK AVENUE AND RETURN AND AND USING THE SAME ROUTE PROCEEDING TO	STREET TURN LEFT INTO WEST STREET TURN LEFT INTO LEOPOLD STREET, TO CITY RETURN WITH WARWICK AVENUE TURNING
12.11	2206PB21004R0	0048115 - CLERMONT TO DURBAN		
	M13 JOIN N3, WI INTO PINE STRE RANK NO. 231 W	ESTERN FREE WAY TURN RIGHT INTO EET, TURN RIGHT INTO RUSSEL STREE	MONT ROAD TURN LEFT INTO OTTO VOLEK ROAI GREY STREET TURN LEFT INTO WEST STREET T T, TURN LEFT INTO LEOPOLD, JOIN MARKET STR WARWICK AVENUE TURN LEFT INTO CANNONGA	URN LEFT INTO ALIWAL STREET TURN LEFT EET, UNIVERSITY AVENUE TURN RIGHT INTO
12.12	GENERAL CONE	0048121 - CONDITIONS DITIONS APPLICABLE TO ALL ROUTES:		
	2) ON THE INBO AVENUE TAXI R 3) ON THE TRIP 4) ENTRY OR RA	UND TRIP TO DURBAN, NO PASSENGE ANK NO.231 TO MOLWENI WYEBANK, NO PASSENG NNKING ON PRIVATE PROPERTY IS NO	IN ONLY AT DESIGNATED TAXI RANKS OR TAXI S RS MAY BE PICKED UPEN ROUTE FROM ENTERIN ERS MAY BE SET DOWN UNTIL REACHING M13. I PERMITTED WITHOUT THE WRITTEN PERMISSIO	IG THE N3, UNTIL REACHING UNIVERSITY
	5) WITHOUT HAY ACT 2000, THE F 6) AT RANKS, W	PICKING UP OR SETTING OF PASSENG HETHER ON-STREET OR OFF-STREET,	WITH OTHER OPERATORS ON A COMMON ROUTE ERS ON SUCH AGREEMENT MUST BE SUPPLIED T ONLY THE TAXIS THAT CAN BE ACCOMADATED I	TO THE BOARD.
	7)RANK PERMIT	VEHICLES MUST HOLD ELSEWHERE. S OR LETTERS OF AUTHORITY MUST E FIES AND IN PARTICULAR INTER-PROV	BE PRODUCED IN RESPECT OF ALL RANKS IN MUN INCIAL DESTINATIONS.	NICIPAL AREAS, IN PARTICULAR MAJOR
	GOOD FAITH AN CONFLICT DUE ERROR.IN SUCH	ID THAT SUCH ROUTE WILL BE INVALIE TO IT HAVING BEEN APPROVED BASEI I INSTANCE THE OPERATING LICENCE	ROUTE IS SUBJECT TO THE CONDITION THAT IT H SHOULD IT TRANSPIRE THAT THE ROUTE OR PO ON INCORRECT OR FALSE INFORMATION SUPP MUST BE RETURNED TO THE BOARD FOR CORR LE INSURANCE AS WELL AS PERSONAL LIABILITY	DRTION THERE OF WILL, OR HAS CAUSED LIED TO THE BOARD OR AS RESULT OF AN ECTION.
12.13	2206PC2206LS0	0050241 - KWADABEKA D TO DURBAN		
	ROAD, JOIN OT LEFT INTO WES LEOPOLD STRE WARWICK AVEN	TO VOLEK ROAD, JOIN STAPLETON RO T STREET, TURN LEFT INTO ALIWAL ST ET, TURN RIGHT INTO CITY MARKET, U	KA CLINIC TURN RIGHT INTO NORTH ROAD, TURN AD, TURN LEFT TO M13, JOIN N3, WESTERN FREE REET, TURN LEFT INTO PINE STREET, TURN RIG INIVERSITY AVENUE, TURN RIGHT INTO RANK NO OAD ALONG N3 OFF RAMP AND USING THE SAME	EWAY, TURN RIGHT INTO GREY STREET, TURN HT INTO RUSSEL STREET, TURN LEFT INTO 0. 231 WARWICK AVENUE AND RETURN WITH
12.14	2206PC2206LS0	0050243 - KK HOSTEL TO DURBAN		
	STAPLETON RO STREET, TURN TO CITY MARKE	AD, TURN RIGHT INTO M13 JOIN N3, TU LEFT INTO AILWAL STREET, TURN LEF T, UNIVERSITY AVENUE, TURN RIGHT	'URN RIGHT INTO 12TH STREET JOIN DINKELMAN JRN RIGHT INTO WESTERN FREEWAY, TURN RIG T INTO PINE STREET, TURN RIGHT INTO RUSSEL INTO RANK NO. 231/ WARWICK AVENUE AND RET USING THE SAME ROUTE PROCEEDING TO KK HO	HT INTO GREY STREET, TURN LEFT INTO WEST STREET, TURN LEFT INTO LEOPOLD STREET, URN WITH WARWICK AVENUE TURNING LEFT
12.15	2206PC2206RK0	0050246 - KK HOSTEL TO PINETOWN		
	TURN RIGHT IN HILL STREET IN INTO LAUTH STI	TO CROMPTON STREET, TURN RIGHT I TO HILL STREET TAXI RANK AND RETU REET, TURN LEFT INTO CROMPTON ST	RIGHT INTO 12TH STREET, JOIN DINKELMAN RO/ NTO UNION LANE, TURN LEFT INTO GLENUGIE R RN WITH HILL STREET, TURN LEFT INTO MOODIE REET, TURN LEFT INTO SHEPSTONE ROAD, TURI RN RIGHT INTO AND INTO KK TAXI RANK.	DAD, JOIN MOODIE STREET, TURN LEFT INTO STREET, JOIN GLENUGIE ROAD, TURN RIGHT
12.16	2206LS2206RK0	0050252 - DURBAN TO PINETOWN		
			-RAMP, JOIN N3, TO JOIN M13 TO JOIN UNDERWO REET AND INTO HILL STREET TAXI RANK AND RE	
12.17		0050254 - DURBAN TO WESTVILLE PRIS		
	RAMP TO SPINE	E ROAD ALONG SPINE ROAD, RIGHT IN E ROAD, TURN TO N3, JOIN WESTERN	K AVENUE, LEFT INTO CANNONGATE ROAD, INTO TO SPINE ROAD EXT. LEADING TO THE WESTVILL FREE WAY, TURN RIGHT TO MARKET STREET, UN	E PRISON. FROM WESTVILLE PRISON TURN
12.18	2206PC21004R0	0048109 - KWADABEKA A TO DURBAN		
	JOINING OTTO TURN LEFT INTO INTO LEOPOLD	/OLEK ROAD, JOIN STAPLETON ROAD, D WEST STREET, TURN LEFT INTO ALIV STREET, TO CITY MARKET, UNIVERSIT LEFT INTO CANNONGATE ROAD ALON(L TURN LEFT INTO NORTH ROAD, TURN RIGHT IN JOIN M13, JOIN N3 TURN RIGHT INTO WESTERN I VAL STREET, TURN LEFT INTO PINE STREET, TUF Y AVENUE TURN RIGHT INTO RANK NO. 231 WAR N3 OFF RAMP AND USING THE SAME ROUTE IN	FREEWAY, TURN RIGHT INTO GREY STREET RN RIGHT INTO RUSSEL STREET, TURN LEFT WICK AVENUE AND RETURN WITH WARWICK

			0.475775
M		transport	GAZETTE
Sh		Department: Transport	LGKZNG16-2024-JUL
	Staticate Static	Province of KwaZulu-Natal	REGION: ALL
12.19	21004R2206RK0	0048119 - CLERMONT TO PINETOWN	
			MONT ROAD JOIN POSSELT ROAD JOIN SHEPSTONE ROAD, TURN RIGHT INTO CROMPTON NTO GLENUGIE ROAD JOIN MOODIE STREET, TURN RIGHT INTO HILL STREET INTO HILL STREET
	RETURN		
			JOIN GLENUGIE ROAD, TURN RIGHT INTO LAUTH STREET, TURN LEFT INTO CROMPTON SSELT ROAD JOIN CLERMONT ROAD TURN RIGHT INTO NORTH ROAD TO CLERMONT TAXI
12.20	21004R2206P900	0048120 - CLERMONT TO WESTMEAD	
	TURN RIGHT INT TRAFFORD ROA	O LAUGHT STREET, TURN LEFT INTO	ROAD JOIN POSSELT ROAD JOIN SHEPSTONE ROAD, TURN RIGHT INTO CROMPTON STREET, GLENUGIE ROAD, TURN LEFT INTO OLD MAIN ROAD, JOIN RICHMOND ROAD, TURN RIGHT INTO I INTO MAHOGANY ROAD A TO A DESIGNATED TAXI STOP AND RETURN ALONG THE SAME
	STREET, TURN I	RIGHT INTO LAUTH STREET, TURN LEF	MONT ROAD JOIN POSSELT ROAD JOIN SHEPSTONE ROAD, TURN RIGHT INTO CROMPTON T INTO GLENUGIE ROAD, TURN RIGHT INTO OLD MAIN ROAD JOIN RICHMOND ROAD, TURN 'O MONZA TO A DESIGNATED TAXI STOP AND RETURN TO CLERMONT TAXI RANK ALONG THE
	TURN RIGHT INT ALEXANDER RO	O LAUTH STREET, TURN LEFT INTO G AD, TURN LEFT TO MALCOLM ROAD, T	MONT ROAD JOIN POSSELT ROAD SHEPSTONE ROAD, TURN RIGHT INTO CROMPTON STREET, LENUGIE ROAD TURN RIGHT INTO OLD MAIN ROAD JOIN RICHMOND ROAD, TURN RIGHT INTO URN RIGHT INTO CIRCUIT ROAD, TURN RIGHT INTO CLARK ROAD, TURN LEFT INTO ALEXANDER NG THE SAME ROUTE TO CLERMONT TAXI RANK.
12.21	2206PC2206RK0	0050236 - KWADABEKA A TO PINETOW	N
	TURN RIGHT INT JOINING MOODI STREET JOIN GI	O SHEPSTONE ROAD, TURN RIGHT IN E STREET, TURN LEFT INTO HILL STRE LENUGIE ROAD TURN RIGHT INTO LAU	L TURN LEFT INTO NORTH ROAD, TURN LEFT INTO 3RD AVENUE JOINING DINKELMAN ROAD, TO CROMPTON STREET, TURN RIGHT INTO UNION LANE, TURN LEFT INTO GLENUGIE ROAD ET, INTO HILL STREET TAXI RANK AND RETURN WITH HILL STREET, TURN LEFT INTO MOODIE TH STREET, TURN LEFT INTO CROMPTON STREET, TURN LEFT INTO SHEPSTONE ROAD TURN H ROAD, AND PROCEED TO KWA-DABEKA A TAXI RANK.
12.22	2206PC2206RK0	0050238 - KWADABEKA D TO PINETOW	N
	ROAD, TURN RIC ROAD JOIN MOO STREET JOIN GI	GHT ÍNTO SHEPSTÓNE ROAD, TURN RI DDIE STREET, TURN RIGHT INTO HILL S LENUGIE ROAD, TURN RIGHT INTO LAU	BEKA CLINIC TURN RIGHT INTO NORTH ROAD, TURN RIGHT INTO 3RD AVENUE JOIN DINKELMAN GHT INTO CROMPTON STREET, TURN RIGHT INTO UNION LANE, TURN LEFT INTO GLENUGIE ITREET, INTO HILL TAXI RANK AND RETURN WITH HILL STREET, TURN LEFT INTO MOODIE ITH STREET, TURN LEFT INTO CROMPTON STREET, TURN LEFT INTO SHEPSTONE ROAD, TURN WENUE, LEFT INTO NORTH ROAD AND PROCEED TO KWA DABEKA "D" TAXI RANK.
12.23	2206PC2206RK0	0050247 - KK HOSTEL TO WESTMEAD	
	TURN LEFT INTO RICHMOND ROA	CROMPTON STREET, TURN RIGHT IN	URN RIGHT INTO 12TH STREET, JOIN DINKELMAN ROAD, TURN RIGHT INTO SHEPSTONE ROAD, TO LAUTH STREET, TURN LEFT INTO GLENUGIE ROAD, TURN RIGHT INTO OLD MAIN ROAD, IET, JOIN GOODWOOD ROAD, TURN LEFT INTO MAHOGANY ROAD TO A DESIGNATED TAXI STOP INK.
	ROAD, TURN RIG	GHT INTO SHEPSTONE ROAD, TURN RI D, TURN RIGHT INTO OLD MAIN ROAD,	'URN RIGHT INTO 12TH STREET JOIN DINKELMAN GHT INTO CROMPTON STREET, TURN RIGHT INTO LAUGHT STREET, TURN LEFT INTO RICHMOND ROAD, TURN RIGHT INTO TRAFFORD STREET JOIN HILLCLIMB ROAD, TO MONZA ONG THE SAME ROUTE TO KK TAXI RANK.
	ROAD, TURN RIG ROAD, TURN RIG	GHT INTO SHEPSTONE ROAD, TURN RI GHT INTO OLD MAIN ROAD, RICHMOND OAD, TURN RIGHT INTO CLARK ROAD,	'URN RIGHT INTO 3RD AVENUE JOIN DINKELMAN GHT INTO CROMPTON STREET, TURN RIGHT INTO LAUGHT ROAD, TURN LEFT INTO GLENUGIE ROAD, TURN RIGHT INTO ALEXANDER ROAD, TURN LEFT INTO MALCOM ROAD, TURN RIGHT TURN LEFT UNTO ALEXANDER ROAD TO A DESIGNATED TAXI STOP, AND RETURN ALONG THE

		transport Department: Transport		GAZETTE LGKZNG16-2024-JUL	
~	Allowing States	Province of KwaZulu-Natal		REGION: ALL	
1)	Application Nun	nber: APP0179294	2)	Gazette Number: LGKZNG16-2024-JUL	
3)	Applicant: F MB ID NO. 67091303 Association: ST		4)	Applicant Address: S 725 STREET 108048 UMLAZI 4066	
5)	Existing Licence ID NO. 64011353	e Holder: MW MBAMBO 377087	6)	Existing Licence Holder Address: S 725 STREET 108048 UMLAZI 4066	
7)	Type of applicat	ion: RENEWAL AND DECEASED TRANSFER	8)	Operating Licence Number: LGKZN1503000287	
9)	Vehicle Type: M	INIBUS	10)	1 X 14 (SEATED) + 0 (STANDING)	
11)	Region: DURBA	N WEST			
12.1	2206R62206RK0	0051171 - ST WENDOLINS TO PINETOWN			
	HOSPITAL ROAD LEFT INTO M1 (F RIGHT INTO ALE), LEFT INTO MARIANHILL HOSPITAL TAXI RANK AND BACK RICHMOND ROAD) TURN LEFT INTO WESTMEAD ROAD, TUR	INTO HO	D ROAD) TURN LEFT INTO ABBOT FRANCIS ROAD, TURN RIGHT INTC OSPITAL ROAD, TURN LEFT INTO ABBOT FRANCIS ROAD, TURN IT INTO CIRCUIT ROAD, TURN RIGHT INTO CLARK ROAD, TURN NG OLD MAIN ROAD, TURN RIGHT INTO ANDERSON ROAD STRAIGHT	
	FROM ST WENDOLINS TAXI RANK ALONG KLAARWATER ROAD TO KLAARWATER, TURN RIGHT INTO INTAKE ROAD, TURN LEFT INTO M1 (RICHMOND ROAD), TURN LEFT INTO ABBOT FRANCIS ROAD, TURN RIGHT INTO HOSPITAL ROAD, LEFT INTO MARIANHILL HOSPITAL TAXI RANK AND BACK INTO HOSPITAL ROAD, TURN LEFT INTO ABBOT FRANCIS ROAD, TURN RIGHT INTO HOSPITAL ROAD, LEFT INTO MARIANHILL HOSPITAL TAXI RANK AND BACK INTO HOSPITAL ROAD, TURN LEFT INTO ABBOT FRANCIS ROAD, TURN RIGHT INTO CIRCUIT ROAD, TURN RIGHT INTO CLARK ROAD, TURN RIGHT INTO ALEXANDER ROAD, TURN LEFT INTO M1 (RICHMOND ROAD) BECOMING OLI MAIN ROAD, TURN RIGHT INTO ANDERSON ROAD STRAIGHT INTO ANDERSON TAXI RANK AND BACK TO KLAARWATER TAXI RANK AND ST WENDOLINS TAXI RANK.				
	FROM ST WENDOLINS TAXI RANK INTO KLAARWATER ROAD, RIGHT INTO DERMAT ROAD TO LUGANDA, TURN LEFT INTO INTAKE ROAD, TURN LEFT INTO M1 (RICHMOND ROAD), TURN LEFT INTO ABBOT FRANCIS ROAD, TURN RIGHT INTO HOSPITAL ROAD, LEFT INTO MARIANHILL HOSPITAL TAXI RANK AND BACK INTO HOSPITAL ROAD, TURN LEFT INTO ABBOT FRANCIS ROAD, TURN LEFT INTO MICH (RICHMOND ROAD) TURN LEFT WESTMEAD ROAD, TURN RIGHT INTO CIRCUIT ROAD, TURN LEGT INTO ADBOT FRANCIS ROAD, TURN LEFT INTO MICH (RICHMOND ROAD) BECOMING OLD MAIN ROAD, TURN RIGHT INTO ALBERSON ROAD STRAIGHT INTO ANDERSON TAXI RANK AND BACK INTO LUGAND TAXI RANK KLAARWATER TAXI RANK AND ST WENDOLINS TAXI RANK.				
	TURN LEFT INTO HOSPITAL TAXI INTO WESTMEA	D M1 (RICHMOND ROAD) TURN LEFT INTO ABBOT FRANCIS RANK AND BACK INTO HOSPITAL ROAD, TURN LEFT INTO A	road, t Bbot fi	URN RIGHT TO THORNTREE AVENUE JOINING SAVANNA DRIVE, TURN RIGHT INTO HOSPITAL ROAD, LEFT INTO MARIANHILL FRANCIS ROAD, TURN LEFT INTO M1 (RICHMOND ROAD) TURN LEFT IRK ROAD, TURN RIGHT INTO ALEXANDER ROAD, TURN LEFT INTO	
12.2	2206R621004R00	0048151 - ST WENDOLINS - DURBAN VIA JACOBS			
	TURN RIGHT INT QUALITY STREE	TO M1 (HIGGINSON HIGHWAY), TURN LEFT INTO SOUTH CO.	AST RO/	URN RIGHT INTO THORNTREE AVENUE JOINING SAVANNA DRIVE,)AD (R102) TURN LEFT INTO BARRIER LANE, TURN LEFT INTO SMITH STREET, TURN RIGHT INTO WARWICK AVENUE TAXI RANK	
12.3	2206R62209WC0	00048152 - ST WENDOLINS TO ISIPINGO			
	TURN RIGHT INT	OLINS TAXI RANK TO WELBEDACTH WEST INTO DERMAT R FO M1 (HIGGINSON HIGHWAY), TURN LEFT INTO SOUTH CO.) (M35), RIGHT ALEXANDER AVENUE INTO TAXI RANK AND E	AST RO/	JRN RIGHT INTO THORNTREE AVENUE JOINING SAVANNA DRIVE, DAD (R102) TURN LEFT INTO PRINCE MCWAYIZENI DRIVE, LEFT INTO O WELBEDATCH WEST AND ST WENDOLINS TAXI RANK.	
12.4	2206R621004R00	0048150 - ST WENDOLINS TO DURBAN			
				IOND ROAD) TURN RIGHT INTO N3 TURN LEFT INTO OLD DUCHT GLISH MARKET, RIGHT INTO WARWICK AVENUE RANK NO.107 AND	
	TURN LEFT INTO STREET, TURN I	O OLD DUTCH ROAD, JOINING ALICE STREET TURN RIGHT I	NTO SOI SERVICE	ER, TURN LEFT INTO M1 (RICHMOND ROAD) TURN RIGHT INTO N3 DLDIERS WAY, RIGHT INTO PINE STREET, TURN RIGHT INTO RUSSEL SE ROAD TO ENGLISH MARKET, RIGHT INTO WARWICK AVENUE	
	RIGHT INTO N3,		, RIGHT) TO LUGANDA, TURN LEFT INTO INTAKE ROAD, TURN LEFT M1 TURI T SERVICE ROAD BEHIND ENGLISH MARKET, TURN LEFT INTO ST WENDOLINS TAXI RANK.	
	SAVANNA DRIVE TURN RIGHT INT	E, TURN RIGHT INTO M1, TURN LEFT INTO HANS DETTMAN H TO STAPLETON ROAD, TURN RIGHT M13, TURN LEFT INTO N BEHIND ENGLISH MARKET, RIGHT INTO WARWICK AVENUE	HIGHWA 13, TURN	D TO LUGANDA TURN RIGHT INTO THORNTREE AVENUE JOINING AY (M34) INTO LIMPUS ROAD, LEFT INTO (M5) UNDERWOOD ROAD, IN LEFT INTO OLD DUTCH ROAD, RIGHT MARKET ROAD, RIGHT IANK NO.107 AND BACK TO WELBEDATCH WEST AND ST	

	bepartment: Transport Province of KwaZul	u-Natal	GAZETTE LGKZNG16-2024-JUL REGION: ALL	
1)	Application Number: APP0179265	2)	Gazette Number: LGKZNG16-2024-JUL	
3)	Applicant: SA DLADLA ID NO. 6211160723083 Association: MOLWENI WYEBANK TAXI A	4)	Applicant Address: 1A RIDGE ROAD NEW GERMANY 3610	
5)	Existing Licence Holder: RB DLADLA ID NO. 6006075768086	6)	Existing Licence Holder Address: 1 A RIDGE ROAD NEW GERMANY	
			3610	
7)	Type of application: RENEWAL AND DECE	-,	Operating Licence Number: LGKZN1503000283	
9)	Vehicle Type: MINIBUS	10)	1 X 15 (SEATED) + 0 (STANDING)	
11)	Region: DURBAN WEST	00507		
12.1	22060522060Y00047572 - MOLWENI TO HILL			
	FROM MOLWENI TAXI RANK TURN RIGHT TO AND THEN TURN BACK AT ASHLEY DRIVE TO		MAIN ROAD (R103) PROCEED TO A TAXI STOP NEAR BUS TOYOTA N TO MOLWENI BY THE SAME ROUTE.	
12.2	2206O52206PE00047575 - MOLWENI TO WATE	ERFALL.		
	RIGHT INTO INANDA ROAD AND DRIVE INTO	WATERFALL TAXI RANK AND THEN B	LINK RD AND THEN TURN RIGHT TO ROCK ROAD AND THEN TURN ACK TO MOLWENI TAXI RANK ALONG THE SAME ROUTE.	
12.3	2206NE2206RK00047577 - HILLCREST TO PIN	ETOWN.		
			LEFT TO M13 AND TURN LEFT TO OLD MAIN ROAD AND THEN TURN	
12.4	RIGHT TO ANDERSON ROAD AND INTO ANDERSON ROAD TAXI RANK AND RETURN TO HILLCREST TAXI RANK. 22060522060Y00047578 - MOLWENI TO KLOOF.			
	FROM MOLWENI TAXI RANK TURN RIGHT TO KRANSKLOOF NATURE RESERVE PROCEED	INANDA ROAD AND TURN LEFT TO L	INK ROAD AND TURN RIGHT INTO BRIDLE ROAD AND PROCEED PAST CH ROAD TURN RIGHT INTO OLD MAIN ROAD INTO VILLAGE	
12.5	SHOPPING CENTRE AND RETURN. 2206052206LS00047579 - MOLWENI TO DURB	AN		
	FROM MOLWENI TAXI RANK TURN RIGHT TO VALLEY AND PROCEED INTO DURBAN, TURN	INANDA ROAD, LEFT OLD MAIN ROAI I LEFT INTO BEREA ROAD NORTH, IN	D THEN TURN LEFT INTO M13 AND LEFT INTO N3 AT PARADISE ITO OLD DUTCH ROAD, TURN RIGHT INTO MARKET ROAD, RIGHT PROCEED INTO THE ALLOCATED TAXI RANK.	
	PROCEED DIRECTLY TO THE WESTERN FRE), LEFT INTO WEST STREET, LEFT INTO RUSSEL STREET AND NI TAXI RANK ALONG THE SAME ROUTE IN THE OPPOSITE	
12.6	DIRECTION.		N	
	22060Z2206PA00047581 - WYEBANK TO NEW GERMANY - PINETOWN AND RETURN. FROM WYEBANK TAXI RANK TURN LEFT TO HILLTOP ROAD, AND TURN LEFT INTO CRESCENT THEN TURN RIGHT INTO HILLTOP ROAD, TURN RIGHT INTO WYEBANK ROAD, AND TURN LEFT INTO GLAMIS ROAD, THEN CROSS INTO SANDER ROAD AND TURN LEFT INTO CONVENTRY AVENUE AND LEFT INTO SHEPSTONE ROAD, RIGHT INTO BLASE ROAD AND TURN RIGHT INTO CHELSEA AVENUE AND LEFT INTO ESCOM ROAD, LEFT VALLEY VIEW ROAD, RIGHT INTO LENNER ROAD, LEFT INTO FALCON ROAD, RIGHT INTO OTTO VOLEK ROAD, THEN PROCEED ON STAPLETON ROAD, RIGHT INTO OLD MAIN ROAD, RIGHT INTO ESCOM ROAD, LEFT INTO SUFFERT STREET, RIGHT INTO MASON STREET, RIGHT INTO OPENHEIMER STREET, LEFT INTO DEVON ROAD RIGHT INTO OPPENHEIMER STREET, RIGHT INTO BEVISS ROAD, LEFT INTO CHERRY ROAD, LEFT INTO HENWOOD ROAD AND TURN AROUND ON HENWOOD ROAD TO REJON CHERRY ROAD, LEFT INTO CHERRY ROAD, LEFT INTO CROMPTON STREET ALONG CROMPTON STREET, RIGHT INTO SCOTT ROAD, LEFT INTO CROMPTON STREET, RIGHT INTO GLENUGIE ROAD, THEN PROCEED ON MOODIE STREET, RIGHT INTO HILL STREET THEN JOIN ANDERSON ROAD AND RANK AT ANDERSON ROAD TAXI RANK AND RETURN TO WYBANK ALONG THE SAME ROUTE.			
12.7	2206OZ2206RK00047582 - WYEBANK TO PINE			
	AND TURN RIGHT INTO ALMOND AVENUE AN RIGHT INTO WYEBANK ROAD AND TURN RIG ROAD RIGHT MDONI CRESCENT, LEFT UMUN PIRRIE CRESCENT AND RIGHT INTO GLAMIS	ID RIGHT INTO ALOE AVENUE AND LE HT INTO THUTHUKA DRIVE AND LEFT IGA ROAD, RIGHT WYBANK ROAD TH ROAD THEN TURN RIGHT INTO BOSS WHICH BECOMES GLENUGIE ROAD	IRN RIGHT TO ORCHID AVENUE AND TURN LEFT INTO DAISY LANE EFT INTO CHERRY ROAD, AND TURN RIGHT INTO CIRCLE DRIVE AND TINTO WYEBANK ROAD, RIGHT INTO UMUNGA ROAD, LEFT UMUNGA IEN TURN LEFT INTO GLAMIS ROAD AND TURN RIGHT INTO GORDON SE STREET AND RIGHT INTO BOMMER ROAD CROSS INTO HIGH AND TURN RIGHT INTO KINGS ROAD AND LEFT INTO ANDERSON WYBANK TAXI RANK.	
	AND LEFT INTO WYBANK ROAD AND RIGHT II BOSSE STREET, RIGHT INTO BOHMER ROAD INTO BEARE DRIVE, CROSS TO JOIN FAIRVIET	NTO THUTHUKA DRIVE AND LEFT INT THEN CROSS INTO HIGH SREET AND W CRESCENT AND RIGHT INTO FERN INTO GLENUGIE ROAD AND TURN R	HT INTO UMDONI CRESCENT AND TURN LEFT INTO UMUNGA ROAD TO WYBANK ROAD, THEN LEFT INTO GLAMIS ROAD,TURN RIGHT INTO D RIGHT INTO MANORS ROAD AND RIGHT INTO DOONE ROAD,LEFT ULEIGH ROAD LEFT INTO TYRONE SPY,RIGHT INTO PADFIELD ROAD IGHT INTO KINGS ROAD AND LEFT INTO ANDERSON ROAD INTO XXI RANK.	
	WYBANK ROAD, RIGHT INTO MARIEVALE DRI PROCEED INTO KLOOFLANDS ROAD AND LE ROAD, LEFT INTO DOUGLAS ROAD AND TURN RIGHT INTO CHURCH ROAD, PROCEED TO W	VE AND TURN RIGHT INTO KRANTZVI FT INTO BUCKINGHAM ROAD AND LE I LEFT INTO KLOOF FALLS ROAD AND ILLINGDON AVENUE TURN RIGHT INT RN LEFT INTO OLD MAIN ROAD AND I	OKUHLE ROAD AND TURN RIGHT INTO ROCK AND TURN RIGHT INTO IEW ROAD AND TURN LEFT INTO EDWIN SWALES ROAD AND FET INTO EMOLWENI ROAD AND RIGHT INTO DAN PIENAAR D RIGHT INTO IMPANGELE ROAD,TURN LEFT INTO ABELIA ROAD AND TO PIONEER ROAD,PROCEED INTO OLD MAIN ROAD,AND TURN LEFT RIGHT INTO ANDERSON ROAD INTO ANDERSON TAXI RANK AND	

		transport Department: Transport Province of KwaZulu-Natal		GAZETTE LGKZNG16-2024-JUL REGION: ALL
12.8		0049196 - WYEBANK AND WESTMEAD.		
	RIGHT INTO WY ROAD, HILLCLIN ROAD, TURN LE TURN RIGHT IN	EBANK ROAD, PROCEED TO PIONEER RO IB ROAD INTO GOODWOOD ROAD, PROCE FT INTO SUKUZA ROAD, TURN RIGHT INTO TO ALBERT ROAD, TURN LEFT INTO WEST		CHMOND ROAD, TURN RIGHT TO TRAFFORD SAME ROUTE AND TURN RIGHT INTO HILLCLIMB DAD AND TURN LEFT INTO MALCOLM ROAD, D ROAD, CROSS INTO OLD MAIN ROAD AND
12.9	2206OZ21004R0	0049197 - WYEBANK TO DURBAN.		
	AVENUE, TURN I TOWARDS DUR AVENUE, RIGHT RETURN ALONG	RIGHT INTO SHEPSTONE ROAD, TURN LEF BAN, LEFT INTO BEREA ROAD NORTH, PRC INTO LANCERS LANE, RIGHT INTO WILLS I 3 WARWICK AVENUE/MARKET ROAD, LEFT	T INTO OLD MAIN ROAD, TURN RIGHT INTO ST CEED TO JOIN OLD DUTCH ROAD, RIGHT INT ROAD AND RANK AT WILLS ROAD TAXI RANK.	O MARKET ROAD, RIGHT INTO UNIVERSITY EET AND PROCEED DIRECTLY INTO WESTERN
12.10	2206RK2206RK0	0047568 - MOLWENI TO PINETOWN		
		13 PROCEED AND TURN LEFT INTO OLD N	D AND PROCEED PASS WATERFALL TO HILL IAIN ROAD AND TURN RIGHT TO ANDERSON F	CREST THEN TURN LEFT TO OLD MAIN ROAD RD. INTO ANDERSON RD. TAXI RANK AND
12.11	2206RK2206RK0	0047569 - MOLWENI TO NEW GERMANY		
	MAIN ROAD IN F	INETOWN AND TURN LEFT TO GLENUGIE	D PROCEED TURN LEFT OLD MAIN RD. AND 1 RD. AND THEN TURN RIGHT TO LAUTH ROAD TURN AROUND AND RETURN BY THE SAME R	AND TURN LEFT TO CROMPTON STREET AND
12.12	2206RK2206R40	0047571 - MOLWENI TO WESTMEAD.		
			TURN LEFT OLD MAIN ROAD AND TURN LEFT EFT ALEXANDER ROAD AND RETURN BY THE	

-

	transport Department: Transport Province of KwaZulu-Natal		GAZETTE LGKZNG16-2024-JUL REGION: ALL		
1)	Application Number: APP0179100	2)	Gazette Number: LGKZNG16-2024-JUL		
3)	Applicant: DX NXUMALO ID NO. 7706135622087 Association: ST WENDOLINS KLAARWATER TAXI OWNERS ASS.	4)	Applicant Address: 55 BEARE DRIVE PADFIELD DRIVE		
5)	Existing Licence Holder: RG KHONNEY ID NO. 6202240451084	6)	3610 Existing Licence Holder Address: 10705 MZAMO RD ISIZINDA ST WENDOLINS		
			3609		
7)	Type of application: NORMAL TRANSFER	8)	Operating Licence Number: LGKZN1503002960		
9)	Vehicle Type: MINIBUS	10)	1 X 15 (SEATED) + 0 (STANDING)		
11)	Region: DURBAN WEST				
12.1	2206R62206RK00051171 - ST WENDOLINS TO PINETOWN				
	FROM APPROVED TAXI RANK IN ST WENDOLINS TURN RIGHT INTO M1 HOSPITAL ROAD, LEFT INTO MARIANHILL HOSPITAL TAXI RANK AND By LEFT INTO M1 (RICHMOND ROAD) TURN LEFT INTO WESTMEAD ROAD, RIGHT INTO ALEXANDER ROAD, TURN LEFT INTO M1 (RICHMOND ROAI INTO ANDERSON TAXI RANK AND BACK TO ST WENDOLINS TAXI RANK	ACK INTO HO TURN RIGHT D) BECOMING	SPITAL ROAD, TURN LEFT INTO ABBOT FRANCIS ROAD, TURN INTO CIRCUIT ROAD, TURN RIGHT INTO CLARK ROAD, TURN		
	FROM ST WENDOLINS TAXI RANK ALONG KLAARWATER ROAD TO KLAARWATER, TURN RIGHT INTO INTAKE ROAD, TURN LEFT INTO M1 (RICHMOND ROAD), TURN LEFT INTO ABBOT FRANCIS ROAD, TURN RIGHT INTO HOSPITAL ROAD, LEFT INTO MARIANHILL HOSPITAL TAXI RANK AND BACK INTO HOSPITAL ROAD, TURN LEFT INTO ABBOT FRANCIS ROAD, TURN RIGHT INTO HOSPITAL ROAD, LEFT INTO MARIANHILL HOSPITAL TAXI RANK AND BACK INTO HOSPITAL ROAD, TURN LEFT INTO ABBOT FRANCIS ROAD, TURN LEFT INTO M1 (RICHMOND ROAD) TURN LEFT INTO WESTMEAD ROAD, TURN RIGHT INTO CIRCUIT ROAD, TURN RIGHT INTO CLARK ROAD, TURN RIGHT INTO ALEXANDER ROAD, TURN LEFT INTO M1 (RICHMOND ROAD) BEOCMING OLI MAIN ROAD, TURN RIGHT INTO ANDERSON ROAD STRAIGHT INTO ANDERSON TAXI RANK AND BACK TO KLAARWATER TAXI RANK AND ST WENDOLINS TAXI RANK.				
	FROM ST WENDOLINS TAXI RANK INTO KLAARWATER ROAD, RIGHT INTO DERMAT ROAD TO LUGANDA, TURN LEFT INTO INTAKE ROAD, TURN LEFT INTO M1 (RICHMOND ROAD), TURN LEFT INTO ABBOT FRANCIS ROAD, TURN RIGHT INTO HOSPITAL ROAD, LEFT INTO MARIANHILL HOSPITAL TAXI RANK AND BACK INTO HOSPITAL ROAD, TURN LEFT INTO ABBOT FRANCIS ROAD, TURN RIGHT INTO HOSPITAL ROAD, LEFT INTO MI WESTMEAD ROAD, TURN RIGHT INTO CIRCUIT ROAD, TURN RIGHT INTO CLARK ROAD, TURN RIGHT INTO ALEXANDER ROAD, TURN LEFT INTO MI (RICHMOND ROAD) BECOMING OLD MAIN ROAD, TURN RIGHT INTO ANDERSON ROAD STRAIGHT INTO ANDERSON TAXI RANK AND BACK INTO LUGAND TAXI. RANK KLAARWATER TAXI RANK AND ST WENDOLINS TAXI RANK.				
	FROM ST WENDOLINS TAXI RANK TO WELDEDATCH WEST INTO DERM TURN LEFT INTO M1 (RICHMOND ROAD) TURN LEFT INTO ABBOT FRAN HOSPITAL TAXI RANK AND BACK INTO HOSPITAL ROAD, TURN LEFT IN INTO WESTMEAD ROAD, TURN RIGHT INTO CIRCUIT ROAD, TURN RIGH M1 (RICHMOND ROAD) BECOMING OLD MAIN ROAD.	ICIS ROAD, T TO ABBOT FF	URN RIGHT INTO HOSPITAL ROAD, LEFT INTO MARIANHILL RANCIS ROAD, TURN LEFT INTO M1 (RICHMOND ROAD) TURN LEFT		
12.2	2206R621004R00048151 - ST WENDOLINS - DURBAN VIA JACOBS				
	FROM ST WENDOLINS TAXI RANK TO WELBEDATCH WEST INTO DERM. TURN RIGHT INTO M1 (HIGGINSON HIGHWAY), TURN LEFT INTO SOUTT QUALITY STREET, TURN RIGHT INTO M4 PROCEED TO DURBAN, TURN NO.107 WARWICK AVENUE AND RETURN TO ST WENDOLINS TAXI RANI	I COAST ROA LEFT INTO S	AD (R102) TURN LEFT INTO BARRIER LANE, TURN LEFT INTO		
12.3	2206R62209WC00048152 - ST WENDOLINS TO ISIPINGO				
	FROM ST WENDOLINS TAXI RANK TO WELBEDACTH WEST INTO DERM. TURN RIGHT INTO M1 (HIGGINSON HIGHWAY), TURN LEFT INTO SOUTH OLD MAIN ROAD (M35), RIGHT ALEXANDER AVENUE INTO TAXI RANK A	I COAST ROA	AD (R102) TURN LEFT INTO PRINCE MCWAYIZENI DRIVE, LEFT INTO		
12.4	2206R621004R00048150 - ST WENDOLINS TO DURBAN				
	2.1 FROM APPROVED TAXI RANK IN ST WENDOLINS, TURN RIGHT INTO ROAD, TURN RIGHT INTO MARKET ROAD, RIGHT INTO SERVICE ROAD RETURN.				
	2.2 FROM ST WENDOLINS TAXI RANK ALONG KLAARWATER ROAD TO F TURN LEFT INTO OLD DUTCH ROAD, JOINING ALICE STREET TURN RIG STREET, TURN LEFT INTO LEOPOLD STREET, LEFT MARKET ROAD, RIC RANK NO.107 AND BACK TO KLAARWATER AND ST WENDOLINS TAXI R	HT INTO SOL	DIERS WAY, RIGHT INTO PINE STREET, TURN RIGHT INTO RUSSEL		
	2.3 FROM ST WENDOLINS TAXI RANK ALONG KLAARWATER ROAD, DEF RIGHT INTO N3, TURN LEFT INTO OLD DUTCH ROAD, RIGHT MARKET R WARWICK PLACE PROCEED TO TAXI RANK NO.107 AND BACK TO LUGA	OAD, RIGHT	SERVICE ROAD BEHIND ENGLISH MARKET, TURN LEFT INTO		
	2.4 FROM ST WENDOLINS TAXI RANK TO WELBEDATCH WEST INTO DE SAVANNA DRIVE, TURN RIGHT INTO M1, TURN LEFT INTO HANS DETTM TURN RIGHT INTO STAPLETON ROAD, TURN RIGHT M13, TURN LEFT IN SERVICE ROAD BEHIND ENGLISH MARKET, RIGHT INTO WARWICK AVE WENDOLINS TAXI RANK.	1AN HIGHWA` ITO N3, TURN	Y (M34) INTO LIMPUS ROAD, LEFT INTO (M5) UNDERWOOD ROAD, I LEFT INTO OLD DUTCH ROAD, RIGHT MARKET ROAD, RIGHT		
12.5	KZNNRCBC601NS114471 - ST WENDOLINS TO RK KHAN HOSPITAL				
	BB FROM ST WENDOLINS TAXI RANK, LEFT TO M1. PICK UP PASSENGE	RS. RIGHT T	O RANK 109 NEXT NEXT TO ST WENDOLINS TAXI RANK.		

		transport Department: Transport Province of KwaZulu-Natal		GAZETTE LGKZNG16-2024-JUL REGION: ALL
1)	Application Nur	nber: APP0157698	2)	Gazette Number: LGKZNG16-2024-JUL
3)	Applicant: MA M ID NO. 66070554 Association: PM		4)	Applicant Address: P O BOX 78 PLESSISLEAR 3216
5)	Existing Licence ID NO. NOT APP	e Holder: NOT APPLICABLE ² LICABLE	6)	Existing Licence Holder Address: NOT APPLICABLE
7)	Type of applicat	ion: ADD AUTHORISATIONS/ROUTES	8)	Operating Licence Number: LGKZN0403002758
9)	Vehicle Type: M	INIBUS	10)	1 X 13 (SEATED) + 0 (STANDING)
11)	Region: UMGUN	IGUNDLOVU		
12.1	FROM SYMONS ROAD JOIN N3 F PROCEED AND DROP OFF PASS RETURN ROUTE FROM TONGAAT HIGHWAY) PRO PROCEED PASS	ROCEED ALONG N3 AND TURN LEFT TO JOIN N2 PROC I TURN LEFT TO MAIN ROAD (GOPALALL HURBANS ROAD SENGERS AND PICK UP PASSENGERS AND RETURN BA(TAXI RANK INTO MARKET LANE THEN TURN LEFT INTO CEED AND TURN RIGHT TO TONGAAT PLAZA AND JOIN I	EED AND TA)) PROCEED CK.) MAIN ROAE N2 PROCEEL	Z STREET, LEFT TO ALBERT LUTHULI STREET BECOMING DURBAN KE TONGAAT OFF RAMPTURN LEFT INTO M43 (WATSON HIGHWAY) AND TURN RIGHT TO MARKET LANE TO TONGAAT TAXI RANK 0 (GOPALALL HURBANS ROAD) TURN RIGHT TO M43 (WATSON 0 AND TAKE N3 PIETERMARITZBURG AT SPAGHETTI JUNCTION MOTALA OFF RAMP TURN LEFT TO CHURCH STREET RIGHT INTO
12.2	FROM APPROVE PROCEED TO N TURN LEFT TO I	EW ENGLAND ROAD TURN RIGHT TO N3 PROCEED STR/	AIGHT WITH	TO LANGALIBALELE STREET, TURN RIGHT TO BOSHOFF STREET N3 THEN TURN LEFT TO N2 AND TURN RIGHT TO P237 ROAD, XI RANK. OFFLOAD AND RETURN WITH PASSENGERS TO

		transport Department: Transport Province of KwaZulu-Natal		GAZETTE LGKZNG16-2024-JUL REGION: ALL
1)	Application Nur	nber: APP0157697	2)	Gazette Number: LGKZNG16-2024-JUL
3)	Applicant: MA M ID NO. 66070554 Association: PM		4)	Applicant Address: P O BOX 78 PLESSISLEAR 3216
5)	Existing Licence ID NO. NOT APP	e Holder: NOT APPLICABLE ² LICABLE	6)	Existing Licence Holder Address: NOT APPLICABLE
7)	Type of applicat	ion: ADD AUTHORISATIONS/ROUTES	8)	Operating Licence Number: LGKZN0403003082
9)	Vehicle Type: M	INIBUS	10)	1 X 15 (SEATED) + 0 (STANDING)
11)	Region: UMGUN	IGUNDLOVU		
12.1	FROM SYMONS ROAD JOIN N3 F PROCEED AND DROP OFF PASS RETURN ROUTE FROM TONGAAT HIGHWAY) PRO PROCEED PASS	ROCEED ALONG N3 AND TURN LEFT TO JOIN N2 PROCE TURN LEFT TO MAIN ROAD (GOPALALL HURBANS ROAD SENGERS AND PICK UP PASSENGERS AND RETURN BAG TAXI RANK INTO MARKET LANE THEN TURN LEFT INTO CEED AND TURN RIGHT TO TONGAAT PLAZA AND JOIN T	EED AND TA) PROCEED CK.) MAIN ROAD N2 PROCEED	Z STREET, LEFT TO ALBERT LUTHULI STREET BECOMING DURBAN KE TONGAAT OFF RAMPTURN LEFT INTO M43 (WATSON HIGHWAY) AND TURN RIGHT TO MARKET LANE TO TONGAAT TAXI RANK 0 (GOPALALL HURBANS ROAD) TURN RIGHT TO M43 (WATSON 0 AND TAKE N3 PIETERMARITZBURG AT SPAGHETTI JUNCTION MOTALA OFF RAMP TURN LEFT TO CHURCH STREET RIGHT INTO
12.2	FROM APPROVE PROCEED TO N TURN LEFT TO I	EW ENGLAND ROAD TURN RIGHT TO N3 PROCEED STR/	AIGHT WITH	TO LANGALIBALELE STREET, TURN RIGHT TO BOSHOFF STREET N3 THEN TURN LEFT TO N2 AND TURN RIGHT TO P237 ROAD, XI RANK. OFFLOAD AND RETURN WITH PASSENGERS TO

		transport Department: Transport Province of KwaZulu-Natal		GAZETTE LGKZNG16-2024-JUL REGION: ALL
1)	Application Nun	nber: APP0157691	2)	Gazette Number: LGKZNG16-2024-JUL
3)	Applicant: BD B ID NO. 58062609 Association: PM		4)	Applicant Address: 92 PASTORAL ROAD PIETERMARITZBURG 3201
5)	Existing Licence ID NO. NOT APF	e Holder: NOT APPLICABLE LICABLE	6)	Existing Licence Holder Address: NOT APPLICABLE
7)	Type of applicat	ion: ADD AUTHORISATIONS/ROUTES	8)	Operating Licence Number: LGKZN0403000163
9)	Vehicle Type: M	INIBUS	10)	1 X 15 (SEATED) + 0 (STANDING)
11)	Region: UMGUN	IGUNDLOVU		
12.1	FROM SYMONS ROAD JOIN N3 F PROCEED AND DROP OFF PASS RETURN ROUTE FROM TONGAAT HIGHWAY) PRO PROCEED PASS	ROCEED ALONG N3 AND TURN LEFT TO JOIN N2 PROC TURN LEFT TO MAIN ROAD (GOPALALL HURBANS ROA ENGERS AND PICK UP PASSENGERS AND RETURN B/ TAXI RANK INTO MARKET LANE THEN TURN LEFT INT SEED AND TURN RIGHT TO TONGAAT PLAZA AND JOIN	CEED AND TA D) PROCEED ACK. O MAIN ROAL N2 PROCEEL	Z STREET, LEFT TO ALBERT LUTHULI STREET BECOMING DURBAN KE TONGAAT OFF RAMPTURN LEFT INTO M43 (WATSON HIGHWAY) AND TURN RIGHT TO MARKET LANE TO TONGAAT TAXI RANK D (GOPALALL HURBANS ROAD) TURN RIGHT TO M43 (WATSON D AND TAKE N3 PIETERMARITZBURG AT SPAGHETTI JUNCTION MOTALA OFF RAMP TURN LEFT TO CHURCH STREET RIGHT INTO
12.2	FROM APPROVE PROCEED TO N TURN LEFT TO I	EW ENGLAND ROAD TURN RIGHT TO N3 PROCEED STR	RAIGHT WITH	TO LANGALIBALELE STREET, TURN RIGHT TO BOSHOFF STREET N3 THEN TURN LEFT TO N2 AND TURN RIGHT TO P237 ROAD, XI RANK. OFFLOAD AND RETURN WITH PASSENGERS TO

		transport Department: Transport Province of KwaZulu-Natal		GAZETTE LGKZNG16-2024-JUL REGION: ALL
1)	Application Nun	iber: APP0157675	2)	Gazette Number: LGKZNG16-2024-JUL
3)	Applicant: BD B ID NO. 58062609 Association: PM		4)	Applicant Address: 92 PASTORAL ROAD PIETERMARITZBURG 3201
5)	Existing Licence ID NO. NOT APP	e Holder: NOT APPLICABLE LICABLE	6)	Existing Licence Holder Address: NOT APPLICABLE
7)	Type of applicat	ion: ADD AUTHORISATIONS/ROUTES	8)	Operating Licence Number: LGKZN0403000228
9)	Vehicle Type: M	INIBUS	10)	1 X 15 (SEATED) + 0 (STANDING)
11)	Region: UMGUN	GUNDLOVU		
12.1	FROM SYMONS ROAD JOIN N3 P PROCEED AND DROP OFF PASS RETURN ROUTE FROM TONGAAT HIGHWAY) PRO(PROCEED PASS	ROCEED ALONG N3 AND TURN LEFT TO JOIN N2 PROCE TURN LEFT TO MAIN ROAD (GOPALALL HURBANS ROAD) ENGERS AND PICK UP PASSENGERS AND RETURN BAC TAXI RANK INTO MARKET LANE THEN TURN LEFT INTO SEED AND TURN RIGHT TO TONGAAT PLAZA AND JOIN N	EED AND TA) PROCEED CK. MAIN ROAL	Z STREET, LEFT TO ALBERT LUTHULI STREET BECOMING DURBAN KE TONGAAT OFF RAMPTURN LEFT INTO M43 (WATSON HIGHWAY) AND TURN RIGHT TO MARKET LANE TO TONGAAT TAXI RANK 0 (GOPALALL HURBANS ROAD) TURN RIGHT TO M43 (WATSON 0 AND TAKE N3 PIETERMARITZBURG AT SPAGHETTI JUNCTION MOTALA OFF RAMP TURN LEFT TO CHURCH STREET RIGHT INTO
12.2	FROM APPROVE PROCEED TO NI TURN LEFT TO I	W ENGLAND ROAD TURN RIGHT TO N3 PROCEED STRA	AIGHT WITH	TO LANGALIBALELE STREET, TURN RIGHT TO BOSHOFF STREET N3 THEN TURN LEFT TO N2 AND TURN RIGHT TO P237 ROAD, XI RANK. OFFLOAD AND RETURN WITH PASSENGERS TO

		transport Department: Transport Province of KwaZulu-Natal		GAZETTE LGKZNG16-2024-JUL REGION: ALL
1)	Application Nun	nber: APP0157672	2)	Gazette Number: LGKZNG16-2024-JUL
3)	Applicant: ZFS 2 ID NO. 90092505 Association: PM		4)	Applicant Address: 36 REMINGTON PARK 555 ALEXANDER ROAD BISLEY PIETERMARITZBURG
5)	Existing Licence ID NO. NOT APP	e Holder: NOT APPLICABLE LICABLE	6)	3201 Existing Licence Holder Address: NOT APPLICABLE
7)	Type of applicat	ion: ADD AUTHORISATIONS/ROUTES	8)	Operating Licence Number: LGKZN0403003179
9)	Vehicle Type: M	INIBUS	10)	1 X 13 (SEATED) + 0 (STANDING)
11)	Region: UMGUN	IGUNDLOVU		
12.1	FROM SYMONS ROAD JOIN N3 P PROCEED AND DROP OFF PASS RETURN ROUTE FROM TONGAAT HIGHWAY) PROC PROCEED PASS	ROCEED ALONG N3 AND TURN LEFT TO JOIN N2 PROC I'URN LEFT TO MAIN ROAD (GOPALALL HURBANS ROAD SENGERS AND PICK UP PASSENGERS AND RETURN BA TAXI RANK INTO MARKET LANE THEN TURN LEFT INTO SEED AND TURN RIGHT TO TONGAAT PLAZA AND JOIN I	EED AND TA)) PROCEED CK.) MAIN ROAE N2 PROCEEL	Z STREET, LEFT TO ALBERT LUTHULI STREET BECOMING DURBAN KE TONGAAT OFF RAMPTURN LEFT INTO M43 (WATSON HIGHWAY) AND TURN RIGHT TO MARKET LANE TO TONGAAT TAXI RANK D (GOPALALL HURBANS ROAD) TURN RIGHT TO M43 (WATSON D AND TAKE N3 PIETERMARITZBURG AT SPAGHETTI JUNCTION MOTALA OFF RAMP TURN LEFT TO CHURCH STREET RIGHT INTO
12.2	FROM APPROVE PROCEED TO N TURN LEFT TO I	EW ENGLAND ROAD TURN RIGHT TO N3 PROCEED STR.	AIGHT WITH	TO LANGALIBALELE STREET, TURN RIGHT TO BOSHOFF STREET N3 THEN TURN LEFT TO N2 AND TURN RIGHT TO P237 ROAD, XI RANK. OFFLOAD AND RETURN WITH PASSENGERS TO

		transport Department: Transport Province of KwaZulu-Natal		GAZETTE LGKZNG16-2024-JUL REGION: ALL
1)	Application Nur	nber: APP0157665	2)	Gazette Number: LGKZNG16-2024-JUL
3)	Applicant: ZFS 3 ID NO. 90092505 Association: PN		4)	Applicant Address: 555 ALEXANDER ROAD 36 REMINGTON PARK BISLEY PIETERMARITZBURG
				3201
5)	Existing Licence ID NO. NOT APP	e Holder: NOT APPLICABLE PLICABLE	6)	Existing Licence Holder Address: NOT APPLICABLE
7)	Type of applicat	ion: ADD AUTHORISATIONS/ROUTES	8)	Operating Licence Number: LGKZN0403003177
9)	Vehicle Type: M	INIBUS	10)	1 X 15 (SEATED) + 0 (STANDING)
11)	Region: UMGUN	IGUNDLOVU		
12.1	FROM SYMONS ROAD JOIN N3 F PROCEED AND DROP OFF PASS RETURN ROUTE FROM TONGAA HIGHWAY) PRO PROCEED PASS	ROCEED ALONG N3 AND TURN LEFT TO JOIN N2 PROC TURN LEFT TO MAIN ROAD (GOPALALL HURBANS ROAD SENGERS AND PICK UP PASSENGERS AND RETURN BA TAXI RANK INTO MARKET LANE THEN TURN LEFT INT CEED AND TURN RIGHT TO TONGAAT PLAZA AND JOIN	EED AND TA D) PROCEED CK. D MAIN ROAL N2 PROCEEI	Z STREET, LEFT TO ALBERT LUTHULI STREET BECOMING DURBAN KE TONGAAT OFF RAMPTURN LEFT INTO M43 (WATSON HIGHWAY) AND TURN RIGHT TO MARKET LANE TO TONGAAT TAXI RANK D (GOPALALL HURBANS ROAD) TURN RIGHT TO M43 (WATSON D AND TAKE N3 PIETERMARITZBURG AT SPAGHETTI JUNCTION MOTALA OFF RAMP TURN LEFT TO CHURCH STREET RIGHT INTO
12.2	FROM APPROVE PROCEED TO N TURN LEFT TO I	EW ENGLAND ROAD TURN RIGHT TO N3 PROCEED STR	AIGHT WITH	T O LANGALIBALELE STREET, TURN RIGHT TO BOSHOFF STREET N3 THEN TURN LEFT TO N2 AND TURN RIGHT TO P237 ROAD, XI RANK. OFFLOAD AND RETURN WITH PASSENGERS TO

		transport Department: Transport Province of KwaZulu-Natal		GAZETTE LGKZNG16-2024-JUL REGION: ALL
1)	Application Nun	nber: APP0157660	2)	Gazette Number: LGKZNG16-2024-JUL
3)	Applicant: ZFS 2 ID NO. 90092505 Association: PM		4)	Applicant Address: 36 REMINGTON PARK 555 ALEXANDER ROAD BISLEY PIETERMARITZBURG
5)	Existing Licence ID NO. NOT APP	e Holder: NOT APPLICABLE LICABLE	6)	3201 Existing Licence Holder Address: NOT APPLICABLE
7)	Type of applicat	ion: ADD AUTHORISATIONS/ROUTES	8)	Operating Licence Number: LGKZN0403003176
9)	Vehicle Type: M	INIBUS	10)	1 X 15 (SEATED) + 0 (STANDING)
11)	Region: UMGUN	IGUNDLOVU		
12.1	FROM SYMONS ROAD JOIN N3 P PROCEED AND DROP OFF PASS RETURN ROUTE FROM TONGAAT HIGHWAY) PROC PROCEED PASS	ROCEED ALONG N3 AND TURN LEFT TO JOIN N2 PROC I'URN LEFT TO MAIN ROAD (GOPALALL HURBANS ROAD SENGERS AND PICK UP PASSENGERS AND RETURN BA(TAXI RANK INTO MARKET LANE THEN TURN LEFT INTO SEED AND TURN RIGHT TO TONGAAT PLAZA AND JOIN I	EED AND TA)) PROCEED CK.) MAIN ROAE N2 PROCEEL	Z STREET, LEFT TO ALBERT LUTHULI STREET BECOMING DURBAN KE TONGAAT OFF RAMPTURN LEFT INTO M43 (WATSON HIGHWAY) AND TURN RIGHT TO MARKET LANE TO TONGAAT TAXI RANK D (GOPALALL HURBANS ROAD) TURN RIGHT TO M43 (WATSON D AND TAKE N3 PIETERMARITZBURG AT SPAGHETTI JUNCTION MOTALA OFF RAMP TURN LEFT TO CHURCH STREET RIGHT INTO
12.2	FROM APPROVE PROCEED TO N TURN LEFT TO I	EW ENGLAND ROAD TURN RIGHT TO N3 PROCEED STR.	AIGHT WITH	TO LANGALIBALELE STREET, TURN RIGHT TO BOSHOFF STREET N3 THEN TURN LEFT TO N2 AND TURN RIGHT TO P237 ROAD, XI RANK. OFFLOAD AND RETURN WITH PASSENGERS TO

		transport Department: Transport Province of KwaZulu-Natal		GAZETTE LGKZNG16-2024-JUL REGION: ALL
1)	Application Num	ber: APP0157490	2)	Gazette Number: LGKZNG16-2024-JUL
3)	Applicant: ME TH ID NO. 73071353 Association: PM		4)	Applicant Address: 17 RIVERTON ROAD PIETERMARITZBURG 3201
5)	Existing Licence ID NO. NOT APP	Holder: NOT APPLICABLE LICABLE	6)	Existing Licence Holder Address: NOT APPLICABLE
7)	Type of applicati	on: ADD AUTHORISATIONS/ROUTES	8)	Operating Licence Number: LGKZN0403002282
9)	Vehicle Type: MI	NIBUS	10)	1 X 15 (SEATED) + 0 (STANDING)
11)	Region: UMGUN	GUNDLOVU		
12.1	FROM SYMONS (ROAD JOIN N3 PI PROCEED AND T DROP OFF PASS RETURN ROUTE FROM TONGAAT HIGHWAY) PROC PROCEED PASS	ROCEED ALONG N3 AND TURN LEFT TO JOIN N2 PROCE URN LEFT TO MAIN ROAD (GOPALALL HURBANS ROAD) ENGERS AND PICK UP PASSENGERS AND RETURN BAC TAXI RANK INTO MARKET LANE THEN TURN LEFT INTO IEED AND TURN RIGHT TO TONGAT PLAZA AND JOIN N	ED AND TA PROCEED K. MAIN ROAE	Z STREET, LEFT TO ALBERT LUTHULI STREET BECOMING DURBAN KE TONGAAT OFF RAMPTURN LEFT INTO M43 (WATSON HIGHWAY) AND TURN RIGHT TO MARKET LANE TO TONGAAT TAXI RANK 0 (GOPALALL HURBANS ROAD) TURN RIGHT TO M43 (WATSON 0 AND TAKE N3 PIETERMARITZBURG AT SPAGHETTI JUNCTION MOTALA OFF RAMP TURN LEFT TO CHURCH STREET RIGHT INTO
12.2	FROM APPROVE PROCEED TO NE TURN LEFT TO IN	W ENGLAND ROAD TURN RIGHT TO N3 PROCEED STRA	GHT WITH	TO LANGALIBALELE STREET, TURN RIGHT TO BOSHOFF STREET N3 THEN TURN LEFT TO N2 AND TURN RIGHT TO P237 ROAD, XI RANK. OFFLOAD AND RETURN WITH PASSENGERS TO

	Depa Trans	artment: sport ince of KwaZulu-Natal		GAZETTE LGKZNG16-2024-JUL REGION: ALL
1)	Application Number: A	PP0157487	2)	Gazette Number: LGKZNG16-2024-JUL
3)	Applicant: M MOFOKEN ID NO. 3910155314088 Association: PMBURG	NG LONG DISTANCE TAXI ASSOCIATION	4)	Applicant Address: 111 CORBETT CRESCENT WESTGATE PIETERMARITZBURG
5)	Existing Licence Holde ID NO. NOT APPLICABL		6)	3201 Existing Licence Holder Address: NOT APPLICABLE
7)	Type of application: AD	D AUTHORISATIONS/ROUTES	8)	Operating Licence Number: LGKZN0403002820
9)	Vehicle Type: MINIBUS		10)	1 X 15 (SEATED) + 0 (STANDING)
11)	Region: UMGUNGUNDI	LOVU		
12.1	FROM SYMONS CENTE / ROAD JOIN N3 PROCEED PROCEED AND TURN LE DROP OFF PASSENGER RETURN ROUTE FROM TONGAAT TAXI R. HIGHWAY) PROCEED AM	D ALONG N3 AND TURN LEFT TO JOIN N2 PROCI IFT TO MAIN ROAD (GOPALALL HURBANS ROAD S AND PICK UP PASSENGERS AND RETURN BAG ANK INTO MARKET LANE THEN TURN LEFT INTO ID TURN RIGHT TO TONGAAT PLAZA AND JOIN I HILL TOLL PLAZA PROCEED ON THE N3 AND TA	EED AND TA) PROCEED CK.) MAIN ROAE N2 PROCEEL	Z STREET, LEFT TO ALBERT LUTHULI STREET BECOMING DURBAN KE TONGAAT OFF RAMPTURN LEFT INTO M43 (WATSON HIGHWAY) AND TURN RIGHT TO MARKET LANE TO TONGAAT TAXI RANK 0 (GOPALALL HURBANS ROAD) TURN RIGHT TO M43 (WATSON 0 AND TAKE N3 PIETERMARITZBURG AT SPAGHETTI JUNCTION MOTALA OFF RAMP TURN LEFT TO CHURCH STREET RIGHT INTO
12.2	FROM APPROVED MARK PROCEED TO NEW ENG TURN LEFT TO INYATHI	LAND ROAD TURN RIGHT TO N3 PROCEED STR/	AIGHT WITH	TO LANGALIBALELE STREET, TURN RIGHT TO BOSHOFF STREET N3 THEN TURN LEFT TO N2 AND TURN RIGHT TO P237 ROAD, XI RANK. OFFLOAD AND RETURN WITH PASSENGERS TO

		transport Department: Transport Province of KwaZulu-Natal		GAZETTE LGKZNG16-2024-JUL REGION: ALL
1)	Application Nun	nber: APP0157486	2)	Gazette Number: LGKZNG16-2024-JUL
3)	Applicant: BM H ID NO. 55071252 Association: PM		4)	Applicant Address: P O BOX 337 UNDERBERG 3257
5)	Existing Licence ID NO. NOT APF	e Holder: NOT APPLICABLE 'LICABLE	6)	Existing Licence Holder Address: NOT APPLICABLE
7)	Type of applicat	ion: ADD AUTHORISATIONS/ROUTES	8)	Operating Licence Number: LGKZN0403001019
9)	Vehicle Type: M		10)	1 X 15 (SEATED) + 0 (STANDING)
11)	Region: UMGUN	IGUNDLOVU		
12.1	FROM SYMONS ROAD JOIN N3 F PROCEED AND DROP OFF PASS RETURN ROUTE FROM TONGAAT HIGHWAY) PRO PROCEED PASS	ROCEED ALONG N3 AND TURN LEFT TO JOIN N2 PROC TURN LEFT TO MAIN ROAD (GOPALALL HURBANS ROAD SENGERS AND PICK UP PASSENGERS AND RETURN BAG TAXI RANK INTO MARKET LANE THEN TURN LEFT INTO SEED AND TURN RIGHT TO TONGAAT PLAZA AND JOIN I	EED AND TA) PROCEED CK.) MAIN ROAD N2 PROCEED	Z STREET, LEFT TO ALBERT LUTHULI STREET BECOMING DURBAN KE TONGAAT OFF RAMPTURN LEFT INTO M43 (WATSON HIGHWAY) AND TURN RIGHT TO MARKET LANE TO TONGAAT TAXI RANK 0 (GOPALALL HURBANS ROAD) TURN RIGHT TO M43 (WATSON 0 AND TAKE N3 PIETERMARITZBURG AT SPAGHETTI JUNCTION MOTALA OFF RAMP TURN LEFT TO CHURCH STREET RIGHT INTO
12.2	FROM APPROVE PROCEED TO N TURN LEFT TO I	EW ENGLAND ROAD TURN RIGHT TO N3 PROCEED STR.	AIGHT WITH	TO LANGALIBALELE STREET, TURN RIGHT TO BOSHOFF STREET N3 THEN TURN LEFT TO N2 AND TURN RIGHT TO P237 ROAD, XI RANK. OFFLOAD AND RETURN WITH PASSENGERS TO

		transport Department: Transport Province of KwaZulu-Natal		GAZETTE LGKZNG16-2024-JUL REGION: ALL
1)	Application Nur	nber: APP0157481	2)	Gazette Number: LGKZNG16-2024-JUL
3)	Applicant: BD B ID NO. 58062609 Association: PN		4)	Applicant Address: 92 PASTORAL ROAD PIETERMARITZBURG 3201
5)	Existing Licence ID NO. NOT APP	e Holder: NOT APPLICABLE PLICABLE	6)	Existing Licence Holder Address: NOT APPLICABLE
7)	Type of applicat	ion: ADD AUTHORISATIONS/ROUTES	8)	Operating Licence Number: LGKZN0403000480
9)	Vehicle Type: M	INIBUS	10)	1 X 15 (SEATED) + 0 (STANDING)
11)	Region: UMGUN	IGUNDLOVU		
12.1	FROM SYMONS ROAD JOIN N3 F PROCEED AND DROP OFF PASS RETURN ROUTE FROM TONGAAT HIGHWAY) PRO PROCEED PASS	ROCEED ALONG N3 AND TURN LEFT TO JOIN N2 PROC TURN LEFT TO MAIN ROAD (GOPALALL HURBANS ROA) SENGERS AND PICK UP PASSENGERS AND RETURN BA TAXI RANK INTO MARKET LANE THEN TURN LEFT INT CEED AND TURN RIGHT TO TONGAAT PLAZA AND JOIN	CEED AND TA D) PROCEED ACK. O MAIN ROAE N2 PROCEEL	Z STREET, LEFT TO ALBERT LUTHULI STREET BECOMING DURBAN KE TONGAAT OFF RAMPTURN LEFT INTO M43 (WATSON HIGHWAY) AND TURN RIGHT TO MARKET LANE TO TONGAAT TAXI RANK 0 (GOPALALL HURBANS ROAD) TURN RIGHT TO M43 (WATSON 0 AND TAKE N3 PIETERMARITZBURG AT SPAGHETTI JUNCTION MOTALA OFF RAMP TURN LEFT TO CHURCH STREET RIGHT INTO
12.2	FROM APPROVE PROCEED TO N TURN LEFT TO I	EW ENGLAND ROAD TURN RIGHT TO N3 PROCEED STF	RAIGHT WITH	TO LANGALIBALELE STREET, TURN RIGHT TO BOSHOFF STREET N3 THEN TURN LEFT TO N2 AND TURN RIGHT TO P237 ROAD, XI RANK. OFFLOAD AND RETURN WITH PASSENGERS TO

		transport Department: Transport Province of KwaZulu-Natal		GAZETTE LGKZNG16-2024-JUL REGION: ALL
1)	Application Nun	nber: APP0157480	2)	Gazette Number: LGKZNG16-2024-JUL
3)	Applicant: MA M ID NO. 66070554 Association: PM		4)	Applicant Address: P O BOX 78 PLESSISLEAR 3216
5)	Existing Licence ID NO. NOT APF	e Holder: NOT APPLICABLE ² LICABLE	6)	Existing Licence Holder Address: NOT APPLICABLE
7)	Type of applicat	ion: ADD AUTHORISATIONS/ROUTES	8)	Operating Licence Number: LGKZN0403000377
9)	Vehicle Type: M	INIBUS	10)	1 X 15 (SEATED) + 0 (STANDING)
11)	Region: UMGUN	IGUNDLOVU		
12.1	FROM SYMONS ROAD JOIN N3 F PROCEED AND DROP OFF PASS RETURN ROUTE FROM TONGAAT HIGHWAY) PRO PROCEED PASS	ROCEED ALONG N3 AND TURN LEFT TO JOIN N2 PROCE TURN LEFT TO MAIN ROAD (GOPALALL HURBANS ROAD) SENGERS AND PICK UP PASSENGERS AND RETURN BAC TAXI RANK INTO MARKET LANE THEN TURN LEFT INTO SEED AND TURN RIGHT TO TONGAAT PLAZA AND JOIN V	EED AND TA) PROCEED CK. MAIN ROAD 2 PROCEED	Z STREET, LEFT TO ALBERT LUTHULI STREET BECOMING DURBAN KE TONGAAT OFF RAMPTURN LEFT INTO M43 (WATSON HIGHWAY) AND TURN RIGHT TO MARKET LANE TO TONGAAT TAXI RANK 0 (GOPALALL HURBANS ROAD) TURN RIGHT TO M43 (WATSON 0 AND TAKE N3 PIETERMARITZBURG AT SPAGHETTI JUNCTION MOTALA OFF RAMP TURN LEFT TO CHURCH STREET RIGHT INTO
12.2	FROM APPROVE PROCEED TO N TURN LEFT TO I	EW ENGLAND ROAD TURN RIGHT TO N3 PROCEED STRA	AIGHT WITH	TO LANGALIBALELE STREET, TURN RIGHT TO BOSHOFF STREET N3 THEN TURN LEFT TO N2 AND TURN RIGHT TO P237 ROAD, XI RANK. OFFLOAD AND RETURN WITH PASSENGERS TO

		transport Department: Transport Province of KwaZulu-Natal		GAZETTE LGKZNG16-2024-JUL REGION: ALL
1)	Application Nun	iber: APP0157476	2)	Gazette Number: LGKZNG16-2024-JUL
3)	Applicant: TR N ID NO. 83011156 Association: PM		4)	Applicant Address: 211 PARK AVENUE 05 ALEXANDER ROAD PIETERMARITZBURG 3201
5)	Existing Licence ID NO. NOT APF	e Holder: NOT APPLICABLE LICABLE	6)	Existing Licence Holder Address: NOT APPLICABLE
7)	Type of applicat	ion: ADD AUTHORISATIONS/ROUTES	8)	Operating Licence Number: LGKZN0403002207
9)	Vehicle Type: M	INIBUS	10)	1 X 15 (SEATED) + 0 (STANDING)
11)	Region: UMGUN	IGUNDLOVU		
12.1	FROM SYMONS ROAD JOIN N3 F PROCEED AND DROP OFF PASS RETURN ROUTE FROM TONGAAT HIGHWAY) PROM PROCEED PASS	ROCEED ALONG N3 AND TURN LEFT TO JOIN N2 PROC FURN LEFT TO MAIN ROAD (GOPALALL HURBANS ROA) ENGERS AND PICK UP PASSENGERS AND RETURN B4 TAXI RANK INTO MARKET LANE THEN TURN LEFT INT SEED AND TURN RIGHT TO TONGAAT PLAZA AND JOIN	CEED AND TA D) PROCEED ACK. O MAIN ROAE N2 PROCEEL	Z STREET, LEFT TO ALBERT LUTHULI STREET BECOMING DURBAN KE TONGAAT OFF RAMPTURN LEFT INTO M43 (WATSON HIGHWAY) AND TURN RIGHT TO MARKET LANE TO TONGAAT TAXI RANK 0 (GOPALALL HURBANS ROAD) TURN RIGHT TO M43 (WATSON 0 AND TAKE N3 PIETERMARITZBURG AT SPAGHETTI JUNCTION WOTALA OFF RAMP TURN LEFT TO CHURCH STREET RIGHT INTO
12.2	FROM APPROVE PROCEED TO N TURN LEFT TO I	EW ENGLAND ROAD TURN RIGHT TO N3 PROCEED STR	RAIGHT WITH	TO LANGALIBALELE STREET, TURN RIGHT TO BOSHOFF STREET N3 THEN TURN LEFT TO N2 AND TURN RIGHT TO P237 ROAD, XI RANK. OFFLOAD AND RETURN WITH PASSENGERS TO

		transport Department: Transport Province of KwaZulu-Natal		GAZETTE LGKZNG16-2024-JUL REGION: ALL	
1)	Application Nun	nber: APP0157475	2)	Gazette Number: LGKZNG16-2024-JUL	
3)	Applicant: BM H ID NO. 55071252 Association: PM		4)	Applicant Address: P O BOX 337 UNDERBERG 3257	
5)	5) Existing Licence Holder: NOT APPLICABLE ID NO. NOT APPLICABLE		6)	Existing Licence Holder Address: NOT APPLICABLE	
7)	Type of applicat	ion: ADD AUTHORISATIONS/ROUTES	8)	Operating Licence Number: LGKZN0403001362	
9)	Vehicle Type: M		10)	1 X 15 (SEATED) + 0 (STANDING)	
11)	Region: UMGUN	IGUNDLOVU			
12.1	1 KZPRERCZ781399 - PIETERMARITZBURG TO TONGAAT FROM SYMONS CENTE / PROFESSOR NYEMBEZI TAXI RANK LEFT TO PIETERMARITZ STREET, LEFT TO ALBERT LUTHULI STREET BECOMING DURBAN ROAD JOIN N3 PROCEED ALONG N3 AND TURN LEFT TO JOIN N2 PROCEED AND TAKE TONGAAT OFF RAMPTURN LEFT INTO M43 (WATSON HIGHWAY) PROCEED AND TURN LEFT TO MAIN ROAD (GOPALALL HURBANS ROAD) PROCEED AND TURN RIGHT TO MARKET LANE TO TONGAAT TAXI RANK DROP OFF PASSENGERS AND PICK UP PASSENGERS AND RETURN BACK. RETURN ROUTE FROM TONGAAT TAXI RANK INTO MARKET LANE THEN TURN LEFT INTO MAIN ROAD (GOPALALL HURBANS ROAD) TURN RIGHT TO M43 (WATSON HIGHWAY) PROCEED AND TURN RIGHT TO TONGAAT PLAZA AND JOIN N2 PROCEED AND TAKE N3 PIETERMARITZBURG AT SPAGHETTI JUNCTION PROCEED PASS MARIANHILL TOLL PLAZA PROCEED ON THE N3 AND TAKE CHOTA MOTALA OFF RAMP TURN LEFT TO CHURCH STREET RIGHT INTO PROCEED PASS MARIANHILL TOLL PLAZA PROCEED ON THE N3 AND TAKE CHOTA MOTALA OFF RAMP TURN LEFT TO CHURCH STREET RIGHT INTO PROCEED PASS MARIANHILL TOLL PLAZA PROCEED ON THE N3 AND TAKE CHOTA MOTALA OFF RAMP TURN LEFT TO CHURCH STREET RIGHT INTO				
12.2	FROM APPROVE PROCEED TO N TURN LEFT TO I	EW ENGLAND ROAD TURN RIGHT TO N3 PROCEED STR	AIGHT WITH	TO LANGALIBALELE STREET, TURN RIGHT TO BOSHOFF STREET N3 THEN TURN LEFT TO N2 AND TURN RIGHT TO P237 ROAD, XI RANK. OFFLOAD AND RETURN WITH PASSENGERS TO	

	bepartmer Transport Province of			GAZETTE LGKZNG16-2024-JUL REGION: ALL
1)	Application Number: APP0157	394	2)	Gazette Number: LGKZNG16-2024-JUL
3)	Applicant: LONATHEMBA FA ID NO. IT0203972014 Association: PMBURG LONG I	MILY TRUST	4)	Applicant Address: 480608 SMERO LOCATION PIETERMARTZBURG
5)	Existing Licence Holder: NOT ID NO. NOT APPLICABLE	APPLICABLE	6)	3201 Existing Licence Holder Address: NOT APPLICABLE
7)	Type of application: ADD AUT	ORISATIONS/ROUTES	8)	Operating Licence Number: LGKZN0403001506
9)	Vehicle Type: MINIBUS		10)	1 X 15 (SEATED) + 0 (STANDING)
11)	Region: UMGUNGUNDLOVU			
12.1	ROAD JOIN N3 PROCEED ALONG PROCEED AND TURN LEFT TO N DROP OFF PASSENGERS AND F RETURN ROUTE FROM TONGAAT TAXI RANK INT HIGHWAY) PROCEED AND TURN	SSOR NYEMBEZI TAXI RANK LEFT TO & N3 AND TURN LEFT TO JOIN N2 PRO AIN ROAD (GOPALALL HURBANS ROA ICK UP PASSENGERS AND RETURN B O MARKET LANE THEN TURN LEFT IN I RIGHT TO TONGAAT PLAZA AND JOIN LL PLAZA PROCEED ON THE N3 AND	ICEED AND TAP AD) PROCEED / BACK. TO MAIN ROAD N N2 PROCEED	Z STREET, LEFT TO ALBERT LUTHULI STREET BECOMING DURBAN KE TONGAAT OFF RAMPTURN LEFT INTO M43 (WATSON HIGHWAY) AND TURN RIGHT TO MARKET LANE TO TONGAAT TAXI RANK (GOPALALL HURBANS ROAD) TURN RIGHT TO M43 (WATSON AND TAKE N3 PIETERMARITZBURG AT SPAGHETTI JUNCTION MOTALA OFF RAMP TURN LEFT TO CHURCH STREET RIGHT INTO
12.2	PROCEED TO NEW ENGLAND R	ARE TAXI RANK IN PIETERMARITZBUF DAD TURN RIGHT TO N3 PROCEED ST ROCEED STRAIGHT TO APPROVED M	RAIGHT WITH	TO LANGALIBALELE STREET, TURN RIGHT TO BOSHOFF STREET N3 THEN TURN LEFT TO N2 AND TURN RIGHT TO P237 ROAD, KI RANK. OFFLOAD AND RETURN WITH PASSENGERS TO

		transport Department: Transport Province of KwaZulu-Natal		GAZETTE LGKZNG16-2024-JUL REGION: ALL
1)	Application Nur	nber: APP0157379	2)	Gazette Number: LGKZNG16-2024-JUL
3)	Applicant: TR N ID NO. 83011156 Association: PM		4)	Applicant Address: 211 PARK AVENUE 05 ALEXANDER ROAD PIETERMARITZBURG 3201
5)	Existing Licence ID NO. NOT APP	e Holder: NOT APPLICABLE PLICABLE	6)	Existing Licence Holder Address: NOT APPLICABLE
7)	Type of applicat	ion: ADD AUTHORISATIONS/ROUTES	8)	Operating Licence Number: LGKZN0403000754
9)	Vehicle Type: M	INIBUS	10)	1 X 15 (SEATED) + 0 (STANDING)
11)	Region: UMGUN	IGUNDLOVU		
12.1	FROM SYMONS ROAD JOIN N3 F PROCEED AND DROP OFF PAS3 RETURN ROUTE FROM TONGAA HIGHWAY) PRO PROCEED PASS	ROCEED ALONG N3 AND TURN LEFT TO JOIN N2 PROC TURN LEFT TO MAIN ROAD (GOPALALL HURBANS ROAD SENGERS AND PICK UP PASSENGERS AND RETURN BA TAXI RANK INTO MARKET LANE THEN TURN LEFT INTO CEED AND TURN RIGHT TO TONGAAT PLAZA AND JOIN	EED AND TA) PROCEED CK. D MAIN ROAL N2 PROCEEI	Z STREET, LEFT TO ALBERT LUTHULI STREET BECOMING DURBAN KE TONGAAT OFF RAMPTURN LEFT INTO M43 (WATSON HIGHWAY) AND TURN RIGHT TO MARKET LANE TO TONGAAT TAXI RANK D (GOPALALL HURBANS ROAD) TURN RIGHT TO M43 (WATSON D AND TAKE N3 PIETERMARITZBURG AT SPAGHETTI JUNCTION MOTALA OFF RAMP TURN LEFT TO CHURCH STREET RIGHT INTO
12.2	FROM APPROVE PROCEED TO N TURN LEFT TO I	EW ENGLAND ROAD TURN RIGHT TO N3 PROCEED STR	AIGHT WITH	TO LANGALIBALELE STREET, TURN RIGHT TO BOSHOFF STREET N3 THEN TURN LEFT TO N2 AND TURN RIGHT TO P237 ROAD, XI RANK. OFFLOAD AND RETURN WITH PASSENGERS TO

CONTINUES ON PAGE 258 OF BOOK 3

Printed by and obtainable from the Government Printer, Bosman Street, Private Bag X85, Pretoria, 0001. Contact Centre Tel: 012-748 6200. eMail: info.egazette@gpw.gov.za Publications: Tel: (012) 748 6053, 748 6061, 748 6065

This gazette is also available free online at www.gpwonline.co.za



KwaZulu-Natal Province KwaZulu-Natal Provinsie

ISIFUNDAZWE SAKWAZULU-NATALI

Provincial Gazette • Provinsiale Koerant • Igazethi Yesifundazwe

(Registered at the post office as a newspaper) • (As 'n nuusblad by die poskantoor geregistreer) (Irejistiwee njengephephandaba eposihhovisi)


Vol: 18

submitted for publication purposes

PIETERMARITZBURG 15 AUGUST 2024 15 AUGUSTUS 2024

No: 2727

Part 3 of 3



a

		transport Department: Transport Province of KwaZulu-Natal		GAZETTE LGKZNG16-2024-JUL REGION: ALL
1)	Application Nun	ber: APP0157375	2)	Gazette Number: LGKZNG16-2024-JUL
3)	Applicant: ZFS 2 ID NO. 90092505 Association: PM		4)	Applicant Address: 36 REMINGTON PARK 555 ALEXANDER ROAD BISLEY PIETERMARITZBURG
5)	Existing Licence ID NO. NOT APP	e Holder: NOT APPLICABLE LICABLE	6)	3201 Existing Licence Holder Address: NOT APPLICABLE
7)	Type of applicat	ion: ADD AUTHORISATIONS/ROUTES	8)	Operating Licence Number: LGKZN0403001113
9)	Vehicle Type: M	INIBUS	10)	1 X 15 (SEATED) + 0 (STANDING)
11)	Region: UMGUN	GUNDLOVU		
12.1	1 KZPRERC2781399 - PIETERMARIT2BURG TO TONGAAT FROM SYMONS CENTE / PROFESSOR NYEMBEZI TAXI RANK LEFT TO PIETERMARITZ STREET, LEFT TO ALBERT LUTHULI STREET BECOMING DURBAN ROAD JOIN N3 PROCEED ALONG N3 AND TURN LEFT TO JOIN N2 PROCEED AND TAKE TONGAAT OFF RAMPTURN LEFT INTO M43 (WATSON HIGHWAY) PROCEED AND TURN LEFT TO MAIN ROAD (GOPALALL HURBANS ROAD) PROCEED AND TURN RIGHT TO MARKET LANE TO TONGAAT TAXI RANK DROP OFF PASSENGERS AND PICK UP PASSENGERS AND RETURN BACK. RETURN ROUTE FROM TONGAAT TAXI RANK INTO MARKET LANE THEN TURN LEFT INTO MAIN ROAD (GOPALALL HURBANS ROAD) TURN RIGHT TO M43 (WATSON HIGHWAY) PROCEED AND TURN RIGHT TO TONGAAT PLAZA AND JOIN N2 PROCEED AND TAKE N3 PIETERMARITZBURG AT SPAGHETTI JUNCTION PROCEED PASS MARIANHILL TOLL PLAZA PROCEED ON THE N3 AND TAKE CHOTA MOTALA OFF RAMP TURN LEFT TO CHURCH STREET RIGHT INTO PROCEESOR NYEMBEZI TAXI RANK.			
12.2	FROM APPROVE PROCEED TO N TURN LEFT TO I	W ENGLAND ROAD TURN RIGHT TO N3 PROCEED STR	AIGHT WITH	TO LANGALIBALELE STREET, TURN RIGHT TO BOSHOFF STREET N3 THEN TURN LEFT TO N2 AND TURN RIGHT TO P237 ROAD, XI RANK. OFFLOAD AND RETURN WITH PASSENGERS TO

		transport Department: Transport Province of KwaZulu-Natal		GAZETTE LGKZNG16-2024-JUL REGION: ALL
1)	Application Nun	nber: APP0157374	2)	Gazette Number: LGKZNG16-2024-JUL
3)	Applicant: SE M ID NO. 90052457 Association: PM		4)	Applicant Address: 125 PINE STREET PIETERMARITZBURG
5)	Existing Licence ID NO. NOT APP	B Holder: NOT APPLICABLE	6)	3201 Existing Licence Holder Address: NOT APPLICABLE
7)	Type of applicat	ion: ADD AUTHORISATIONS/ROUTES	8)	Operating Licence Number: LGKZN0403002271
9)	Vehicle Type: M	INIBUS TAXI	10)	1 X 9-16 (SEATED) + 0 (STANDING)
11)	Region: UMGUN	IGUNDLOVU		
12.1	FROM SYMONS ROAD JOIN N3 F PROCEED AND DROP OFF PASS RETURN ROUTE FROM TONGAAT HIGHWAY) PRO PROCEED PASS	ROCEED ALONG N3 AND TURN LEFT TO JOIN N2 PRC TURN LEFT TO MAIN ROAD (GOPALALL HURBANS RO) SENGERS AND PICK UP PASSENGERS AND RETURN E TAXI RANK INTO MARKET LANE THEN TURN LEFT IN SEED AND TURN RIGHT TO TONGAT PLAZA AND JOI	DEED AND TA AD) PROCEED BACK. TO MAIN ROAE N N2 PROCEEE	Z STREET, LEFT TO ALBERT LUTHULI STREET BECOMING DURBAN KE TONGAAT OFF RAMPTURN LEFT INTO M43 (WATSON HIGHWAY) AND TURN RIGHT TO MARKET LANE TO TONGAAT TAXI RANK D (GOPALALL HURBANS ROAD) TURN RIGHT TO M43 (WATSON D AND TAKE N3 PIETERMARITZBURG AT SPAGHETTI JUNCTION MOTALA OFF RAMP TURN LEFT TO CHURCH STREET RIGHT INTO
12.2	KZPRERC298342 FROM APPROVE PROCEED TO N TURN LEFT TO I	26 - PIETERMARITZBURG TO MTUBATUBA 26 DI MARKET SQUARE TAXI RANK IN PIETERMARITZBU 21 ENGLAND ROAD TURN RIGHT TO N3 PROCEED ST	RAIGHT WITH	TO LANGALIBALELE STREET, TURN RIGHT TO BOSHOFF STREET N3 THEN TURN LEFT TO N2 AND TURN RIGHT TO P237 ROAD, XI RANK. OFFLOAD AND RETURN WITH PASSENGERS TO

		transport Department: Transport Province of KwaZulu-Natal		GAZETTE LGKZNG16-2024-JUL REGION: ALL
1)	Application Nur	nber: APP0157318	2)	Gazette Number: LGKZNG16-2024-JUL
3)	Applicant: BD B ID NO. 58062609 Association: PN		4)	Applicant Address: 92 PASTORAL ROAD PIETERMARITZBURG 3201
5)	Existing Licence ID NO. NOT APP	e Holder: NOT APPLICABLE PLICABLE	6)	Existing Licence Holder Address: NOT APPLICABLE
7)	Type of applicat	ion: ADD AUTHORISATIONS/ROUTES	8)	Operating Licence Number: LGKZN0403000240
9)	Vehicle Type: M	INIBUS	10)	1 X 15 (SEATED) + 0 (STANDING)
11)	Region: UMGUN	IGUNDLOVU		
12.1	FROM SYMONS ROAD JOIN N3 F PROCEED AND DROP OFF PASS RETURN ROUTE FROM TONGAA HIGHWAY) PRO PROCEED PASS	ROCEED ALONG N3 AND TURN LEFT TO JOIN N2 PRO TURN LEFT TO MAIN ROAD (GOPALALL HURBANS ROA SENGERS AND PICK UP PASSENGERS AND RETURN B/ TAXI RANK INTO MARKET LANE THEN TURN LEFT INT CEED AND TURN RIGHT TO TONGAAT PLAZA AND JOIN	CEED AND TA D) PROCEED ACK. O MAIN ROAE N2 PROCEEL	Z STREET, LEFT TO ALBERT LUTHULI STREET BECOMING DURBAN KE TONGAAT OFF RAMPTURN LEFT INTO M43 (WATSON HIGHWAY) AND TURN RIGHT TO MARKET LANE TO TONGAAT TAXI RANK D (GOPALALL HURBANS ROAD) TURN RIGHT TO M43 (WATSON D AND TAKE N3 PIETERMARITZBURG AT SPAGHETTI JUNCTION MOTALA OFF RAMP TURN LEFT TO CHURCH STREET RIGHT INTO
12.2	FROM APPROVE PROCEED TO N TURN LEFT TO I	EW ENGLAND ROAD TURN RIGHT TO N3 PROCEED STR	RAIGHT WITH	TO LANGALIBALELE STREET, TURN RIGHT TO BOSHOFF STREET N3 THEN TURN LEFT TO N2 AND TURN RIGHT TO P237 ROAD, XI RANK. OFFLOAD AND RETURN WITH PASSENGERS TO

		transport Department: Transport Province of KwaZulu-Natal		GAZETTE LGKZNG16-2024-JUL REGION: ALL	
1)	Application Nun	nber: APP0157315	2)	Gazette Number: LGKZNG16-2024-JUL	
3)	Applicant: M MC ID NO. 39101553 Association: PM		4)	Applicant Address: 111 CORBETT CRESCENT WESTGATE PIETERMARITZBURG	
5)	Existing Licence ID NO. NOT APF	B Holder: NOT APPLICABLE LICABLE	6)	3201 Existing Licence Holder Address: NOT APPLICABLE	
7)	Type of applicat	ion: ADD AUTHORISATIONS/ROUTES	8)	Operating Licence Number: LGKZN0403002658	
9)	Vehicle Type: M	INIBUS	10)	1 X 15 (SEATED) + 0 (STANDING)	
11)	Region: UMGUN	IGUNDLOVU			
12.1	1 KZPRERCZ781399 - PIETERMARITZBURG TO TONGAAT FROM SYMONS CENTE / PROFESSOR NYEMBEZI TAXI RANK LEFT TO PIETERMARITZ STREET, LEFT TO ALBERT LUTHULI STREET BECOMING DURBAN ROAD JOIN N3 PROCEED ALONG N3 AND TURN LEFT TO JOIN N2 PROCEED AND TAKE TONGAAT OFF RAMPTURN LEFT INTO M43 (WATSON HIGHWAY) PROCEED AND TURN LEFT TO MAIN ROAD (GOPALALL HURBANS ROAD) PROCEED AND TURN RIGHT TO MARKET LANE TO TONGAAT TAXI RANK DROP OFF PASSENGERS AND PICK UP PASSENGERS AND RETURN BACK. RETURN ROUTE FROM TONGAAT TAXI RANK INTO MARKET LANE THEN TURN LEFT INTO MAIN ROAD (GOPALALL HURBANS ROAD) TURN RIGHT TO M43 (WATSON HIGHWAY) PROCEED AND TURN RIGHT TO TONGAAT PLAZA AND JOIN N2 PROCEED AND TAKE N3 PIETERMARITZBURG AT SPAGHETTI JUNCTION PROCEED PASS MARIANHILL TOLL PLAZA PROCEED ON THE N3 AND TAKE CHOTA MOTALA OFF RAMP TURN LEFT TO CHURCH STREET RIGHT INTO PROCEESOR NYEMBEZI TAXI RANK.				
12.2	FROM APPROVE PROCEED TO N TURN LEFT TO I	EW ENGLAND ROAD TURN RIGHT TO N3 PROCEED STF	RAIGHT WITH	TO LANGALIBALELE STREET, TURN RIGHT TO BOSHOFF STREET N3 THEN TURN LEFT TO N2 AND TURN RIGHT TO P237 ROAD, XI RANK. OFFLOAD AND RETURN WITH PASSENGERS TO	

	transport Department: Transport Province of KwaZulu-Natal		GAZETTE LGKZNG16-2024-JUL REGION: ALL		
1)	Application Number: APP0157314	2)	Gazette Number: LGKZNG16-2024-JUL		
3)	Applicant: S ZONDI ID NO. 7203275601089 Association: PMBURG LONG DISTANCE TAXI ASSOCIATION	4)	Applicant Address: P O BOX 69 EDENDALE PIETERMARITZBURG		
			3201		
5)	Existing Licence Holder: NOT APPLICABLE ID NO. NOT APPLICABLE	6)	Existing Licence Holder Address: NOT APPLICABLE		
7)	Type of application: ADD AUTHORISATIONS/ROUTES	8)	Operating Licence Number: LGKZN0403000379		
9)	Vehicle Type: MINIBUS	10)	1 X 9 (SEATED) + 0 (STANDING)		
11)	Region: UMGUNGUNDLOVU				
12.1	1 KZPRERC2781399 - PIETERMARITZBURG TO TONGAAT FROM SYMONS CENTE / PROFESSOR NYEMBEZI TAXI RANK LEFT TO PIETERMARITZ STREET, LEFT TO ALBERT LUTHULI STREET BECOMING DURBAN ROAD JOIN N3 PROCEED ALONG N3 AND TURN LEFT TO JOIN N2 PROCEED AND TAKE TONGAAT OFF RAMPTURN LEFT INTO M43 (WATSON HIGHWAY) PROCEED AND TURN LEFT TO MAIN ROAD (GOPALALL HURBANS ROAD) PROCEED AND TURN RIGHT TO MARKET LANE TO TONGAAT TAXI RANK DROP OFF PASSENGERS AND PICK UP PASSENGERS AND RETURN BACK. RETURN ROUTE FROM TONGAAT TAXI RANK INTO MARKET LANE THEN TURN LEFT INTO MAIN ROAD (GOPALALL HURBANS ROAD) TURN RIGHT TO M43 (WATSON HIGHWAY) PROCEED AND TURN RIGHT TO TONGAAT PLAZA AND JOIN N2 PROCEED AND TAKE N3 PIETERMARITZBURG AT SPAGHETTI JUNCTION PROCEED PASS MARIIANHILL TOLL PLAZA PROCEED ON THE N3 AND TAKE CHOTA MOTALA OFF RAMP TURN LEFT TO CHURCH STREET RIGHT INTO PROCEED PASS MARIIANHILL TOLL PLAZA PROCEED ON THE N3 AND TAKE CHOTA MOTALA OFF RAMP TURN LEFT TO CHURCH STREET RIGHT INTO PROCEED PASS MARIIANHILL TOLN RANK				
12.2	KZPRERC2983426 - PIETERMARITZBURG TO MTUBATUBA FROM APPROVED MARKET SQUARE TAXI RANK IN PIETERMARITZBU PROCEED TO NEW ENGLAND ROAD TURN RIGHT TO N3 PROCEED S TURN LEFT TO INYATHI ROAD PROCEED STRAIGHT TO APPROVED M PIETERMARITZBURG TAXI RANK USING THE SAME ROUTE.	TRAIGHT WITH	N3 THEN TURN LEFT TO N2 AND TURN RIGHT TO P237 ROAD,		

		transport Department: Transport Province of KwaZulu-Natal		GAZETTE LGKZNG16-2024-JUL REGION: ALL	
1)	Application Num	per: APP0157311	2)	Gazette Number: LGKZNG16-2024-JUL	
3)	Applicant: ME TH ID NO. 730713532 Association: PME		4)	Applicant Address: 17 RIVERTON ROAD PIETERMARITZBURG 3201	
5)	Existing Licence ID NO. NOT APPL	Holder: NOT APPLICABLE ICABLE	6)	Existing Licence Holder Address: NOT APPLICABLE	
7)	Type of application	on: ADD AUTHORISATIONS/ROUTES	8)	Operating Licence Number: LGKZN0403002675	
9)	Vehicle Type: MI		10)	1 X 15 (SEATED) + 0 (STANDING)	
11)	Region: UMGUNG	GUNDLOVU			
12.1	1 KZPRERCZ781399 - PIETERMARITZBURG TO TONGAAT FROM SYMONS CENTE / PROFESSOR NYEMBEZI TAXI RANK LEFT TO PIETERMARITZ STREET, LEFT TO ALBERT LUTHULI STREET BECOMING DURBAN ROAD JOIN N3 PROCEED ALONG N3 AND TURN LEFT TO JOIN N2 PROCEED AND TAKE TONGAAT OFF RAMPTURN LEFT INTO M43 (WATSON HIGHWAY) PROCEED AND TURN LEFT TO MAIN ROAD (GOPALALL HURBANS ROAD) PROCEED AND TURN RIGHT TO MARKET LANE TO TONGAAT TAXI RANK DROP OFF PASSENGERS AND PICK UP PASSENGERS AND RETURN BACK. RETURN ROUTE FROM TONGAAT TAXI RANK INTO MARKET LANE THEN TURN LEFT INTO MAIN ROAD (GOPALALL HURBANS ROAD) TURN RIGHT TO M43 (WATSON HIGHWAY) PROCEED AND TURN RIGHT TO TONGAAT PLAZA AND JOIN N2 PROCEED AND TAKE N3 PIETERMARITZBURG AT SPAGHETTI JUNCTION PROCEED PASS MARIANHILL TOLL PLAZA PROCEED ON THE N3 AND TAKE CHOTA MOTALA OFF RAMP TURN LEFT TO CHURCH STREET RIGHT INTO PROCEED PASS MARIANHILL TOLL PLAZA PROCEED ON THE N3 AND TAKE CHOTA MOTALA OFF RAMP TURN LEFT TO CHURCH STREET RIGHT INTO PROCEED PASS MARIANHILL TOLL PLAZA PROCEED ON THE N3 AND TAKE CHOTA MOTALA OFF RAMP TURN LEFT TO CHURCH STREET RIGHT INTO PROCEED PASS MARIANHILL TOLL PLAZA PROCEED ON THE N3 AND TAKE CHOTA MOTALA OFF RAMP TURN LEFT TO CHURCH STREET RIGHT INTO				
12.2	FROM APPROVED PROCEED TO NET TURN LEFT TO IN	W ENGLAND ROAD TURN RIGHT TO N3 PROCEED STRA	IGHT WITH	TO LANGALIBALELE STREET, TURN RIGHT TO BOSHOFF STREET N3 THEN TURN LEFT TO N2 AND TURN RIGHT TO P237 ROAD, XI RANK. OFFLOAD AND RETURN WITH PASSENGERS TO	

		transport Department: Transport Province of KwaZulu-Natal		GAZETTE LGKZNG16-2024-JUL REGION: ALL
1)	Application Nur	nber: APP0097366	2)	Gazette Number: LGKZNG16-2024-JUL
3)	Applicant: FG M ID NO. 50102506 Association: PM		4)	Applicant Address: P.O. BOX 2587 PIETERMARITZBURG
				3200
5)	Existing Licence ID NO. NOT APP	e Holder: NOT APPLICABLE PLICABLE	6)	Existing Licence Holder Address: NOT APPLICABLE
7)	Type of applicat	tion: ADD AUTHORISATIONS/ROUTES	8)	Operating Licence Number: LGKZN0403002117
9)	Vehicle Type: M	INIBUS	10)	1 X 15 (SEATED) + 0 (STANDING)
11)	Region: UMGUN	IGUNDLOVU		
12.1	FROM SYMONS ROAD JOIN N3 F PROCEED AND DROP OFF PASS RETURN ROUTE FROM TONGAAT HIGHWAY) PRO PROCEED PASS	PROCEED ALONG N3 AND TURN LEFT TO JOIN N2 PRO TURN LEFT TO MAIN ROAD (GOPALALL HURBANS RO) SENGERS AND PICK UP PASSENGERS AND RETURN E TAXI RANK INTO MARKET LANE THEN TURN LEFT IN CEED AND TURN RIGHT TO TONGAT PLAZA AND JOI	DCEED AND TA AD) PROCEED BACK. TO MAIN ROAE N N2 PROCEEI	Z STREET, LEFT TO ALBERT LUTHULI STREET BECOMING DURBAN KE TONGAAT OFF RAMPTURN LEFT INTO M43 (WATSON HIGHWAY) AND TURN RIGHT TO MARKET LANE TO TONGAAT TAXI RANK D (GOPALALL HURBANS ROAD) TURN RIGHT TO M43 (WATSON D AND TAKE N3 PIETERMARITZBURG AT SPAGHETTI JUNCTION WOTALA OFF RAMP TURN LEFT TO CHURCH STREET RIGHT INTO
12.2	FROM APPROVE PROCEED TO N TURN LEFT TO I	EW ENGLAND ROAD TURN RIGHT TO N3 PROCEED ST	FRAIGHT WITH	TO LANGALIBALELE STREET, TURN RIGHT TO BOSHOFF STREET N3 THEN TURN LEFT TO N2 AND TURN RIGHT TO P237 ROAD, XI RANK. OFFLOAD AND RETURN WITH PASSENGERS TO

	Depar Trans	nsport tment: port ice of KwaZulu-Natal		GAZETTE LGKZNG16-2024-JUL REGION: ALL
1)	Application Number: API	20097348	2)	Gazette Number: LGKZNG16-2024-JUL
3)	Applicant: FG MNCWAB ID NO. 5010250661083 Association: PMBURG L	E DNG DISTANCE TAXI ASSOCIATION	4)	Applicant Address: P.O. BOX 2587 PIETERMARITZBURG
				3200
5)	Existing Licence Holder: ID NO. NOT APPLICABLE		6)	Existing Licence Holder Address: NOT APPLICABLE
7)	Type of application: ADD	AUTHORISATIONS/ROUTES	8)	Operating Licence Number: LGKZN0403000546
9)	Vehicle Type: MINIBUS		10)	1 X 15 (SEATED) + 0 (STANDING)
11)	Region: UMGUNGUNDLC	DVU		
12.1	FROM SYMONS CENTE / F ROAD JOIN N3 PROCEED PROCEED AND TURN LEF DROP OFF PASSENGERS RETURN ROUTE FROM TONGAAT TAXI RAI HIGHWAY) PROCEED AND	ALONG N3 AND TURN LEFT TO JOIN N2 PF T TO MAIN ROAD (GOPALALL HURBANS R AND PICK UP PASSENGERS AND RETURN VK INTO MARKET LANE THEN TURN LEFT I J TURN RIGHT TO TONGAAT PLAZA AND JC IILL TOLL PLAZA PROCEED ON THE N3 AN	ROCEED AND TAI OAD) PROCEED I BACK. INTO MAIN ROAD DIN N2 PROCEED	Z STREET, LEFT TO ALBERT LUTHULI STREET BECOMING DURBAN KE TONGAAT OFF RAMPTURN LEFT INTO M43 (WATSON HIGHWAY) AND TURN RIGHT TO MARKET LANE TO TONGAAT TAXI RANK D (GOPALALL HURBANS ROAD) TURN RIGHT TO M43 (WATSON D AND TAKE N3 PIETERMARITZBURG AT SPAGHETTI JUNCTION MOTALA OFF RAMP TURN LEFT TO CHURCH STREET RIGHT INTO
12.2	FROM APPROVED MARKE PROCEED TO NEW ENGLA TURN LEFT TO INYATHI R	AND ROAD TURN RIGHT TO N3 PROCEED S	STRAIGHT WITH	TO LANGALIBALELE STREET, TURN RIGHT TO BOSHOFF STREET N3 THEN TURN LEFT TO N2 AND TURN RIGHT TO P237 ROAD, KI RANK. OFFLOAD AND RETURN WITH PASSENGERS TO

		Cransport Department: Transport Province of KwaZulu-Natal		GAZETTE LGKZNG16-2024-JUL REGION: ALL
1)	Application Numb	er: APP0177308	2)	Gazette Number: LGKZNG16-2024-JUL
3)	Applicant: HI NTSU ID NO. 9111040594 Association: NOT	1083	4)	Applicant Address: D5564 SECTION 4 MADADENI 2951
5)	Existing Licence H ID NO. NOT APPLI	lolder: NOT APPLICABLE CABLE	6)	Existing Licence Holder Address: NOT APPLICABLE
7)	Type of application	n: NEW OPERATING LICENCE	8)	Operating Licence Number: NOTAVAILABLE
9)	Vehicle Type: MIN	BUS	10)	1 X 9 (SEATED) + 0 (STANDING)
11)	Region: UTHUKEL	A		
12.1	HOUSE D5564 SEC STARTING AT HOU LEARNERS, DRIVE STRAIGHT AND TU ROAD TO E SECTIC STRAIGHT TO MLA RIGHT DRIVE STRA STRAIGHT TO HOU L327 SECTION 7 M. MADADENI TO PICI TO JOIN MDS ROAI LOCAL STREET, DF	STRAIGHT AND TURN LEFT, DRIVE STRAIGHT TO HO RN RIGHT AND DRIVE STRAIGHT TO HOUSE NO.D670 N 5 MADADENI TURN LEFT DRIVE STRAIGHT TURN L MULENI PRIMARY SCHOOL AND DROP OFF 6 LEARNE VIGHT AND TURN RIGHT AND DRIVE STRAIGHT TO R 3 ISE R 1255 SECTION 7 MADADENI TO PICK UP 1 LEAR ADADENI TO PICK UP 3 LEARNERS, DRIVE STRAIGHT AUP ZLARNERS, MAKE A U-TURN DRIVE STRAIGHT	ID TURN RIG USE NO.D66 0 SECTION 4 EFT AND DR :RS AT THE I SECTION 7 M NER, DRIVE AND TURN I AND TURN I FT, DRIVE S' ND DROP OF	

	transport Department: Transport Province of KwaZulu-Natal		GAZETTE LGKZNG16-2024-JUL REGION: ALL	
1)	Application Number: APP0121880	2)	Gazette Number: LGKZNG16-2024-JUL	
3)	Applicant: MLH DLAMINI ID NO. 8712096076080 Association: LINDELANI TAXI ASSOCIATION	4)	Applicant Address: A1148 NTUZUMA TOWNSHIP KWAMASHU KWA-ZULU NATAL 4360	
5)	Existing Licence Holder: NOT APPLICABLE ID NO. NOT APPLICABLE	6)	Existing Licence Holder Address: NOT APPLICABLE	
7)	Type of application: ADD AUTHORISATIONS/ROUTES	8)	Operating Licence Number: LGKZN1403001784	
9)	Vehicle Type: MINIBUS	10)	1 X 15 (SEATED) + 0 (STANDING)	
11)	Region: GREATER NORTH			
12.1	1 KZPRERC2983475 - LINDELANI TO VERULAM FROM LINDELANI TAXI RANK PICK UP PASSENGERS AND TAKE NEW ROAD TURN LEFT TO XAMU DRIVE PICK AND DROP PROCEED TURN RIGHT TO IHOBHE DRIVE PICK AND DROP TURN RIGHT TO ITHENDELE DRIVE PICK AND DROP LEFT TO NTUZUMA ACCESS ROAD, TURN LEFT NTUZUMA INDUSTRIAL PARK ROAD DROP OFF FORWARD ROUTE ONLY, PROCEED STRAIGHT TURN LEFT TO PHOENIX HIGHWAY PROCEED STRAIGHT DROP OF ONLY, PASS SHELL GARAGE TURN RIGHT TURN LEFT TO OLD NORTH COAST ROAD PROCEED STRAIGHT PASS OTTAWA LOCATION DROP OFF TURN LEFT TO JABU NGCOBO DRIVE PASS SHOPRITE STORE TURN LEFT TO VERULAM TAXI RANK RETURN USING THE SAME ROUTE. LINDELANI TO VERULAM ALTERNATIVE ROUTE FROM LINDELANI TAXI RANK PICK PASSENGERS AND TAKE NEW ROAD TURN LEFT TO XAMU DRIVE PICK AND DROP PROCEED TURN RIGHT TO HIOBHE DRIVE PICK AND DROP TURN RIGHT TO ITHENDELE DRIVE PICK AND DROP LEFT TO NTUZUMA ACCESS ROAD DROP OFF, TURN LEFT NTUZUMA INDUSTRIAL PARK ROAD DROP OFF FORWARD ROUTE ONLY, TURN RIGHT TO PHOENIX HIGHWAY, PASS MAHATTA GAND HOSPITAL DROP OFF, TURN LEFT TO OLD NORTH COAST ROAD WHICH BECOME MOUNT EDGCOMBE ROAD PROCCED STRAIGHT TURN RIGHT TO PHOENIX HIGHWAY TURN RIGHT TO RIVE PROCEED AND TURN RIGHT TO JABU NGCOBO DRIVE PASS SHOPRITE STORE TURN LEFT TO VERULAM LEFT TO NTUZUMA INDUSTRIAL PARK ROAD DROP OFF FORWARD ROUTE ONLY, TURN RIGHT TO PHOENIX HIGHWAY, PASS MAHATTMA GANDI HOSPITAL DROP OFF, TURN LEFT TO OLD NORTH COAST ROAD WHICH BECOME MOUNT EDGCOMBE ROAD PROCCED STRAIGHT TURN RIGHT TO PHOENIX HIGHWAY TURN RIGHT TO RIVE PROCEED AND TURN RIGHT TO JABU NGCOBO DRIVE PASS SHOPRITE STORE TURN LEFT TO VERULAM TAXI RANK AND RETURN USING THE SAME ROUTE.			
12.2	KZPRERC2983524 - LINDELANI TO CORNUBIA MALL FROM LINDELANI TAXI RANK PICK UP PASSENGERS AND TAKE NEW R ITHENDELE DRIVE PROCEED STRAIGHT TURN RIGHT TO NTUZUMA AC PHOENIX HIGHWAY PROCEED STRAIGHT TASS SHELL GARAGE TURN FLANDERS DRIVE PROCEED STRAIGHT TO CORNUBIA MALL DROP OF LINDELANI TO CORNUBIA MALL ALTERNATIVE ROUTE FROM LINDELANI TAXI RANK PICK UP PASSENGERS AND TAKE NEW R PROCEED STRAIGHT PICK AND DROP ALONG THAN TURN RIGHT TO N SECOND EXIT JOIN MPANGELE ROAD PROCEED STRAIGHT PICK AND I KWAMASHU STATION PROCEED STRAIGHT TURN RIGHT TO JOIN I THE LEFT PROCEED PASS UMHLANGA LOCATION EXIT ON THE N2 JOII INFORMAL RANK RETURN USING THE SAME ROUTE.	CESS ROAD RIGHT TO CI F AND PICK (OAD AND TU EWLANDS E DROP TURN M25 PROCE	, TURN LEFT TO NTUZUMA INDUSTRIAL PARK TURN LEFT TO HRIS HANI ROAD TURN LEFT TO SIPHOSETHU ROAD TURN LEFT TO JP PASSENGER'S RETURN USING THE SAME ROUTE. RN RIGHT TO UXAMU DRIVE WHICH THAN BECOME DUKUZA ROAD KPRESS WAY PICK AND DROP AT THE TRAFFIC CIRCLE TAKE THE LEFT TO MALANDELA ROAD (M21) PASS SHELL GARAGE PASS ED STRAIGHT AND BECOMING R102 PROCEED EXIT TO JOIN N2 ON	
12.3	KZPRERC2983573 - LINDELANI TO MIDWAY FROM LINDELANI TAXI RANK PICK UP PASSENGERS AND TAKE NEW R NEWLANDS EXPRESS TAKE SECOND EXIT ON TRAFFIC CIRCLE AND JC PHIKISWAYO PRIMARY SCHOOL JOIN NEWLANDS EXPRESS WAY TURI USING THE SAME ROUTE WITH PASSENGERS.	DIN KHANGE	LA STREET PICK AND DROP ALONG PROCEED STRAIGHT TO	
12.4	KZPRERC2983622 - LINDELANI TO BRIDGE CITY FROM LINDELANI TAXI RANK PICK UP PASSENGERS AND TAKE NEW R DRIVE PICK AND DROP, TURN RIGHT TO ITHENDELE DRIVE PICK AND J BOULEVARD ROAD (PHOENIX ROAD) TURN RIGHT INTO NKUNZANA RC SAME WITH PASSENGERS. LINDELANI TO BRIDGE CITY ALTERNATIVE FROM LINDELANI TAXI RANK PICK UP PASSENGERS AND TAKE NEW R BECOME DUKUZA ROAD PROCEED STRAIGHT PICK AND DROP AL TRAFFIC CIRCLE TAKE THE SECOND EXIT JOIN MPANGELE ROAD P (M21) PASS SHELL GARAGE PASS KWAMASHU STATION PROCEED STR	DROP PROCI DAD AND TUF OAD AND TU DNG THAN T ROCEED ST RAIGHT TURI	EED STRAIGHT TURN RIGHT TO NTUZUMA ACCESS JOIN IN LEFT INTO BRIDGE CITY TAXI RANK AND RETURN USING THE RN RIGHT TO UXAMU DRIVE PICK AND DROP WHICH THAN URN RIGHT TO NEWLANDS EXPRESS WAY PICK AND DROP AT THE RAIGHT PICK AND DROP TURN LEFT TO MALANDELA ROAD V LEFT TO JOIN M25 PROCEED STRAIGHT TURN LEFT TO 120185	

		transport Department: Transport Province of KwaZulu-Natal		GAZETTE LGKZNG16-2024-JUL REGION: ALL
1)	Application Nun	nber: APP0175927	2)	Gazette Number: LGKZNG16-2024-JUL
3)	Applicant: M ND ID NO. 79112254 Association: OL		4)	Applicant Address: P O BOX 1756 EMPANGENI
5)	Existing Licence ID NO. NOT APF	e Holder: NOT APPLICABLE LICABLE	6)	3880 Existing Licence Holder Address: NOT APPLICABLE
7)	Type of applicat	ion: NEW OPERATING LICENCE	8)	Operating Licence Number: NOTAVAILABLE
9) 11)	Vehicle Type: M Region: KING C		10)	1 X 15 (SEATED) + 0 (STANDING)
12.1	22071T2207XJ10	051588 - OLD ESHOWE (MEVAMHLOPHE) TO EMPAN	GENI	
		HETHWINI, ENQATHAYI,KWAMSWELI, KHELI,QHUBAN PICK AND DROPS TO BOXER RANK EMPANGENI.	DABA, MANKWA	ANYANENI, DIPHINI, SUNDWINI, MEVAMHLOPHE DIRECT AND
12.2	 22071T2207XJ10051590 - OLD ESHOWE (NQOLENI) TO EMPANGENI BHOFANISI, DLANGUBO, FASIMBA, KWAMTHEMBU, MNQADAYI, NOMNYAKA, OYEMENI, NGODINI, MAKHEHLE, NTSHELUNTSHELU, MNGAMPONDO TO BOXER RANK, EMPANGENI DIRECT AND RETURN AND DROP DOING THE SAME. ALTERNATIVE ROUTE TO EMPANGENI. TURN LEFT WEIGHTMON, STRAIGHT ALONG BIYELA STREET, TURN RIGHT BRYNE STREET, DROP OFF PASSENGERS, BACK TO THE RANK. 			
12.3	FROM OLD ESH	051587 - OLD ESHOWE TO EMPANGENIE (EKUPHUM DWE,PICK AND DROPS EMHLALINI, ENKWALINI, KW A DROP PASSENGERS TO BOXER RANK RETURN DC	AQHAMUKA, MS	

and the second

1		transport		GAZETTE
2		Department:		
4		Transport Province of KwaZulu-Natal		REGION: ALL
1)	Application Nur	nber: APP0175646	2)	Gazette Number: LGKZNG16-2024-JUL
3)	Applicant: ME I ID NO. 7907125 Association: GI		4)	Applicant Address: P.O. BOX 1313 GINGINDLOVU
5)	Existing Licenc ID NO. 7208025	e Holder: SM ZIMU 694086	6)	3800 Existing Licence Holder Address: P.O. BOX 412 GINGINDLOVU 3800
7)	Type of applica	tion: NORMAL TRANSFER	8)	Operating Licence Number: LGKZN0703001581
9)	Vehicle Type: N		10)	1 X 15 (SEATED) + 0 (STANDING)
11)	Region: KING C			
12.1	FROM GINGIND PROCEED TUR		T UNTIL YOU REACH M	KULU SUGAR MILL UNTIL P224 PROCEED PASS ISITHEBE INDUSTRY IANDINI SUNDUMBILI TAXI RANK OFF LOAD AND LOAD THE
12.2		0048956 - GINGINDLOVU TO STANGER		
	TUGELA RIVER,		REACH KING SHAKA RO	MOUTH, MANDINI 25, TURN LEFT, TURN RIGHT, R102, CROSS DAD, TURN LEFT REACH STANGER TAXI RANK, OFF LOAD AND
12.3	22071T21005B1	0048960 - GINGINDLOVU TO EMPANGENI		
	FROM GINGIND TAKE R102, TAK	LOVU TAXI RANK, R102 TAKE LEFT R66, REA E RIGHT REACH EMPANGENI TAXI RANK OF	CH T JUNCTION, TURN F LOAD AND LOAD THE	RIGHT PROCEED, CROSS UMLALAZI BRIDGE, GO STRAIGHT TO PASSENGERS DIRECT AND RETURN ALONG THE SAME ROUTE.
12.4	22071T2206Y41	0048962 - GINGINDLOVU TO MELMOTH		
	STREET, TAKE			BHT AND REACH THE RIGHT, TURN REINHOLD STREET, PIET RETIEF XXI RANK OFF LOAD AND LOAD THE PASSENGERS DIRECT AND
12.5	22071T21005H0	0048963 - GINGINDLOVU TO ESHOWE HOSPI	TAL	
	FROM GINGIND ROAD, TURN LE	LOVU TAXI RANK, TAKE R102 TURN LEFT R66 FT REACH ESHOWE HOSPITAL OFF LOAD AN	6, PROCEED STRAIGHT	AND TAKE KANGELLA STREET BUSINESS CENTRE, OSBORNE
12.6	,	0048964 - GINGINDLOVU TO EMABHOKWENI		
				, TAKE LEFT TO R66 PROCEED REACH INCINYANE, TURN RIGHT S DIRECT AND RETURN ALONG THE SAME ROUTE.
12.7	22071T22071T0	0048965 - GINGINDLOVU TO ENHLANGENYUK	E	
	PROCEED PASS		URN LEFT TO P240 PR	IRN LEFT TO R66, REACH T-JUNCTION TURN RIGHT TO R102 OCEED REACH D1553 PROCEED UNTIL YOU REACH D1552 TO ALONG THE SAME ROUTE.
12.8	22071T22072Z00	0048966 - GINGINDLOVU TO OBANJENI		
	RIGHT TO R102		ASUNDWINI PROCEED	EET, TURN LEFT TO R66 PROCEED REACH T JUNCTION TURN REACH P240 PROCEED TURN LEFT REACH D1659 TO OBANJENI ROUTE.
12.9	21005H2206XI00	048967 - GINGINDLOVU TO SALVESHE		
	FROM GINGIND RIGHT TO D134	LOVU TAXI RANK TURN RIGHT TO R102 PRO TO SALVESHE OFF LOAD AND LOAD THE PA	CEED TURN RIGHT PRO	DCEED TO AMATIKULU SUBURBS REACH THE CROSSING TURN ID RETURN ALONG THE SAME ROUTE.
12.10	21005H2206XI00	048968 - GINGINDLOVU TO EMHLUBULWENI		
	FROM GINGIND KWAMHLONGO ALONG THE SA	STOP TURN LEFT REACH 0719 PROCEED RE	ED TO AMATIKULU BRIE EACH A2539 TO EMHLU	DE TURN LEFT REACH P23 GO UP STRAIGHT REACH IBULWENI OFF LOAD THE PASSENGERS DIRECT AND RETURN
12.11		0048969 - GINGINDLOVU TO DOKODWENI NQ		
	TOLL PLAZA OF	F LOAD AND LOAD PASSENGERS DIRECT AN		TOP STREET TURN RIGHT ROAD R66 PROCEED TO DOKODWENI E SAME ROUTE.
12.12	1. PASSENGERS 2. ON THE INBO TAXI RANKS.	UND TRIP TO DURBAN, NO PASSENGERS MA	AY BE PICKED UP EN R	ANKS OR TAXI STOPS, WHICH SHALL EXCLUDE BUS STOPS. OUTE FROM ENTERING M4,UNTIL REACHING THE DURBAN STATION
	4. ENTRY OR RAMUST BE SUPP	LIED TO THE BOARD.	MITTED WITHOUT THE	WRITTEN PERMISSION OF THE LANDLORD, A COPY OF WHICH
	ACT 22OF 2000, SUPPLIED TO T	THE PICKING UP OR SETTING OF PASSENGI HE BOARD.	ERS ON SUCH ROUTE	N A COMMON ROUTE, AS CONTEMPLATED BY SECTION 88(2) (B) OF IS NOT PERMITTED. A COPY OF SUCH AGREEMENT MUST BE
	6. AT RANKS, W THE RANK. EXC 7. RANK PERMI	HETHER ON- STREET OR OFF-STREET , ONL ESS VEHICLES MUST HOLD ELSEWHERE.	UTHORITIES MUST BE	N BE ACCOMMODATED IN THE DEMARCATED AREA MAY OCCUPY OBTAINED AND PRODUCED IN RESPECT OF LONG DISTANCE





LGKZNG16-2024-JUL

REGION: ALL

12.13	21005H21005H00048958 - GINGINDLOVU TO ESHOWE	
	FROM GINGINDLOVU TAXI RANK, TAKE LEFT R102, PROCEED TO R66 TAKE KANGELA STREET, BUSINESS CENTRE OSBORN ROAD, TURN LEFT, ESHOWE RAILWAY LINE AND TAKE LEFT REACH THE MAIN ROAD TO THE TAXI RANK OFF LOAD AND LOAD DIRECT AND RETURN ALONG THE SAME ROUTE.	
12.14	2206YH2206Y410048959 - GINGINDLOVU TAXI RANK TO MTUNZINI	l
	FROM GINGINDLOVU TAXI RANK, TAKE LEFT R102, TAKE LEFT R66, REACH T JUNCTION, TURN RIGHT R102, TURN RIGHT REACH MTUNZINI TAXI RANK OFF LOAD AND LOAD THE PASSENGERS DIRECT AND RETURN ALONG THE SAME ROUTE.	

and the second

1	transport		GAZETTE
2	Department:		
4	Transport Province of KwaZulu-Natal		REGION: ALL
1) 3)	Application Number: APP0176108 Applicant: JB NTOMBELA	2) 4)	Gazette Number: LGKZNG16-2024-JUL Applicant Address:
3)	Association: MTUBATUBA TAXI OWNERS L&L DISTANCE ASS.	4)	PO BOX 382 MTUBATUBA
			3935
5)	Existing Licence Holder: L NTOMBELA ID NO. 4112045146080	6)	Existing Licence Holder Address: P O BOX 7722
			EMPANGENI KWAZULU NATAL
			KWA-ZULU NATAL 3910
7)	Type of application: DECEASED TRANSFER AND NEW OPERATING	à 8)	Operating Licence Number: LKNKZN0115455
9)	Vehicle Type: MINIBUS	10)	1 X 15 (SEATED) + 0 (STANDING)
11)	Region: UMKHANYAKUDE		
12.1	2207442209QU10053396 - MTUBATUBA TO MANDENI		
	FROM APPROVED TAXI RANK IN MTUBATUBA, TURN LEFT ON INYATHI R BEFORE EMPANGENI, TURN RIGHT, JOIN ROAD R102, PASS EMPANGENI TAXI RANK AND RETURN.		
	RESTRICTION: ONLY DROPPING OF PASSENGERS IS ALLOWED.		
12.2	2207442207W310053398 - MTUBATUBA TO RICHARDS BAY		
	FROM APPROVED TAXI RANK IN MTUBATUBA, TURN LEFT INYATHI ROAD LEFT, PROCEED STRAIGHT, TURN RIGHT ON D249, STRAIGHT TO ENSEL TO RICHARDS BAY AND RETURN.		
12.3	2207442207440005399 - 5. TO HLABISA From Approved Taxi Rank in Mtubatuba to Approved Taxi Rank in Hlabisa, from turn right, join Road P235-1, proceed straight to Hlabisa and return	Mtuba join	Taxi Rank, go straight, join JohnRoss Highway, turn left join Road P237,
12.4	22074422076110053400 - MTUBATUBA TO NONGOMA.		
	FROM APPROVED TAXI RANK IN MTUBATUBA TO APPROVED TAXI RANK RIGHT ON RIVERVIEW ROAD, STRAIGHT TO JOIN ROAD P235/1, PASS HL STRAIGHT TO ROAD P235/1, PROCEED STRAIGHT TO NONGOMA TAXI RA	ABISA, NO	PICKING UP ANDDROPPING OFF OF PASSENGERS, PROCEED
12.5	2207442207TM10053401 - 7. MTUBATUBA TO HLUHLUWE.		
	FROM APPROVED TAXI RANK IN MTUBATUBA TO APPROVED TAXI RANK HIGHWAY, JOIN ROAD P327, TURN LEFT JOINING RIVERVIEW ROAD, TUR JOINING P453, STRAIGHT TO HLUHLUWE TAXI RANK AND RETURN.	in hluhlu In right /	JWE, FROM MTUBATUBA TAXI RANK, STRAIGHT TO JOHN ROSS AND PROCEED STRAIGHT JOINING N2 ROAD, PROCEED STRAIGHT
12.6	22074422074400053407 - KWAMSANE TAXI RANK TO MTUBATUBA TAXI R	ANK	
	FROM APPROVED TAXI RANK IN MTUBATUBA TO APPROVED TAXI RANK INYATHI ROAD, TURN LEFT ON RIVERVIEW ROAD, THEN TURN RIGHT ON EGUGULETHU SUPERMARKET KWAMKHONZA, TURN TO THE TAXI RANK	I ROAD P2	37, TURN LEFT ON N2 ROAD PASS FOUR OF US, MKHONZA,
12.7	22074420018410053408 - MTUBATUBATO DURBAN.		
	1. FROM APPROVED TAXI RANK IN MTUBATUBA, TURN LEFT ON INYATHI ROAD, TURN LEFT, STRAIGHT EMPANGENI, TURN RIGHT TO ROAD R102, PASSENGERS CAN ONLY BE DONE) THAN JOIN M41 ROAD, PASS GATEW STREET, TURN LEFT ON UMNGENI ROAD, PROCEED TO LEOPARD ROAD PROCEED TO UMNGENI ROAD, STRAIGHT TO DURBAN STATION AND RE	PASS EM AY AND JO , TURN RIO	PANGENI, STANGER, TONGAAT, VERULAM (DROPPING OFF DIN M4, PROCEED STRAIGHT TO DURBAN, TURN RIGHT ON ARGYLE 3HT TO ALICE STREET STRAIGHT TO UMNGENI, TURN LEFT,
	RESTRICTIONS: NO PICKING UP ALONG THE ROUTE.		
	ALTERNATIVE ROUTE.		
	FROM APPROVED TAXI RANK IN MTUBATUBA, TURN LEFT IN INYATHI RO PROCEED STRAIGHT ON FREEWAY, PASS MTHUNZINI TOLLGATE, MYOT STRAIGHT TO DURBAN, JOIN ARGYLE STREET, TURN LEFT UMNGENI RO AVENUE, TURN RIGHT ALICE STREET, STRAIGHT TO UMNGENI ROAD, TU AND RETURN.	I PLAZA, T AD, PROC	URN LEFT ON M4 ROAD, PASS BALLITO, MHLANGA, LALUCIA, EED LEOPARD ROAD, TURN RIGHT PROCEED TO WARWICK
	ALTERNATIVE ROUTE.		
	FROM APPROVED TAXI RANK IN MTUBATUBA, TURN LEFT ON INVATHI R LEFT, PROCEED STRAIGHT PASS MTHUNZINI TOLLGATE, UMVOTI PLAZA PROCEED STRAIGHT AND JOIN UMNGENI ROAD, TURN LEFT PROCEED A	, TONGAT	HI TOLLGATE PROCEED STRAIGHT, TURN LEFT ON ROAD R102,
	ONLY DROPPING OF PASSENGERS IS ALLOWED.		
12.8	22074422074400053409 - FROM MTUBATUBA TAXI RANK TO POINTS WITH DOWN OF PASSENGERS EN ROUTE.	IIN THE PF	OVINCE OF KWAZULU-NATAL ONLY. NO PICKING UP OR SETTING
12.9	2100DX22074410053420 - FROM MTUBATUBA TAXI RANK TO MKHUZE TA	XI RANK.	
	FROM APPROVED TAXI RANK IN MTUBATUBA TO APPROVED TAXI RANK P235-1 STRAIGHT TO N2 ROAD THEN TURN RIGHT ON THE ROAD P234. P		

		transport Department: Transport Province of KwaZulu-Natal		GAZETTE LGKZNG16-2024-JUL REGION: ALL
1)	Application Nun	1ber: APP0120908	2)	Gazette Number: LGKZNG16-2024-JUL
3)	Applicant: GRP ID NO. 63042355 Association: OS		4)	Applicant Address: P O BOX 50844 OSIZWENI
5)	Existing Licence ID NO. NOT APP	e Holder: NOT APPLICABLE LICABLE	6)	2952 Existing Licence Holder Address: NOT APPLICABLE
7)	Type of applicat	ion: ADD AUTHORISATIONS/ROUTES	8)	Operating Licence Number: LGKZN0103000338
9)	Vehicle Type: M	INIBUS	10)	1 X 15 (SEATED) + 0 (STANDING)
11)	Region: AMAJUI	BA		
12.1	FROM NEWCAS INTO ALLEN STF N11 ROAD TO EI STREET INTO AR	REET TURN LEFT ONTO N11 ROAD TO JOIN VOLK RMELO WITH KIRKLAND STREET TURN RIGHT IN PROVED TAXI RANK IN ERMELO AND RETURN.	STRAIGHT INTO VO RUST ENTER TO VO TO JOUBERT STREE	ORTREKKER STREET TURN LEFT INTO KIRKLAND TURN RIGHT OLKRUST WITH LAINGSNEK STREET AMERSFOORT ENTER WITH IT TURN LEFT INTO ENNIS STREET TURN RIGHT INTO NAUDE
12.2	FROM NEWCAS INTO ALLEN STR TOWNSHIP INTO	REET TURN LEFT TO N11 PASS CHARLESTOWN II VAN RIEBIEK STREET AT WAKKERSTROOM TUF	STRAIGHT INTO VO NTO LANGSNEK STF RN LEFT TO KRUGEF	46) ORTREKKER STREET TURN LEFT INTO KIRKLAND TURN RIGHT REET AT VOLKRUST, TURN RIGHT INTO R543 PASS VUKUZAKHE R STREET INTO R543 PASS DURKES DROP (MAPOLA) INTO KERK END STREET INTO POET RETIEF TAXI RANK AND RETURN.
12.3	FROM NEWCAS	TON PROCEED STRAIGHT TURN LEFT R23 RIGHT	LAND STREET TURN	I LEFT ALLEN STREET LEFT JOINING N11 PROCEED STRAIGHT IGHT TO A LUTHULI STREET SOEKODIBENG STREET TO SECUNDA
12.4	FROM NEWCAS		STRAIGHT INTO VO CROWSHOW STREE	ORTREKKER STREET TURN LEFT INTO KIRKLAND TURN RIGHT T TURN LEFT INTO ALEXANDRA STREET TURN RIGHT INTO
12.5	FROM NEWCAS		STRAIGHT INTO VO 03 TURN LEFT INTO	58) ORTREKKER STREET TURN LEFT INTO KIRKLAND TURN RIGHT R34 ENTER WITH BACK STREET IN FRANKFORT TURN RIGHT INTO
12.6	FROM UTRECHT AMERSFOORT S TO BETHEL R54	CHOENING STREET TURN LEFT TO SYBRAND V	I ROYEN STREET TU AN NIEKERK STREE REET TURN R545 TU	RN LEFT VOOR STREET TURN RIGHT TO R34 TURN RIGHT TO N11 I R39 TO MARGEZON R39 TURN RIGHT TO R17 TURN LEFT TO R39 RN LEFT TO PROVINCIAL ROAD TURN RIGHT TO VOORTREKKER
12.7	UTRECHT TAXI I	R103 TURN LEFT INTO R34 WITH BACK STREET	EN STREET TURN L	EFT VOOR STREET TURN RIGHT R34 TURN LEFT N11 RIGHT R34 IN RIGHT INTO NAMAHADI STREET INTO APPROVED TAXI RANK IN
12.8	FROM MAKHANY OB53 STREET, F PROCEED STRA RIGHT AND TUR	ROCEED TOWARDS XOLANI HIGH SCHOOL AND IGHT, TURN LEFT TO OB STREET THEN TURN RI	QHUBIMFUNDO PRI GHT TO P483, PROC	URN RIGHT TO OSIZWENI 3 STREET PROCEED STRAIGHT, JOIN MARY ON THE LEFT, TURN LEFT TO OB1/ MADIBA STREET, EED TOWARDS GLOBAL FUELING STATION, AT THE ROBOT TURN VENI THE SAME ROUTE, ON THE ROUTE THERE IS PICKING UP
12.9	FROM NEWCAS	29 - NEWCASTLE TAXI RANK TO VEREENIGING T/ ILE TAXI RANK IN TERMINUS STREET PROCEED IEET TURN LEFT INTO R34 TURN LEFT INTO GEN PRANGE VAAL) TAXI RANK AND RETURN.	STRAIGHT INTO VO	O 44) ORTREKKER STREET TURN LEFT INTO KIRKLAND TURN RIGHT AD TURN LEFT INTO UNION STREET TURN LEFT INTO
12.10	FROM UTRECHT TURN LEFT TO J	OHANNESBURG INTO M2 WEST OFF RAMP LEFT	EN STREET LEFT VO THARROW ROAD LE	0 57) OR STREET RIGHT R84 MEMEL ROAD PROCEED AND JOIN N3 FT MOSLEY STREET 6 RIGHT END STREET LEFT JOBBE STREET EET LEFT WANDERER LEFT TO PARK CITY TAXI RANK AND
12.11	FROM UTRECHT		I ROYEN STREET TU 33 LEFT ONTO N3 LE	IRN LEFT VOOR STREET TURN RIGHT TO R34 TURN RIGHT TO N11 FT INTO M2 WEST TURN LEFT INTO M1 SOUTH ONTO VAN DER
12.12	FROM UTRECHT TURN RIGHT R3		I ROYEN STREET TU URN LEFT R54 TO VE	RN LEFT VOOR STREET TURN RIGHT TO R34 TURN RIGHT TO N11 EREENIGING INTO GENERAL HERTZOG STREET TURN LEFT TO
12.13	FROM NEWCAS	EN STREET LEFT INTO N11 TURN RIGHT TO JOIN INTINUE TOWARDS VRYHEID AND TURN RIGHT 1	STRAIGHT INTO VO N P483 TURN RIGHT	ORTREKKER STREET TURN LEFT INTO KIRKLAND STREET TURN INTO R34 TURN LEFT AT BLOOD RIVER INTO R34 TOWARDS ROAD LEFT INTO ULUNDI TURN OFF PROCEED UNTIL ULUNDI TAXI
12.14		047393 - CHARTER SERVICE		

		transport		GAZETTE
2		Department:		LGKZNG16-2024-JUL
4		Transport Province of KwaZulu-Natal		REGION: ALL
4)	Application Num	nber: APP0120905	•	Gazette Number: LGKZNG16-2024-JUL
1) 3)	Application Null		2) 4)	Applicant Address:
3)	ID NO. 6304235		4)	P O BOX 50844 OSIZWENI
5)	Existing Licence ID NO. NOT APP	e Holder: NOT APPLICABLE PLICABLE	6)	2952 Existing Licence Holder Address: NOT APPLICABLE
7)	Type of applicat	ion: ADD AUTHORISATIONS/ROUTES	8)	Operating Licence Number: LGKZN0103000337
9)	Vehicle Type: M	INIBUS	10)	1 X 15 (SEATED) + 0 (STANDING)
11)	Region: AMAJU	BA		
12.1	FROM NEWCAS INTO ALLEN STE N11 ROAD TO E	REET TURN LEFT ONTO N11 ROAD TO JOIN VOLKRUST	IGHT INTO VO ENTER TO VO	ORTREKKER STREET TURN LEFT INTO KIRKLAND TURN RIGHT DLKRUST WITH LAINGSNEK STREET AMERSFOORT ENTER WITH ET TURN LEFT INTO ENNIS STREET TURN RIGHT INTO NAUDE
12.2	FROM NEWCAS INTO ALLEN STR TOWNSHIP INTO	REET TURN LEFT TO N11 PASS CHARLESTOWN INTO L/) VAN RIEBIEK STREET AT WAKKERSTROOM TURN LEF	IGHT INTO VO ANGSNEK STI T TO KRUGE	46) ORTREKKER STREET TURN LEFT INTO KIRKLAND TURN RIGHT REET AT VOLKRUST, TURN RIGHT INTO R543 PASS VUKUZAKHE R STREET INTO R543 PASS DURKES DROP (MAPOLA) INTO KERK END STREET INTO POET RETIEF TAXI RANK AND RETURN.
12.3	FROM NEWCAS	TON PROCEED STRAIGHT TURN LEFT R23 RIGHT INTO	STREET TURI	N LEFT ALLEN STREET LEFT JOINING N11 PROCEED STRAIGHT IIGHT TO A LUTHULI STREET SOEKODIBENG STREET TO SECUNDA
12.4	FROM NEWCAS		IGHT INTO VO SHOW STREE	ORTREKKER STREET TURN LEFT INTO KIRKLAND TURN RIGHT T TURN LEFT INTO ALEXANDRA STREET TURN RIGHT INTO
12.5	FROM NEWCAS	74 - NEWCASTLE TAXI RANK TO FRANKFORT TAXI RAN TLE TAXI RANK IN TERMINUS STREET PROCEED STRAI REET TURN LEFT INTO R34 TURN RIGHT INTO R103 TUP EET INTO APPROVED TAXI RANK IN FRANKFORT AND F	IGHT INTO VO RN LEFT INTO	58) ORTREKKER STREET TURN LEFT INTO KIRKLAND TURN RIGHT R34 ENTER WITH BACK STREET IN FRANKFORT TURN RIGHT INTO
12.6	FROM UTRECHT AMERSFOORT S TO BETHEL R54	CHOENING STREET TURN LEFT TO SYBRAND VAN NIE	EN STREET TU KERK STREE URN R545 TU	JRN LEFT VOOR STREET TURN RIGHT TO R34 TURN RIGHT TO N11 T R39 TO MARGEZON R39 TURN RIGHT TO R17 TURN LEFT TO R39 RN LEFT TO PROVINCIAL ROAD TURN RIGHT TO VOORTREKKER
12.7	UTRECHT TAXI	R103 TURN LEFT INTO R34 WITH BACK STREET IN FRA	REET TURN L) .EFT VOOR STREET TURN RIGHT R34 TURN LEFT N11 RIGHT R34 IN RIGHT INTO NAMAHADI STREET INTO APPROVED TAXI RANK IN
12.8	FROM MAKHAN OB53 STREET, F PROCEED STRA RIGHT AND TUR	PROCEED TOWARDS XOLANI HIGH SCHOOL AND QHUB IGHT, TURN LEFT TO OB STREET THEN TURN RIGHT T	O P483, PROC	URN RIGHT TO OSIZWENI 3 STREET PROCEED STRAIGHT, JOIN IMARY ON THE LEFT, TURN LEFT TO OB1/ MADIBA STREET, SEED TOWARDS GLOBAL FUELING STATION, AT THE ROBOT TURN WENI THE SAME ROUTE, ON THE ROUTE THERE IS PICKING UP
12.9	FROM NEWCAS	29 - NEWCASTLE TAXI RANK TO VEREENIGING TAXI RA TLE TAXI RANK IN TERMINUS STREET PROCEED STRAI REET TURN LEFT INTO R34 TURN LEFT INTO GENERAL ORANGE VAAL) TAXI RANK AND RETURN.	IGHT INTO VO	ORTREKKER STREET TURN LEFT INTO KIRKLAND TURN RIGHT
12.10	FROM UTRECHT	IOHANNESBURG INTO M2 WEST OFF RAMP LEFT HARF	REET LEFT VC ROW ROAD LE	D 57) OR STREET RIGHT R84 MEMEL ROAD PROCEED AND JOIN N3 FT MOSLEY STREET 6 RIGHT END STREET LEFT JOBBE STREET IEET LEFT WANDERER LEFT TO PARK CITY TAXI RANK AND
12.11	FROM UTRECHT	70 - UTRECHT TAXI RANK TO BARAGWANETH TAXI RAN TAXI RANK HOOK STREET TURN RIGHT TO VAN ROYE ST TURN LEFT ADELAIDE TAMBO TURN RIGHT R33 LEF ETO (131) FOLLOW 115A SOWETO ROUTE BARAGWAN	EN STREET TU T ONTO N3 LE	JRN LEFT VOOR STREET TURN RIGHT TO R34 TURN RIGHT TO N11 FT INTO M2 WEST TURN LEFT INTO M1 SOUTH ONTO VAN DER
12.12	FROM UTRECHT TURN RIGHT R3 UNION STREET	4 RIGHT R103 TURN R51 TURN RIGHT INTO N3 TURN LE TURN LEFT TO VEREENIGING (ORANGE VAAL TAXI RAI	ÈN STREET TU EFT R54 TO VI NK) AND RETU	IRN LEFT VOOR STREET TURN RIGHT TO R34 TURN RIGHT TO N11 EREENIGING INTO GENERAL HERTZOG STREET TURN LEFT TO
12.13	FROM NEWCAS RIGHT INTO ALL	EN STREET LEFT INTO N11 TURN RIGHT TO JOIN P483 DNTINUE TOWARDS VRYHEID AND TURN RIGHT TO JOI	IGHT INTO ÝO TURN RIGHT	ORTREKKER STREET TURN LEFT INTO KIRKLAND STREET TURN INTO R34 TURN LEFT AT BLOOD RIVER INTO R34 TOWARDS ROAD LEFT INTO ULUNDI TURN OFF PROCEED UNTIL ULUNDI TAXI
12.14	2100F52100FK10	0047393 - CHARTER SERVICE		
	FROM OSIZWEN	I/ NEWCASTLE TAXI RANK TO POINTS WITHIN THE PRO	OVINCE OF KV	VAZULU-NATAL ONLY.

	Depar Trans	nsport tment: port nce of KwaZulu-Natal		GAZETTE LGKZNG16-2024-JUL REGION: ALL
1)	Application Number: AP	P0179135	2)	Gazette Number: LGKZNG16-2024-JUL
3)	Applicant: WH HADEBE ID NO. 6011105760087 Association: NOT AVAIL	ABLE	4)	Applicant Address: P O BOX 5981 SECTION 6 MADADENI
				2951
5)	Existing Licence Holder ID NO. NOT APPLICABLE		6)	Existing Licence Holder Address: NOT APPLICABLE
7)	Type of application: NEV	V OPERATING LICENCE	8)	Operating Licence Number: NOTAVAILABLE
9)	Vehicle Type: MINIBUS		10)	1 X 9 (SEATED) + 0 (STANDING)
11)	Region: UTHUKELA			
12.1	F65 SECTION 6 MADADEN STARTING AT F65 SECTIO DRIVE STRAIGHT TURN L LEFT TO HOUSE NO.F16 6 SECTION 6 MADADENI PIU STRAIGHT TURN RIGHT L ONTO LOCAL STREET DR LEFT TO JOIN MB 5 ROAD TO DROP OFF ALL 9 LEAF	EFT TO HOUSE NO.F70 SECTION 6 MADADENI SECTION 6 MADADENI PICK UP 2 LEARNERS DI XC UP 2 LEARNERS DIVIE STRAIGHT TURN LE IRIVE STRAIGHT TURN LEFT TO HOUSE NO.F6 IVE STRAIGHT TO 4 WAY STOP AND TURN RIG ITO B SECTION 2 MADADENI TURN LEFT DRIVI INERS.	PICK UP 1 LI RIVE STRAIG FT TO HOUS 57 SECTION AHT DRIVE S E STRAIGHT	TO HOUSE NO.F75 SECTION 6 MADADENI PICK UP 1 LEARNER EARNER DRIVE STRAIGHT TURN RIGHT DRIVE STRAIGHT TURN HIT TURN LEFT DRIVE STRAIGHT TURN LEFT TO HOUSE NO.F657 SE NO.F721 SECTION 6 MADADENI PICK UP 1 LEARNER DRIVE 6 MADADENI PICK UP 2 LEARNERS DRIVE STRAIGHT TURN LEFT TRAIGHT ON THE STOP SIGN TURN RIGHT DRIVE STRAIGHT TURN TURN RIGHT TO DROPPING ZONE VUMELANI PRIMARY SCHOOL T SCHOOL AND DROP LEARNERS AT THEIR HOMES.

		transport Department: Transport Province of KwaZulu-Natal		GAZETTE LGKZNG16-2024-JUL REGION: ALL
1)	Application Num	iber: APP0179153	2)	Gazette Number: LGKZNG16-2024-JUL
3)	Applicant: SB DI ID NO. 91082658 Association: NC	60082	4)	Applicant Address: F 1937 MADADENI 2951
5)	Existing Licence ID NO. 59062705	e Holder: LJ DLAMINI 02084	6)	Existing Licence Holder Address: P.O BOX 6622 MADADENI 2951
7)	Type of applicat	ion: NORMAL TRANSFER	8)	Operating Licence Number: LGKZN0303001873
9)	Vehicle Type: M	INIBUS	10)	1 X 13 (SEATED) + 0 (STANDING)
11)	Region: UTHUK	ELA		
12.1	HOUSE NO.F133 FROM HOUSE N STRAIGHT TO DI DEDANGIFUNDE SECTION 7, MAD AND TURN RIGH TO PICK UP 3 LE STRAIGHT AND DRIVE STRAIGHT NO.P1315 TO PIC TURN RIGHT TO TO SIPHENI PRII ALL THE LEARNI	RIVE STRAIGHT AND TURN RIGHT DRIVE STRAIGHT TO AI HIGH SCHOOL STRAIGHT TO THE BUS STOP AND TURN I ADENI TO PICK UP 1 LEARNER, DRIVE BACK TO MAIN RO T AT HOUSE NO.M455 SECTION 7, MADADENI TO PICK UP ARNERS, DRIVE STRAIGHT TO MAIN ROAD PASS DEDANK TURN LEFT DRIVE STRAIGHT TO MAIN ROAD PASS DEDANK T AND LEFT TO HOUSE NO.P1309 SECTION 7, MADADENI XK UP 3 LEARNERS, DRIVE STRAIGHT TURN RIGHT TO JO DROPPING ZONE AT VUMELANI PRIMARY SCHOOL TO DI ARRY SCHOOL TO DROP OFF 5 THE LEARNERS, DRIVE ST	TRAIGHT A NOTHER T LEFT, DRIN AD TURN I 1 LEARNE GIFUNDE H I RIGHT A TO PICK U TO PICK U TO MD 5 RG ROP 3 LEA TRAIGHT A	AND T-JUNCTION THEN TURN LEFT TO AMAZULU HIGH SCHOOL JUNCTION TURN RIGHT, DRIVE STRAIGHT AND TURN LEFT TO /E STRAIGHT ON YOUR FIRST RIGHT TURN AT HOUSE NO.M1414 LEFT AND TURN RIGHT BEFORE DEDANGIFUNDE HIGH SCHOOL ER, DRIVE STRAIGHT TO HOUSE NO.M557 SECTION 7, MADADENI HIGH SCHOOL AND ON THE T-JUNCTION TURN RIGHT AND DRIVE F HOUSE NO.P776 SECTION 7, MADADENI TO PICK UP 1 LEARNER- P 3 LEARNERS, DRIVE STRAIGHT TURN RIGHT TO HOUSE DAD TO SECTION 2 MADADENI TURN LEFT AND DRIVE RNADADENI URN LEFT AND DRIVE STRAIGHT RNERS, DRIVE STRAIGHT AND TURN LEFT DRIVE STRAIGHT NDT TURN LEFT TO KHASELIHLE PRIMARY SCHOOL TO DROP OFF "SCHOOLS AND DROP LEARNERS AT THEIR HOMES.

		transport Department: Transport Province of KwaZulu-Natal		GAZETTE LGKZNG16-2024-JUL REGION: ALL
1)	Application Nun	nber: APP0179156	2)	Gazette Number: LGKZNG16-2024-JUL
3)	Applicant: NE S ID NO. 55081057 Association: NC	770082	4)	Applicant Address: P.O BOX 1093 MONDLO 3105
5)	Existing Licence ID NO. NOT APF	e Holder: NOT APPLICABLE ² LICABLE	6)	Existing Licence Holder Address: NOT APPLICABLE
7)	Type of applicat	ion: NEW OPERATING LICENCE	8)	Operating Licence Number: NOTAVAILABLE
9)	Vehicle Type: M	INIBUS	10)	1 X 15 (SEATED) + 0 (STANDING)
11)	Region: UTHUK	ELA		
12.1	SITHOLE HOUSE STARTING POIN CHILDREN BY M FROM DLAMINI AND THEN RIGH PROCEED ALON P258 AND PROC THE CHILDREN	YENI HOUSEHOLD GATE WITH HOUSE NO.1608 AND PH HOUSEHOLD GATE WITH HOUSE NO.1303 THEREAFTEF IT TO PASS DUBAZANE STORE AND PROCEED BY NKAI (G THE ROAD, BY THE MHLONGO HOUSEHOLD GATE, I	I NTABABOM' ROCEED AND R I RETURN T LA HOUSEHO PICK (3) THR ASS P54 AND	VU AREA, I THEN TURN RIGHT USING P258 AND I PICK (4) FOUR TURN LEFT TO PHOQUKHALO WHERE I PICK (5) FIVE CHILDREN O P258 THEN LEFT TOWARDS THE ROAD TO ST PAUL MISSION LD WITH HOUSE NO.234, I ALSO PICK (3) THREE CHILDREN THEN EE CHILDREN ALSO, I THEN RETURN BACK AND TURN LEFT TO TURN RIGHT TO MPHAZIMA PRIMARY SCHOOL AND DROP OFF ALL

		transport Department: Transport Province of KwaZulu-Natal		GAZETTE LGKZNG16-2024-JUL REGION: ALL
1)	Application Nun	nber: APP0178692	2)	Gazette Number: LGKZNG16-2024-JUL
3)	Applicant: SN M ID NO. 99091464 Association: NC	103087	4)	Applicant Address: MTHETHWA STAND NCC 12H64 KOPPIE ALLEN 3080
5)	ID NO. NOT APF		6)	Existing Licence Holder Address: NOT APPLICABLE
7)	Type of applicat	ion: NEW OPERATING LICENCE	8)	Operating Licence Number: NOTAVAILABLE
9)	Vehicle Type: M	INIBUS	10)	1 X 14 (SEATED) + 0 (STANDING)
11)	Region: UTHUK	ELA		
12.1	HOUSE NO.NCC STARTING AT H LEFT, DRIVE ST LAKE MINE TUR AND PICK-UP 14 TO JOIN R621 TT STREET TO DAN STRAIGHT TO D STRAIGHT TURN D.N.C COMBINE	RAIGHT TURN LEFT, DRIVE STRAIGHT TO JOIN R621 TO N LEFT ON THE LOCAL ROAD TO DRIEHOEK FARM DRIV LEARNERS AT THE LODGE MAKE A U-TURN AND DRIVU D DANNHAUSER PASS SHELL PETROL FILLING STATION INHAUSER TOWN AND DRIVE STRAIGHT TO NO.46 MAIN ROPPING ZONE AND DROP 6 LEARNERS MAKE A U-TUP I LEFT TO JOIN INTSHE STREET AT DURBACOL DRIVE S D SCHOOL DROPPING ZONE. DON USE THE SAME ROUT IN REVERSE TO PICK-UP LE	ER DRIVE STI DANNHAUSE VE STRAIGHT E STRAIGHT N TO JOIN NE N STREET AT RN DRIVE STI STRAIGHT TO	HOOL RAIGHT ON LOCAL ROAD TURN RIGHT, DRIVE STRAIGHT TURN ER TURN RIGHT TO JOIN NEWCASTLE ROAD TOWARDS SPRING TURN LEFT DRIVE STRAIGHT TO JNB LODGE AT DRIEHOEK FARM TURN RIGHT AND DRIVE STRAIGHT TURN LEFT DRIVE STRAIGHT WCASTLE ROAD DRIVE STRAIGHT TURN LEFT TO JOIN MAIN DANNHAUSER SECONDARY SCHOOL TURN LEFT DRIVE RAIGHT TURN LEFT TO JOIN MAIN TOWARDS DURNACOL DRIVE NO.10 INTSHE STREET DURNACOL AND DROP 8 LEARNERS AT SCHOOL PICK-UP ZONE AND DROP ALL 14 LEARNERS AT JNB

		transport Department: Transport Province of KwaZulu-Natal		GAZETTE LGKZNG16-2024-JUL REGION: ALL
1)	Application Nun	nber: APP0178689	2)	Gazette Number: LGKZNG16-2024-JUL
3)	Applicant: JE M ID NO. 54050206 Association: NC	379086	4)	Applicant Address: L36 SECTION 7 MADADENI 2951
5)	Existing Licence ID NO. NOT APF	e Holder: NOT APPLICABLE LICABLE	6)	Existing Licence Holder Address: NOT APPLICABLE
7)	Type of applicat	ion: NEW OPERATING LICENCE	8)	Operating Licence Number: NOTAVAILABLE
9)	Vehicle Type: M	INIBUS	10)	1 X 15 (SEATED) + 0 (STANDING)
11)	Region: UTHUK	ELA		
12.1	HOUSE NO.136 (STARTING AT H TURN LEFT, DRIVE ST DRIVE STRAIGH DRIVE STRAIGH CROSS MAIN RC LEARNER DRIVE 4017 SECTION 3 MAD LEARNER DRIVE LEARNER DRIVE LEARNER DRIVE LEARNER DRIVE LEARNER DRIVE LEARNER DRIVE STRAIGHT TURN	VE STRAIGHT TO HOUSE NO. L24 SECTION MADADENI F RAIGHT TO HOUSE NO. L67 SECTION 7 MADADENI PICK T TURN RIGHT, DRIVE STRAIGHT TURN LEFT, DRIVE ST T TURN LEFT, DRIVE STRAIGHT TO HOUSE NO. R1046 SI JAD TO SECTION 4 MADADENI DRIVE STRAIGHT TURN F STRAIGHT TURN RIGHT TO JOIN MAIN ROAD SECTION MADADENI PICK UP 1 LEARNER DRIVE STRAIGHT TURN RIGH ADENI PICK UP 1 LEARNER, DRIVE STRAIGHT TURN RIG STRAIGHT TURN RIGHT, DRIVE STRAIGHT TURN LEFT STRAIGHT TURN RIGHT, DRIVE STRAIGHT TURN LEFT E STRAIGHT TURN RIGHT, DRIVE STRAIGHT TURN LEFT E STRAIGHT TURN RIGHT, DRIVE STRAIGHT TURN LEFT RE STRAIGHT TURN RIGHT, DRIVE STRAIGHT TURN LEFT TO STRAIGHT TURN RIGHT, DRIVE STRAIGHT TURN LEFT NER DRIVE STRAIGHT TURN LEFT D STRAIGHT TURN RIGHT, DRIVE STRAIGHT STRAIGHT NER DRIVE STRAIGHT TO JOIN MDS ROAD TO SECTION I LEFT DRIVE STRAIGHT TO SCHOPPING ZC	O HOUSE NE UP 1 LEARNI RAIGHT TO H ECTION 7 MA 3 MADADEN 3 MA	D.L37 SECTION 7 MADADENI PICK UP 1 LEARNER DRIVE STRAIGHT ARNER DRIVE STRAIGHT TURN RIGHT, DRIVE STRAIGHT TURN EN DRIVE STRAIGHT TURN RIGHT, DRIVE STRAIGHT TURN LEFT, HOUSE NO. R855 67 SECTION 7 MADADENI PICK UP 1 LEARNER DADENI PICK UP 1 LEARNER, DRIVE STRAIGHT TURN RIGHT TO STRAIGHT TO HOUSE NO. D726 SECTION 4 MADADENI PICK UP 1 II DRIVE STRAGHT TURN RIGHT, DRIVE STRAIGHT TO HOUSE NO.C E STRAIGHT TO HOUSE NO.C 4280 SECTION 3 MADADENI PICK UP 1 GHT TO HOUSE NO.C 4280 SECTION 3 MADADENI PICK UP 1 GHT TO HOUSE NO.C 2914 SECTION 3 MADADENI PICK UP 1 GHT TO HOUSE NO.C 2914 SECTION 3 MADADENI PICK UP 1 DAIGHT TO HOUSE NO.C 2914 SECTION 3 MADADENI PICK UP 2 DADENI DRIVE STRAIGHT TURN RIGHT, DRIVE STRAIGHT TURN T, DRIVE STRAIGHT TO HOUSE NO.A 83 SECTION 2 MADADENI DRIVE STRAIGHT TO HOUSE NO.A 83 SECTION 2 MADADENI DRIVE STRAIGHT TO HOUSE NO.A 7924 SECTION 1 MADADENI DRIVE STRAIGHT TO HOUSE NO.A 700 POF 14 LEARNERS. RS FROM SCHOOL AND DROP LEARNERS AT THEIR HOMES.

		transport		GAZETTE	
		Department:		LGKZNG16-2024-JUL	
4		Transport Province of KwaZulu-Natal		REGION: ALL	
1) 3)	Application Nur Applicant: AM N	nber: APP0177215 INCUBE	2) 4)	Gazette Number: LGKZNG16-2024-JUL Applicant Address:	
0)	ID NO. 8110046		-)	111 HAWAI EAST 05 GILLESPE STREET SOUTH BEACH DURBAN 4001	
5)	Existing Licence ID NO. NOT APP	e Holder: NOT APPLICABLE PLICABLE	6)	Existing Licence Holder Address: NOT APPLICABLE	
7)	Type of applicat	tion: NEW OPERATING LICENCE	8)	Operating Licence Number: LGKZN1303000524	
9)	Vehicle Type: M	IINIBUS TAXI	10)	1 X 9-16 (SEATED) + 0 (STANDING)	
11)	Region: DURBA	N CENTRAL			
12.1	FROM RANK (1 STREET PICK U SIMELANE PICK PICK UP AND DI TRIP FROM BEF PIXLEY KASEME	P DROP, LEFT INTO BOSCOMBE PLACE AND ONTO MONT UP AND DROP OFF, ONTO DAVID WEBSTER, INTO STEVE ROP OFF, LEFT INTO KING DINIZULU ROAD PICK UP AND I REA ROAD TO RANK 112 A ADDINGTON HOSPITAL FROM E	INTO RUT Y NAICKEF BIKO ROA DROP OFF BEREA ROA TO BELL S	HERFORD STREET PICK AND DROP, RIGHT INTO GILLESPIE R, PICK UP AND DROP ALONG THE WAY. RIGHT INTO STALWART ND, PICK UP AND DROP OFF. LEFT INTO BOTANIC GARDENS ROAD OPPOSITE BEREA CENTRE ON KING DINIZULU ROAD. RETURN ND (KING DINIZULU ROAD) OPPOSITE BEREA CENTRE, ONTO TREET, LEFT INTO PRINCE STREET RIGHT INTO SOUTH BEACH L. PICKING UP AND DROPPING OFF ALONG THE WAY.	
12.2	2206LS2206LS0	0142039 - BLUE LAGOON 112C TO BEREA ROAD THROUG	H ST ANDF	REWS.	
	INTO ARGYLE, L SOMTSEU ROAI PLAYFAIR, RIGH INTO ST ANDRE	.EFT INTO PLAYFAIR ROAD, RIGHT INTO SANDOWN ROAE D, RIGHT INTO PLAYFAIR LEFT INTO K E MASINGA ROAD, IT INTO DR. PRIXLEY KASEME ROAD, LEFT INTO MAHATM), PICK UP RIGHT INT IA GHANDI HEN LEFT I	STOP, PICK UP AND DROP OFF, LEFT INTO SNELL PARADE, RIGHT AND DROP OFF, LEFT INTO SOL HARRIS CRESCENT, LEFT INTO O BOSCOMBE, LEFT INTO GILLESPIE STREET, RIGHT INTO RIGHT INTO ANTON LEMBEDE, LEFT INTO BROAD STREET, RIGHT NTO JOSEPH NDULI, LEFT INTO ANTO LEMBEDE STREET, ONTO REAS.	
	RETURN: FROM RANK 112B IN BEREA ROAD (KING DINIZULU ROAD), PICK UP AND DROP OFF, RIGHT INTO PARK STREET PICK UP AND DROP RIGHT INTO PARK STREET PICK UP AND DROP OFF, RIGHT INTO ALEXANDER STREET, LEFT INTO ST ANDREWS STREET, STOP AT THE DE STOP FOR PICK UP?S AND DROP OFF?S, LEFT INTO JOSEPH NDULI STREET, RIGHT INTO DR PIXLEY KASEME DROP OFF AND PICK UP ALO WAY, LEFT INTO GILLESPIE STREET, RIGHT INTO BOSCOMBE PLACE, LEFT INTO K.E MASINGA ROAD, RIGHT INTO PLAYFAIR ROAD, LEFT IN SOMTSEU ROAD, RIGHT INTO DESIGNATED STOP AT SUNCOAST CASINO, THEN RIGHT INTO SNELL PARADE, LEFT INTO RANK 112C. P AND DROPPING OFF ALONG THE WAY.				
	ALTERNATIVE ROUTE FROM 112C BLUE LAGOON THROUGH PINE STREET TO BEREA ROAD (KING DINIZULU)FROM RANK 112C ON SNELL PARADE, INTO SUN COAS' CASINO THE DESIGNATED STOP, PICK UP AND DROP OFF, LEFT INTO SNELL PARADE, RIGHT INTO ARGYLE, LEFT INTO PLAYFAIR ROAD, RIGH SANDOWN ROAD, PICK UP AND DROP OFF, LEFT INTO SOL HARRIS CRESCENT, LEFT INTO SOMTSEU ROAD, RIGHT INTO PLAYFAIR, LEFT INTO MASINGA ROAD, RIGHT INTO BOSCOMBE, ONTO MONTY NAICKER STREET, RIGHT INTO JOSEPH NDULI STREET, LEFT INTO DAVID WEBSTER : RIGHT INTO JULIUS NYERERE AVENUE, ONTO CENTENARY ROAD, LEFT INTO STEVE BIKO ROAD, LEFT INTO BOTANIC GARDENS ROAD, LEFT KING DINIZULU, DROPPING OFF ALONG THE WAY.				
				Y KASEME, LEFT INTO GILLESPIE STREET, RIGHT INTO BOSCOMBE A ROAD, RIGHT INTO PLAYFAIR ROAD, LEFT INTO SOMTSEU, RIGHT	
12.3	2206LS2206LS0	0142041 - RANK 112B BEREA ROAD TO 112A ADDINGTON	HOSPITAL		
	ALEXANDER ST STREET, RIGHT LEFT INTO PRIN	REET, LEFT INTO ST ANDREWS STREET, STOP AT THE DI INTO DR. PIXLEY KASEME DROP OFF AND PICK UP ALON	ESIGNATEI	HT INTO PARK STREET PICK UP AND DROP OFF, RIGHT INTO D STOP FOR PICK UPS AND DROP OFFS, LEFT INTO JOSEPH NDULI Y, RIGHT INTO MAHATMA GHANDI ROAD, THEN LEFT BELL STREET NE TERRACE, ONTO RANK 112A ADDINGTON HOSPITAL. PICK UP	
	STREET PICK A	ND DROP, LEFT INTO DR. PIXLEY KASEME, LEFT INTO MA	HATMA GH	ITO RUTHERFORD STREET PICK AND DROP, RIGHT INTO GILLESPIE IANDI, RIGHT INTO ANTON LEMBEDE, RIGHT INTO JULIUS NYERERE LEFT INTO BOTANIC GARDENS ROAD PICK UP AND DROP OFF, RE ON BEREA ROAD (KING DINIZULU ROAD).	
12.4	2206LS2206LS00142044 - RANK 112B BEREA ROAD TO RANK 112 BLUE LAGOON FROM RANK 112B IN BEREA ROAD (KING DINIZULU ROAD), PICK UP AND DROP OFF, RIGHT INTO PARK STREET PICK UP AND DROP OFF, RIGHT INTO ALEXANDER STREET, LEFT INTO ST ANDREWS STOP AT THE DESIGNATED STOP FOR PICK UPS AND DROP OFFS, LEFT INTO JOSEPH NDULI STREE RIGHT INTO DR PIXLEY KASEME DROP OFF AND PICK UP ALONG THE WAY, LEFT INTO GILLESPIE STREET, RIGHT INTO BOSCOMBE PLACE, LEFT IN K.E. MASINGA ROAD, RIGHT INTO PLAYFAIR ROAD, LEFT INTO SOMTSEU ROAD, RIGHT INTO SOL HARRIS CRESCENT, RIGHT INTO SANDOWN ROAD, LEFT INTO PLAYFAIR ROAD, RIGHT INTO ARGYLE ROAD, LEFT INTO SNELL PARADE, RIGHT INTO DESIGNATED STOP AT SUNCOAST CASINO, THEN RIGHT INTO SNELL PARADE, LEFT INTO RANK 112C.				
	RETURN FROM RANK 112C ON SNELL PARADE, LEFT INTO RAINK 112C. RETURN FROM RANK 112C ON SNELL PARADE, INTO SUNCOAST CASINO THE DESIGNATED STOP, PICK UP AND DROP OFF, LEFT INTO SNELL PARADE, RIG INTO ARGYLE, LEFT INTO PLAYFAIR ROAD, RIGHT INTO SANDOWN ROAD, PICK UP AND DROP OFF, LEFT INTO SOL HARRIS CRESCENT LEFT INTO SOMTSEU ROAD, RIGHT INTO PLAYFAIR, LEFT INTO K.E MASINGA ROAD, RIGHT INTO BOSCOMBE, LEFT INTO GILLESPIE STREET, RIGHT INTO PLAYFAIR RIGHT INTO DR. PIXLEY KASEME ROAD, LEFT INTO MAHATMA GHANDI, RIGHT INTO ANTON LEMBEDE, LEFT INTO BROAD STREET, RIGH INTO ST ANDREWS STREET, STOP AT DESIGNATED STOP AREA, THEN LEFT INTO JOSEPH NOULI, LEFT INTO ANTON LEMBEDE STREET, RIGHT IN JULIUS NYERERE AVENUE, RIGHT INTO DR. PIXLEY KASEME STREET, ONTO RANK 112B.				

		transport Department: Transport Province of KwaZulu-Natal		GAZETTE LGKZNG16-2024-JUL REGION: ALL
1)	Application Nur	nber: APP0177845	2)	Gazette Number: LGKZNG16-2024-JUL
3)	Applicant: ZN M ID NO. 75051854	IKHIZE	4)	Applicant Address: P O BOX 2 MEREBANK DURBAN
5)	Existing Licence ID NO. NOT APP	e Holder: NOT APPLICABLE PLICABLE	6)	4052 Existing Licence Holder Address: NOT APPLICABLE
7)	Type of applicat	tion: NEW OPERATING LICENCE	8)	Operating Licence Number: LGKZN1303000494
9)	Vehicle Type: M		10)	1 X 9-16 (SEATED) + 0 (STANDING)
11)	Region: DURBA		10,	
12.1	FROM RANK (1 STREET PICK U SIMELANE PICK PICK UP AND DF TRIP FROM BER PIXLEY KASEME	. UP AND DROP OFF, ONTO DAVID WEBSTER, INTO STEVE BI ROP OFF, LEFT INTO KING DINIZULU ROAD PICK UP AND DRO REA ROAD TO RANK 112 A ADDINGTON HOSPITAL FROM BER	TO RUT IAICKEF KO ROA DP OFF EA ROA BELL S ⁻	, PICK UP AND DROP ALONG THE WAY. RIGHT INTO STALWART D, PICK UP AND DROP OFF. LEFT INTO BOTANIC GARDENS ROAD OPPOSITE BEREA CENTRE ON KING DINIZULU ROAD. RETURN D (KING DINIZULU ROAD) OPPOSITE BEREA CENTRE, ONTO REET, LEFT INTO PRINCE STREET RIGHT INTO SOUTH BEACH
12.2	2206LS2206LS00	0142039 - BLUE LAGOON 112C TO BEREA ROAD THROUGH S	T ANDF	EWS.
	INTO ARGYLE, L SOMTSEU ROAL PLAYFAIR, RIGH INTO ST ANDRE RANK 112B. PIC	LEFT INTO PLAYFAIR RÒAD, RIGHT INTO SANDOWN ROAD, P D, RIGHT INTO PLAYFAIR LEFT INTO K E MASINGA ROAD, RIC IT INTO DR. PRIXLEY KASEME ROAD, LEFT INTO MAHATMA (W?S STREET, STOP AT THE DESIGNATED STOP AREA, THE KING UP AND DROPPING OFF ALONG THE WAY ON DESIGNA	ICK UP A AHT INTO AHANDI, A LEFT II ATED AF	RIGHT INTO ANTON LEMBEDE, LEFT INTO BROAD STREET, RIGHT NTO JOSEPH NDULI, LEFT INTO ANTO LEMBEDE STREET, ONTO EAS.
	RETURN: FROM RANK 112B IN BEREA ROAD (KING DINIZULU ROAD), PICK UP AND DROP OFF, RIGHT INTO PARK STREET PICK UP AND DROP RIGHT INTO PARK STREET PICK UP AND DROP OFF, RIGHT INTO ALEXANDER STREET, LEFT INTO ST ANDREWS STREET, STOP AT THE DES STOP FOR PICK UP'S AND DROP OFF?S, LEFT INTO JOSEPH NDULI STREET, RIGHT INTO DR PIXLEY KASEME DROP OFF AND PICK UP ALON WAY, LEFT INTO GILLESPIE STREET, RIGHT INTO BOSCOMBE PLACE, LEFT INTO K.E MASINGA ROAD, RIGHT INTO PLAYFAIR ROAD, LEFT IN SOMTSEU ROAD, RIGHT INTO SOL HARRIS CRESCENT, RIGHT INTO SANDOWN ROAD, LEFT INTO PLAYFAIR ROAD, RIGHT INTO ARGYLE RO. INTO SNELL PARADE, RIGHT INTO DESIGNATED STOP AT SUNCOAST CASINO, THEN RIGHT INTO SNELL PARADE, LEFT INTO RANK 112C. PIC AND DROPPING OFF ALONG THE WAY.			
	ALTERNATIVE ROUTE FROM 112C BLUE LAGOON THROUGH PINE STREET TO BEREA ROAD (KING DINIZULU)/FROM RANK 112C ON SNELL PARADE, INTO SUN COA CASINO THE DESIGNATED STOP, PICK UP AND DROP OFF, LEFT INTO SNELL PARADE, RIGHT INTO ARGYLE, LEFT INTO PLAYFAIR ROAD, RIG SANDOWN ROAD, PICK UP AND DROP OFF, LEFT INTO SOL HARRIS CRESCENT, LEFT INTO SOMTSEU ROAD, RIGHT INTO PLAYFAIR, LEFT IN MASINGA ROAD, RIGHT INTO BOSCOMBE, ONTO MONTY NAICKER STREET, RIGHT INTO JOSEPH NDULI STREET, LEFT INTO DAVID WEBSTEI RIGHT INTO JULIUS NYERERE AVENUE, ONTO CENTENARY ROAD, LEFT INTO STEVE BIKO ROAD, LEFT INTO BOTANIC GARDENS ROAD, LE KING DINIZULU, DROPPING OFF ALONG THE WAY.			
	RETURN: FROM PLACE, PICKING ROAD.	KING DINIZULU ROAD, OPPOSITE BEREA CENTRE ONTO DR & UP AND DROPPING OFF ALONG THE WAY. LEFT INTO K.E M	. PIXLE IASINGA	Y KASEME, LEFT INTO GILLESPIE STREET, RIGHT INTO BOSCOMBE NOAD, RIGHT INTO PLAYFAIR ROAD, LEFT INTO SOMTSEU, RIGHT
12.3	2206LS2206LS00	0142041 - RANK 112B BEREA ROAD TO 112A ADDINGTON HC	SPITAL	
	ALEXANDER ST STREET, RIGHT LEFT INTO PRIN	REET, LEFT INTO ST ANDREWS STREET, STOP AT THE DESI INTO DR. PIXLEY KASEME DROP OFF AND PICK UP ALONG	GNATED	IT INTO PARK STREET PICK UP AND DROP OFF, RIGHT INTO) STOP FOR PICK UPS AND DROP OFFS, LEFT INTO JOSEPH NDULI Y, RIGHT INTO MAHATMA GHANDI ROAD, THEN LEFT BELL STREET NE TERRACE, ONTO RANK 112A ADDINGTON HOSPITAL. PICK UP
	STREET PICK A AVENUE, PICK U LEFT INTO KING	ND DROP, LEFT INTO DR. PIXLEY KASEME, LEFT INTO MAHA JP AND DROP OFF, LEFT INTO M.L SULTAN, LEFT INTO STEV I DINIZULU ROAD PICK UP AND DROP OFF OPPOSITE BEREA	TMA GH E BIKO, CENTR	TO RUTHERFORD STREET PICK AND DROP, RIGHT INTO GILLESPIE ANDI, RIGHT INTO ANTON LEMBEDE, RIGHT INTO JULIUS NYERERE LEFT INTO BOTANIC GARDENS ROAD PICK UP AND DROP OFF, E ON BEREA ROAD (KING DINIZULU ROAD).
12.4	2206LS2206LS00142044 - RANK 112B BEREA ROAD TO RANK 112 BLUE LAGOON FROM RANK 112B IN BEREA ROAD (KING DINIZULU ROAD), PICK UP AND DROP OFF, RIGHT INTO PARK STREET PICK UP AND DROP OFF, RIGHT INT ALEXANDER STREET, LEFT INTO ST ANDREWS STOP AT THE DESIGNATED STOP FOR PICK UPS AND DROP OFFS, LEFT INTO JOSEPH NDULI STREI RIGHT INTO DR PIXLEY KASEME DROP OFF AND PICK UP ALONG THE WAY, LEFT INTO GILLESPIE STREET, RIGHT INTO BOSCOMBE PLACE, LEFT IN K.E. MASINGA ROAD, RIGHT INTO PLAYFAIR ROAD, LEFT INTO SOMTSEU ROAD, RIGHT INTO SOL HARRIS CRESCENT, RIGHT INTO SANDOWN ROAD LEFT INTO PLAYFAIR ROAD, RIGHT INTO ARGYLE ROAD, LEFT INTO SNELL PARADE, RIGHT INTO DESIGNATED STOP AT SUNCOAST CASINO, THEN RIGHT INTO SNELL PARADE, LEFT INTO RANK 112C.			
	INTO ARGYLE, L SOMTSEU ROAL PLAYFAIR RIGH INTO ST ANDRE	.EFT INTO PLAYFAIR ROAD, RIGHT INTO SANDOWN ROAD, P D, RIGHT INTO PLAYFAIR, LEFT INTO K.E MASINGA ROAD, RII T INTO DR. PIXLEY KASEME ROAD, LEFT INTO MAHATMA GH	ick up / Ght int Andi, r T into J	IGHT INTO ANTON LEMBEDE, LEFT INTO BROAD STREET, RIGHT IOSEPH NDULI, LEFT INTO ANTON LEMBEDE STREET, RIGHT INTO

		transport Department: Transport Province of KwaZulu-Natal		GAZETTE LGKZNG16-2024-JUL REGION: ALL	
1)	Application Nur	nber: APP0176636	2)	Gazette Number: LGKZNG16-2024-JUL	
3)	Applicant: MM N ID NO. 64092953 Association: OL		4)	Applicant Address: P.O. BOX 8661 EMPANGENI RAIL	
5)	Existing Licence ID NO. NOT APF	e Holder: NOT APPLICABLE 'LICABLE	6)	3910 Existing Licence Holder Address: NOT APPLICABLE	
7)	Type of applicat	tion: NEW OPERATING LICENCE	8)	Operating Licence Number: NOTAVAILABLE	
9) 11)	Vehicle Type: M Region: KING C		10)	1 X 15 (SEATED) + 0 (STANDING)	
12.1	22071T2207XJ10	0051588 - OLD ESHOWE (MEVAMHLOPHE) TO EMPAN	GENI		
		HETHWINI, ENQATHAYI,KWAMSWELI, KHELI,QHUBAN PICK AND DROPS TO BOXER RANK EMPANGENI.	IDABA, MANKWA	ANYANENI, DIPHINI, SUNDWINI, MEVAMHLOPHE DIRECT AND	
12.2	22071T2207XJ10051590 - OLD ESHOWE (NQOLENI) TO EMPANGENI BHOFANISI, DLANGUBO, FASIMBA, KWAMTHEMBU, MNQADAYI, NOMNYAKA, OYEMENI, NGODINI, MAKHEHLE, NTSHELUNTSHELU, MNGAMPONDO TO BOXER RANK, EMPANGENI DIRECT AND RETURN AND DROP DOING THE SAME. ALTERNATIVE ROUTE TO EMPANGENI. TURN LEFT WEIGHTMON, STRAIGHT ALONG BIYELA STREET, TURN RIGHT BRYNE STREET, DROP OFF PASSENGERS, BACK TO THE RANK.				
12.3	2207XJ2207XJ00051587 - OLD ESHOWE TO EMPANGENIE (EKUPHUMULENI) FROM OLD ESHOWE,PICK AND DROPS EMHLALINI, ENKWALINI, KWAQHAMUKA, MSUNDUZI, NCEKWANE, NTSHIDI, QEDUSIZI, DLAMU, MATSHAMNYAMA DROP PASSENGERS TO BOXER RANK RETURN DOING THE SAME.				

		transport Department: Transport Province of KwaZulu-Natal		GAZETTE LGKZNG16-2024-JUL REGION: ALL	
1)	Application Nun	nber: APP0176635	2)	Gazette Number: LGKZNG16-2024-JUL	
3)	Applicant: MM N ID NO. 64092953 Association: OL		4)	Applicant Address: P.O. BOX 8661 EMPANGENI RAIL	
5)	Existing Licence ID NO. NOT APF	e Holder: NOT APPLICABLE LICABLE	6)	3910 Existing Licence Holder Address: NOT APPLICABLE	
7)	Type of applicat	ion: NEW OPERATING LICENCE	8)	Operating Licence Number: NOTAVAILABLE	
9) 11)	Vehicle Type: M Region: KING C		10)	1 X 15 (SEATED) + 0 (STANDING)	
12.1	22071T2207XJ10	051588 - OLD ESHOWE (MEVAMHLOPHE) TO EMPAN	IGENI		
		HETHWINI, ENQATHAYI,KWAMSWELI, KHELI,QHUBAY PICK AND DROPS TO BOXER RANK EMPANGENI.	NDABA, MANKWA	ANYANENI, DIPHINI, SUNDWINI, MEVAMHLOPHE DIRECT AND	
12.2	22071T2207XJ10051590 - OLD ESHOWE (NQOLENI) TO EMPANGENI BHOFANISI, DLANGUBO, FASIMBA, KWAMTHEMBU, MNQADAYI, NOMNYAKA, OYEMENI, NGODINI, MAKHEHLE, NTSHELUNTSHELU, MNGAMPONDO TO BOXER RANK, EMPANGENI DIRECT AND RETURN AND DROP DOING THE SAME. ALTERNATIVE ROUTE TO EMPANGENI. TURN LEFT WEIGHTMON, STRAIGHT ALONG BIYELA STREET, TURN RIGHT BRYNE STREET, DROP OFF PASSENGERS, BACK TO THE RANK.				
12.3	2207XJ2207XJ00051587 - OLD ESHOWE TO EMPANGENIE (EKUPHUMULENI) FROM OLD ESHOWE,PICK AND DROPS EMHLALINI, ENKWALINI, KWAQHAMUKA, MSUNDUZI, NCEKWANE, NTSHIDI, QEDUSIZI, DLAMU, MATSHAMNYAMA DROP PASSENGERS TO BOXER RANK RETURN DOING THE SAME.				

		transport Department: Transport Province of KwaZulu-Natal		GAZETTE LGKZNG16-2024-JUL REGION: ALL		
1)	Application Nun	iber: APP0176633	2)	Gazette Number: LGKZNG16-2024-JUL		
3)	Applicant: NG N ID NO. 95042656 Association: OL		4)	Applicant Address: P O BOX 8661 EMPANGENI 3910		
5)	Existing Licence ID NO. NOT APP	e Holder: NOT APPLICABLE LICABLE	6)	Existing Licence Holder Address: NOT APPLICABLE		
7)	Type of applicat	ion: NEW OPERATING LICENCE	8)	Operating Licence Number: NOTAVAILABLE		
9)	Vehicle Type: M	INIBUS	10)	1 X 15 (SEATED) + 0 (STANDING)		
11)	Region: KING C	ETSHWAYO				
12.1	22071T2207XJ10	051588 - OLD ESHOWE (MEVAMHLOPHE) TO EMPANGE	NI			
		IETHWINI, ENQATHAYI,KWAMSWELI, KHELI,QHUBANDA PICK AND DROPS TO BOXER RANK EMPANGENI.	BA, MANKWA	ANYANENI, DIPHINI, SUNDWINI, MEVAMHLOPHE DIRECT AND		
12.2	22071T2207XJ10	051590 - OLD ESHOWE (NQOLENI) TO EMPANGENI				
	BHOFANISI, DLANGUBO, FASIMBA, KWAMTHEMBU, MNQADAYI, NOMNYAKA, OYEMENI, NGODINI, MAKHEHLE, NTSHELUNTSHELU, MNGAMPONDO TO BOXER RANK, EMPANGENI DIRECT AND RETURN AND DROP DOING THE SAME.					
	ALTERNATIVE R	OUTE TO EMPANGENI.				
	TURN LEFT WEI	GHTMON, STRAIGHT ALONG BIYELA STREET, TURN RIC	GHT BRYNE S	TREET, DROP OFF PASSENGERS, BACK TO THE RANK.		
12.3	FROM OLD ESH	051587 - OLD ESHOWE TO EMPANGENIE (EKUPHUMUL) DWE,PICK AND DROPS EMHLALINI, ENKWALINI, KWAQ A DROP PASSENGERS TO BOXER RANK RETURN DOIN	HAMUKA, MS			

		transport Department: Transport Province of KwaZulu-Natal		GAZETTE LGKZNG16-2024-JUL REGION: ALL		
1)	Application Nur	nber: APP0176632	2)	Gazette Number: LGKZNG16-2024-JUL		
3)	Applicant: NG N ID NO. 95042650 Association: OL		4)	Applicant Address: P O BOX 8661 EMPANGENI 3910		
5)	Existing Licenc ID NO. NOT APP	e Holder: NOT APPLICABLE PLICABLE	6)	Existing Licence Holder Address: NOT APPLICABLE		
7)	Type of application	tion: NEW OPERATING LICENCE	8)	Operating Licence Number: NOTAVAILABLE		
9)	Vehicle Type: N	IINIBUS	10)	1 X 15 (SEATED) + 0 (STANDING)		
11)	Region: KING C	ETSHWAYO				
12.1	22071T2207XJ10	0051588 - OLD ESHOWE (MEVAMHLOPHE) TO EMPAN	IGENI			
		HETHWINI, ENQATHAYI,KWAMSWELI, KHELI,QHUBAN PICK AND DROPS TO BOXER RANK EMPANGENI.	NDABA, MANKW	ANYANENI, DIPHINI, SUNDWINI, MEVAMHLOPHE DIRECT AND		
12.2	22071T2207XJ10	0051590 - OLD ESHOWE (NQOLENI) TO EMPANGENI				
	BHOFANISI, DLANGUBO, FASIMBA, KWAMTHEMBU, MNQADAYI, NOMNYAKA, OYEMENI, NGODINI, MAKHEHLE, NTSHELUNTSHELU, MNGAMPONDO T BOXER RANK, EMPANGENI DIRECT AND RETURN AND DROP DOING THE SAME.					
	ALTERNATIVE F	OUTE TO EMPANGENI.				
	TURN LEFT WEI	GHTMON, STRAIGHT ALONG BIYELA STREET, TURN	RIGHT BRYNE S	STREET, DROP OFF PASSENGERS, BACK TO THE RANK.		
12.3	FROM OLD ESH	2207XJ2207XJ00051587 - OLD ESHOWE TO EMPANGENIE (EKUPHUMULENI) FROM OLD ESHOWE, PICK AND DROPS EMHLALINI, ENKWALINI, KWAQHAMUKA, MSUNDUZI, NCEKWANE, NTSHIDI, QEDUSIZI, DLAMU, MATSHAMNYAMA DROP PASSENGERS TO BOXER RANK RETURN DOING THE SAME.				

		transport Department: Transport Province of KwaZulu-Natal		GAZETTE LGKZNG16-2024-JUL REGION: ALL	
1)	Application Nur	nber: APP0177106	2)	Gazette Number: LGKZNG16-2024-JUL	
3)	Applicant: TNP ID NO. 79080109 Association: VU		4)	Applicant Address: PO BOX 90 MUDEN 3251	
5)	Existing Licence ID NO. 76041455	e Holder: MP NSELE 545085	6)	Existing Licence Holder Address: P O BOX 3 MUDEN 3257	
7)	Type of applicat	ion: DECEASED TRANSFER	8)	Operating Licence Number: LGKZN0703001467	
9)	Vehicle Type: M	INIBUS	10)	1 X 14 (SEATED) + 0 (STANDING)	
11)	Region: KING CETSHWAYO				
12.1	2207EP2207KA10146645 - FROM VULINDLELA TO KRANSKOP FROM VULINDLELA TAXI RANK (LINDELA) TURN LEFT TO P706. TURN LEFT TO (T-JUNCTION) P16/2 PASS JAMESON?S DRIFT TAXI RANK STRAIGHT TO KRANSKOP TAXI RANK DROP OFF AND LOAD PASSENGERS.RETURN USES THE SAME ROUTES AS PER FORWARD JOURNEY.ALTERNATIVE ROUTESFROM VULINDLELA TAXI RANK (LINDELA) TURN RIGHT TO P15 PASS NDONDONDWANE (MIDDLE DRIFT) STRAIGHT TO KRANSKOP TAXI RANK DROP OFF AND LOAD PASSENGERS.RETURN USES THE SAME ROUTE AS PER FORWARD JOURNEY.				

		transport Department: Transport Province of KwaZulu-Natal		GAZETTE LGKZNG16-2024-JUL REGION: ALL		
1)	Application Nun	nber: APP0177870	2)	Gazette Number: LGKZNG16-2024-JUL		
3)	Applicant: MPP ID NO. 97060551 Association: NH		4)	Applicant Address: PO BOX 40848 RICHARDS BAY 3900		
5)	Existing Licence ID NO. 55122558	e Holder: NA CELE 323089	6)	Existing Licence Holder Address: PO BOX 40848 RICHARDS BAY 3900		
7)	Type of applicat	ion: NORMAL TRANSFER	8)	Operating Licence Number: LGKZN0702000053		
9)	Vehicle Type: M	INIBUS	10)	1 X 15 (SEATED) + 0 (STANDING)		
11)	Region: KING C	ETSHWAYO				
12.1						
12.2	2209Q92207UV1	FROM SOKHULU TAXI RANK INTO ZM 350, TURN RIGHT TO N2 - R102 TO MTUBATUBA TAXI RANK DIRECT AND RETURN. 2209Q92207UV10052129 - NHLABANE TO KWAMBONAMBI FROM SOKHULU TAXI RANK INTO ZM 350, CONTINUE WITH ZM 350 AND CROSS N2 R102 TO KWA-MBONAMBI TAXI RANK, DIRECT AND RETURN.				
12.3	2209092207W300052130 - NHLABANE TO RICHARDS BAY FROM SOKHULU TAXI RANK INTO ZM350, TURN LEFT TO P515, CONTINUE WITH P515, JOIN WITH D1559, TURN RIGHT INTO RBM ROAD, CONTINUE WITH P515, VIA MEERENSEE, DROP PASSENGERS ONLY, ANGLERS ROD, RIGHT TO JOHN ROSS PARKWAY R34 TO CBD TAXI RANK, RICHARDSBAY, DIRECT AND RETURN.					
12.4	FROM SOKHULL	0052131 - NHLABANE TO EMPANGENI J TAXI RANK INTO ZM350, LEFT TO P515, RIGHT T I R34 TO EMPANGENI, A-RANK, DIRECT AND RETI		IEERENSEE, DROP PASSENGERS ONLY, ANGLERS ROD,		

-

		transport Department: Transport Province of KwaZulu-Natal		GAZETTE LGKZNG16-2024-JUL REGION: ALL	
1)	Application Nur	nber: APP0174859	2)	Gazette Number: LGKZNG16-2024-JUL	
3)	Applicant: MB M ID NO. 77060309 Association: NK		4)	Applicant Address: PO BOX 120 NKANDLA 3855	
5)	Existing Licence ID NO. 48052053	e Holder: FF MBELE 340084	6)	Existing Licence Holder Address: PO BOX 144 NKANDLA KWA ZULU NATAL KWA-ZULU NATAL 3855	
7)	Type of applicat	tion: RENEWAL AND DECEASED TRANSFER	8)	Operating Licence Number: LKNKZN0119946	
9)	Vehicle Type: M	IINIBUS	10)	1 X 13 (SEATED) + 0 (STANDING)	
11)	Region: KING C	ETSHWAYO			
12.1		0053506 - NKANDLA TO MELMOTH ED TAXI RANK AT NAKANDLA INTO P50/3, INTO R34, INT	O P50/2 ANE	PROCEED TO MELMOTH TAXI RANK RETURN.	
12.2		0053507 - NKANDLA TO ULUNDI ED TAXI RANK AT NKANDLA INTO P50/3 R34, INTO R34, IN	NTO R66 (P5	2/1) AND PROCEEDTO ULUNDI TAXI RANK AND RETURN.	
12.3	FROM APPROVE	2207EP22071T10053508 - NKANDLA TO ESHOWE FROM APPROVED TAXI RANK AT NAKANDLA INTO P50/3 INTO R66 AND PROCEEDTO ESHOWETAXI RANK AND RETURN. ALTERNATIVE ROUTE: FROM APROVED TAXI RANK AT NKANDLA INTO P50/3 INTO R34, INTO P50/2, INTO P50/1, TURN LEFT AND PROCEED TO ESHOWE TAXI RANK AND RETURN.			
12.4		0053509 - NKANDLA TO EMPANGENI ED TAXI RANK AT NKANDLA, INTO P50/3 R66, AND PROCI	EED TO EMP	ANGENI TAXI RANK AND RETURN.	
12.5		0053510 - NKANDLA TO DUNDEE ED TAXI RANK AT NKANDLA INTO P50/3, LEFT INTO R68,	LEFT INTO F	134, PROCEED TO DUNDEE TAXI RANK AND RETURN.	
12.6		0053511 - NKANDLA TO NQUTHU ED TAXI RANK AT NKANDLA INTO P50/3, TURN LEFT INTC	D R34, RIGH	INTO R68, PROCEED TO NQUTHU TAXI RANK AND RETURN.	
12.7	2207EP2207J510 FROM APPROVE AND RETURN.	0053512 - NKANDLA TO VRYHEID ED TAXI RANK AT NKANDLA INTO P50/3, TURN LEFT INTC	D R34, PASS	NQUTHU, TURN RIGHT AND PROCEED TO VRYHEID TAXI RANK	
12.8	2207EP2207EP0	0053515 - NKANDLA TO KWA – DLOMO			
	FROM APPROVE AND RETURN.	ED TAXI RANK AT NKANDLA, INTO P50/3, TURN LEFT TO	P707, RIGHT	INTO P708 AND PROCEED TO ENDUNGA STORE/CLINIC AXI RANK	
12.9	2207EP1205GJ10053516 - NKANDLA TO JOHANNESBURG: FROM APPROVED TAXI RANK AT NKANDLA, INTO P50/3, INTO R34, PASS NQUTHU, UTRECHT, INTO N22, PASS VOLKRUST, STANDERTON, BULTO, TURN RIGHT INTO N3 AND PROCEED TO JOHANNESBURG, INTO TURN LEFT TO M2 MAIN ROAD AND TURN LEFT TO HARROW ROAD AND THEN TURN LEFT ANDERSON ROAD THEN TURN RIGHT INTO TROY STREET. PROCEED STRAIGHT TO PARK CITY TAXI RANK DIRECT AND RETURN ALONG WITH M2 ROAD TURN TO RISSIK STREET THEN STRAIGHT AND TURN RIGHT TO DEVILIERS STREET STRAIGHT TO PARK CITY TAXI RANK DIRECT AND RETURN.				
12.10					
12.11		ED TAXI RANK AT NKANDLA INTO P50/3, AND PROCEED 0053522 - NKANDLA TO VUMANHLAMVU	IU FURT LO	UIS TAXI HANK AND HETUHN.	
12.11		0053522 - NKANDLA TO VUMANHLAMVU ED TAXI RANK AT NKANDLA P50/3, TURN RIGHT AND PRO	OCEED TO V	UMANHLAMVU TAXI BANK AND RETURN	
12.12		0053523 - NKANDLA TO KWA-JELE			
	FROM APPROVE	ED TAXI RANK AT NKANDLA INTO P50/3, LEFT INTO P90 A	AND PROCE	ED TO KWA-JELE TAXI RANK TAXI RANK AND RETURN.	
12.13	2207EP2206LS1 PROCEED TO A	0053524 - NKANDLA TO DURBAN: AS PER ROUTE TO ESH PPROVED TAXI RANK IN DURBAN AND RETURN.	HOWE ABOV	E AND PROCEED INTO P226, INTO R34, INTO R66, INTO N2 AND STANGER, TONGAAT AND PROCEED TO DURBAN TAXI RANK AND	

		transport Department: Transport Province of KwaZulu-Natal		GAZETTE LGKZNG16-2024-JUL REGION: ALL	
1)	Application Nur	nber: APP0178283	2)	Gazette Number: LGKZNG16-2024-JUL	
3)	Applicant: MF C ID NO. 9402205 [.] Association: NF		4)	Applicant Address: PO BOX 40848 RICHARDS BAY 3900	
5)	Existing Licence ID NO. 55122558	e Holder: NA CELE 323089	6)	Existing Licence Holder Address: PO BOX 40848 RICHARDS BAY 3900	
7)	Type of applicat	ion: NORMAL TRANSFER	8)	Operating Licence Number: LGKZN0703001293	
9)	Vehicle Type: M	INIBUS	10)	1 X 15 (SEATED) + 0 (STANDING)	
11)	Region: KING C	ETSHWAYO			
12.1		0052128 - NHLABANE TO MTUBATUBA J TAXI RANK INTO ZM 350, TURN RIGHT TO N2 - R:	102 TO MTUBATUB	A TAXI RANK DIRECT AND RETURN.	
12.2	2209Q92207UV10052129 - NHLABANE TO KWAMBONAMBI FROM SOKHULU TAXI RANK INTO ZM 350, CONTINUE WITH ZM 350 AND CROSS N2 R102 TO KWA-MBONAMBI TAXI RANK, DIRECT AND RETURN.				
12.3	2209Q92207W300052130 - NHLABANE TO RICHARDS BAY FROM SOKHULU TAXI RANK INTO ZM350, TURN LEFT TO P515, CONTINUE WITH P515, JOIN WITH D1559, TURN RIGHT INTO RBM ROAD, CONTINUE WITH P515, VIA MEERENSEE, DROP PASSENGERS ONLY, ANGLERS ROD, RIGHT TO JOHN ROSS PARKWAY R34 TO CBD TAXI RANK, RICHARDSBAY, DIRECT AND RETURN.				
12.4	FROM SOKHULU	0052131 - NHLABANE TO EMPANGENI J TAXI RANK INTO ZM350, LEFT TO P515, RIGHT TO I R34 TO EMPANGENI, A-RANK, DIRECT AND RETU		MEERENSEE, DROP PASSENGERS ONLY, ANGLERS ROD,	

	transport Department: Transport Province of KwaZulu-Natal		GAZETTE LGKZNG16-2024-JUL REGION: ALL	
1)	Application Number: APP0177921	2)	Gazette Number: LGKZNG16-2024-JUL	
3)	Applicant: NS MNGWE ID NO. 6202121227082 Association: UMZIMKULU UNCEDO SERVICE TAXI ASSOCIATION	4)	Applicant Address: P O BOX 195 UNDERBERG 3257	
5)	Existing Licence Holder: FNB MTOLO ID NO. 6204105302089	6)	Existing Licence Holder Address: P O BOX 195 UNDERBERG 3297	
7)	Type of application: RENEWAL AND DECEASED TRANSFER	8)	Operating Licence Number: LGKZN0503000855	
9)	Vehicle Type: MINIBUS	10)	1 X 15 (SEATED) + 0 (STANDING)	
11)	Region: HARRY GWALA			
12.1	.1 320AIL3100LL00047052 - UMZIMKULU(RIVERSIDE) TO DESTINATION: UMZIMKULU TAXI RANK FROM UMZIMKULU RIVERSIDE TAXI RANK JOIN T8 ROAD PROCEED AND PASS MALENE SAW MILL PROCEED AND CROSS NGWANGWANE BRIDGE PROCEED AND PASS SANYONGWANA HIGH SCHOOL PROCEED AND CROSS UMZIMKULU BRIDGE PROCEED PASS MONDI, CREIGHTON PROCEED TURN RIGHT JOIN T52 PROCEED AND PASS MAHEHLE LOCATION PROCEED AND PASS NCOMANI HIGH SCHOOL PROCEED AND TURN RIGHT TO JOIN R56 AND TURN RIGHT TO UMZIMKULU TAXI RANK AND RETURN ON THE SAME ROUTE.			
12.2	320AIL3100O500047053 - UMZIMKULU (RIVERSIDE) TO DESTINATION:IXOPC MALENGE SAW MILL PROCEED AND CROSS NGWANGWANE BRIDGE PROC UMZIMKULU BRIDGE PROCEED AND PASS MONDI PROCEED AND PASS CF AND PASS TREATED TIMBER PROCEED AND PASS ESKOM PROCEED CLO' LEFT TO IXOPO TAXI RANK AND RETURN ON THE SAME ROUTE.NB:THERE	CEED ANI REIGHTO VER SA F	D PASS SONYONGWANA HIGH SCHOOL PROCEED AND CROSS N PROCEED AND PASS MEALIES FACTORY JOIN R612 PROCEED ROCEED AND TURN RIGHT JOIN MARGARET ROAD AND TURN	
12.3	320AIL2100LP10047057 - UMZIMKULU (RIVERSIDE) TO UNDERBERG FROM RIVERSIDE TAXI RANK JOIN T8 PASS UNCEDO STORE, KINGSCORE I BUSHMANSNE BRANCH PASS BIRCH FARM PROCEED AND PASS ROAD BR RACE COURSE PROCEED PASS UNDERBERG SPAR, PROCEED PASS HIME THE SAME ROUTE.	ANCH CI	ROSS UMZIMKULU RIVER BRIDGE PROCEED AND UNDERBERG	
12.4	320AIL22068T10047058 - FROM:UMZIMKULU RIVERSIDE TO DESTINATION:P ROAD PROCEED AND PASS CREIGHTON PROCEED AND JOIN R612 PROCE ALEXANDER ROAD PROCEED AND TURN LEFT JOIN CHIEF ALBERT LUTHU BOSCHOFF STREET TURN LEFT TO PIETERMARIZBURG TAXI RANK AND RI	ED AND	JOIN R56 PROCEED AND PASS RICHMOND PROCEED AND JOIN	
12.5	320AIL2206LS10047060 - FROM UMZIMKULU RIVERSIDE TO DESTINATION: DURBAN FROM UMZIMKULU RIVERSIDE TAXI RANK JOIN T8 PROCEED PASS CREIGHTON AND JOIN R612 TURN RIGHT PROCEED PASS R612 TURN RIGHT PROCEED PASS IXOPO TURN LEFT JOIN R56 PROCEED PASS RICHMOND PROCEED AND TURN TO UMLAZI ROAD PROCEED AND JOIN N3 AND PASS COMPERDOWN PROCEED AND TURN LEFT TO RICHMOND ROAD DROP- OFF AND PROCEED TURN RIGHT TO CROMPTON ROAD, TURN LEFT TO M13 PROCEED TO JOIN N3 PROCEED TURN RIGHT TO BEREA ROAD AND TURN LEFT JOIN WEST STREET TURN LEFT TO DURBAN THEATRE LANE AND RETURN ON THE SAME ROUTE. NB.THERE ARE DROP - OFFS ALONG THE WAY.			
12.6	320AIL12059J10047061 - RIVERSIDE TO JOHANNESBURG. FROM UMZIMKHULU RIVERSIDE TAXI RANK PASS CREIGHTON JOIN R612 T PROCEED TURN LEFT JOIN N3 PASS MOOI RIVER PASS TUGELA TOLL PLA VILLIERS PLAZA PROCEED AND PASS GROOTVLEI PROCEED AND PASS DI THERE ARE DROP-OFFS PROCEED AND JOIN N3 PROCEED AND TURN LEF JOIN HARROW ROAD THROUGH COMMISSIONER STREET PROCEED AND STREET, TRUMP STREET TURN RIGHT TO (WEST GATE) SELBY, MARTIN S' PILISO STREET TURN LEFT JOIN WANDERERS STREET PROCEED AND DE VILLIERS STREET TURN LEFT JOIN WANDERERS STREET PROCEED AND	ZA PROC E HOEK 1 T JOIN M TURN RIC TREET. T TREET. T	EED PASS VAN RENEEN, MONTROSE HARRISMITH, WARDEN, 'OLL PLAZA HEIDELBERG TURN LEFT TO VOLSOORUS TAXI RANK. 12 TURN LEFT TO CITY DEEP. THERE ARE DROP-OFFS PROCEED 14T JOIN RISSIK STREET PROCEED TURN RIGHT JOIN DE VILLIERS HERE ARE DROP-OFFS PROCEED AND TURN LEFT JOIN MTEMI EED TURN LEFT JOIN RISSIK STREET PROCEED TURN NIGHT JOIN	

		transport Department: Transport Province of KwaZulu-Natal		GAZETTE LGKZNG16-2024-JUL REGION: ALL
1)	Application Nun	nber: APP0141377	2)	Gazette Number: LGKZNG16-2024-JUL
3)	Applicant: MT K ID NO. 83011256 Association: OS		4)	Applicant Address: P.O BOX 50487 OSIZWENI 2952
5)	Existing Licence ID NO. NOT APP	B Holder: NOT APPLICABLE LICABLE	6)	Existing Licence Holder Address: NOT APPLICABLE
7)	Type of applicat	ion: ADD AUTHORISATIONS/ROUTES	8)	Operating Licence Number: LGKZN0103000342
7) 9)	Vehicle Type: M		10)	1 X 15 (SEATED) + 0 (STANDING)
11)	Region: AMAJU		10)	
12.1	2100F62100F500	047392 - OSIZWENI POST OFFICE TO NEWCASTLE (TER	MINUS STRE	EET TAXI RANK)
	LEFT INTO MR48			URN RIGHT INTO OB 2 STREET, TURN LEFT OSIZ 1 STREET, TURN ITO KIRKLAND STREET, TURN RIGHT INTO VOORTREKKER STREET
12.2	2202BS2100F600	0047418 - OSIZWENI TOP RANK P209 TO KWA-MDAKANE	TAXI RANK	
	FROM OSIZWENI TOP RANK P209 ROAD TO KWA-MDAKANE TAXI RANK AND RETURN.			N.
12.3	2100F62100F500047414 - DICKS FARM (MR483) TO NEWCASTLE (TERMINUS STREET TAXI RANK)			
	FROM DICKS FARM IN OSIZWENI ALONG MR483, TURN RIGHT INTO ALBERT WESSELS STREET, TURN RIGHT INTO HARDWICK STREET, TURN LEFT INTO HARDING STREET, RIGHT INTO ALLEN STREET, LEFT INTO KIRKLAND STREET, RIGHT INTO VOORTREKKER STREET, RIGHT INTO TERMINUS STREET TAXI RANK NEWCASTLE AND RETURN			
12.4	2202BQ2207BP1	0189241 - NEWCASTLE TO DUNDEE		
	FROM NEWCAS	TLE TAXI RANK, LEFT KIRKLAND, RIGHT ALLEN STREET	RIGHT N11	LEFT R621 LEFT R68 TO DUNDEE TAXI RANK AND RETURN
12.5	FROM NEWCAS	1047400 - NEWCASTLE TO PIETERMARITZBURG TLE TAXI RANK, LEFT KIRKLAND, RIGHT ALLEN STREET JURG TAXI RANK AND RETURN.	, RIGHT N11,	LEFT INTO N3 RIGHT INTO CHURCH STREET TO
12.6		047398 - NEWCASTLE TO VRYHEID		
	FROM NEWCAS	TLE TAXI RANK, LEFT INTO KIRKLAND RIGHT ALLEN STF	REET LEFT N	IR483 RIGHT R34 LEFT R33 LEFT TO R33 VRYHEID TAXI RANK AND
12.7	2100F52100M110	0047397 - NEWCASTLE TO DUMBE		
	PAULPIETERSB	TLE TAXI RANK, LEFT KIRKLAND RIGHT ALLEN LEFT N11 JRG AND RETURN.	LEFT MR48	3 RIGHT R34 LEFT R33 RIGHT DUMBE TAXI RANK IN
12.8	FROM MAKHAN' OB53 STREET, F PROCEED STRA RIGHT AND TUR	ROCEED TOWARDS XOLANI HIGH SCHOOL AND QHUBI IGHT, TURN LEFT TO OB STREET THEN TURN RIGHT TO	MFUNDO PF P483, PRO	TURN RIGHT TO OSIZWENI 3 STREET PROCEED STRAIGHT, JOIN NMARY ON THE LEFT, TURN LEFT TO OB1/ MADIBA STREET, CEED TOWARDS GLOBAL FUELING STATION, AT THE ROBOT TURN WENI THE SAME ROUTE, ON THE ROUTE THERE IS PICKING UP
12.9		0189245 - NEWCASTLE TO NQUTHU		O ALLEN STREET THEN TURNS LEET INTO N11 THEN TURNS
		483 THEN TURNS RIGHT INTO R34 ONTO NKANDE ROAD		
12.10		0189246 - NEWCASTLE TO EMPANGENI TI E TAXI RANK, TURN I EET INTO KIRKI AND STREET TH		GHT INTO ALLEN STREET THEN TURN LEFT INTO N11 THEN TURN
		483 THEN TURN RIGHT INTO R34 THEN TO THE TAXI RA		
12.11	2202BQ22076I10	189247 - NEWCASTLE TO NONGOMA		
		483 THEN TURNS RIGHT INTO R34 THEN TURNS LEFT IN		O ALLEN STREET THEN TURNS LEFT INTO N11 THEN TURNS EN ONTO R69 THEN TURNS RIGHT INTO R618 TO NONGOMA TAXI
12.12	2202BS2100F500	0047420 - OSIZWENI TOP RANK P209 TO NEWCASTLE (T	ERMINUS ST	REET TAXI RANK)
	STREET, RIGHT	INTO VOORTREKKER STREET, RIGHT TO TERMINUS ST	REET TAXI I	
12.13	2202BS2100F500	0047413 - OSIZWENI POST OFFICE TO NEWCASTLE (TEF	MINUS STR	EET TAXI RANK)
	STREET, TURN I		T INTO N11,	ET, TURN RIGHT INTO OB2 STREET, TURN LEFT INTO OSIZ1 TURN RIGHT INTO ALLEN STREET, LEFT INTO KIRKLAND STREET, E AND RETURN.

		transport Department: Transport Province of KwaZulu-Natal		GAZETTE LGKZNG16-2024-JUL REGION: ALL
	Amplication Num	hor: ADD0141074	•	Constite Number LOKZNO16 0004 UU
1) 3)	Applicant: JZ JC ID NO. 56072457		2) 4)	Gazette Number: LGKZNG16-2024-JUL Applicant Address: PO BOX 51032 OSIZWENI
5)	Existing Licence ID NO. NOT APF	e Holder: NOT APPLICABLE PLICABLE	6)	2952 Existing Licence Holder Address: NOT APPLICABLE
7)	Type of applicat	ion: ADD AUTHORISATIONS/ROUTES	8)	Operating Licence Number: LGKZN0103000583
9)	Vehicle Type: M	INIBUS	- <i>)</i> 10)	1 X 15 (SEATED) + 0 (STANDING)
11)	Region: AMAJU	BA	,	
, 12.1	2202BS2100F500	0047413 - OSIZWENI POST OFFICE TO NEWCASTLE (TE	RMINUS STR	EET TAXI RANK)
	STREET, TURN I		FT INTO N11,	ET, TURN RIGHT INTO OB2 STREET, TURN LEFT INTO OSIZ1 TURN RIGHT INTO ALLEN STREET, LEFT INTO KIRKLAND STREET, E AND RETURN.
12.2	2202BS2100F600	0047418 - OSIZWENI TOP RANK P209 TO KWA-MDAKAN	IE TAXI RANK	
<u> </u>		I TOP RANK P209 ROAD TO KWA-MDAKANE TAXI RANI		
12.3	2.3 2100F62100F500047414 - DICKS FARM (MR483) TO NEWCASTLE (TERMINUS STREET TAXI RANK) FROM DICKS FARM IN OSIZWENI ALONG MR483, TURN RIGHT INTO ALBERT WESSELS STREET, TURN RIGHT INTO HARDWICK STREET, TURN LEFT INTO HARDING STREET, RIGHT INTO ALLEN STREET, LEFT INTO KIRKLAND STREET, RIGHT INTO VOORTREKKER STREET, RIGHT INTO TERMINUS STREET TAXI RANK NEWCASTLE AND RETURN			
12.4	2100F57100LX10	047419 - OSIZWENI TO MADADENI		
	FROM OSIZWEN	I TOWNSHIP ALL UNITS TO MADADENI TOWNSHIP ALL	SECTIONS A	ND RETURN.
12.5	2202BS2100F600	0047408 - OSIZWENI TAXI RANK TO UTRECHT TAXI RAI	NK	
	FROM OSIZWEN	I TAXI RANK, RIGHT INTO MR483, LEFT R34, RIGHT TO	UTRECHT TA	XI RANK AND RETURN.
12.6	FROM NEWCAS	047400 - NEWCASTLE TO PIETERMARITZBURG TLE TAXI RANK, LEFT KIRKLAND, RIGHT ALLEN STREE JURG TAXI RANK AND RETURN.	T, RIGHT N11,	LEFT INTO N3 RIGHT INTO CHURCH STREET TO
12.7		047398 - NEWCASTLE TO VRYHEID		
	FROM NEWCAS	TLE TAXI RANK, LEFT INTO KIRKLAND RIGHT ALLEN S	TREET LEFT M	IR483 RIGHT R34 LEFT R33 LEFT TO R33 VRYHEID TAXI RANK AND
12.8	2100F52100M110	0047397 - NEWCASTLE TO DUMBE		
	PAULPIETERSB	TLE TAXI RANK, LEFT KIRKLAND RIGHT ALLEN LEFT N JRG AND RETURN.	11 LEFT MR48	3 RIGHT R34 LEFT R33 RIGHT DUMBE TAXI RANK IN
12.9	FROM MAKHAN' OB53 STREET, F PROCEED STRA RIGHT AND TUR	ROCEED TOWARDS XOLANI HIGH SCHOOL AND QHU IGHT, TURN LEFT TO OB STREET THEN TURN RIGHT	BIMFUNDO PF TO P483, PRO	TURN RIGHT TO OSIZWENI 3 STREET PROCEED STRAIGHT, JOIN IMARY ON THE LEFT, TURN LEFT TO OB1/ MADIBA STREET, ZEED TOWARDS GLOBAL FUELING STATION, AT THE ROBOT TURN WENI THE SAME ROUTE, ON THE ROUTE THERE IS PICKING UP
12.10	2202BQ2207BP1	0189241 - NEWCASTLE TO DUNDEE		
		, ,	T, RIGHT N11,	LEFT R621 LEFT R68 TO DUNDEE TAXI RANK AND RETURN
12.11		0189245 - NEWCASTLE TO NQUTHU		O ALLEN STREET THEN TURNS LEFT INTO N11 THEN TURNS
	RIGHT INTO MR	483 THEN TURNS RIGHT INTO R34 ONTO NKANDE ROA		
12.12	2202BQ2207XJ1	0189246 - NEWCASTLE TO EMPANGENI		
	RIGHT INTO MR	483 THEN TURN RIGHT INTO R34 THEN TO THE TAXI R		GHT INTO ALLEN STREET THEN TURN LEFT INTO N11 THEN TURN NGENI AND RETURN.
12.13	2202BQ22076I10	189247 - NEWCASTLE TO NONGOMA		
	FROM NEWCAS RIGHT INTO MR RANK AND RET	483 THEN TURNS RIGHT INTO R34 THEN TURNS LEFT	ins right int Into R33 the	O ALLEN STREET THEN TURNS LEFT INTO N11 THEN TURNS EN ONTO R69 THEN TURNS RIGHT INTO R618 TO NONGOMA TAXI
12.14	2100F62100F500	047392 - OSIZWENI POST OFFICE TO NEWCASTLE (TE	RMINUS STRE	ET TAXI RANK)
	LEFT INTO MR48			URN RIGHT INTO OB 2 STREET, TURN LEFT OSIZ 1 STREET, TURN ITO KIRKLAND STREET, TURN RIGHT INTO VOORTREKKER STREET
12.15	2202BS2100F500	0047416 - OSIZWENI TAXI RANK OB1 TO NEWCASTLE (TERMINUS ST	REET TAXI RANK)
	HARDING STREE			BERT WESSELS STREET, RIGHT INTO HARDWICK, LEFT INTO IT INTO VOORTREKKER STREET, RIGHT INTO TERMINUS STREET



LGKZNG16-2024-JUL

REGION: ALL

2202BS2100F500047420 - OSIZWENI TOP RANK P209 TO NEWCASTLE (TERMINUS STREET TAXI RANK)

FROM OSIZWENI TOP RANK P209, ONTO P296 STREET, TURN LEFT INTO MR483, LEFT INTO N11 ROAD, RIGHT INTO ALLEN STREET, INTO KIRKLAND STREET, RIGHT INTO VOORTREKKER STREET, RIGHT TO TERMINUS STREET TAXI RANK NEWCASTLE AND RETURN.

		transport Department: Transport Province of KwaZulu-Natal		GAZETTE LGKZNG16-2024-JUL REGION: ALL
1)	Application Nun	nber: APP0142039	2)	Gazette Number: LGKZNG16-2024-JUL
3)	Applicant: BJ M. ID NO. 51021254 Association: OS		4)	Applicant Address: PO BOX 5795 NEWCASTLE
				2940
5)	Existing Licence ID NO. NOT APP	e Holder: NOT APPLICABLE PLICABLE	6)	Existing Licence Holder Address: NOT APPLICABLE
7)	Type of applicat	ion: ADD AUTHORISATIONS/ROUTES	8)	Operating Licence Number: LGKZN0103000435
9)	Vehicle Type: M	INIBUS	10)	1 X 13 (SEATED) + 0 (STANDING)
11)	Region: AMAJUI	ВА		
12.1	KZPRERC2794825 - NEWCASTLE TAXI RANK TO LADYSMITH TAXI RANK (ROUTE NO 56) FROM NEWCASTLE TAXI RANK IN TERMINUS STREET PROCEED STRAIGHT INTO VOORTREKKER STREET TURN LEFT INTO KIRKLAND TURN RIGHT INTO ALLEN STREET TURN RIGHT INTO N11 TURN RIGHT ONTO CROWSHOW STREET TURN LEFT INTO ALEXANDRA STREET TURN RIGHT INTO FORBES STREET TURN RIGHT INTO QUEEN STREET INTO APPROVED TAXI RANK IN LADYSMITH AND RETURN.			
12.2	FROM MAKHAN OB53 STREET, F PROCEED STRA RIGHT AND TUR	PROCEED TOWARDS XOLANI HIGH SCHOOL AND QHUBI NGHT, TURN LEFT TO OB STREET THEN TURN RIGHT TO	Imfundo Pr D P483, Proc	TURN RIGHT TO OSIZWENI 3 STREET PROCEED STRAIGHT, JOIN IMARY ON THE LEFT, TURN LEFT TO OB1/ MADIBA STREET, ZEED TOWARDS GLOBAL FUELING STATION, AT THE ROBOT TURN WENI THE SAME ROUTE, ON THE ROUTE THERE IS PICKING UP

	transport Department: Transport Province of KwaZulu-Natal		GAZETTE LGKZNG16-2024-JUL REGION: ALL
1)	Application Number: APP0142520	2)	Gazette Number: LGKZNG16-2024-JUL
3)	Applicant: PE DIGKOMO ID NO. 7412040486086 Association: OSIZWENI UTRECHT B.TAXI ASSOCIATION	4)	Applicant Address: PO BOX 50601 OSIZWENI 2952
5)	Existing Licence Holder: NOT APPLICABLE ID NO. NOT APPLICABLE	6)	Existing Licence Holder Address: NOT APPLICABLE
7)	Type of application: ADD AUTHORISATIONS/ROUTES	8)	Operating Licence Number: LGKZN0103000004
9)	Vehicle Type: MINIBUS	10)	1 X 15 (SEATED) + 0 (STANDING)
11)	Region: AMAJUBA		
12.1	2100F62100F500047424 - MAKHANYA TAXI RANK OA75 TO NEWCASTLE	(TERMINUS S	STREET)
	FROM MAKHANYA TAXI RANK IN OSIZWENI ALONG OA75, TURN RIGHT INTO OSIZ3 STREET, TURN LEFT OSIZ1, TURN LEFT INTO MR483, TURN RIGHT INTO ALBERT WESSELS STREET, TURN RIGHT INTO HARDWICK STREET, LEFT INTO HARDING STREET, RIGHT INTO ALLEN STREET, LEFT INTO KIRKLAND STREET, RIGHT INTO VOORTREKKER STREET TO TERMINUS STREET TAXI RANK NEWCASTLE AND RETURN.		
12.2	2202BS2100F500047413 - OSIZWENI POST OFFICE TO NEWCASTLE (TE	RMINUS STRE	EET TAXI RANK)
	FROM OSIZWENI POST OFFICE ALONG OSIZ3 STREET, TURN LEFT INT STREET, TURN LEFT INTO OSIZ1 STREET, TURN LEFT INTO MR483, LEF RIGHT INTO VOORTREKKER STREET TO TERMINUS STREET TAXI RAN	T INTO N11,	TURN RIGHT INTO ALLEN STREET, LEFT INTO KIRKLAND STREET,
12.3	2100F62100F500047414 - DICKS FARM (MR483) TO NEWCASTLE (TERMI	NUS STREET	TAXI RANK)
	FROM DICKS FARM IN OSIZWENI ALONG MR483, TURN RIGHT INTO ALE INTO HARDING STREET, RIGHT INTO ALLEN STREET, LEFT INTO KIRKL STREET TAXI RANK NEWCASTLE AND RETURN		
12.4	K2NPR32000882OL98665 - OSIZWENI TO NEWCASTLE MALL.		
	FROM OSIZWENI TAXI RANK PICK UP PASSENGERS AT OBI STREET, LE PICK UP PASSENGERS, PASS MADADENI INTERSECTION, LEFT TO N11 NEWCASTLE MALL AND RETURN ON THE SAME ROUTE.		
12.5	KZPRERC2917570 - OSIZWENI TO THEKU MALL FROM MAKHANYA TAXI RANK TAKE LEFT TO OA75 STREET, CROSS OA63 STREET, TURN RIGHT TO OSIZWENI 3 STREET PROCEED STRAIGHT, JOIN OB53 STREET, PROCEED TOWARDS XOLANI HIGH SCHOOL AND OHUBIMFUNDO PRIMARY ON THE LEFT, TURN LEFT TO OB1/ MADIBA STREET, PROCEED STRAIGHT, TURN LEFT TO OB STREET THEN TURN RIGHT TO P483, PROCEED TOWARDS GLOBAL FUELING STATION, AT THE ROBOT TURN RIGHT AND TURN RIGHT TOWARDS THEKU MALL TAXI RANK AND RETURN TO OSIZWENI THE SAME ROUTE, ON THE ROUTE THERE IS PICKING UP AND DROPPING OF PASSENGERS.		
12.6	2100F62100F500047392 - OSIZWENI POST OFFICE TO NEWCASTLE (TEF	RMINUS STRE	ET TAXI RANK)
	FROM OSIZWENI POST OFFICE OSIZ3 STREET, TURN RIGHT INTO OSIZ LEFT INTO MR483, TURN LEFT INTO N11 ROAD, RIGHT INTO ALLEN STF TO TERMINUS STREET TAXI RANK NEWCASTLE AND RETURN	2 STREET, T REET, LEFT IN	URN RIGHT INTO OB 2 STREET, TURN LEFT OSIZ 1 STREET, TURN ITO KIRKLAND STREET, TURN RIGHT INTO VOORTREKKER STREET
12.7	2202BS2100F500047416 - OSIZWENI TAXI RANK OB1 TO NEWCASTLE (T	ERMINUS ST	REET TAXI RANK)
	FROM OSIZWENI TAXI RANK OB1 STREET, TURN LEFT INTO MR483, RIG HARDING STREET, RIGHT INTO ALLEN STREET, LEFT INTO KIRKLAND S TAXI RANK NEWCASTLE AND RETURN.		

		transport Department: Transport		GAZETTE LGKZNG16-2024-JUL
	All All	Province of KwaZulu-Natal		REGION: ALL
1)	Application Nur	nber: APP0173902	2)	Gazette Number: LGKZNG16-2024-JUL
3)	Applicant: TP M ID NO. 65121955 Association: MF		4)	Applicant Address: A855 MAGWAZA ROAD MPUMALANGA TOWNSHIP HAMMARSDALE 3700
5)	Existing Licence ID NO. NOT APP	e Holder: NOT APPLICABLE PLICABLE	6)	Existing Licence Holder Address: NOT APPLICABLE
7) 9) 11)	Type of applicat Vehicle Type: M Region: DURBA		8) 10)	Operating Licence Number: LGKZN1503002886 1 X 15 (SEATED) + 0 (STANDING)
12.1		0052034 - MPUMALANGA TAXI RANK TO CATO RIDGE A		
				FURN RIGHT 74095 STREET, TURN LEFT P385 BECOMING R103/P1-
12.2	3, TURN LEFT P	423 / EDDY HAGAN, DRIVE INTO CATO RIDGE ABBATTO 2052035 - MPUMALANGA TAXI RANK TO UMLAAS ROAD.	IR TAXI RAN	
12.2	INBOUND: FROM P385, TURN LEF	/ MPUMALANGA TAXI RANK, TURN RIGHT TO MEYIWA N	MAIN ROAD, 1	FURN LEFT 2011 STREET, TURN RIGHT 74095 STREET, TURN LEFT
	OUTBOUND: FR MEYIWA MAIN F		A / CATO RI	DGE OFF-RAMP – JOIN R103, TURN RIGHT GEORGEDALE ROAD,
12.3		RDOWN, CATO RIDGE, GEORGEDALE DESTINATION MI 2052040 - MPUMALANGA TAXI RANK TO MATATIELE.	PUMALANGA	TOWNSHIP (ALL SECTIONS INCLUDING EMALANGENI).
12.5	INBOUND: FROM	/I MPUMALANGA TAXI RANK, TURN RIGHT TO MEYIWA F BURG, AND TURN OFF TO R56 UMLAAS ROAD.		LEFT TO GEORGEDALE ROAD, JOIN R103, N3 TO KET STREET, STATION ROAD, INTO MATATIELE TAXI RANK.
	OUTBOUND: FR	OM MATATIELE TAXI RANK, STATION ROAD, MARKET R S ROAD, CAMPERDOWN, CATO RIDGE GEORGEDALE T	OAD, 56 TO L O MPUMALA	JMLAAS ROAD NGA TOWNSHIP AND EMALANGENI.
12.4		0052047 - MPUMALANGA TO WESTMEAD.		
	PASS MARIANH	ILL TOLL PLAZA, LEFT RICHMOND ROAD, LEFT WESTME	EAD ROAD, L	, TURN RIGHT 74095 STREET, TURN RIGHT P385, TURN RIGHT N3, EFT ALEXANDER ROAD, RIGHT TRAFFORD ROAD, LEFT RICHMOND AND RETURN BACK ON THE SAME ROUTE TO ALL UNITS WITHIN
12.5	22065K2206LS00	0052048 - MPUMALANGA TAXI RANK TO DURBAN.		
	PASS MARRIAN	HILL TOLL PLAZA, OR N3, LEFT M13, LEFT OLD MAIN RC ORTH, RIGHT INTO BEREA ROAD, INTO WEST STREET,	AD PINETOV	, TURN RIGHT 74095 STREET, TURN RIGHT P385, TURN RIGHT N3, /N, RIGHT STAPLETON ROAD, LEFT M13, LEFT N3, TURN LEFT INTO RUSSELL STREET AND RANK AT THE INTERSECTION OF RUSSELL
	ALTERNATIVE R	IOUTE.		
	TURN SMITH ST PINE STREET, L	REET, RIGHT TURN RUSSELL STREET AND PROCEED 1 EFT TURN INTO N3, FROM THE N3 DRIVE BACKWARDS	O RANK AS	IGHT INTO GREY STREET, BECOMING BROAD STREET, RIGHT ABOVE, RETURN TRIP – FROM RANK AT THE INTERSECTION OF E ROUTE AS THE FORWARD TRIP.
12.6	FROM (ORIGIN): TURN KELY ROA	2052043 - MPUMALANGA TO HAMMERSDALE MPUMALANGA TAXI RANK ON MEYIWA MAIN ROAD, TU AD, TURN LEFT ANDERSON ROAD ELANGENI INDUSTRI INCLUDING EMALANGENI)	IRN LEFT 201 ES AND RETI	1 STREET, TURN RIGHT 74095 STREET, TURN RIGHT P385, RIGHT JRN BACK ON THE SAME ROUTE TO ALL UNITS WITHIN
12.7		0052046 - MPUMALANGA TAXI RANK TO PINETOWN.		
	N3, LEFT M13, P		OLD MAIN R	ET, TURN RIGHT 74095 STREET, TURN RIGHT P385, TURN RIGHT OAD, RIGHT ANDERSON ROAD, LEFT TURN STANFIELD LANE, ALL UNITS WITHIN MPUMALANGA.
12.8	_	FAXI RANK TO EMALANGENI		
	SHEZI STREET, TO P385. PICK A	PICK UP PASSENGERS, RIGHT TO MEYIWA STREET, LE	FT TO SHEZ DROP, RIGH	ERS, RIGHT TO MEYIWA ROAD, PICK UP PASSENGERS, LEFT TO MAIN ROAD, PICK AND DROP PASSENGERS, RIGHT TO 74085/GHT T TO LUBEX ROAD, PICK AND DROP, RIGHT TO SIBISI ROAD, PICK AXI RANK(KWAMCOVI).
12.9	MPUMALANGA	TAXI RANK TO HILLCREST		
	RIGHT TO MEYI AND DROP PAS TO P385, PICK L RIGHT TO OLD N	WA ROAD, PICK AND DROP PASSENGERS, LEFT TO SHI SENGERS, LEFT TO SHEZI STREET, PICK AND DROP PA IP PASSENGERS, JOIN N3 (NO PICKING UP OF PASSEN	EZI STREET, SSENGERS, GERS), LEFT	ASSENGERS, RIGHT TO MEYIWA ROAD, PICK UP PASSENGERS, PICK AND DROP PASSENGERS, RIGHT TO MEYIWA STREET, PICK RIGHT TO 74085 STREET, PICK AND DROP PASSENGERS, RIGHT TO M13, OFF-RAMP AND TURN LEFT KASSIER ROAD ROAD(M46), INANDA ROAD, DROP OFF PASSENGERS, TURN RIGHT TO
12.10	FROM MPUMAL		ICK UP PASS	ERS, RIGHT TO MEYIWA ROAD, PICK UP PASSENGERS, LEFT TO ENGERS, RIGHT TO KUNENE STREET, PICK UP PASSENGERS, NGA TAXI RANK (KWAMCOYI)



LGKZNG16-2024-JUL

REGION: ALL

12.11 MPUMALANGA TAXI RANK TO MLABA VILLAGE

FROM MPUMALANGA TAXI RANK (KWAMCOYI), TO 3001 STREET, PICK UP PASSENGERS, RIGHT TO MEYIWA ROAD, PICK UP TO SHEZI STREET, PICK UP PASSENGERS, RIGHT TO 74095 STREET, PICK AND DROP PASSENGERS, CROSS P385 HEADING MLABA VILLAGE MAIN ROAD, PICK AND DROP PASSENGERS, RETURN BACK AT SINENZUZO PRIMARY SCHOOL TO MPUMALANGA TAXI RANK ON THE SAME ROUTE TO MPUMALANGA TAXI RANK (KWAMCOYI). -

		transport Department: Transport		GAZETTE LGKZNG16-2024-JUL
	STATUTE SAUL	Province of KwaZulu-Natal		REGION: ALL
1)	Application Nu	nber: APP0125730	2)	Gazette Number: LGKZNG16-2024-JUL
3)	Applicant: MA F ID NO. 5306285 Association: O		4)	Applicant Address: PO BOX 51961 OSIZWENI 2952
5)	Existing Licence ID NO. NOT API	e Holder: NOT APPLICABLE PLICABLE	6)	Existing Licence Holder Address: NOT APPLICABLE
7)	Type of applica	tion: ADD AUTHORISATIONS/ROUTES	8)	Operating Licence Number: LGKZN0103001114
9)	Vehicle Type: N		10)	1 X 15 (SEATED) + 0 (STANDING)
11)	Region: AMAJU			
12.1		0047398 - NEWCASTLE TO VRYHEID		
	FROM NEWCASTLE TAXI RANK, LEFT INTO KIRKLAND RIGHT ALLEN STREET LEFT MR483 RIGHT R34 LEFT R33 LEFT TO R33 VRYHEID TAXI RANK AND RETURN.			
12.2	2100F52100M11	0047397 - NEWCASTLE TO DUMBE		
	FROM NEWCASTLE TAXI RANK, LEFT KIRKLAND RIGHT ALLEN LEFT N11 LEFT MR483 RIGHT R34 LEFT R33 RIGHT DUMBE TAXI RANK IN PAULPIETERSBURG AND RETURN.			
12.3	2202BQ2207GY10189245 - NEWCASTLE TO NQUTHU			
		TLE TAXI RANK TURN LEFT INTO KIRKLAND THEN TU 483 THEN TURNS RIGHT INTO R34 ONTO NKANDE R4		O ALLEN STREET THEN TURNS LEFT INTO N11 THEN TURNS J TAXI RANK AND RETURN.
12.4	2202BQ22076I1	0189247 - NEWCASTLE TO NONGOMA		
	FROM NEWCAS RIGHT INTO MF RANK AND RET	483 THEN TURNS RIGHT INTO R34 THEN TURNS LEF	urns right int Ft into R33 the	O ALLEN STREET THEN TURNS LEFT INTO N11 THEN TURNS EN ONTO R69 THEN TURNS RIGHT INTO R618 TO NONGOMA TAXI
12.5	FROM NEWCAS		RAIGHŤ INTO VO	IO 44))ORTREKKER STREET TURN LEFT INTO KIRKLAND TURN RIGHT)AD TURN LEFT INTO UNION STREET TURN LEFT INTO
12.6	FROM NEWCAS INTO ALLEN ST N11 ROAD TO E	REET TURN LEFT ONTO N11 ROAD TO JOIN VOLKRU	RAIGHT INTO VO	OORTREKKER STREET TURN LEFT INTO KIRKLAND TURN RIGHT OLKRUST WITH LAINGSNEK STREET AMERSFOORT ENTER WITH ET TURN LEFT INTO ENNIS STREET TURN RIGHT INTO NAUDE
12.7	FROM NEWCAS INTO ALLEN ST TOWNSHIP INT	REET TURN LEFT TO N11 PASS CHARLESTOWN INTO O VAN RIEBIEK STREET AT WAKKERSTROOM TURN I	RAIGHT INTO VO D LANGSNEK ST LEFT TO KRUGE	46) DORTREKKER STREET TURN LEFT INTO KIRKLAND TURN RIGHT REET AT VOLKRUST, TURN RIGHT INTO R543 PASS VUKUZAKHE R STREET INTO R543 PASS DURKES DROP (MAPOLA) INTO KERK END STREET INTO POET RETIEF TAXI RANK AND RETURN.
12.8	FROM NEWCAS	TON PROCEED STRAIGHT TURN LEFT R23 RIGHT IN	ND STREET TUR	N LEFT ALLEN STREET LEFT JOINING N11 PROCEED STRAIGHT RIGHT TO A LUTHULI STREET SOEKODIBENG STREET TO SECUNDA
12.9	FROM NEWCAS	KZPRERC2794825 - NEWCASTLE TAXI RANK TO LADYSMITH TAXI RANK (ROUTE NO 56) FROM NEWCASTLE TAXI RANK IN TERMINUS STREET PROCEED STRAIGHT INTO VOORTREKKER STREET TURN LEFT INTO KIRKLAND TURN RIGHT INTO ALLEN STREET TURN RIGHT INTO N11 TURN RIGHT ONTO CROWSHOW STREET TURN LEFT INTO ALEXANDRA STREET TURN RIGHT INTO FORBES STREET TURN RIGHT INTO QUEEN STREET INTO APPROVED TAXI RANK IN LADYSMITH AND RETURN.		
12.10	FROM NEWCAS INTO ALLEN ST NAMAHADI STR		RAIGHT INTO VO TURN LEFT INTO	9 58) DORTREKKER STREET TURN LEFT INTO KIRKLAND TURN RIGHT 9 R34 ENTER WITH BACK STREET IN FRANKFORT TURN RIGHT INTO
12.11	FROM MAKHAN OB53 STREET, PROCEED STR RIGHT AND TUR	PROCEED TOWARDS XOLANI HIGH SCHOOL AND OH AIGHT, TURN LEFT TO OB STREET THEN TURN RIGH	IUBIMFUNDO PF T TO P483, PRO	TURN RIGHT TO OSIZWENI 3 STREET PROCEED STRAIGHT, JOIN IMARY ON THE LEFT, TURN LEFT TO OB1/ MADIBA STREET, ZEED TOWARDS GLOBAL FUELING STATION, AT THE ROBOT TURN WENI THE SAME ROUTE, ON THE ROUTE THERE IS PICKING UP

		transport Department: Transport Province of KwaZulu-Natal		GAZETTE LGKZNG16-2024-JUL REGION: ALL
1)	Application Nun	nber: APP0138561	2)	Gazette Number: LGKZNG16-2024-JUL
3)	Applicant: TW Z ID NO. 70112105 Association: OS		4)	Applicant Address: P.O BOX 621 NEWCASTLE
				2940
5)	Existing Licence ID NO. NOT APP	Beneficial Holder: NOT APPLICABLE	6)	Existing Licence Holder Address: NOT APPLICABLE
7)	Type of applicat	ion: ADD AUTHORISATIONS/ROUTES	8)	Operating Licence Number: LGKZN0103000306
9)	Vehicle Type: M	INIBUS	10)	1 X 15 (SEATED) + 0 (STANDING)
11)	Region: AMAJU	ЗА		
12.1	FROM OSIZWEN PICK UP PASSE			PICK UP PASSENGERS REACH THE PLACE CALLED NINE MILES, ROP UP PASSENGERS, RIGHT TO ALLEN STREET, LEFT TO
12.2	FROM NEWCAS	483 THEN TURNS RIGHT INTO R34 THEN TURNS LEFT		O ALLEN STREET THEN TURNS LEFT INTO N11 THEN TURNS EN ONTO R69 THEN TURNS RIGHT INTO R618 TO NONGOMA TAXI
12.3	FROM MAKHAN OB53 STREET, F PROCEED STRA RIGHT AND TUR	ROCEED TOWARDS XOLANI HIGH SCHOOL AND OHU IGHT, TURN LEFT TO OB STREET THEN TURN RIGHT	IBIMFUNDO PF TO P483, PRO	TURN RIGHT TO OSIZWENI 3 STREET PROCEED STRAIGHT, JOIN IMARY ON THE LEFT, TURN LEFT TO OB1/ MADIBA STREET, CEED TOWARDS GLOBAL FUELING STATION, AT THE ROBOT TURN WENI THE SAME ROUTE, ON THE ROUTE THERE IS PICKING UP
12.4		0189241 - NEWCASTLE TO DUNDEE FLE TAXI RANK, LEFT KIRKLAND, RIGHT ALLEN STREE	ET, RIGHT N11,	LEFT R621 LEFT R68 TO DUNDEE TAXI RANK AND RETURN

	transport Department: Transport Province of KwaZu			GAZETTE LGKZNG16-2024-JUL REGION: ALL
1)	Application Number: APP0168723	2)		Gazette Number: LGKZNG16-2024-JUL
3)	Applicant: F KHESWA ID NO. 7702145466086 Association: BERGVILLE TAXI ASSOCIA	4) ITION		Applicant Address: P.O BOX 397 BERGVILLE 3350
5)	Existing Licence Holder: NOT APPLICAE ID NO. NOT APPLICABLE	3LE 6)		Existing Licence Holder Address: NOT APPLICABLE
7)	Type of application: ADD AUTHORISATI	ONS/ROUTES 8)		Operating Licence Number: LGKZN0303001400
9)	Vehicle Type: MINIBUS	10)	1 X 15 (SEATED) + 0 (STANDING)
11)	Region: UTHUKELA			
12.1	KINGSWAY, AND TURN RIGHT TO P340. TU	VITH HIGH STREET, TURN LEFT TO SH RN RIGHT TO R74, TURN RIGHT TO N ILLEG, TURN LEFT TO JEPPE STREET,	5, TU ,RIGH	AT STREET, TURN RIGHT TO TATHAM ROAD, TURN TO RN LEFT N3, STRAIGHT JOIN M2, LEFT TO HORROW ROAD, LEFT IT INTO RISSIK STREET, TURN RIGHT TO DEVILLIERS STREET, TO THE SAME ROUTE.

Ż	transport Department: Transport Province of KwaZulu-Natal		GAZETTE LGKZNG16-2024-JUL REGION: ALL
)	Application Number: APP0173376	2)	Gazette Number: LGKZNG16-2024-JUL
5)	Application Reliable Art of 16010 Applicant: PB GWALA ID NO. 6502080540080 Association: MPUMALANGA AND DISTRICT TAXI ASSOCIATIO	4)	Applicant Address: D1100 MADINE ROAD MPUMALANGA TOWNSHIP HAMMARSDALE 3699
)	Existing Licence Holder: NOT APPLICABLE ID NO. NOT APPLICABLE	6)	Existing Licence Holder Address: NOT APPLICABLE
)	Type of application: ADD AUTHORISATIONS/ROUTES	8)	Operating Licence Number: LGKZN1503002318
)	Vehicle Type: MINIBUS	10)	1 X 15 (SEATED) + 0 (STANDING)
1)	Region: DURBAN WEST		
2.1	22065P22065Q00052034 - MPUMALANGA TAXI RANK TO CATO RIDG	E AND ABBATOI	R.
	FROM MPUMALANGA TAXI RANK – MEYIWA MAIN ROAD, TURN LEF 3, TURN LEFT P423 / EDDY HAGAN, DRIVE INTO CATO RIDGE ABBA		
2.2	22065P22065P00052035 - MPUMALANGA TAXI RANK TO UMLAAS RC	AD.	
	INBOUND: FROM MPUMALANGA TAXI RANK, TURN RIGHT TO MEYIN P385, TURN LEFT R603.	VA MAIN ROAD,	TURN LEFT 2011 STREET, TURN RIGHT 74095 STREET, TURN LEFT
	ROUTE: GEORGEDALE, CATO RIDGE, CAMPERDOWN DESTINATION	I UMLAAS ROAD).
	OUTBOUND: FROM UMLAAS ROAD, R603, N3, MPUMALANGA / INCH MEYIWA MAIN ROAD.	ANGA / CATO RI	DGE OFF-RAMP – JOIN R103, TURN RIGHT GEORGEDALE ROAD,
	ROUTE: CAMPERDOWN, CATO RIDGE, GEORGEDALE DESTINATION		A TOWNSHIP (ALL SECTIONS INCLUDING EMALANGENI).
2.3	22065P22019O10052040 - MPUMALANGA TAXI RANK TO MATATIELE		
	INBOUND: FROM MPUMALANGA TAXI RANK, TURN RIGHT TO MEYIN PIETERMARITZBURG, AND TURN OFF TO R56 UMLAAS ROAD. ROUTE: RICHMOND, IXOPO, UMZIMKHULU, KOSTAD TO OFFLOAD N		
	OUTBOUND: FROM MATATIELE TAXI RANK, STATION ROAD, MARKE ROUTE: UMLAAS ROAD, CAMPERDOWN, CATO RIDGE GEORGEDAL		
2.4	22065K2206R400052047 - MPUMALANGA TO WESTMEAD.		
	FROM MPUMALANGA TAXI RANK ON MEYIWA MAIN ROAD, TURN LE PASS MARIANHILL TOLL PLAZA, LEFT RICHMOND ROAD, LEFT WES ROAD, LEFT SWANFIELD ROAD, LEFT INTO TAXI HOLDING ON COM MPUMALANGA	TMEAD ROAD, L	EFT ALEXANDER ROAD, RIGHT TRAFFORD ROAD, LEFT RICHMON
2.5	22065K2206LS00052048 - MPUMALANGA TAXI RANK TO DURBAN.		
	FROM MPUMALANGA TAXI RANK ON MEYIWA MAIN ROAD, TURN LE PASS MARRIANHILL TOLL PLAZA, OR N3, LEFT M13, LEFT OLD MAIN BEREA ROAD NORTH, RIGHT INTO BEREA ROAD, INTO WEST STRE STREET AND PINE STREET.	ROAD PINETO	WN, RIGHT STAPLETON ROAD, LEFT M13, LEFT N3, TURN LEFT INT
	ALTERNATIVE ROUTE.		
	FROM BEREA ROAD NORTH, INTO OLD DUTCH ROAD, INTO ALICE S TURN SMITH STREET, RIGHT TURN RUSSELL STREET AND PROCE PINE STREET, LEFT TURN INTO N3, FROM THE N3 DRIVE BACKWAF	ED TO RANK AS	ABOVE, RETURN TRIP - FROM RANK AT THE INTERSECTION OF
2.6	22065P22065P00052043 - MPUMALANGA TO HAMMERSDALE		
	FROM (ORIGIN): MPUMALANGA TAXI RANK ON MEYIWA MAIN ROAE TURN KELY ROAD, TURN LEFT ANDERSON ROAD ELANGENI INDUS MPUMALANGA (INCLUDING EMALANGENI)		
2.7	22065P2206RK00052046 - MPUMALANGA TAXI RANK TO PINETOWN		
	 FROM MPUMALANGA TAXI RANK ON MEYIWA MAIN ROAD, TURN N3, LEFT M13, PASS EVERTON, MAYTIME STORES, KLOOF, LEFT TU 		
	RIGHT INTO HILL STREET BUS RANK AND RETURN BACK ON THE S MPUMALANGA TAXI RANK TO EMALANGENI	AME ROUTE TO	ALL UNITS WITHIN MPUMALANGA.
2.8			
	FROM MPUMALANGA TAXI RANK (KWAMCOYI) TO 3001 STREET PIC SHEZI STREET, PICK UP PASSENGERS, RIGHT TO MEYIWA STREET TO P385. PICK AN DROP, RIGHT TO BUCK MAN BOULEVARD, PICK / AND DROP, SIBISI BECOMES MEYIWA ROAD, PICK AND DROP INTO	T, LEFT TO SHEZ	I MAIN ROAD, PICK AND DROP PASSENGERS, RIGHT TO 74085IGH TT TO LUBEX ROAD, PICK AND DROP, RIGHT TO SIBISI ROAD, PIC
2.9	MPUMALANGA TAXI RANK TO MLABA VILLAGE		
	FROM MPUMALANGA TAXI RANK (KWAMCOYI), TO 3001 STREET, PI UP PASSENGERS, RIGHT TO 74095 STREET, PICK AND DROP PASS PASSENGERS, RETURN BACK AT SINENZUZO PRIMARY SCHOOL T (KWAMCOYI).	ENGERS, CROS	S P385 HEADING MLABA VILLAGE MAIN ROAD, PICK AND DROP
12.10	MIPUMALANGA TAXI RANK TO HILLCREST		



LGKZNG16-2024-JUL

REGION: ALL

12.11 MPUMALANGA TAXI RANK TO MPUMALANGA MALL

FROM MPUMALANGA TAXI RANK (KWAMCOYI), TO 3001 STREET, PICK UP PASSENGERS, RIGHT TO MEYIWA ROAD, PICK UP PASSENGERS, LEFT TO SHEZI MAIN ROAD, PICK UP PASSENGERS, RIGHT TO 74095 STREET, PICK UP PASSENGERS, RIGHT TO KUNENE STREET, PICK UP PASSENGERS, RIGHT TO HAMMARSDALE MALL AND RETURN ON THE SAME ROUTE TO MPUMALANGA TAXI RANK (KWAMCOYI)

		transport Department: Transport Province of KwaZulu-Natal		GAZETTE LGKZNG16-2024-JUL REGION: ALL
1)	Application Nur	nber: APP0173378	2)	Gazette Number: LGKZNG16-2024-JUL
3)	Applicant: PB G ID NO. 65020809 Association: MF		4)	Applicant Address: D100 MADINE ROAD MPUMALANGA TOWNSHIP 3201
5)	Existing Licence ID NO. NOT APP	e Holder: NOT APPLICABLE PLICABLE	6)	Existing Licence Holder Address: NOT APPLICABLE
7)	Type of applicat	tion: ADD AUTHORISATIONS/ROUTES	8)	Operating Licence Number: LGKZN1503001927
9)	Vehicle Type: M	IINIBUS	10)	1 X 15 (SEATED) + 0 (STANDING)
11)	Region: DURBA	N WEST	-	
12.1	22065P22065Q0	0052034 - MPUMALANGA TAXI RANK TO CATO RIDGE AN	D ABBATOI	А.
		ANGA TAXI RANK – MEYIWA MAIN ROAD, TURN LEFT 201 423 / EDDY HAGAN, DRIVE INTO CATO RIDGE ABBATTOII		TURN RIGHT 74095 STREET, TURN LEFT P385 BECOMING R103/P1- K AND RETURN BACK ON THE SAME ROUTE.
12.2	22065P22065P00	0052035 - MPUMALANGA TAXI RANK TO UMLAAS ROAD.		
	P385, TURN LEF			TURN LEFT 2011 STREET, TURN RIGHT 74095 STREET, TURN LEFT
	OUTBOUND: FR		A / CATO RI	DGE OFF-RAMP – JOIN R103, TURN RIGHT GEORGEDALE ROAD,
		RDOWN, CATO RIDGE, GEORGEDALE DESTINATION MP	UMALANGA	TOWNSHIP (ALL SECTIONS INCLUDING EMALANGENI).
12.3	22065P22019O1	0052040 - MPUMALANGA TAXI RANK TO MATATIELE.		
	PIETERMARITZE	M MPUMALANGA TAXI RANK, TURN RIGHT TO MEYIWA R BURG, AND TURN OFF TO R56 UMLAAS ROAD. NND, IXOPO, UMZIMKHULU, KOSTAD TO OFFLOAD MATA		LEFT TO GEORGEDALE ROAD, JOIN R103, N3 TO KET STREET, STATION ROAD, INTO MATATIELE TAXI RANK.
	OUTBOUND: FR ROUTE: UMLAA	OM MATATIELE TAXI RANK, STATION ROAD, MARKET RC S ROAD, CAMPERDOWN, CATO RIDGE GEORGEDALE TO	DAD, 56 TO U D MPUMALA	JMLAAS ROAD NGA TOWNSHIP AND EMALANGENI.
12.4	22065K2206R400	0052047 - MPUMALANGA TO WESTMEAD.		
	PASS MARIANH	ILL TOLL PLAZA, LEFT RICHMOND ROAD, LEFT WESTME	AD ROAD, L	F, TURN RIGHT 74095 STREET, TURN RIGHT P385, TURN RIGHT N3, EFT ALEXANDER ROAD, RIGHT TRAFFORD ROAD, LEFT RICHMOND AND RETURN BACK ON THE SAME ROUTE TO ALL UNITS WITHIN
12.5	22065K2206LS00	0052048 - MPUMALANGA TAXI RANK TO DURBAN.		
	PASS MARRIAN	HILL TOLL PLAZA, OR N3, LEFT M13, LEFT OLD MAIN ROA ORTH, RIGHT INTO BEREA ROAD, INTO WEST STREET, L	AD PINETON	F, TURN RIGHT 74095 STREET, TURN RIGHT P385, TURN RIGHT N3, VN, RIGHT STAPLETON ROAD, LEFT M13, LEFT N3, TURN LEFT INTO RUSSELL STREET AND RANK AT THE INTERSECTION OF RUSSELL
	ALTERNATIVE P	ROUTE.		
	TURN SMITH ST		D RANK AS	IGHT INTO GREY STREET, BECOMING BROAD STREET, RIGHT ABOVE, RETURN TRIP – FROM RANK AT THE INTERSECTION OF ME ROUTE AS THE FORWARD TRIP.
12.6	FROM (ORIGIN): TURN KELY ROA	2052043 - MPUMALANGA TO HAMMERSDALE : MPUMALANGA TAXI RANK ON MEYIWA MAIN ROAD, TUF AD, TURN LEFT ANDERSON ROAD ELANGENI INDUSTRIE INCLUDING EMALANGENI)		11 STREET, TURN RIGHT 74095 STREET, TURN RIGHT P385, RIGHT URN BACK ON THE SAME ROUTE TO ALL UNITS WITHIN
12.7		TAXI RANK TO EMALANGENI		
	SHEZI STREET, TO P385. PICK A	PICK UP PASSENGERS, RIGHT TO MEYIWA STREET, LEF	T TO SHEZ	ERS, RIGHT TO MEYIWA ROAD, PICK UP PASSENGERS, LEFT TO I MAIN ROAD, PICK AND DROP PASSENGERS, RIGHT TO 74085IGHT IT TO LUBEX ROAD, PICK AND DROP, RIGHT TO SIBISI ROAD, PICK TAYI RANKWAMCOYU
12.8		0052046 - MPUMALANGA TAXI RANK TO PINETOWN.		
	8. FROM MPUMA N3, LEFT M13, P	ALANGA TAXI RANK ON MEYIWA MAIN ROAD, TURN LEFT	OLD MAIN R	ET, TURN RIGHT 74095 STREET, TURN RIGHT P385, TURN RIGHT OAD, RIGHT ANDERSON ROAD, LEFT TURN STANFIELD LANE, ALL UNITS WITHIN MPUMALANGA.
12.9	MPUMALANGA 1	TAXI RANK TO MPUMALANGA MALL		
	SHEZI MAIN RO		CK UP PASS	SERS, RIGHT TO MEYIWA ROAD, PICK UP PASSENGERS, LEFT TO SENGERS, RIGHT TO KUNENE STREET, PICK UP PASSENGERS, NGA TAXI RANK (KWAMCOYI)
12.10	MPUMALANGA 1	TAXI RANK TO HILLCREST		
	RIGHT TO MEYI AND DROP PAS TO P385, PICK L RIGHT TO OLD N	WA ROAD, PICK AND DROP PÁSSENGERS, LEFT TO SHE SENGERS, LEFT TO SHEZI STREET, PICK AND DROP PAS JP PASSENGERS, JOIN N3 (NO PICKING UP OF PASSENG	ZI STREET, SSENGERS, ERS), LEFT	PASSENGERS, RIGHT TO MEYIWA ROAD, PICK UP PASSENGERS, PICK AND DROP PASSENGERS, RIGHT TO MEYIWA STREET, PICK RIGHT TO 74085 STREET, PICK AND DROP PASSENGERS, RIGHT TO M13, OFF-RAMP AND TURN LEFT KASSIER ROAD ROAD(M46), INANDA ROAD, DROP OFF PASSENGERS, TURN RIGHT TO



LGKZNG16-2024-JUL

REGION: ALL

12.11 MPUMALANGA TAXI RANK TO MLABA VILLAGE

FROM MPUMALANGA TAXI RANK (KWAMCOYI), TO 3001 STREET, PICK UP PASSENGERS, RIGHT TO MEYIWA ROAD, PICK UP TO SHEZI STREET, PICK UP PASSENGERS, RIGHT TO 74095 STREET, PICK AND DROP PASSENGERS, CROSS P385 HEADING MLABA VILLAGE MAIN ROAD, PICK AND DROP PASSENGERS, RETURN BACK AT SINENZUZO PRIMARY SCHOOL TO MPUMALANGA TAXI RANK ON THE SAME ROUTE TO MPUMALANGA TAXI RANK (KWAMCOYI).

		transport Department: Transport Province of KwaZulu-Natal		GAZETTE LGKZNG16-2024-JUL REGION: ALL
1)	Application Nun	nber: APP0176431	2)	Gazette Number: LGKZNG16-2024-JUL
3)	Applicant: MS M ID NO. 83053059 Association: UM		4)	Applicant Address: 220 LONDON HOUSE 356 WEST STREET DURBAN 4001
5)	Existing Licence ID NO. NOT APP	e Holder: NOT APPLICABLE PLICABLE	6)	Existing Licence Holder Address: NOT APPLICABLE
7)	Type of applicat	ion: NEW OPERATING LICENCE	8)	Operating Licence Number: LGKZN1303001374
9)	Vehicle Type: M	INIBUS TAXI	10)	1 X 9-16 (SEATED) + 0 (STANDING)
11)	Region: DURBA	N CENTRAL		
12.1	FORWARD JOUF		ARWICK AVE	NUE, RIGHT INTO ALICE STREET, LEFT INTO ALBERT STREET, INTO TURN.
12.2	RETURN JOURN FROM KOZI PLA RUSSEL STREE	CE. LEFT INTO INTERSITE AVENUE. LEFT INTO UMGEN	I ROAD. INTO	SOLDIERS WAY, RIGHT INTO QUEEN STREET, RIGHT INTO GHT INTO ALICE STREET, RIGHT INTO MARKET ROAD, AND
12.3	RETURN JOURN OLD NORTH CO RUSSEL STREE	AST ROAD, LEFT INTO NORTH COAST ROAD, INTO UM	GENI ROAD, II	NTO SOLDIERS WAY, RIGHT INTO QUEEN STREET, RIGHT INTO GHT INTO ALICE STREET, RIGHT INTO MARKET ROAD, AND
12.4	FOWARD JOURN		VARWICK AVE	ENUE, RIGHT INTO ALICE STREET, LEFT INTO ALBERT STREET, IOAD AND RETURN.

		transport Department: Transport Province of KwaZulu-Natal		GAZETTE LGKZNG16-2024-JUL REGION: ALL
1)	Application Nun	nber: APP0177495	2)	Gazette Number: LGKZNG16-2024-JUL
3)	Applicant: MJ C ID NO. 58062358 Association: UN		4)	Applicant Address: 57 PLUMBERIA PLACE LOTUS PARK ISIPINGO
				4133
5)	Existing Licence ID NO. NOT APP	e Holder: NOT APPLICABLE PLICABLE	6)	Existing Licence Holder Address: NOT APPLICABLE
7)	Type of applicat	ion: NEW OPERATING LICENCE	8)	Operating Licence Number: LGKZN1103000081
9)	Vehicle Type: M	INIBUS TAXI	10)	1 X 9-16 (SEATED) + 0 (STANDING)
11)	Region: NINGIZ	MU 1		
12.1	1 2206K92206LS00050218 - UMBUMBULU TO ESTON FROM APPROVED TAXI RANK AT UMBUMBULU NEAR MAGISTRATES COURT PROCEED TO MAIN ROAD R603, TURN RIGHT AND PROCEED ALONG R603 TO ESTON APPROVED TAXI RANK AND RETURN TO UMBUMBULU ALONG ON FORWARD ROUTE IN REVERSE.			
12.2	2206K92209WC0	0050219 - UMBUMBULU TO ISIPINGO.		
	PROCEED ALON ISIPINGO, LEFT	IG R603, LEFT INTO UMBUMBULU ROAD (M38) AND PR(INTO ALEXANDRA AVENUE, RIGHT INTO THOMAS AVE G THOMAS AVENUE, RIGHT INTO CHURCH LANE, RIGH	OCEED PASSI NUE INTO APP	EED TO THE MAIN ROAD R603, TURN LEFT INTO R603 AND NG FOLWENI AND MALAKAZI, LEFT INTO OLD MAIN ROAD AT PROVED TAXI RANK OPPOSITE CHECKOUT CENTRE AND RETURN JAIN ROAD AND PROCEED TO UMBUMBULU ALONG THIS

	transport Department: Transport Province of KwaZulu-Natal		GAZETTE LGKZNG16-2024-JUL REGION: ALL
1)	Application Number: APP0177559	2)	Gazette Number: LGKZNG16-2024-JUL
3)	Applicant: SR ZUNGU ID NO. 8209236072087 Association: MAHLABATHINI-ULUNDI TRANS. ASSOCIATION	4)	Applicant Address: PO BOX 1221 ULUNDI 3838
5)	Existing Licence Holder: XJ MBHELE ID NO. 7607255371085	6)	Existing Licence Holder Address: P.O. BOX 130 MAHLABATHINI
7)	Type of application: NORMAL TRANSFER	8)	3865 Operating Licence Number: LGKZN0803001666
7) 9)	Vehicle Type: MINIBUS	8) 10)	1 X 15 (SEATED) + 0 (STANDING)
11)	Region: ZULULAND	10)	
12.1	2206YH11008Z10051912 - ULUNDI TO JOHANNESBURG FROM ULUNDI PLAZA TAXI RANK JOIN PRINCESS MAGOGO ROAD ANI PASSING VOLKRUST AND JOIN N3 NORTH AND TURN LEFT INTO VOSI EAST TURNING INTO RISSIK STREET PROCEED AND TURN RIGHT INT TAXI RANK, OFF-LOAD AND LOAD. RETURN TO ULUNDI PLAZA TAXI R	LOORUS TAXI	RANK, OFFLOAD AND REJOIN N3 NORTH. JOIN M1 NORTH INTO M2 S STREET AND TURN LEFT INTO WANDERERS STREET, PARK CITY

		transport Department: Transport Province of KwaZulu-Natal		GAZETTE LGKZNG16-2024-JUL REGION: ALL
1)	Application Nur	nber: APP0177520	2)	Gazette Number: LGKZNG16-2024-JUL
3)	Applicant: KN N ID NO. 83102705 Association: MA		4)	Applicant Address: PO BOX 1049 EMPANGENI 3880
5)	Existing Licence ID NO. 80050854	e Holder: Z A NENE 112089	6)	Existing Licence Holder Address: P.O.BOX 1049 EMPANGENI 3880
7)	Type of applicat	ion: NORMAL TRANSFER	8)	Operating Licence Number: LGKZN0703000340
9)	Vehicle Type: M	INIBUS	10)	1 X 15 (SEATED) + 0 (STANDING)
11)	Region: KING C	ETSHWAYO		
12.1	2207XJ2207XJ00053503 - MATSHANA RANK TO MATSHANA START AT MATSHANA BOTTLE STORE, D1519, D880, R34, MAIN ROAD, MAIN RANK DROP OF MAIN ROAD, JWAYELANI -DROP, MAXWELL STREET, POWER SPAR - DROP, MAXWELL STREET, SHOPRITE - DROP, MAXWELL STREET, STANDARD BANK - DROP, KHULA STREET, UNION STREET, SPAR - DROP, COMMERCIAL STREET, TURNBULL, MAIN ROAD, LOFTHEIM RANK - PICK AND DROP, BACK TO MATSHANA RANK - D880 - PICK UP AND DROP OFF, D1591 - PICK AND DROP.			
	(RESTRICTED F	ROM PICKING UP ON FORWARD LEG AT NGWELEZANE , I	RESTRICTE	D FROM SETTING DOWN ON RETURN LEG AT NGWELZANE.)
	NGWELZANE RO		, NGWELE	DP, NGWELEZANA ROAD, R34, MHLATUZE VIILAGE - DROP, ZANE ROAD, METRO - PICK, NPA - PICK, R354 MHLATUZE VILLAGE - ANA.
		ROM PICKING UP ON FORWARD LEGT AT NGWELAZANE ROM SETTING DOWN ON RETURN LEG AT NGWELZANE).		

		transport Department: Transport Province of KwaZulu-Natal		GAZETTE LGKZNG16-2024-JUL REGION: ALL
1)	Application Num	nber: APP0170876	2)	Gazette Number: LGKZNG16-2024-JUL
3)	Applicant: P ND ID NO. 75011059 Association: PM		4)	Applicant Address: PO BOX 79603 KWAPHUPHA WILLOWFONTEIN
5)	Existing Licence ID NO. NOT APP	e Holder: NOT APPLICABLE LICABLE	6)	3201 Existing Licence Holder Address: NOT APPLICABLE
7)	Type of applicat	ion: ADD AUTHORISATIONS/ROUTES	8)	Operating Licence Number: LGKZN0403003519
9)	Vehicle Type: M	INIBUS	10)	1 X 15 (SEATED) + 0 (STANDING)
11)	Region: UMGUN	IGUNDLOVU		
12.1	FROM CHURCH VICTORIA ROAD PROCEED STRA RETURN FROM BERGVILL	, LEFT INTO CHATTERTON ROAD, INTO TOWN BUSH ROA IGHT, TURN RIGHT TO WEST STREET PROCEED TO APP LE TAXI RANK LOAD PASSENGERS, PROCEED STRAIGHT LEFT TO P11-1, TURN RIGHT TO N3, TURN LEFT TO CHUR	PASSENGER AD ONTO N ROVED TA	AS, PROCEED TURN RIGHT INTO WEST STREET, RIGHT INTO 3 NORTH BOUND, PROCEED TAKE EXIT 194 TURN RIGHT TO R74 KI RANK AT BERGVILLE DROP OFF PASSENGERS 4 STREET, TURN LEFT TO SHARRAT STREET, LEFT TO WEST T, TURN LEFT TO APPROVED PIETERMARITZBURG TAXI RANK
12.2	FROM CHURCH LEFT INTO CHIE RIGHT TO R603, LEFT TO R102 PI STREET, TURN F TAXI RANK IN PORTS RETURN ROUTE FROM APPROVI STREET PROCE INTO N2 PROCE PIETERMARITZE	F ALBERT LUTHULI STREET, INTO ALAN PATON STREET (PROCEED WINKELSPRUIT TURN LEFT TO N2 ON RAM ROCEED TO IBBERDENE, PROCEED TO MELVILLE, UMT RIGHT TO REYNOLDS STREET, TURN LEFT TO DENIS SHE DRT SHEPSTONE AND DROP OFF OF PASSENGERS, NO F SHEPSTONE ED PORT SHEPSTONE TAXI RANK LOAD PASSENGERS ED TURN RIGHT TO WOOLLY STREET PROCEED, TURN T ED AND TURN LEFT INTO R603 PROCEED AND TURN	IKET ROAD ONTO PRO IP, PROCE ENTWENI A EPSTONE S PICKING UF S, PROCEE O AIKEN S RIGHT INT	INTO HENRIETTA STREET, RIGHT INTO JABU NDLOVU STREET, CEED TO N3, TURN LEFT TO UMLAAS ROAD PROCEED TURN ED ON N2 PROCEED TO SEZELA, IFAFA, UMTHWALUME, TURN ND TURN RIGHT TO AIKEN STREET, TURN LEFT INTO CONNOR TREET, TURN RIGHT TO RYDER STREET PROCEED TO APPROVED POF PASSENGERS ON THE WAY UNTIL REACHING APPROVED TAXI ED ALONG RYDER STREET TURN LEFT TO DENIS SHEPSTONE TREET PROCEED TURN LEFT INTO R102 PROCEED TURN RIGHT

		transport Department: Transport Province of KwaZulu-Natal		GAZETTE LGKZNG16-2024-JUL REGION: ALL
1)	Application Nun	nber: APP0170873	2)	Gazette Number: LGKZNG16-2024-JUL
3)	Applicant: RX M ID NO. 78041653 Association: PM		4)	Applicant Address: 45 PALMER ROAD. RICHMOND CREST PIETERMARITZBURG 3201
5)	Existing Licence ID NO. NOT APF	e Holder: NOT APPLICABLE PLICABLE	6)	Existing Licence Holder Address: NOT APPLICABLE
7)	Type of applicat	ion: ADD AUTHORISATIONS/ROUTES	8)	Operating Licence Number: LGKZN0403000956
9)	Vehicle Type: M	INIBUS	10)	1 X 15 (SEATED) + 0 (STANDING)
11)	Region: UMGUN	IGUNDLOVU		
12.1	FROM CHURCH VICTORIA ROAD PROCEED STRA RETURN FROM BERGVILI	, LEFT INTO CHATTERTON ROAD, INTO TOWN BUSH RC JGHT, TURN RIGHT TO WEST STREET PROCEED TO AP LE TAXI RANK LOAD PASSENGERS, PROCEED STRAIGH LEFT TO P11-1, TURN RIGHT TO N3, TURN LEFT TO CHU	PASSENGER DAD ONTO N PROVED TA	AS, PROCEED TURN RIGHT INTO WEST STREET, RIGHT INTO S NORTH BOUND, PROCEED TAKE EXIT 194 TURN RIGHT TO R74 KI RANK AT BERGVILLE DROP OFF PASSENGERS H STREET, TURN LEFT TO SHARRAT STREET, LEFT TO WEST T, TURN LEFT TO APPROVED PIETERMARITZBURG TAXI RANK
12.2	FROM CHURCH LEFT INTO CHIE RIGHT TO R603, LEFT TO R102 P STREET, TURN I TAXI RANK IN PORT S RETURN ROUTE FROM APPROV STREET PROCE INTO N2 PROCE PIETERMARITZE	F ALBERT LUTHULI STREET, INTO ALAN PATON STREET PROCEED WINKELSPRUIT TURN LEFT TO N2 ON PA ROCEED TO HIBBERDENE, PROCEED TO MELVILLE, UM RIGHT TO REYNOLDS STREET, TURN LEFT TO DENIS SI PAT SHEPSTONE AND DROP OFF OF PASSENGERS, NC SHEPSTONE ED PORT SHEPSTONE TAXI RANK LOAD PASSENGE ED TURN RIGHT TO WOOLLY STREET PROCEED, TURN ED AND TURN LEFT INTO R603 PROCEED AND TURN	RKET ROAD T ONTO PRO AMP, PROCE ITENTWENI A HEPSTONE S PICKING UF RS, PROCEE TO AIKEN S' N RIGHT INT	INTO HENRIETTA STREET, RIGHT INTO JABU NDLOVU STREET, CEED TO N3, TURN LEFT TO UMLAAS ROAD PROCEED TURN ED ON N2 PROCEED TO SEZELA, IFAFA, UMTHWALUME, TURN ND TURN RIGHT TO AIKEN STREET, TURN LEFT INTO CONNOR TREET, TURN RIGHT TO RYDER STREET PROCEED TO APPROVED P OF PASSENGERS ON THE WAY UNTIL REACHING APPROVED TAXI ED ALONG RYDER STREET TURN LEFT TO DENIS SHEPSTONE TREET PROCEED TURN LEFT INTO R102 PROCEED TURN RIGHT

	transport Department: Transport Province of KwaZulu-Natal		GAZETTE LGKZNG16-2024-JUL REGION: ALL
1)	Application Number: APP0158667	2)	Gazette Number: LGKZNG16-2024-JUL
3)	Applicant: ED SIBIYA ID NO. 7509256320089 Association: PMBURG LONG DISTANCE TAXI ASSOCIATION	4)	Applicant Address: 6 CHASEDENE RD CHASEVALLEY PIETERMARITZBURG 3201
5)	Existing Licence Holder: NOT APPLICABLE ID NO. NOT APPLICABLE	6)	Existing Licence Holder Address: NOT APPLICABLE
7)	Type of application: ADD AUTHORISATIONS/ROUTES	8)	Operating Licence Number: LGKZN0403001422
9)	Vehicle Type: MINIBUS	10)	1 X 15 (SEATED) + 0 (STANDING)
11)	Region: UMGUNGUNDLOVU		
12.1	KZPRERC2781399 - PIETERMARITZBURG TO TONGAAT FROM SYMONS CENTE / PROFESSOR NYEMBEZI TAXI RANK LEFT TO I ROAD JOIN N3 PROCEED ALONG N3 AND TURN LEFT TO JOIN N2 PROU PROCEED AND TURN LEFT TO MAIN ROAD (GOPALALL HURBANS ROA DROP OFF PASSENGERS AND PICK UP PASSENGERS AND RETURN B/ RETURN ROUTE FROM TONGAAT TAXI RANK INTO MARKET LANE THEN TURN LEFT INT HIGHWAY) PROCEED AND TURN RIGHT TO TONGAAT PLAZA AND JOIN PROCEED PASS MARIANHILL TOLL PLAZA PROCEED ON THE N3 AND T PROFESSOR NYEMBEZI TAXI RANK.	CEED AND TA D) PROCEED ACK. O MAIN ROAL N2 PROCEEL	KE TONGÅAT OFF RAMPTURN LEFT INTO M43 (WATSON HIGHWAY) AND TURN RIGHT TO MARKET LANE TO TONGAAT TAXI RANK D (GOPALALL HURBANS ROAD) TURN RIGHT TO M43 (WATSON D AND TAKE N3 PIETERMARITZBURG AT SPAGHETTI JUNCTION
12.2	KZPRERC2983426 - PIETERMARITZBURG TO MTUBATUBA FROM APPROVED MARKET SQUARE TAXI RANK IN PIETERMARITZBUR PROCEED TO NEW ENGLAND ROAD TURN RIGHT TO N3 PROCEED STI TURN LEFT TO INVATHI ROAD PROCEED STRAIGHT TO APPROVED MT PIETERMARITZBURG TAXI RANK USING THE SAME ROUTE.	RAIGHT WITH	N3 THEN TURN LEFT TO N2 AND TURN RIGHT TO P237 ROAD,

		transport Department: Transport Province of KwaZulu-Natal		GAZETTE LGKZNG16-2024-JUL REGION: ALL
1)	Application Num	ber: APP0158663	2)	Gazette Number: LGKZNG16-2024-JUL
3)	Applicant: ED SI ID NO. 75092563 Association: PM		4)	Applicant Address: 6 CHASEDENE RD CHASEVALLEY PIETERMARITZBURG 3201
5)	Existing Licence ID NO. NOT APP	Holder: NOT APPLICABLE LICABLE	6)	Existing Licence Holder Address: NOT APPLICABLE
7)	Type of applicat	ion: ADD AUTHORISATIONS/ROUTES	8)	Operating Licence Number: LGKZN0403001423
9)	Vehicle Type: M	NIBUS	10)	1 X 15 (SEATED) + 0 (STANDING)
11)	Region: UMGUN	GUNDLOVU		
12.1	FROM SYMONS ROAD JOIN N3 P PROCEED AND T DROP OFF PASS RETURN ROUTE FROM TONGAAT HIGHWAY) PROC PROCEED PASS	ROCEED ALONG N3 AND TURN LEFT TO JOIN N2 PROC 'URN LEFT TO MAIN ROAD (GOPALALL HURBANS ROAD ENGERS AND PICK UP PASSENGERS AND RETURN BAC 'TAXI RANK INTO MARKET LANE THEN TURN LEFT INTO SED AND TURN RIGHT TO TONGAAT PLAZA AND JOIN T	EED AND TA) PROCEED CK.) MAIN ROAE N2 PROCEEL	Z STREET, LEFT TO ALBERT LUTHULI STREET BECOMING DURBAN KE TONGAAT OFF RAMPTURN LEFT INTO M43 (WATSON HIGHWAY) AND TURN RIGHT TO MARKET LANE TO TONGAAT TAXI RANK D (GOPALALL HURBANS ROAD) TURN RIGHT TO M43 (WATSON D AND TAKE N3 PIETERMARITZBURG AT SPAGHETTI JUNCTION MOTALA OFF RAMP TURN LEFT TO CHURCH STREET RIGHT INTO
12.2	FROM APPROVE PROCEED TO NE TURN LEFT TO II	W ENGLAND ROAD TURN RIGHT TO N3 PROCEED STR/	AIGHT WITH	TO LANGALIBALELE STREET, TURN RIGHT TO BOSHOFF STREET N3 THEN TURN LEFT TO N2 AND TURN RIGHT TO P237 ROAD, XI RANK. OFFLOAD AND RETURN WITH PASSENGERS TO

	transport Department: Transport Province of KwaZulu-Natal		GAZETTE LGKZNG16-2024-JUL REGION: ALL
1)	Application Number: APP0158662	2)	Gazette Number: LGKZNG16-2024-JUL
3)	Applicant: ED SIBIYA ID NO. 7509256320089 Association: PMBURG LONG DISTANCE TAXI ASSOCIATION	4)	Applicant Address: 6 CHASEDENE RD CHASEVALLEY PIETERMARITZBURG 3201
5)	Existing Licence Holder: NOT APPLICABLE ID NO. NOT APPLICABLE	6)	Existing Licence Holder Address: NOT APPLICABLE
7)	Type of application: ADD AUTHORISATIONS/ROUTES	8)	Operating Licence Number: LGKZN0403001424
9)	Vehicle Type: MINIBUS	10)	1 X 15 (SEATED) + 0 (STANDING)
11)	Region: UMGUNGUNDLOVU		
12.1	KZPRERC2781399 - PIETERMARITZBURG TO TONGAAT FROM SYMONS CENTE / PROFESSOR NYEMBEZI TAXI RANK LEFT T ROAD JOIN N3 PROCEED ALONG N3 AND TURN LEFT TO JOIN N2 PP PROCEED AND TURN LEFT TO MAIN ROAD (GOPALALL HURBANS R DROP OFF PASSENGERS AND PICK UP PASSENGERS AND RETURN RETURN ROUTE FROM TONGAAT TAXI RANK INTO MARKET LANE THEN TURN LEFT HIGHWAY) PROCEED AND TURN RIGHT TO TONGAAT PLAZA AND J PROCEED PASS MARIANHILL TOLL PLAZA PROCEED ON THE N3 AN PROFESSOR NYEMBEZI TAXI RANK.	ROCEED AND TA OAD) PROCEED NBACK. INTO MAIN ROAI OIN N2 PROCEE	KE TONGÅAT OFF RAMPTURN LEFT INTO M43 (WATSON HIGHWAY) AND TURN RIGHT TO MARKET LANE TO TONGAAT TAXI RANK D (GOPALALL HURBANS ROAD) TURN RIGHT TO M43 (WATSON D AND TAKE N3 PIETERMARITZBURG AT SPACHETTI JUNCTION
12.2	KZPRERC2983426 - PIETERMARITZBURG TO MTUBATUBA FROM APPROVED MARKET SQUARE TAXI RANK IN PIETERMARITZB PROCEED TO NEW ENGLAND ROAD TURN RIGHT TO N3 PROCEED TURN LEFT TO INYATHI ROAD PROCEED STRAIGHT TO APPROVED PIETERMARITZBURG TAXI RANK USING THE SAME ROUTE.	STRAIGHT WITH	N3 THEN TURN LEFT TO N2 AND TURN RIGHT TO P237 ROAD,

		transport Department: Transport Province of KwaZulu-Natal		GAZETTE LGKZNG16-2024-JUL REGION: ALL
1)	Application Numb	er: APP0158548	2)	Gazette Number: LGKZNG16-2024-JUL
3)	Applicant: NM GU ID NO. 500827037 Association: PME		4)	Applicant Address: 3 TATHAM ROAD PIETERMARITZBURG
				3201
5)	Existing Licence ID NO. NOT APPL	Holder: NOT APPLICABLE ICABLE	6)	Existing Licence Holder Address: NOT APPLICABLE
7)	Type of application	n: ADD AUTHORISATIONS/ROUTES	8)	Operating Licence Number: LGKZN0403001110
9)	Vehicle Type: MIN	IIBUS	10)	1 X 15 (SEATED) + 0 (STANDING)
11)	Region: UMGUNG	SUNDLOVU		
12.1	FROM SYMONS C ROAD JOIN N3 PR PROCEED AND TU DROP OFF PASSE RETURN ROUTE FROM TONGAAT 1 HIGHWAY) PROCE PROCEED PASS M	OCEED ALONG N3 AND TURN LEFT TO JOIN N2 PROC JRN LEFT TO MAIN ROAD (GOPALALL HURBANS ROAI NGERS AND PICK UP PASSENGERS AND RETURN BA FAXI RANK INTO MARKET LANE THEN TURN LEFT INT ED AND TURN RIGHT TO TONGAAT PLAZA AND JOIN	CEED AND TA D) PROCEED ACK. O MAIN ROAE N2 PROCEEL	Z STREET, LEFT TO ALBERT LUTHULI STREET BECOMING DURBAN KE TONGAAT OFF RAMPTURN LEFT INTO M43 (WATSON HIGHWAY) AND TURN RIGHT TO MARKET LANE TO TONGAAT TAXI RANK D (GOPALALL HURBANS ROAD) TURN RIGHT TO M43 (WATSON D AND TAKE N3 PIETERMARITZBURG AT SPAGHETTI JUNCTION MOTALA OFF RAMP TURN LEFT TO CHURCH STREET RIGHT INTO
12.2	FROM APPROVED PROCEED TO NEV TURN LEFT TO IN	V ENGLAND ROAD TURN RIGHT TO N3 PROCEED STF	RAIGHT WITH	TO LANGALIBALELE STREET, TURN RIGHT TO BOSHOFF STREET N3 THEN TURN LEFT TO N2 AND TURN RIGHT TO P237 ROAD, XI RANK. OFFLOAD AND RETURN WITH PASSENGERS TO

		transport Department: Transport Province of KwaZulu-Natal		GAZETTE LGKZNG16-2024-JUL REGION: ALL
1)	Application Nun	nber: APP0178055	2)	Gazette Number: LGKZNG16-2024-JUL
3)	Applicant: AC M ID NO. 87060518 Association: NC	542086	4)	Applicant Address: P O BOX 117 KWAMBONAMBI 3915
5)	Existing Licence ID NO. NOT APF	e Holder: NOT APPLICABLE 'LICABLE	6)	Existing Licence Holder Address: NOT APPLICABLE
7)	Type of applicat	ion: NEW OPERATING LICENCE	8)	Operating Licence Number: NOTAVAILABLE
9)	Vehicle Type: O	THER	10)	1 X 0 (SEATED)
11)	Region: KING C	ETSHWAYO		
12.1	MTHIYANE RESI FROM MTHIYAN ROAD, PROCEE MAKE A U-TURM ETSHENI BUS S TO MKHWANAZI TURN LEFT ONT PROCEED TO N ROAD CONTINU PROCEED STRAIGHT PASS DROP OFF 19 LE	D TO NXUMALO RESIDENCE AND PICK UP 3 LEARNEF THEN TURN LEFT ONTO UNNAMED ROAD PROCEED TOP, MAKE A STOP AND PICK UP 3 LEARNERS, CONTI RESIDENCE AND PICK UP 3 LEARNERS, PROCEED ST O UNNAMED ROAD, THEN LEFT AGAIN STILL ON UNN XUMALO RESIDENCE AND PICK UP 3 LEARNERS THEN E STRAIGHT THEN TURN RIGHT ONTO P425 ROAD, PP IGHT TO STOP AT ISIPHEPHELO HIGH SCHOOL AND I ING OAKLAND FARM THEN TURN RIGHT ONTO BRED	AREA, THE VEI IS, PROCEED T STRAIGHT PAS INUE THEN AT RAIGHT THEN AMED ROAD, P N PROCEED ST ROCEED STRAI DROP OFF 5 LE ELIA STREET C	HICLE DEPARTS WITH 1 LEARNER TURN LEFT TO JOIN UNNAMED O SISHI RESIDENCE AND PICK UP 2 LEARNERS FROM THERE IS THANDAZA STORE THEN TURN LEFT ONTO UNNAMED ROAD AT MARIKANA STORE TURN LEFT ONTO UNNAMED ROAD, PROCEED TURN LEFT BACK ONTO UNNAMED ROAD, PROCEED STRAIGHT, PROCEED TO ZULU RESIDENCE AND PICK UP 2 LEARNERS, RAIGHT STILL ON UNNAMED ROAD, TURN LEFT ONTO UNNAMED GHT AT THE 4 WAY CROSS TURN LEFT ONTO 1497 ROAD THEN ARNERS MAKE A U-TURN STILL ON P497 ROAD CONTINUE CONTINUE TO STOP AT KWAMBONAMBI PRIMARY SCHOOL AND

		transport Department: Transport Province of KwaZulu-Natal		GAZETTE LGKZNG16-2024-JUL REGION: ALL
1)	Application Nun	nber: APP0178053	2)	Gazette Number: LGKZNG16-2024-JUL
3)	Applicant: BT M ID NO. 68052057 Association: NC	793082	4)	Applicant Address: P O BOX 297 KWAMBONAMBI 3915
5)	Existing Licence ID NO. NOT APF	e Holder: NOT APPLICABLE LICABLE	6)	Existing Licence Holder Address: NOT APPLICABLE
7)	Type of applicat	ion: NEW OPERATING LICENCE	8)	Operating Licence Number: NOTAVAILABLE
9)	Vehicle Type: O	THER	10)	1 X 0 (SEATED)
11)	Region: KING C	ETSHWAYO		
12.1	MCAMBI RESIDE FROM MCAMBI I RESIDENCE ANI RIGHT ONTO UN BEATERS, MAKE PROCEED TO N' STRAIGHT, TUR LEARNERS, PRO SALIGNA CRESO CONTINUE STRA	D PICK UP 2 LEARNERS, PROCEED TO KHUMALO RES INAMED ROAD PROCEED STRAIGHT PASS BIG TIME & STOP AT NGEMA RESIDENCE AND PICK UP 2 LEA YAWO RESIDENCE AND PICK UP 1 LEARNER PROCEL N LEFT ONTO UNNAMED ROAD, THEN LEFT AGAIN OJ CCEED TO MTHEMBU RESIDENCE AND PICK UP 2 LEA	A, THE VEHICLE SIDENCE AND P TUCK SHOP THI RNERS, CONTIN ED STRAIGHT TI NTO UNNAMED ARNERS THEN F LEFT ONTO P23 DL AND DROP OI	TURNS RIGHT TO JOIN UNNAMED ROAD, PROCEED TO ZIKHALI ICK UP 2 LEARNERS FROM THEN MAKE A U-TURN THEN TURN EN TURN LEFT ONTO UNNAMED ROAD PASS MABHIZA'S PANEL JUE THEN AT THE BUS STOP TURN LEFT ONTO UNNAMED ROAD, HEN TURN LEFT BACK ONTO UNNAMED ROAD, PROCEED ROAD, PROCEED TO SIBIYA RESIDENCE AND PICK UP 2 PROCEED STRAIGHT STILL ON UNNAMED ROAD, TURN LEFT ONTO 32 ROAD HEAD STRAIGHT TO TURN LEFT ONTO BREDELIA STREET FF ALL LEARNERS.

		transport Department: Transport Province of KwaZulu-Natal		GAZETTE LGKZNG16-2024-JUL REGION: ALL
1)	Application Nun	nber: APP0178983	2)	Gazette Number: LGKZNG16-2024-JUL
3)	Applicant: NO ID NO. 2017/411 Association: NC		4)	Applicant Address: K1306 SIKWEHLE ROAD KWAMASHU 4359
5)	Existing Licence ID NO. NOT APP	e Holder: NOT APPLICABLE PLICABLE	6)	Existing Licence Holder Address: NOT APPLICABLE
7)	Type of applicat	ion: NEW OPERATING LICENCE	8)	Operating Licence Number: NOTAVAILABLE
9)	Vehicle Type: O	THER	10)	1 X 0 (SEATED)
11)	Region: ETHEK	WENI AND ILEMBE		
12.1		07 - CHARTER SERVICE: WEHLE ROAD KWA MASHU TO PRE-ARRANGED PICK UF	P POINTS W	/ITHIN KWAZULU NATAL AND RETURN.

	transport Department: Transport Province of KwaZulu-Natal		GAZETTE LGKZNG16-2024-JUL REGION: ALL
1)	Application Number: APP0178607	2)	Gazette Number: LGKZNG16-2024-JUL
3)	Applicant: KHULUMA OKWAZIYO PROJECT PTY LTD ID NO. 2017/253228/07 Association: NOT AVAILABLE	4)	Applicant Address: PO BOX 3280 ESHOWE 3820
5)	Existing Licence Holder: MM HLABISA ID NO. 5302145693086	6)	Existing Licence Holder Address: PO BOX 242 ESHOWE 3820
7)	Type of application: NORMAL TRANSFER	8)	Operating Licence Number: LGKZN0705000196
9)	Vehicle Type: OTHER	10)	1 X 15 (SEATED) + 0 (STANDING)
11)	Region: KING CETSHWAYO		
12.1	KZPRERC2860828 - FROM ESHOWE AT MKHWISHANE AREA TO I	DIFFERENT DESTIN	ATIONS WITHIN THE PROVINCE OF KWAZULU NATAL.

	transport Department: Transport Province of KwaZulu-Natal		GAZETTE LGKZNG16-2024-JUL REGION: ALL	
1)	Application Number: APP0177178	2)	Gazette Number: LGKZNG16-2024-JUL	
3)	Applicant: JOKO GROUP HOLDINGS (PTY) LTD ID NO. 2016/388684/07 Association: NOT AVAILABLE	4)	Applicant Address: P O BOX 1888 NONGOMA	
5)	Existing Licence Holder: NOT APPLICABLE ID NO. NOT APPLICABLE	6)	3950 Existing Licence Holder Address: NOT APPLICABLE	
7)	Type of application: NEW OPERATING LICENCE	8)	Operating Licence Number: NOTAVAILABLE	
9)	Vehicle Type: OTHER	10)	1 X 0 (SEATED)	
11)	Region: ZULULAND			
12.1				

	transport Department: Transport Province of KwaZulu-Natal		GAZETTE LGKZNG16-2024-JUL REGION: ALL	
1)	Application Number: APP0177177	2)	Gazette Number: LGKZNG16-2024-JUL	
3)	Applicant: ML MAHAYE ID NO. 9206295767085 Association: NOT AVAILABLE	4)	Applicant Address: P O BOX 279 MAHLABATHINI 3865	
5)	Existing Licence Holder: NOT APPLICABLE ID NO. NOT APPLICABLE	6)	Existing Licence Holder Address: NOT APPLICABLE	
7)	Type of application: NEW OPERATING LICENCE	8)	Operating Licence Number: NOTAVAILABLE	
9)	Vehicle Type: OTHER	10)	1 X 0 (SEATED)	
11)	Region: ZULULAND			
12.1	 I KZPRERC2984406 - SCHOLARS AND THEIR PERSONAL EFFECTS: MAHAYE RESIDENCE, MADAKA AREA TO MASIBUMBANE HIGH SCHOOL THE VEHICLE STARTS AT HOME MAHAYE RESIDENCE AT MADAKA AREA WITH 2 LEARNERS TURN LEFT TO JOIN UNNAMED ROAD PROCEED TO GABELA RESIDENCE AND PICK UP 3 LEARNERS PROCEED TO MOKAZI RESIDENCE AND PICK UP 3 LEARNERS PROCEED STRAIGHT AT T-JUNCTION TURN RIGHT TO JOIN UNNAMED ROAD PROCEED TO MOKAZI RESIDENCE AND PICK UP 2 LEARNERS PROCEED TO MTHEMBU RESIDENCE AND PICK UP 2 LEARNERS PROCEED STRAIGHT AT THE CROSS ROADS TURN LEFT TO JOIN UNNAMED ROAD PROCEED TO MEDICE AND PICK UP 2 LEARNERS PROCEED TO CELE RESIDENCE AND PICK UP 2 LEARNERS PROCEED TO MTHEMBU RESIDENCE AND PICK UP 1 LEARNER PROCEED TO CLE RESIDENCE AND PICK UP 2 LEARNERS PROCEED STRAIGHT PASS THE CROSS ROADS PROCEED AND PICK UP 1 LEARNER PROCEED TO CLE RESIDENCE AND PICK UP 2 LEARNERS PROCEED STRAIGHT TO JOIN UNNAMED ROAD PROCEED AND PICK UP 2 LEARNERS PROCEED TO MADAKA PUBLIC PRIMARY SCHOOL AND DROP OFF 4 LEARNERS MAKE A U-TURN PROCEED STRAIGHT TO JOIN UNNAMED ROAD PROCEED STRAIGHT AT JUNCTION TURN LEFT TO JOIN ROB PROCEED STRAIGHT TILL I REACH THOLUKUKHANYA HIGH SCHOOL AND DROP OFF 3 LEARNERS MAKE A U-TURN PROCEED STRAIGHT AT T-JUNCTION TURN LEFT TO JOIN DI D1726 PROCEED STRAIGHT TILL I JOIN P702 PROCEED AT T-JUNCTION TURN LEFT TO JOIN UNNAMED ROAD PROCEED AT T-JUNCTION TURN LEFT TO JOIN UNNAMED ROAD PROCEED AT T-JUNCTION TURN LEFT TO JOIN NOLAND ROACEED AT T-JUNCTION TURN LEFT TO JOIN NOLCEND AND DROP OFF 4 LEARNERS MAKE A U-TURN PROCEED AT T-JUNCTION TURN LEFT TO JOIN MOLCEND AND PROCEED AT THE CROSS ROADS TURN LEFT TO JOIN MANA ROAD PROCEED AT T-JUNCTION TURN RIGHT TO JOIN MOLOZI STREET PROCEED STRAIGHT THE CROSS ROADS TURN LEFT TO JOIN MANANA ROAD PROCEED AT T-JUNCTION TURN RIGHT TO JOIN MOLOZI STREET PROCEED STRAIGHT TILL I REACH MASIBUMBANE HIGH SCHOOL AND DROP OFF 4 LEARNERS			

		transport Department: Transport Province of KwaZulu-Natal		GAZETTE LGKZNG16-2024-JUL REGION: ALL
1)	Application Num	iber: APP0177176	2)	Gazette Number: LGKZNG16-2024-JUL
3)	Applicant: ST No ID NO. 88091665 Association: NC	72087	4)	Applicant Address: P O BOX 84 MAHLABATHINI 3865
5)	Existing Licence ID NO. NOT APP	e Holder: NOT APPLICABLE LICABLE	6)	Existing Licence Holder Address: NOT APPLICABLE
7)	Type of applicat	ion: NEW OPERATING LICENCE	8)	Operating Licence Number: NOTAVAILABLE
9)	Vehicle Type: O	THER	10)	1 X 0 (SEATED)
11)	Region: ZULULA	ND		
12.1	KZPRERC2984112 - SCHOLARS AND THEIR PERSONAL EFFECTS: OBHOKWENI AREA NGQULUNGA RESIDENCE TO ULUNDI INDEPENDENT SCHOOL THE VEHICLE STARTS AT HOME, OBHOKWENI AREA NGQULUNGA RESIDENCE TURN LEFT TO AN UNNAMED ROAD AND PROCEEDS TO MHLUNGWA RESIDENCE TO PICK UP 2 LEARNERS AND WE TURN BACK TO UNNAMED ROAD, PROCEED AND PICK UP 3 LEARNERS FROM THE GUMEDE RESIDENCE, PROCEED TO THE RIGHT SIDE OF THE UNNAMED ROAD PICK UP 2 LEARNERS AT NGCOBO RESIDENCE, PROCEED STANIGHT SOLO THE UNNAMED ROAD DICK UP 2 LEARNERS, PROCEED STRAIGHT PAST ESIBUSISWENI I TEMPLE AND TURN LEFT AND PICK UP 5 LEARNERS AT MBANJWA RESIDENCE AND PICK UP 2 LEARNERS, PROCEED STRAIGHT PAST ESIBUSISWENI TEMPLE AND TURN LEFT AND PICK UP 5 LEARNERS AT MBANJWA RESIDENCE AND MAKE A U-TURN TO AN UNNAMED ROAD WITHIN THE OBHOKWENI AREA AND TRAVEL STRAIGHT AND TURN RIGHT TO 700, PROCEED STRAIGHT AND TURN LEFT TO KING DINUZULU HIGHWAY AND CONTINUE TO PROCEED STRAIGHT AND PASS MALIYAMAKHANDA PRIMARY SCHOOL AND TURN LEFT TO KING DINUZULU HIGHWAY AND CONTINUE TO PROCEED STRAIGHT AND PROCEED AND REACH INSIKAYENDLU HIGH SCHOOL AND DROP OFF 6 LEARNERS. MAKE A U-TURN PROCEED A LITTLE AND TURN RIGHT TO KING SOLOMON STREET AND GO STRAIGHT AND TURN LEFT TO KING ZWELITHINI STREET AND DROP OFF 4 LEARNERS AT IMBILANE HIGH SCHOOL AND MAKE A U-TURN AND SO STRAIGHT AND TURN LEFT TO KING SUDUL HIGH NOON STREET, PROCEED AND LEFT ND KING DINUZULU HIGHWAY AND PROCEED STRAIGHT AND TURN RIGHT AT EMBELEBELENI STREET, PROCEED STRAIGHT AND TURN LEFT TO INBILANE HIGH SCHOOL AND MAKE A U-TURN AND TURN BARK TO KING SOLOMON STREET, PROCEED AND TURD LIEFT TO ING SOLOMON STREET AND DOP OFF 5 LEARNERS. I THEN RETURN HOME, PARK THE VEHICLE WAITING FOR SCHOOL DEPARTURE. IN AFTERNOON I USE THE SAME ROUTE TO DROP OFF ALL LEARNERS AT THEIR RESPECTIVE HOMES.			

		transport Department: Transport Province of KwaZulu-Natal		GAZETTE LGKZNG16-2024-JUL REGION: ALL	
1)	Application Nun	1ber: APP0177175	2)	Gazette Number: LGKZNG16-2024-JUL	
3)	Applicant: ZS N ID NO. 88091111 Association: NC	50088	4)	Applicant Address: 19 STONE VILLA SOUTH 1 PEBBLE PEBBLE PLACE MONAVONI CENTURION 0157	
5)	Existing Licence ID NO. NOT APP	e Holder: NOT APPLICABLE LICABLE	6)	Existing Licence Holder Address: NOT APPLICABLE	
7)	Type of applicat	ion: NEW OPERATING LICENCE	8)	Operating Licence Number: NOTAVAILABLE	
9)	Vehicle Type: O	THER	10)	1 X 0 (SEATED)	
11)	Region: ZULULA	ND			
12.1	KZPRERC2984063 - SCHOLARS AND THEIR PERSONAL EFFECTS: NCUBE RESIDENCE MANZIMAKHULU MVOVENI AREA TO KING BHEKUZULU HIGH SCHOOL THE VEHICLE STARTS AT HOME MANZIMAKHULU MVOVENI AREA WITH 3 LEARNERS AND TURN RIGHT TO UNNAMED GRAVEL ROAD PROCEED THEN LEFT TO UNNAMED ROAD AND PICK UP 3 LEARNERS AT BIYELA RESIDENCE PROCEED TO BHANDA RESIDENCE AND PICK UP 4 LEARNERS PROCEED STRAIGHT AND TURN RIGHT TO UNNAMED ROAD PROCEED STRAIGHT AND PASS MANZIMAKHULU PRIMARY SCHOOL PROCEED AND PICK UP 5 LEARNERS AT GUMEDE RESIDENCE PROCEED STRAIGHT AND TURN RIGHT TO ZULU CONGREGATIONAL CHURCH NONGOMA PROCEED AND PIS INGWANE PARK PROCEED AND TURN RIGHT TO R618 PROCEED AND TURN LEFT TO UNNAMED ROAD PROCEED AND PISC UP 5 INGWANE PARK PROCEED AND TURN RIGHT TO R618 PROCEED AND TURN LEFT TO UNNAMED ROAD PROCEED AND TURN RIGHT TO KING DINUZULU HIGH SCHOOL AND DROP OFF 7 LEARNERS, U-TURN TO R618 PROCEED AND TURN LEFT TO UNNAMED ROAD PROCEED AND TURN RIGHT TO R618 PROCEED AND TURN LEFT TO R06 PROCEED STRAIGHT AND REACH KING BHEKUZULU HIGH SCHOOL AND DROP OFF 8 LEARNERS. I THEN RETURN HOME PARK THE VEHICLE AND WAIT FOR SCHOOL DEPARTURE AND I USE THE SAME ROUTE TO DROP OFF ALL LEARNERS AT THEIR RESPECTIVE HOMES.				

2		transport Department: Transport Province of KwaZulu-Natal		GAZETTE LGKZNG16-2024-JUL REGION: ALL
1)	Application Nun	nber: APP0177174	2)	Gazette Number: LGKZNG16-2024-JUL
3)	Applicant: BV Z ID NO. 77010157 Association: NC	755081	4)	Applicant Address: KWANJOMELA AREA NONGOMA 3950
5)	Existing Licence ID NO. NOT APF	e Holder: NOT APPLICABLE LICABLE	6)	Existing Licence Holder Address: NOT APPLICABLE
7)	Type of applicat	ion: NEW OPERATING LICENCE	8)	Operating Licence Number: NOTAVAILABLE
9)	Vehicle Type: O	THER	10)	1 X 0 (SEATED)
11)	Region: ZULULA	AND		
12.1	KZPRERC2984896 - SCHOLARS AND THEIR PERSONAL EFFECTS: ZULU RESIDENCE KWAMAJOMELA AREA TO MATHUNJWA HIGH SCHOOL THE VEHICLE START AT HOME ZULU RESIDENCE KWAMAJOMELA AREA WITH 3 LEARNERS, TURN LEFT TO UNNAMED ROAD PROCEED AND PICK UP 2 LEARNERS AT GOGELA RESIDENCE PROCEED AND PICK UP 5 LEARNERS AT MOYANA RESIDENCE PROCEED AND TURN RIGHT THEN LEFT TO UNNAMED ROAD PROCEED STRAIGHT AND PICK UP 3 LEARNERS AT SOKHELA RESIDENCE PROCEED AND DICK UP 2 LEARNERS PROCEED STRAIGHT AND TURN LEFT TO R618 PROCEED STRAIGHT AND PASS BHETHANI AREA PROCEED STRAIGHT PROCEED AND PASS DLOMODLOMO AREA PROCEED AND TURN RIGHT ON UNNAMED ROAD PROCEED AND REACH WILLIAM BOOTH PRIMARY SCHOOL AND DROP OFF 7 LEARNERS, U-TURN TO R618 PROCEED STRAIGHT AND PASS SHILENGENI AREA PROCEED STRAIGHT FT TO SUB STREET PROCEED AND TURN RIGHT TO HOOG STREET PROCEED AND TURN RIGHT HLOBANE STREET AND REACH WILLIAM BOOTH PRIMARY SCHOOL AND DROP OFF 8 LEARNERS. I THEN PARK NEXT TO SCHOOL WAITING SCHOOL DEPARTURE, I USE THE SAME ROUTE TO DROP OFF ALL LEARNERS AT THEIR RESPECTIVE HOMES.			

2		transport Department: Transport Province of KwaZulu-Natal		GAZETTE LGKZNG16-2024-JUL REGION: ALL
1)	Application Nur	nber: APP0177171	2)	Gazette Number: LGKZNG16-2024-JUL
3)	Applicant: BB M ID NO. 78111004 Association: NC	156089	4)	Applicant Address: P O BOX 914 ULUNDI 3838
5)	Existing Licence ID NO. NOT APP	e Holder: NOT APPLICABLE PLICABLE	6)	Existing Licence Holder Address: NOT APPLICABLE
7)	Type of applicat	ion: NEW OPERATING LICENCE	8)	Operating Licence Number: NOTAVAILABLE
9)	Vehicle Type: O	THER	10)	1 X 0 (SEATED)
11)	Region: ZULUL/	AND		
12.1	KZPRERC2984945 - SCHOLARS AND THEIR PERSONAL EFFECTS: HOUSE NO.103 NHLUNGWANE AREA TO ZWELONKE HIGH SCHOOL THE VEHICLE STARTS AT HOME HOUSE NO.103 NHLUNGWANE AREA, MCHUNU RESIDENCE AND TURN LEFT, PROCEED STRAIGHT TO MATHUNJWA RESIDENCE AND PICK UP 2 LEARNERS, MAKE A U-TURN AND PROCEED STRAIGHT ON AN UNNAMED ROAD TAKE LEFT AND PROCEED, STOP AT MBONGWA RESIDENCE THAT IS NHLUNGWANE HIGH SCHOOL NEIGHBOR AND PICK UP 3 LEARNERS AND PROCEED STRAIGHT JONING TO AN UNNAMED ROAD. PROCEED STRAIGHT AND TURN RIGHT AND TURN RIGHT AGAIN, PROCEED STRAIGHT, TURN RIGHT AND STOP AT MTHETHWA RESIDENCE AND PICK UP 1 LEARNER AND PROCEED STRAIGHT ON UNNAMED ROAD, WHEN YOU GET TO INTERSECTION TURN RIGHT, PROCEED STRAIGHT AND STOP AT MBHELE RESIDENCE AND PROCEED STRAIGHT ON AN UNNAMED ROAD, WHEN YOU GET TO INTERSECTION TURN RIGHT, PROCEED STRAIGHT TURN LEFT AGAIN AND PROCEED STRAIGHT ON AN UNNAMED ROAD UNTIL YOU JOIN AND TURN LEFT ON AN UNNAMED ROAD PROCEEDING STRAIGHT PASSING BY A GREENFIELD PROCEEDING STRAIGHT UNTIL YOU GET TO A TJUNCTION AND TURN LEFT ON AN UNNAMED ROAD PROCEEDING STRAIGHT, WHEN YOU GET TO A TJUNCTION TURN RIGHT AND TONC KING CETSHWAYO HIGHWAY PT00 AND PROCEED STRAIGHT PASS MNCEDI MEAT SUPPLY PROCEEDING STRAIGHT AT KING CETSHWAYO HIGHWAY PATO AND PROCEED STRAIGHT PASS MNCEDI MEAT SUPPLY PROCEEDING STRAIGHT AT KING CETSHWAYO HIGHWAY PASSING GREEN FIELDS, TURN RIGHT AT CROSS-ROAD PROCEED AND TURN RIGHT ON AN UNNAMED ROAD PROCEED STRAIGHT UNTIL YOU SOTO AT ZWELONKE HIGH SCHOOL AND DROP OFF 9 LEARNERS, MAKE A U-TURN AND USE THE SAME ROUTE TO GO BACK HOME. I THEN GO BACK HOME PARK THE VEHICLE AND WAIT FOR SCHOOL DEPARTURE AND I USE THE SAME ROUTE THAT I USED IN THE MORNING TO FETCH AND ALSO DROP OFF THE LEARNERS AT THEIR RESPECTIVE HOMES IN THE AFTERNOON.			

		transport Department: Transport Province of KwaZulu-Natal		GAZETTE LGKZNG16-2024-JUL REGION: ALL
1)	Application Nur	nber: APP0177170	2)	Gazette Number: LGKZNG16-2024-JUL
3)	Applicant: HP M ID NO. 78021000 Association: NC	056086	4)	Applicant Address: P O BOX 30 MAHLABATHINI 3865
5)	Existing Licence ID NO. NOT APP	e Holder: NOT APPLICABLE PLICABLE	6)	Existing Licence Holder Address: NOT APPLICABLE
7)	Type of applicat	tion: NEW OPERATING LICENCE	8)	Operating Licence Number: NOTAVAILABLE
9)	Vehicle Type: O	THER	10)	1 X 0 (SEATED)
11)	Region: ZULUL/	AND		
12.1				

		transport Department: Transport Province of KwaZulu-Natal		GAZETTE LGKZNG16-2024-JUL REGION: ALL
1)	Application Nun	nber: APP0177163	2)	Gazette Number: LGKZNG16-2024-JUL
3)	Applicant: PZ KHANYILE ID NO. 8501211078083 Association: NOT AVAILABLE		4)	Applicant Address: 20 KENT ROAD ANDERBOLT BOKSBURG NORTH 1459
5)	Existing Licence ID NO. NOT APP	Holder: NOT APPLICABLE	6)	Existing Licence Holder Address: NOT APPLICABLE
7)	Type of applicat	ion: NEW OPERATING LICENCE	8)	Operating Licence Number: NOTAVAILABLE
9)	Vehicle Type: O	THER	10)	1 X 0 (SEATED)
11)	Region: ZULULA	ND		
12.1	KZPRERC2984455 - SCHOLARS AND THEIR PERSONAL EFFECTS: KHANYILE RESIDENCE, BHETHANI AREA TO PHUMZUZULU HIGH SCHOOL THE VEHICLE START AT HOME KHANYILE RESIDENCE AT BHETHANI AREA WITH 2 LEARNERS, TURN RIGHT PROCEED AND PICK UP 3 LEARNERS AT MPANZA RESIDENCE PROCEED TO THABEDE RESIDENCE PROCEED AND PASS 3 HOUSES AND PICK UP 4 LEARNERS AT MTHEMBU RESIDENCE PROCEED TO CELE RESIDENCE AND PICK UP 3 LEARNERS PROCEED AND TURN RIGHT TO L533 PROCEED STRAIGHT AND TURN RIGHT TO L1214 PROCEED AND TURN RIGHT TO R618 PROCEED AND REACH MAGENGEZA PRIMARY SCHOOL AND DROP OFF 7 LEARNERS, PROCEED AND REACH MTHOMBOWESIZWE HIGH SCHOOL AND DROP OFF 5 LEARNERS PROCEED STRAIGHT AND TURN LEFT TO P736 PROCEED AND TURN LEFT TO D181 AND REACH KING PHUMZUZULU HIGH SCHOOL AND DROP OFF 3 LEARNERS. I THEN PARK NEXT TO SCHOOL WAITING FOR SCHOOL DEPARTURE AND I USE THE SAME ROUTE TO DROP OFF ALL LEARNERS AT THEIR RESPECTIVE HOMES.			

	transport Department: Transport Province of KwaZulu-Natal		GAZETTE LGKZNG16-2024-JUL REGION: ALL	
1)	Application Number: APP0177161	2)	Gazette Number: LGKZNG16-2024-JUL	
3)	Applicant: GS MTHEMBU ID NO. 9102246298082 Association: NOT AVAILABLE	4)	Applicant Address: 11 EMOVENI AREA NONGOMA 3950	
5)	Existing Licence Holder: NOT APPLICABLE ID NO. NOT APPLICABLE	6)	Existing Licence Holder Address: NOT APPLICABLE	
7)	Type of application: NEW OPERATING LICENCE	8)	Operating Licence Number: NOTAVAILABLE	
9)	Vehicle Type: OTHER	10)	1 X 0 (SEATED)	
11)	Region: ZULULAND			
12.1	1 KZPRERC2984504 - SCHOLARS AND THEIR PERSONAL EFFECTS: MTHEMBU RESIDENCE EMOVENI AREA WARD 16 TO NHLOPHENKULU PRIMARY SCHOOL THE VEHICLE START AT HOME MTHEMBU RESIDENCE EMOYENI AREA WARD 16, TURN LEFT AND PASS THE COMMUNITY GROUND PROCEED AND TURN RIGHT BY THE IMPENDULO ROYALTY CAKES AND PICK UP 3 LEARNERS AT SOSIBO RESIDENCE PROCEED AND TURN RIGHT TO UNNAMED ROAD AND PICK UP 4 LEARNERS AT MTHEMBU RESIDENCE PROCEED AND TURN LEFT TO R66 THEN RIGHT TO ENKANEKISWENI AREA PROCEED AND PICK UP 5 LEARNERS AT MUMBA RESIDENCE PROCEED AND PICK UP 3 LEARNERS AT MPANZA RESIDENCE, U-TURN R66 AND TURN RIGHT PROCEED STRAIGHT UNTLI I REACH NHLOPHENKULU PRIMARY SCHOOL AND DROP OF ALL LEARNERS. I THEN GO BACK HOME AND PARK THE VEHICLE WAITING FOR SCHOOL DEPARTURE AND I USE THE SAME ROUTE IN THE AFTERNOON TO DROP OFF ALL LEARNERS AT THEIR RESPECTIVE HOMES.			

		transport Department: Transport Province of KwaZulu-Natal		GAZETTE LGKZNG16-2024-JUL REGION: ALL
1)	Application Num	nber: APP0177159	2)	Gazette Number: LGKZNG16-2024-JUL
3)	Applicant: SI ME ID NO. 83040158 Association: NC	39085	4)	Applicant Address: P O BOX 8311 ULUNDI 3838
5)	Existing Licence ID NO. NOT APP	e Holder: NOT APPLICABLE LICABLE	6)	Existing Licence Holder Address: NOT APPLICABLE
7)	Type of applicat	ion: NEW OPERATING LICENCE	8)	Operating Licence Number: NOTAVAILABLE
9)	Vehicle Type: O	THER	10)	1 X 0 (SEATED)
11)	Region: ZULULA	ND		
12.1	HOUSE NO. D147 THE VEHICLE ST UP 2 LEARNERS PROCEED AT T- PROCEED AT T- UNOMDAYA CRE TO JOIN DOCTO I JOIN KING SOL SCHOOL AND DI SECOND LOAD FROM MBHASOE STREET PROCE NO.701 AND PIC STREET PROCE TO HOUSE NO.KING TO JOIN KING ZO	PROCEED TO HOUSE NO.D1500 AND PICK UP 3 LEARNEE JUNCTION TURN RIGHT TO JOIN UNODUMEHLEZI STREET JUNCTION TURN RIGHT TO RE-JOIN UDLUNGWANE STREET SCENT PROCEED TO HOUSE NO.1720 AND PICK UP 5 LEA R DENNIS MADIDE STREET PROCEED STRAIGHT AT T-JUN OMON STREET PROCEED AT T-JUNCTION TURN LEFT TO ROP OFF ALL LEARNERS. BHENI PRIMARY SCHOOL PROCEED WITH KING ZWELITHIN ED STRAIGHT TILL JOIN PRINCESS MALLI PROCEED AT K UP 4 LEARNERS PROCEED TO HOUSE NO.722 AND PICK ED AT T-JUNCTION TURN RIGHT TO JOIN PRINCE SISHI SI 284 AND PICK UP 3 LEARNERS MAKE A U-TURN PROCEED WELITHINI STREET PROCEED AT T-JUNCTION TURN LEFT	WITH 2 L IS PROCE PROCE T PROCE INNERS M ICTION TO JOIN KING UN STREET THE CROS UP 5 LEA REET PR REET PR TO TO KING TO JOIN F	SH SCHOOL EARNERS TURN LEFT PROCEED AT HOUSE NO.D1488 AND PICK ED AT T-JUNCTION TURN RIGHT STILL ON UDLUNGWANE STREET D TO HOUSE NO.D1552 AND PICK UP 3 LEARNERS MAKE A U-TURN HOLS TRAIGHT AT THE CROSS ROADS TURN RIGHT TO JOIN MAKE A U-TURN PROCEED STRAIGHT AT T-JUNCTION TURN LEFT JRN RIGHT TO JOIN KING SHAKA STREET PROCEED STRAIGHT TILL 3 ZWELITHINI STREET PROCEED TO MBHASOBHENI PRIMARY T AT THE CROSS ROADS TURN LEFT TO JOIN KING MPANDE DS ROADS TURN RIGHT TO JOIN KING JAMA PROCEED TO HOUSE INNERS PROCEED THEN TURN LEFT TO JOIN QUEEN MTHANIYA OCCED TO HOUSE NO.K228 AND PICK UP 3 LEARNERS PROCEED MPANDE STREET PROCEED AT THE CROSS ROADS TURN RIGHT PRINCE MANGOSUTHU STREET PROCEED STRAIGHT TASS THE REET PROCEED STRAIGHT TILL I REACH ULUNDI INDEPENDENT
	SCHOOL AND OI STREET PROCE SUPERSTORES RIGHT TO JOIN I MNYAMANA RO/ TURN RIGHT TO LEARNERS.	NDINI HIGH SCHOOL AND DROP OFF 3 LEARNERS MAKE A ED STRAIGHT AT THE CROSS ROADS TURN RIGHT TO JOI PROCEED STRAIGHT AT THE CROSS ROADS TURN LEFT WFOLOZI STREET PROCEED TO MASIBUMBANE HIGH SCH AD PROCEED STRAIGHT AT THE CROSS ROADS TURN LEF JOIN UNNAMED ROAD PROCEED STRAIGHT TILL I REACH	U-TURN N KING DI TO JOIN M OOL AND T TO JOIN JAMES N	PROCEED THEN TURN LEFT TO RE-JOIN PRINCE MANGOSUTHU INUZULU HIGHWAY PROCEED STRAIGHT PASS BOXER INYAMANA ROAD PROCEED STRAIGHT AT T-JUNCTION TURN

	transport Department: Transport Province of KwaZulu-Natal		GAZETTE LGKZNG16-2024-JUL REGION: ALL
1)	Application Number: APP0177158	2)	Gazette Number: LGKZNG16-2024-JUL
3)	Applicant: SN BUTHELEZI ID NO. 8805155780087 Association: NOT AVAILABLE	4)	Applicant Address: C868 UFALAZA STREET ULUNDI 3838
5)	Existing Licence Holder: NOT APPLICABLE ID NO. NOT APPLICABLE	6)	Existing Licence Holder Address: NOT APPLICABLE
7)	Type of application: NEW OPERATING LICENCE	8)	Operating Licence Number: NOTAVAILABLE
9)	Vehicle Type: OTHER	10)	1 X 0 (SEATED)
11)	Region: ZULULAND		
12.1	KZPRERC2984602 - SCHOLARS AND THEIR PERSONAL EFFECTS: HOUSE NO.C888 UFALAZA STREET TO THABANI ISAAC GASA HIGH SCH THE VEHICLE STARTS AT HOME HOUSE NO.C886 UFALAZA STREET TU RIGHT TO JOIN UNNAMED ROAD PROCEED STRAIGHT TO HOUSE NO.C RIGHT TO JOIN UNNAMED ROAD PROCEED THEN TURN LEFT TO JOIN MISSION OF SA PROCEED TO HOUSE NO.C984 AND PICK UP 3 LEARNEI PROCEED STRAIGHT AND JOIN UPHONDOLWENDLOVU CRESCENT AT STRAIGHT AT T-JUNCTION TURN RIGHT TO JOIN KING SOLOMON STRE STREET PROCEED STRAIGHT TURN LEFT TO JOIN UZIMAZANE CRESCI STRAIGHT TO HOUSE NO.D584 AND PICK UP 4 LEARNERS PROCEED STRAIGHT TO HOUSE NO.D580 KEEP STRAIGHT TO KONJEN SIVANANDA PRIMARY SCHOOL PROCEED TO HOUSE NO.163 AND PICK LEFT TO JOIN UNNAMED ROAD PROCEED STRAIGHT TO TAKONJEN STRAIGHT TURN LEFT TO JOIN UNNAMED ROAD PROCEED STRAIGHT TO NINAMED ROAD AT THE CROSS ROADS KEEP STRAIGHT TO JOIN S4 PRC STRAIGHT TURN LEFT TO JOIN UNNAMED ROAD PROCEED STRAIGHT TO MANAMED ROAD AT HE CROSS ROADS KEEP STRAIGHT TO JOINS AND PICK LEFT TO JOIN UNNAMED ROAD PROCEED STRAIGHT TO JOINS APPC STRAIGHT TURN LEFT TO JOIN UNNAMED ROAD PROCEED STRAIGHT TURN IGHT TURN LEFT TO JOIN UNNAMED ROAD PROCEED STRAIGHT TILL I REAC I THEN RETURN HOME TO PARK THE VEHICLE AND WAIT FOR SCHOOL LEARNERS AT THEIR HOMES.	RN LEFT TO . 885 AND PIC NAW NXUMAL RS PROCEEL T-JUNCTION ET PROCEEL ENT PROCEEL ENT PROCEEL INT PROCEE INT PROCEE INT PROCEE INT PROCEE INT PROCEE STRAIN I LOCATION DADS TURN I I CEED STRAIN I T-JUNCTIG H THABANII II	K UP 3 LEARNERS PROCEED STRAIGHT ÅT T-JUNCTION TURN O CRESCENT PROCEED STRAIGHT PASS APOSTOLIC FAITH STRAIGHT AT T-JUNCTION TURN RIGHT TO JOIN UNNAMED ROAD TURN LEFT TO JOIN KING ZWELITHINI STREET PROCEED D STRAIGHT AT T-JUNCTION TURN LEFT TO JOIN KING SHAKA D STRAIGHT TURN LEFT TO JOIN UNNAMED ROAD PROCEED SS SMILEY KIDS EDUCATION CENTRE TURN LEFT TO JOIN TURN RIGHT TO JOIN UNNAMED ROAD PROCEED STRAIGHT PASS TURN RIGHT TO JOIN UNNAMED ROAD PROCEED STRAIGHT PASS ERS MAKE A U-TURN PROCEED STRAIGHT AT T-JUNCTION TURN RIGHT TO JOIN KING DIVIZULU HIGHWAY PROCEED STRAIGHT GHT TAKE AN EXIT ON LEFT TO JOIN UNNAMED ROAD PROCEED SN TURN LEFT TO JOIN UNNAMED ROAD PROCEED STRAIGHT SAAC GASA HIGH SCHOOL AND DROP OFF ALL LEARNERS.

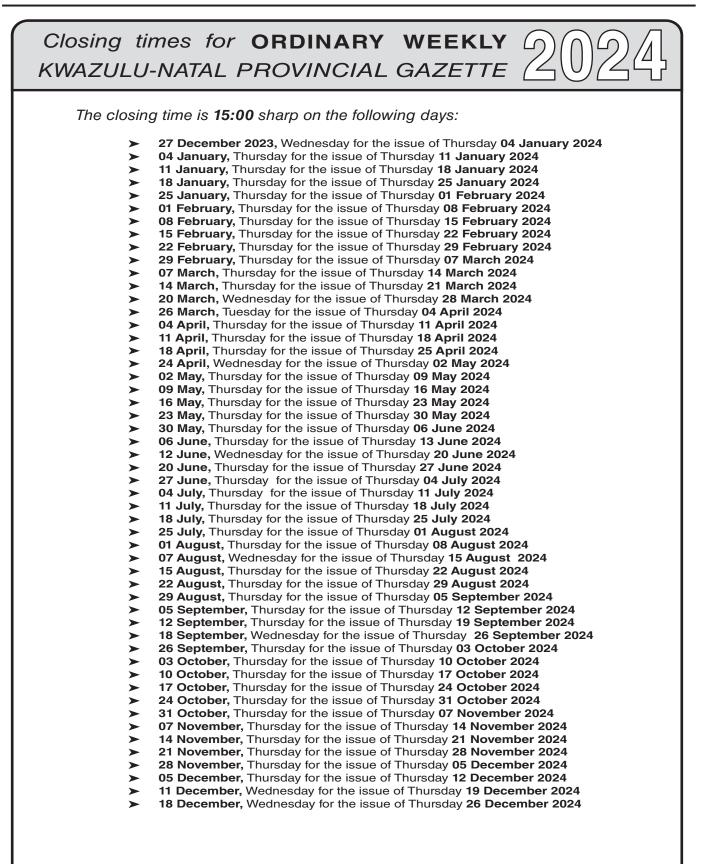
		transport Department: Transport Province of KwaZulu-Natal		GAZETTE LGKZNG16-2024-JUL REGION: ALL
1)	Application Nur	nber: APP0177155	2)	Gazette Number: LGKZNG16-2024-JUL
3)	Applicant: SH S ID NO. 85031308 Association: NC	383080	4)	Applicant Address: P O BOX 1851 NONGOMA 3950
5)	Existing Licence ID NO. NOT APP	e Holder: NOT APPLICABLE LICABLE	6)	Existing Licence Holder Address: NOT APPLICABLE
7)	Type of applicat	ion: NEW OPERATING LICENCE	8)	Operating Licence Number: NOTAVAILABLE
9)	Vehicle Type: O	THER	10)	1 X 0 (SEATED)
11)	Region: ZULUL/	ND		
12.1	SANGWENI RES THE VEHICLE S UNNAMED ROAI PROCEED STRA STRAIGHT TURI ZONDI RESIDENCE ANI RESIDENCE ANI ROAD PROCEEL PROCEED STRA STRAIGHT TILL RE-JOIN UNNAM ROAD PROCEEL SCHOOL SLIGH LEARNERS PRO LEFT TO JOIN U	D PROCEED STRAIGHT TO MAKHOBA RESIDENCE AN IGHT TO ZULU RESIDENCE AND PICK UP 2 LEARNER IGHT TO MKHWANAZI RESIDENCE AND PICK UP 2 LE I RIGHT ONTO UNNAMED ROAD PROCEED STRAIGHT CE AND PICK UP 3 LEARNERS PROCEED STRAIGHT D PICK UP 3 LEARNERS PROCEED STRAIGHT PASS K 0 STRAIGHT SLIGHT LEFT ONTO UNNAMED ROAD PR IGHT AT T-JUNCTION TURN LEFT TO JOIN UNNAMED REACH EMPILWENI HIGH SCHOOL AND DROP OFF 4 ED ROAD PROCEED STRAIGHT TURN LEFT TO JOIN 1 STRAIGHT PASS ASIPHILE PRECAST AT T-JUNCTION 1 LEFT ONTO KING DINJULULI HIGHWAY PROCEED ST CEED STRAIGHT PASS NONGOMA SHOPPING CENTF NNAMED ROAD PROCEED STRAIGHT TILL I REACH KK HOME TO PARK THE VEHICLE AND WAIT FOR SCHOU	A TURN RIGHT ID PICK UP 2 LE, S PROCEED ST ARNERS PROCC T TO NKAMBULE TURN RIGHT TO WANJOKO CLIN OCEED STRAIG ROAD PROCEE LEARNERS MA UNNAMED ROAI N TURN RIGHT RAIGHT TILL I R RE THEN TURN F ING BHEKUZULU	TO JOIN UNNAMED ROAD PROCEED STRAIGHT TURN LEFT ONTO ARNERS PROCEED STRAIGHT TURN LEFT ONTO UNNAMED ROAD RAIGHT AT T-JUNCTION TURN RIGHT ONTO UNNAMED ROAD EED STRAIGHT TURN RIGHT TO JOIN UNNAMED ROAD PROCEED RESIDENCE AND PICK UP 3 LEARNERS PROCEED STRAIGHT TO JOIN UNNAMED ROAD PROCEED STRAIGHT TO MATHEBULA IC PROCEED STRAIGHT THEN TURN RIGHT TO JOIN UNNAMED H AT THE CROSS ROADS TURN RIGHT TO JOIN UNNAMED D STRAIGHT TURN LEFT ONTO UNNAMED ROAD PROCEED D PROCEED STRAIGHT THEN STIGHT TO JOIN UNNAMED D PROCEED STRAIGHT THEN STIGHT TO JOIN UNNAMED TO JOIN R618 PROCEED STRAIGHT PASS EHLEZENI PRIMARY EACH NONGOMA INTERMEDIATE SCHOOL AND DROP OFF 4 RIGHT ONTO UNNAMED ROAD PROCEED STRAIGHT THEN TURN J HIGH SCHOOL AND DROP OFF ALL LEARNERS. AND I USE THE SAME ROUTE IN THE AFTERNOON TO DROP OFF

	transport Department: Transport Province of KwaZulu-Natal		GAZETTE LGKZNG16-2024-JUL REGION: ALL	
1)	Application Number: APP0177141	2)	Gazette Number: LGKZNG16-2024-JUL	
3)	Applicant: ME MDLETSHE ID NO. 6106195309082 Association: NOT AVAILABLE	4)	Applicant Address: P O BOX 333 IRENE 0062	
5)	Existing Licence Holder: NOT APPLICABLE ID NO. NOT APPLICABLE	6)	Existing Licence Holder Address: NOT APPLICABLE	
7)	Type of application: NEW OPERATING LICENCE	8)	Operating Licence Number: NOTAVAILABLE	
9)	Vehicle Type: OTHER	10)	1 X 0 (SEATED)	
11)	Region: ZULULAND			
12.1	1 KZPRERC2984749 - SCHOLARS AND THEIR PERSONAL EFFECTS: MDLETSHE RESIDENCE ODUSHWINI AREA TO EBUKHALINI PRIMARY SCHOOL THE VEHICLE START AT HOME ODUSHWINI AREA MDLETSHE RESIDENCE WITH 3 LEARNERS AND TURN RIGHT TO UNNAMED ROAD PROCEED AND TURN RIGHT TO UNNAMED ROAD AND PICK UP 3 LEARNERS AT BIYELA RESIDENCE PROCEED TO MUNI RESIDENCE AND PICK UP 3 LEARNERS PROCEED TO GUMEDE RESIDENCE AND PICK UP 4 LEARNERS, U-TURN AND TURN RIGHT TO UNNAMED ROAD PROCEED AND PASS THE TUCK SHOP PROCEED AND PICK UP 2 LEARNERS AT CELE RESIDENCE PROCEED STRAIGHT AND TURN LEFT TO R618 THEN LEFT TO UNNAMED ROAD AND REACH BAZINI PRIMARY SCHOOL AND DROP OFF 7 LEARNERS, U-TURN TO R618 PROCEED STRAIGHT AND TURN RIGHT TO EBUKHALINI PRIMARY SCHOOL AND DROP OF 9 LEARNERS. I THEN GO BACK HOME AND PARK THE VEHICLE, I USE THE SAME ROUTE TO DROP OFF ALL LEARNERS IN THE AFTERNOON AT THEIR RESPECTIVE HOMES.			

		transport Department: Transport Province of KwaZulu-Natal		GAZETTE LGKZNG16-2024-JUL REGION: ALL
1)	Application Nur	nber: APP0177139	2)	Gazette Number: LGKZNG16-2024-JUL
3)	Applicant: DA N ID NO. 75060756 Association: NC	608082	4)	Applicant Address: P O BOX 382 NONGOMA 3950
5)	Existing Licence ID NO. NOT APP	B Holder: NOT APPLICABLE LICABLE	6)	Existing Licence Holder Address: NOT APPLICABLE
7)	Type of applicat	ion: NEW OPERATING LICENCE	8)	Operating Licence Number: NOTAVAILABLE
9) 11)	Vehicle Type: O Region: ZULUL/		10)	1 X 0 (SEATED)
12.1	NUMALO RESID THE VEHICLE S' AT T-JUNCTION TO JOIN UNNAM LEARNERS PRC STRAIGHT TO KWAZIPHETHE LEARNERS PRC KWAZIPHETHE LEARNERS PRC LEARNERS PRC	TURN RIGHT TO PROCEED AT DLABA RESIDENCE ED ROADS PROCEED TO MLOTSHWA RESIDENCE CEED STRAIGHT TO AT T-JUNCTION TURN RIGHT KHIZE RESIDENCE AND PICK UP 3 LEARNERS PRO JOIN D1819 PROCEED STRAIGHT TURN RIGHT PRO SECONDARY SCHOOL AND DROP OFF 5 LEARNERS CEED STRAIGHT TO RE-JOIN D1819 PROCEED STF ITRAIGHT PASS JET-ISIZWE CENTRE NONGOMA PF OL PROCEED STRAIGHT AT TURN RIGHT PROCEED STRAIGHT AT T-JUNCTION TURN RIGHT PROCEED	EA WITH 2 LEARNI AND PICK UP 3 LE TO JOIN UNNAMEL CEED TO KHUMAI OCEED STRAIGHT S PROCEED TO PF VAIGHT PASS THE 3 OCEED STRAIGHT TURN V STRAIGHT TURN V LEFT PROCEED	ERS TURN LEFT TO JOIN UNNAMED ROAD PROCEED STRAIGHT ARNERS PROCEED STRAIGHT AT THE CROSS ROADS TURN LEFT ARNERS PROCEED TO PHUNGULA RESIDENCE AND PICK UP 2 D ROAD PROCEED STRAIGHT PASS THE CROSS ROADS PROCEED LO RESIDENCE AND PICK UP 2 LEARNERS PROCEED STRAIGHT TO JOIN STILL ON D1819 PROCEED STRAIGHT TILL I REACH INCE LAYUKONA FULL SERVICE SCHOOL AND DROP OFF 6 CROSS ROADS PROCEED AT T-JUNCTION TURN RIGHT TO JOIN I TURN LEFT TO JOIN R618 PROCEED STRAIGHT PASS ENLEZENI I RIGHT PROCEED AT T-JUNCTION PROCEED STRAIGHT TURN RIGHT TILL I REACH NGETHULE CP SCHOOL AND DROP OFF 4 STRAIGHT AT T-JUNCTION TURN RIGHT TO JOIN R66 PROCEED HWA HIGH SCHOOL AND DROP OFF 2 LEARNERS.

		transport Department: Transport Province of KwaZulu-Natal		GAZETTE LGKZNG16-2024-JUL REGION: ALL
1)	Application Nun	nber: APP0177098	2)	Gazette Number: LGKZNG16-2024-JUL
3)	Applicant: MZ ID NO. 2013/117 Association: NC		4)	Applicant Address: P O BOX 8771 ULUNDI 3838
5)	Existing Licence ID NO. NOT APP	e Holder: NOT APPLICABLE LICABLE	6)	Existing Licence Holder Address: NOT APPLICABLE
7)	Type of applicat	ion: NEW OPERATING LICENCE	8)	Operating Licence Number: NOTAVAILABLE
9)	Vehicle Type: O	THER	10)	1 X 0 (SEATED)
11)	Region: ZULULA	ND		
12.1	KZPRERC2984847 - SCHOLARS AND THEIR PERSONAL EFFECTS: HOUSE NO.D1132 USUTHU CRESCENT TO OKHUKHO PRIMARY SCHOOL THE VEHICLE STARTS AT HOME HOUSE NO.D1132 USUTHU CRESCENT WITH 1 PASSENGER AND TURN RIGHT PROCEED AND TURN RIGHT TO UKHANGELA CRESCENT AND PICK UP 2 PASSENGERS AT HOUSE NO.D1121 PROCEED STRAIGHT AND TURN LEFT TO UNTEKE STREET AND PICK UP 2 PASSENGERS AT HOUSE NO.D1089, U-TURN TO UKHANGELA CRESCENT PROCEED AND TURN RIGHT TO DOCTORMDENNIS MADIDE STREET PROCEED AND TURN RIGHT TO UZIMAZANA CRESCENT AND PICK UP 4 PASSENGERS AT HOUSE NO.D1052 PROCEED STRAIGHT AND U-TURN TO DOCTOR DENNIES MADIDE STREET PROCEED AND TURN LEFT TO UNOMAYANA CRESCENT PROCEED TO HOUSE NO.D988 AND PICK UP 4 PASSENGERS, U-TURN STRAIGHT AND TURN RIGHT TO INQABUKUCASHA CRESCENT PROCEED AND JUN CHIEF OWEN SITHOLE CRESCENT PROCEED AND TURN LEFT TO R66 PROCEED STRAIGHT AND TURN LEFT TO PYO0 PROCEED STRAIGHT AND HOLE CRESCENT PROCEED AND TURN LEFT TO R66 PROCEED STRAIGHT AND TURN LEFT TO PYO0 PROCEED STRAIGHT AND PASS EBHUKHOSINI GUEST HOUSE B&B PROCEED STRAIGHT AND TURN LEFT TO UNNAMED ROAD AT THOKOZA AREA PROCEED AND REACH OKHUKHO PRIMARY SCHOOL AND DROP OFF ALL PASSENGERS. I THEN PARK INSIDE THE SCHOOL PARKING AND I USE THE SAME ROUTE TO DROP OFF ALL PASSENGERS.			

This gazette is also available free online at www.gpwonline.co.za



Printed by and obtainable from the Government Printer, Bosman Street, Private Bag X85, Pretoria, 0001. Contact Centre Tel: 012-748 6200. eMail: info.egazette@gpw.gov.za Publications: Tel: (012) 748 6053, 748 6061, 748 6065